



Australian Government

BUILDING OUR FUTURE

Bunbury Outer Ring Road Southern Community Reference Group

1 October 2019





Australian Government



BUNBURY OUTER RING ROAD | PLANNING AND DEVELOPMENT

BUILDING OUR FUTURE

Arrival – light refreshments available	
Welcome	Linton Pike
Meeting Purpose and Context	Linton Pike
Project Update	Dominic Boyle
Bussell Highway / BORR Interchange	Padraic Murphy
Local Access Arrangements	Chris Mitchell
HeritageUpdate	Martine Scheltema
CRG Member Round Table Discussion	CRG Members
Next Steps	Dominic Boyle
Close	Linton Pike



Meeting Purpose and Context

Linton Pike



Project Update

Dominic Boyle

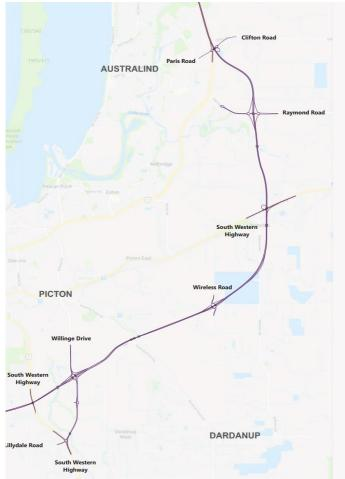






Northern & Central Sections

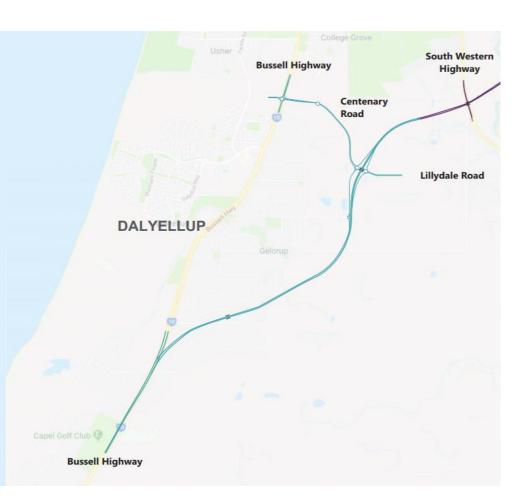
- State and Federal Environmental Referrals submitted June 2019
 - EPA Assess on Referral Information with Additional Information to be Provided
 - DotEE Level of Assessment expected imminently
 - Expect will be Controlled Action
 - Conditional approval anticipated mid to late 2020.
- First round of land acquisition meetings complete
- Land valuations ongoing



Southern Section

6

- Referred to EPA and DotEE for Level
 of Environmental Assessment
- Further environmental (spring) site surveys commenced
- Conditional approval anticipated late 2020 / early 2021
- First round of land acquisition meetings commenced
- Heritage site surveys planned in coming weeks



Australian Government

BUILDING OUR FUTURE



Bussell Highway / BORR Interchange

Padraic Murphy



Design Considerations

- Future SW Freeway free flow BORR to Bussell and vice versa
- Provide continued free flow access onto Bussell Highway towards Bunbury
- Land remain within Greater Bunbury Region Scheme road corridor
- Safety / geometric design
- Aesthetics
- Cost





BUNBURY OUTER RING ROAD | PLANNING AND DEVELOPMEN

BUILDING OUR FUTURE

Option 1 – Y Interchange

- Free flow access to and from the south
- Significant bridge over BORR for Bussell Highway southbound
- Poor aesthetics
- Significant cost





Option 2 – Y Interchange (right hand merge)

- Free flow access to and from the south
- Reduced bridge extents compared to Option 1
- Traffic required to "weave" across Bussell Highway to access to Calinup Road
- Right hand merge is less safe than left hand merge

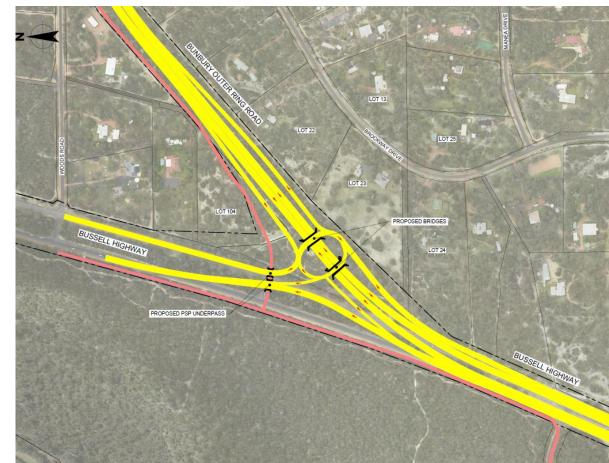




BUILDING OUR FUTURE

Option 3 – Grade Separated Roundabout

- Free flow access from the south to BORR and to Bunbury (Bussell Highway)
- Increased connectivity between BORR and Bussell Highway
- Reduced bridge
 requirements
- Improved aesthetics and operation and maintenance

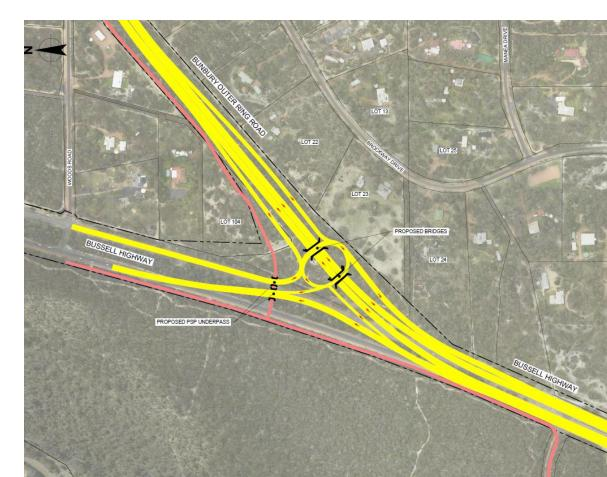




UILDING OUR FUTURE

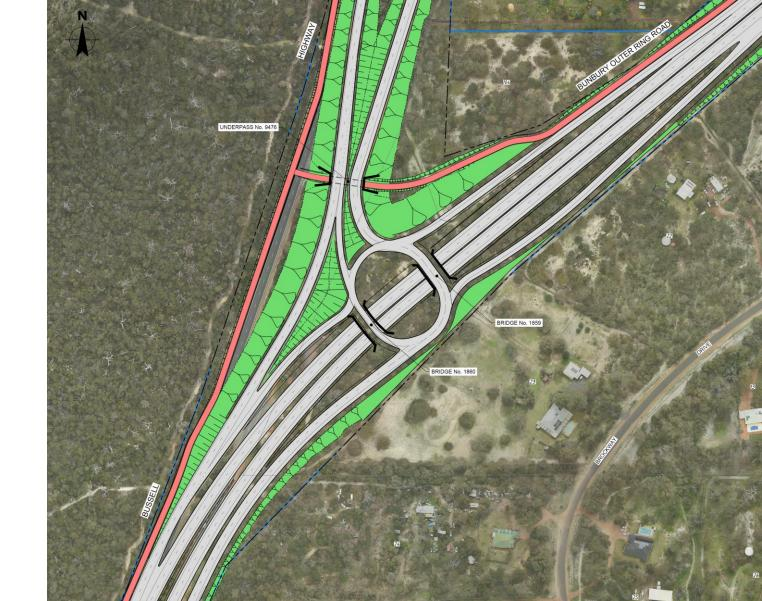
BORR / Bussell - Recommendation

- Recommended interchange option is Grade Separated Roundabout
- Improved network resilience
- Best aesthetic outcome
- Lowest construction cost compared to other options



BORR / Bussell Interchange

13





Local Access Arrangements Chris Mitchell

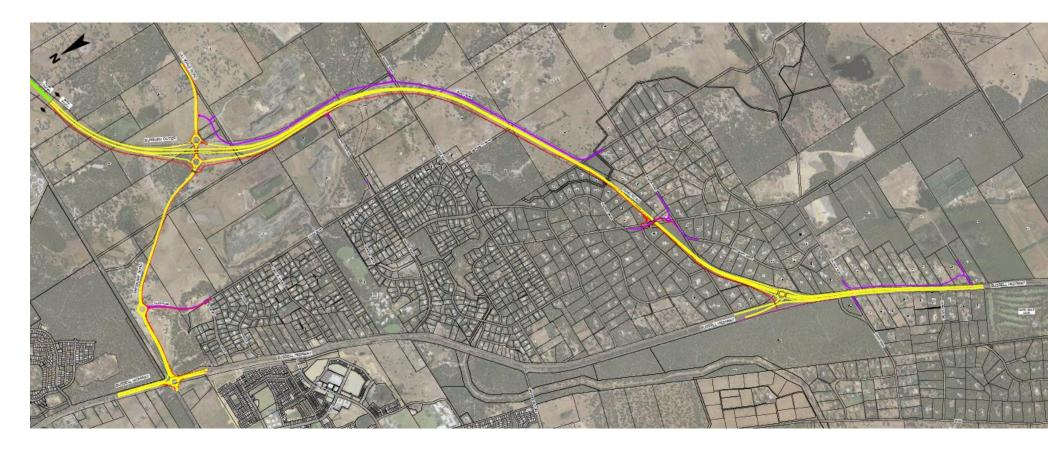




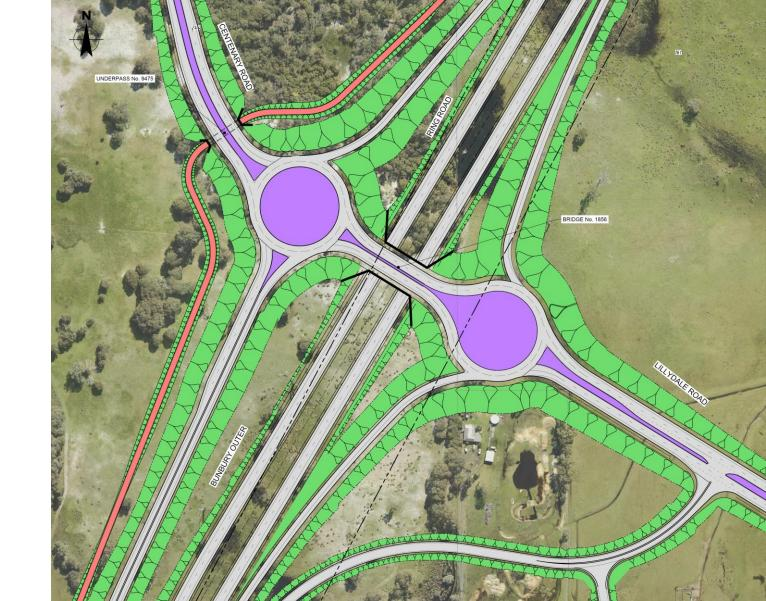
GOVERTIMENT

BUILDING OUR FUTURE

BORR Southern Access Strategy



BORR / Centenary Interchange

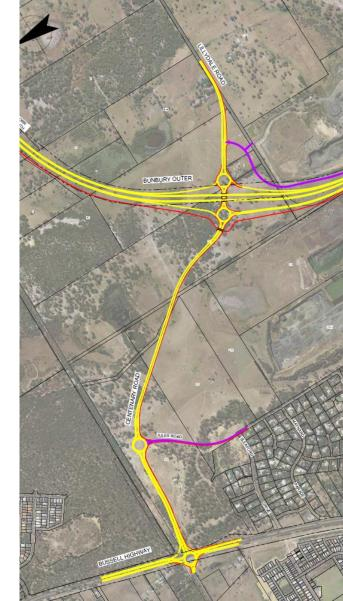


Key Elements

17

Jules Road Connection

- Ultimate Planning recommendation for Jules Road to be connected to Centenary Road
- Provides relief for right hand turning vehicles out of Gelorup onto Bussell Highway
- Provides alternative access in emergency event
- Designed for local traffic only, heavy vehicles to the quarry will use Allenville Road/ Hasties Road
- Provides good network resilience
- Further work to be carried out to determine if this is constructed in project case







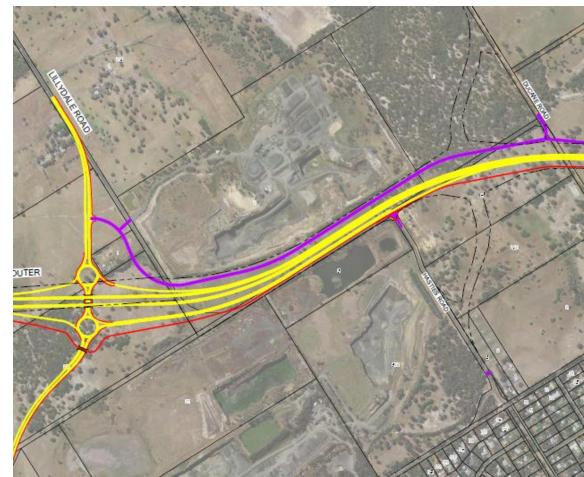
BUNBURY OUTER RING ROAD | PLANNING AND

BUILDING OUR FUTURE

Key Elements

Lillydale Road to Ducane Road

- Ultimate Planning recommendation to mitigate severance impacts
- Provides alternative access in emergency event
- Provides continuity of linkage from Jilley Road
- Provides good network resilience







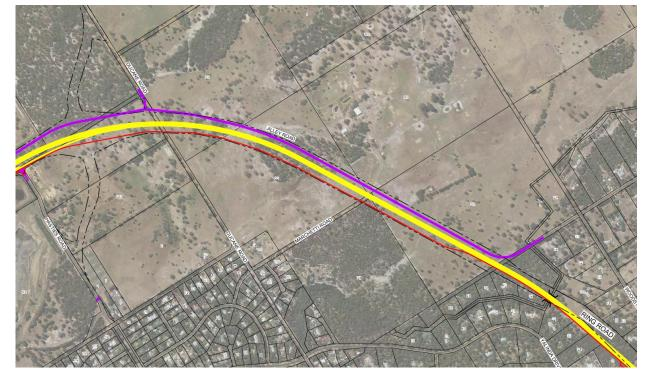
BUNBURY OUTER RING ROAD | PLANNING AND DEVELOPMEN

BUILDING OUR FUTURE

Key Elements

Ducane Road to Jilley Road

- Provides access to the south from Ducane Road
- Provides access to the North and east from Jilley Road
- Provides access to severed farmland
- Provides emergency access

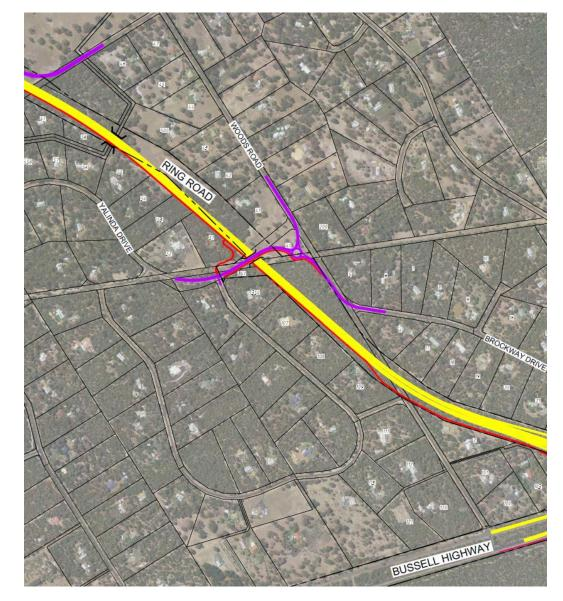


Key Elements

20

Yalinda Drive Bridge

- Maintains the single crossing of the existing road reserve
- Links Gelorup south to Gelorup north
- Provides central access







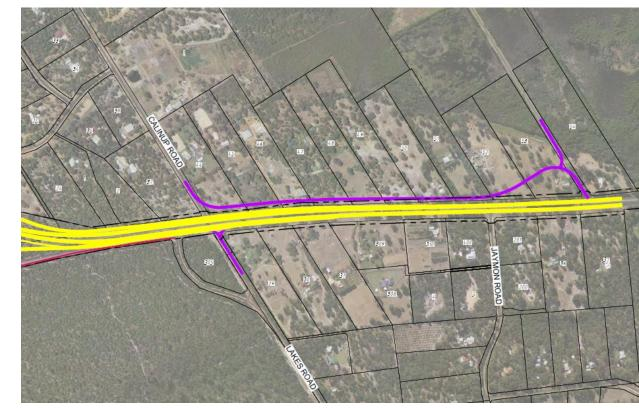
BUNBURY OUTER RING ROAD | PLANNING AND DEVELOPMEN

BUILDING OUR FUTURE

Key Elements

Bussell Highway Access

- Ultimately SW Freeway to Busselton
- Calinup service road full connection in project case
- Lakes Road (Left In / Left Out in project case)
- Minninup Road extension not required as part of BORR
- Intersection improvement at Jaymon Road





Heritage Update

Martine Scheltema



Southern Section – Aboriginal Heritage

- No registered sites in Gelorup
- One 'other heritage place' and two new sites (Gelorup Corridor, Paper Bark Wetland) recently lodged with DPLH
- Additional heritage surveys planned for October Aboriginal community members nominated by SWALSC / Gnaala Karla Booja Working Party
- Lodged sited to be considered by and Aboriginal Cultural Materials Committee this year.



CRG Member Round table



Next Steps