



BORR Northern and Central Sections Vegetation and Flora Study (BORR IPT 2020)



Bunbury Outer Ring Road Northern and Central Sections

Vegetation and Flora Study BORR-01-RP-EN-0002

Rev 1 30 January 2020



EXECUTIVE SUMMARY

The Commissioner of Main Roads Western Australia (Main Roads) is proposing to construct and operate the Northern and Central sections of the Bunbury Outer Ring Road (BORR) project (Figure 1, Appendix A). The BORR is a planned Controlled Access Highway linking the Forrest Highway and Bussell Highway, and will provide a high standard route for access to the Bunbury Port. The completed BORR will also provide an effective bypass of Bunbury for inter-regional traffic and freight, reducing traffic on the local road network, and facilitate proposed development to the east of the city of Bunbury.

BORR forms a major component of the planned regional road network for the Greater Bunbury area. The concept for the road was originally developed by Main Roads in the early 1970s.

The proposed BORR comprises three sections:

- 'BORR Northern Section' Forrest Highway to Boyanup-Picton Road
- 'BORR Central Section' Boyanup-Picton Road to South Western Highway (south), an existing 4 km section which was completed in May 2013, along with a 3 km extension of Willinge Drive southwards to South Western Highway
- 'BORR Southern Section' South Western Highway (near Bunbury Airport) to Bussell Highway.

This document refers to BORR Northern and Central Sections only. Main Roads commissioned the BORR IPT to undertake a biological assessment for BORR Northern and Central Sections (the Project). The purpose of the assessment was to delineate key flora and vegetation values within the survey area.

This report is subject to, and must be read in conjunction with, the limitations and assumptions contained throughout the report.

Key findings

Vegetation

• Twenty-five vegetation types as well as cleared areas, planted vegetation and rehabilitated areas were identified and described for the survey area. Vegetation condition varied throughout the survey area. The majority of the survey area was rated as Degraded to Completely Degraded (93.17 %). Vegetation rated as Very Good to Excellent had few weed species, structural layers present and showed few signs of disturbance, however, only occurred over 4 ha (0.12 %) of the survey area. Areas in Good condition (19 ha / 4.88 % of the survey area) had native vegetation in the upper, mid and ground layers resembling native structure but had obvious disturbances including weeds and dieback. The remainder of the road reserves and agricultural lands were rated as Degraded to Completely Degraded in condition.

Four conservation significant ecological communities were identified:

- Banksia Woodlands of the Swan Coastal Plain Threatened Ecological Community (TEC) listed as Endangered under the Environment Protection and Biodiversity Conservation Act 1999 (EPBC Act)
- Banksia dominated woodlands of the Swan Coastal Plain IBRA region Priority Ecological Community (PEC) – listed as Priority 3 by DBCA
- Claypans of the Swan Coastal Plain / Herb rich shrublands in claypans (SCP08) (TEC) and Dense shrublands on clay flats (FCT09) listed as Critically Endangered under the EPBC Act and Vulnerable under the *Biodiversity Conservation Act 2016* (BC Act)
- Corymbia calophylla Xanthorrhoea preissii woodlands and shrublands of the Swan Coastal Plain (FCT 3c) TEC listed as Endangered under the EPBC Act and Critically Endangered under the BC Act.



In addition, the vegetation unit along the Preston River is an example of a riverine community that has largely disappeared on the southern Swan Coastal Plain and is regionally significant.

Flora

Four hundred and fourteen flora species (including subspecies and varieties and un-identified species) representing 70 families and 210 genera were recorded from the survey area during the field surveys. This total comprised 299 native species and 115 introduced / planted flora species.

Of the introduced species, five are listed as Declared Pests under the *Biosecurity and Management Act 2007* and/or as a Weeds of National Significance. No EPBC Act or BC Act listed flora were recorded within the survey area. Five DBCA Priority-listed flora species were recorded *Shoenus* aff. *Ioliaceus* (Priority 2), *Chamaescilla gibsonii* (Priority 3), *Acacia semitrullata* (Priority 4), *Caladenia speciosa* (Priority 4) and *Eucalyptus rudis* subsp. *cratyantha* (Priority 4).

The likelihood of occurrence assessment post-field survey for conservation significant species concluded that five species are known to occur (including one species not identified in the desktop assessment) and eighteen species possibly occur within the survey area.



CONTENTS

1	INTRO	DDUCTION	1
	1.1	Project background	1
	1.2	Purpose of this report	1
	1.3	Project location	1
	1.4	Scope of works	2
	1.5	Relevant legislation	2
	1.6	Limitations and assumptions	2
2	METH	IODOLOGY	4
	2.1	Desktop assessment	4
	2.2	Field assessment	4
	2.3	Desktop and field assessment limitations	12
3	DESK	TOP ASSESSMENT	15
	3.1	Climate	15
	3.2	Province	15
	3.3	Geology, landforms and soils	15
	3.4	Hydrology	16
	3.5	Vegetation and flora	17
4	SUMI	MARY OF PREVIOUS VEGETATION AND FLORA SURVEYS	28
	4.1	Survey areas and methodology	28
5	VEGE	TATION AND FLORA FIELD SURVEY RESULTS	31
	5.1	Vegetation types	31
	5.2	Vegetation condition	50
	5.3	Threatened and Priority Ecological Communities	52
	5.4	Other significant vegetation	59
	5.5	Flora diversity	59
	5.6	Conservation significant flora	60
	5.7	Other flora of interest	65
	5.8	Introduced flora	65
6	REFER	RENCES	66



TABLE INDEX

Table 2-1	Flora and vegetation survey timing and effort	
Table 2-2	Data collected during the field survey	
Table 2-3	List of SWA quadrats used in PRIMER analysis	7
Table 2-4	Diagnostic characteristics and condition thresholds to determine Banksia Woodlands TEC	(TSSC
2016)	10	
Table 2-5	Field survey limitations	
Table 3-1	Geology and landform information for the survey area (Geological Survey of WA 2009)	
Table 3-2	Extents of vegetation associations mapped within the survey area (GoWA 2018b)	19
Table 3-3	Extent of vegetation complexes on the Swan Coastal Plain mapped within the survey	area
(GoWA 202	18c)	20
Table 3-4	Extent of vegetation complexes within Local Government Areas mapped within the survey	
(GoWA 202	18c)	20
Table 3-5	SWA dataset FCTs within 5 km of the survey area	21
Table 3-6	Threatened and Priority Ecological Communities identified in the desktop searches	22
Table 4-1	Summary of Previous Surveys	28
Table 4-2	Summary of the key findings of previous flora surveys	
Table 5-1	Recorded vegetation types	34
Table 5-2	Extent of vegetation condition ratings mapped within the survey area	50
Table 5-3	Status and Extent of TECs and PECs identified within the Survey area	
Table 5-4	Summary of field assessment for Banksia Woodland TEC	54
Table 5-5	Indicator species comparison between FCT 3c quadrats and BORR quadrat BN41	58
Table 5-6	Summary of conservation significant species recorded as occuring or potentially occuring v	within
or near the	survey area	64
FIGUR	ES INDEX – APPENDIX A	
Figure 1	Project locality	70
Figure 2	Survey area and sample locations	
Figure 3	Soil-landscape types within the survey area	
Figure 4	Hydrological aspects within the survey area	
Figure 5	Vegetation association mapping within the survey area	
Figure 6	Vegetation complex mapping within the survey area	
Figure 7	Biological constraints within the survey area	
Figure 8	Previous survey extents	
Figure 9	Vegetation types	
Figure 10	Vegetation condition and significant weeds	70
Figure 11	Conservation and other significant ecological communities and flora	



APPENDICES

Appendix A Figures

Appendix B Relevant Legislation, Background information, and Conservation Codes

Appendix C Desktop Searches

Appendix D Quadrat and Photo POint Data

Appendix F Vegetation Statistics
Appendix F Flora Species Data
Appendix G TEC Assessments

Appendix H Clay pans assessment (Ecoedge 2019)
Appendix I Flora Likelihood of Occurrence Assessment

Document Control					
Revision	Date	Description	Prepared	Reviewed	Approved
Α	04/04/2019	Draft for Main Roads Review	M. Toner	M. Braimbridge	МВ
0	20/05/2019	Final Document	M. Toner	M. Braimbridge	FH
В	19/12/2019	Final Document	M. Toner, J. Collins	M. Portman	FH
1	30/01/2020	Final Document	M. Jones, J. Collins	M. Portman	FH

Disclaimer

This document is and shall remain the property of BORR Team. The document may only be used for the purposes for which it was commissioned and in accordance with the Terms of Engagement for BORR Team. Unauthorised use of this document in any form whatsoever is prohibited.

© BORR Team 2018



1 INTRODUCTION

1.1 Project background

The Commissioner of Main Roads Western Australia (Main Roads) is proposing to construct and operate the Northern and Central sections of the Bunbury Outer Ring Road (BORR) project (Figure 1, Appendix A). The BORR is a planned Controlled Access Highway linking the Forrest Highway and Bussell Highway, and will provide a high standard route for access to the Bunbury Port. The completed BORR will also provide an effective bypass of Bunbury for inter-regional traffic and freight, reducing traffic on the local road network, and facilitate proposed development to the east of the city of Bunbury.

BORR forms a major component of the planned regional road network for the Greater Bunbury area.

The proposed BORR comprises three sections:

- 'BORR Northern Section' Forrest Highway to Boyanup-Picton Road
- 'BORR Central Section' Boyanup-Picton Road to South Western Highway (south), an existing 4 km section which was completed in May 2013, along with a 3 km extension of Willinge Drive southwards to South Western Highway
- 'BORR Southern Section' South Western Highway (near Bunbury Airport) to Bussell Highway.

This document refers to BORR Northern and Central Sections only.

1.2 Purpose of this report

The purpose of this study is to identify the vegetation and flora within the survey area in order to inform project design and environmental approvals.

The aim of the study was to:

- Identify, map and describe vegetation types
- Assess and map the condition of vegetation
- Identify and map the location of Threatened and Priority Ecological Communities
- Identify areas of high floristic value including those that provide habitat for conservation significant flora, wetland / riparian vegetation, vegetation types that are poorly represented and those with high diversity
- Map the location of conservation significant species.

1.3 Project location

1.3.1 Survey area

The 2018 survey area assessed in this flora and vegetation study covers approximately 1,128 hectares (ha) and includes existing road reserves, agricultural land and native vegetation. The *Diuris drummondii* survey was restricted to suitable areas within the Project Development Envelope (PDE). The PDE is approximately 624.63 ha and contained within the wider survey area.

In 2019, additional targeted surveys were completed for the referral boundary. This included those within the 2018 survey area and additional areas not previously surveyed. The total revised survey area for the Project was 1166.83 ha.

The survey area, quadrat, and photopoint locations are mapped in Figure 2, Appendix A.



1.3.2 Study area

A study area was defined for the desktop based searches of the assessment and includes a 5 km buffer of the survey area for the purpose of flora and vegetation database searches.

1.4 Scope of works

The scope of works for the flora and vegetation survey included:

- A desktop review of publically available information and relevant reports to determine the environmental values of the survey area
- A botanical survey (survey area) to identify:
 - Vegetation community types present, including presence of any Threatened or Priority
 Ecological Communities (TECs or PECs) or other significant vegetation
 - Vegetation condition, including the location of any Weeds of National Significance (WONS) or Declared Weeds
 - Flora species present including introduced species
 - The presence or potential presence of any Threatened or Priority Flora
- Preparation of a report (this document) that:
 - Documents the results of the desktop assessment and field survey, including mapping
 - Identifies and discusses potentially occurring significant flora and vegetation communities
- Provision of spatial files in GIS format.

1.5 Relevant legislation

In Western Australia (WA) significant communities, and flora and fauna are protected under both Federal and State Government legislation. In addition, regulatory bodies also provide a range of guidance and information on expected standards and protocols for environmental surveys.

An overview of key legislation and guidelines, conservation codes and background information relevant to this project are provided in Appendix B.

1.6 Limitations and assumptions

This report has been prepared by BORR IPT for Main Roads and may only be used and relied on by Main Roads for the purpose agreed between BORR IPT and the Main Roads as set out in section 1.2 of this report.

BORR IPT otherwise disclaims responsibility to any person other than Main Roads arising in connection with this report. BORR IPT also excludes implied warranties and conditions, to the extent legally permissible.

The services undertaken by BORR IPT in connection with preparing this report were limited to those specifically detailed in the report and are subject to the scope limitations set out in the report.

The opinions, conclusions and any recommendations in this report are based on conditions encountered and information reviewed at the date of preparation of the report. BORR IPT has no responsibility or obligation to update this report to account for events or changes occurring subsequent to the date that the report was prepared.

The opinions, conclusions and any recommendations in this report are based on assumptions made by BORR IPT described in this report. BORR IPT disclaims liability arising from any of the assumptions being incorrect.

BORR IPT has prepared this report on the basis of information provided by Main Roads and others who provided information to BORR IPT (including Government authorities), which BORR IPT has not



independently verified or checked beyond the agreed scope of work. BORR IPT does not accept liability in connection with such unverified information, including errors and omissions in the report which were caused by errors or omissions in that information.

The opinions, conclusions and any recommendations in this report are based on information obtained from, and testing undertaken at or in connection with, specific sample points. Site conditions at other parts of the site may be different from the site conditions found at the specific sample points.

Investigations undertaken in respect of this report are constrained by the particular site conditions, such as the location of infrastructure, services and vegetation, and access. As a result, not all relevant site features and conditions may have been identified in this report.

Site conditions may change after the date of this Report. BORR IPT does not accept responsibility arising from, or in connection with, any change to the site conditions. BORR IPT is also not responsible for updating this report if the site conditions change.

This report has assessed the flora values within the survey area, as shown in Figure 1, Appendix A. Should the survey area change or be refined, further assessment may be required.



2 METHODOLOGY

2.1 Desktop assessment

Prior to the commencement of the field survey, a desktop assessment was undertaken to identify relevant environmental information pertaining to both the survey area and study area and to assist in survey design. The desktop assessment involved a review of:

- The Department of the Environment and Energy (DEE) Protected Matters Search Tool (PMST) to identify communities and species listed under the *Environment Protection and Biodiversity* Conservation Act 1999 (EPBC Act) potentially occurring within the study area (DEE 2018a) (Appendix C)
- The Department of Biodiversity, Conservation and Attractions (DBCA) TEC and PEC database to determine the potential for significant ecological communities to be present within the study area (provided by Main Roads)
- The DBCA NatureMap database for flora species previously recorded within the study area (DBCA 2007–) (Appendix C)
- The DBCA Threatened (Declared Rare) and Priority Flora database (TPFL) and the WA Herbarium database (WAHERB) for Threatened and Priority flora species listed under the *Biodiversity* Conservation Act 2016 (BC Act) (which replaced the Wildlife Conservation Act 1950) or listed as priority by DBCA, previously recorded within the study area (provided by Main Roads)
- Additional Threatened (Declared Rare) and Priority Flora regional dataset records provided DBCA's flora officer
- Existing datasets including previous vegetation mapping of the survey area, aerial photography, geology/soils and hydrology information to provide background information on the variability of the environment, likely vegetation units and to identify areas with potential to contain TECs, PECs, and Threatened and Priority listed flora species
- Previous studies undertaken within or in close proximity to the survey area (provided by Main Roads)

2.2 Field assessment

GHD botanists completed a detailed vegetation and flora assessment of the survey area in August, September (spring) and November 2018. A targeted *Diuris drummondii* (Tall Donkey Orchid) survey was also completed in December 2018. A targeted *Drakaea* survey of selected sites was also completed in August 2019. In addition a targeted survey for TECs and confirmation of vegetation types in previously unsurveyed gaps in the survey area was also undertaken in August 2019 (Table 2-1).

Ecoedge (2019) undertook a claypan threatened ecological community assessment in July-August 2019 (Table 2-1).

The field survey was undertaken to verify the results of the desktop assessment, identify and describe the dominant vegetation units, assess vegetation condition, and identify and record vascular flora species present at the time of survey. Searches for conservation significant or other significant ecological communities and flora species were also undertaken during the field survey.

A dieback survey for the survey area was also completed (GS Biologic 2018) to inform the assessment of the condition of vegetation units identified.



Table 2-1 Flora and vegetation survey timing and effort

Date	Survey effort	Field team
20 – 22 August 2018	Late winter / early spring reconnaissance assessment of wetland areas within the survey area	Two senior botanists
17 – 20 September 2018	Spring detailed survey within the survey area	Two senior botanists and two ecologists
21 November 2018	Late spring detailed survey within the survey area	One senior botanist and one ecologist
17 – 19 December 2018	<i>Diuris drummondii</i> targeted search of 20 locations within the PDE	Two senior botanists and one ecologist
19 – 30 August 2019	Drakaea targeted search of 6 locations. Targeted surveys for TECs. Confirm vegetation types in previously unsurveyed gaps in the survey area	One senior botanist (GHD) and one botanist (Ecoedge)
26 July – 1 August 2019	Claypan Threatened Ecological Community Assessment (Ecoedge 2019)	One senior botanist and one botanist (Ecoedge 2019)

The survey methodology employed by GHD was undertaken with reference to the Environmental Protection Authority (EPA) *Technical Guidance – Flora and Vegetation Surveys for Environmental Impact Assessment* (EPA 2016).

Data collection

Field survey methods involved a combination of sampling quadrats and photographic reference points located in identified vegetation units and traversing the survey area by foot / vehicle. In total, 38 non-permanent quadrats and 159 photographic reference points (PPs) were described throughout the survey area (Figure 2, Appendix A). Quadrat and PP data is provided in Appendix D.

Quadrats (measuring 10 m x 10 m – area of 100 m²) were located within each identified vegetation unit. A minimum of three quadrats were located within each identified vegetation unit, where possible. For several of the vegetation types, their occurrence was restricted to two or less locations. These vegetation types did not have three quadrats (i.e. there was insufficient representation of the vegetation unit across the survey area to allow for more quadrats). Some of the vegetation types were only present in either a Degraded or Completely Degraded condition. The survey method for these vegetation types was to use PPs. At each PP, the vegetation type / condition was noted and searches for native flora via walking traverses was undertaken.

Field data at each quadrat was recorded on a pro-forma data sheet and included the parameters detailed in Table 2-2.



Table 2-2 Data collected during the field survey

Aspect	Measurement			
Collection attributes	Site code, personnel/recorder; date, quadrat dimensions, photograph of the quadrat.			
Physical features	Aspect, slope, landform, soil attributes, ground surface cover, leaf and wood litter.			
Location	Coordinates recorded in GDA94 datum using a hand-held Global Positioning System (GPS) tool to accuracy approximately ± 5 m.			
Vegetation condition	Vegetation condition was assessed using the condition rating scale adapted by EPA (2016) for the South West Botanical Province.			
Disturbance	Level and nature of disturbances (e.g. weed presence, fire and time since last fire, impacts from grazing, exploration activities).			
Flora	List of dominant flora from each structural layer. List of all species within the quadrat including stratum, average height and cover (using National Vegetation Information System (NVIS))			

A flora inventory was compiled from species listed in described quadrats, PPs and from opportunistic floristic records throughout the survey area.

Vegetation units

Vegetation units were identified and boundaries delineated using a combination of aerial photography, topographical features, field data/observations and statistical analyses.

Vegetation units were described based on structure, dominant species and cover characteristics as defined by quadrat data and field observations. Vegetation unit descriptions follow NVIS and are consistent with NVIS Level V (Association). At Level V up to three species per stratum are used to describe the association (ESCAVI 2003).

Statistical analyses

PRIMER v6 (Clarke and Gorley 2006) was used to examine the similarity between sites using collected data. A presence/absence matrix was created of all species (including perennials and annuals) present in BORR IPT quadrats. The dissimilarity between quadrats was determined using the Bray-Curtis measure and the Resemblance function in PRIMER. A Cluster analysis (using Agglomerative Hierarchical Clustering technique) based on group average was undertaken using the Bray-Curtis similarity matrix and results presented as a dendrogram (Appendix E). In addition, a nonmetric multidimensional scaling analysis (MDS) was undertaken using the Bray-Curtis similarity matrix and results presented as a two dimensional scatter plot. Analysis was run using three scenarios:

- All species (base quadrat data)
- Native species only (weed species removed from each quadrat)
- Species that occur only once (singles) removed from each quadrat.

The outputs of the PRIMER analysis were used to inform decisions on vegetation units.

Comparison of vegetation units with regional datasets

Statistical analysis

The SWA dataset (accessed through *NatureMap*) is derived from a database compiled and maintained over many years, combining the results of a number of floristic studies (conducted between 1990 and



1996) on plant communities of the Swan Coastal Plain (SWA) Bioregion, south of Moore River. The SWA dataset includes sampling site details, the flora collected at these sampling sites and the floristic community type (FCT) assigned to these sampling sites. The taxonomy of the flora in the SWA dataset used is current as of December 2018 (updated by GHD).

PRIMER v6 (Clarke and Gorley 2006) was used to compare the BORR IPT quadrats to existing data (where available) for FCTs described on the SWA. SWA site locations within a 5 km buffer of the survey area were located and the FCTs represented by these sites were identified. Additional SWA quadrats were also selected for TECs and PECs that were identified in the desktop assessment but did not have quadrats within the 5 km buffer. All site locations for these FCTs from the SWA dataset were extracted, along with those identified in the desktop searches (e.g. TEC and PEC searches).

Representative quadrats from each FCT selected for the analysis are shown in Table 2-3.

The BORR IPT and SWA dataset quadrat data was combined, reconciled to align nomenclature and a presence/absence matrix created of all species (including perennials and annuals). Singleton species (those occurring in only one quadrat) were removed from the matrix as well as species that were only identified to family or genus level. The dissimilarity between quadrats was determined using the Bray-Curtis measure and the Resemblance function in PRIMER. A Cluster analysis (using Agglomerative Hierarchical Clustering technique) based on group average was undertaken using the Bray-Curtis similarity matrix and results presented as a dendrogram. In addition, a nonmetric multi-dimensional analysis (MDS) was undertaken using the Bray-Curtis similarity matrix and results presented as a two dimensional scatter plot. A factor was added to the output to define sample groups by FCT. The outputs of the PRIMER analysis were used to inform decisions on vegetation units.

It is noted that PRIMER can be limited in use for this purpose as analysis is based on all species recorded in quadrats and does not take into account dominance of species. Further interpretation of statistical results, coupled with multiple field surveys and desktop information is needed to determine whether the vegetation units are representative of a certain FCT.

Table 2-3 List of SWA quadrats used in PRIMER analysis

Floristic Community Type Name and ID	Status	Quadrats
Southern Corymbia calophylla woodlands on heavy soils (1b)	TEC	AMBR-1, AMBR-4, AMBR-6, AMBR-9, AMBRAL-1, CAPEL-5, CARB-1, CARB-2, CARB-4, R116703, YALLIN-1, YOON-1
Corymbia calophylla – Xanthorrhoea preissii woodlands and shrublands (3c)	TEC	DUCK-1, DUCK-2, ELLEN-6, PEARCE-2, talb1, talb12, talb13, talb4, WATER-3, yarl01
Melaleuca preissiana damplands (4)		AMBR-3, C58-1, CAPEL-3, dian02, FL-1, FL-9, GUTHR-1, Hamp01, kailis03, KOOLI-1, Light03, low14a, LYONS-1, MELA-1, MGK02, MUK02, PAYNE-1, Plant02, PLINE-4, R116701, Ravs01, rowe02, white03, WHITE-2
Mixed shrub damplands (5)		AUSTB-4, AUSTB-5, GUTHR-4, Hamp02, HARRY-3, jand06, low08, low09a, low09b, Mill01, MILT-1, PAGA-1, PAGA-3, perth02, pinj09, PLINE-5, Swamp01, vines02
Weed dominated wetlands on heavy soils (6)		card10, card11, card4, ELLEN-7, much02, PEARCE -1, Sunday01, TWIN-1, TWIN-2, TWIN-3, TWIN-4
Herb rich saline shrublands in clay flats (7)	TEC ^	AUSTB-1, BAMBUN-1, BAMBUN-3, BULL-6, BULL-8, CARAB-2, FISH-1, FISH-2, gosn10, mrnp01, mrnp03, MUCK-2, Punr01, RUAB-4, Swamp02, WN021MNR, YOON-3, YULE-5



Floristic Community Type Name and ID	Status	Quadrats
Herb rich shrublands in claypans (8)	TEC ^	C58-3, FL-3, FL-7, gosn08, Hay01, MEELON-1, MEELON-2, MUD-2, MUD-3, MUD-6, MUD-7, MUD-9, waro 03, waro 04, WATER-4
Dense shrublands on clay flats (9)	TEC ^	brick4, BYRD-1, DUCK-3, MANEA-1, Pind02, welr02, WONN-3, yarl02
Wet forests and woodlands (11)		AUSTB-3, beel03, BULL-12, C71-1, CARAB-3, HARRY-6, hymus01, hymus02, low10b, MODO-3, rowe01, TWIN-11, yuri04
Deeper wetlands on heavy soils (13)		C58-2, CAPEL-4, McLART-1, MILT-2, PAGA -2, RUAB -3, WATER-1, WATER-2
Melaleuca rhaphiophylla – Gahnia trifida seasonal wetlands (17)		Chid056, cool 01, cool 04, cool 11, ELLIS-1, Hay02, leda03, leda04, LESCH-6, MTB-5, PAGA-5, Possum5
Shrublands on calcareous silts (18)	TEC	boot01, boot03, ELE13, ELLIS-2, ELLIS-3, Hay05, xbeer02
Central Banksia attenuata – Eucalyptus marginata woodlands (21a)	PEC *	AUSTRA-1, BULLER-1, C71-2, C71-3, CAPEL-7, CLIFT01, CORON-1, CRAMPT-1, CRAMPT-2, DRAIN-1, FL-4, gelor02, Hamp03, KEME-2, KOOLI-2, MANEA-2, MGK01, MILT-6, NINE-2, PLINE-3, REDL-1, RIVD-2, Sunday02
Southern <i>Banksia attenuata</i> woodlands (21b)	PEC *	boyan01, buffer01, CAPEL-1, CAPEL-2 CARB-3, dard02, gibson01, kelly02, MANEA-3, MGK03, MGK04, R116702, RUAB-1, RUAB-2
Southern Eucalyptus gomphocephala and/or Agonis flexuosa woodlands (25)	PEC **	bold16, bunb01, C71-4, colriv01, CORON-2, gelro01, GMaid01, GMaid02, GMaid03, GMaid04, KEME-1, LYONS-2, MEAL-1, MINN-1, MINN-2, MINN-3, much04, MYALUP-2, NMaid05, tokyu01, vines01, yela03
Astartea aff. fascicularis/ Melaleuca species dense shrublands (S01)		Cavs07, Della01, gosn06, pinj15, raven04, Swamp03, yang03
Acacia saligna wetlands (S05)		ELE09, ELE10, ELE35, ELE36, Hay03, Hay04
Low lying <i>Banksia attenuata</i> woodlands or shrublands (21c)	PEC*	5C07, BULLER-3, DEJONG02, dillo01, ELE02, ELE22, ELE25, ELE27, ELE29, FL-5, FL-6, hymus03, hymus04, jand05, KEME-3, low01, low06a, low06b, low07, MODO-2, PLINE-7, raven03, SF03, TWIN-7, TWIN-8, white05, YULE-3
Shrublands on dry clay flats (10a)	TEC^	C58-4, FISH-3, FISH-4, FL-2, gosn11, KOOLJ-6, KOOLJ-7, pinj10, Plant01, Punr03, waro-5, YULE-4
Quindalup Eucalyptus gomphocephala and/or Agonis flexuosa woodlands (30b)	PEC	LESCH-1, LESCH-2, LESCH-3, LESCH-4, LESCH-5, NMaid04, PEPB-1, pip01, Possum3, Possum4

[^] A component of the Critically Endangered Claypans of the Swan Coastal Plain EPBC listed TEC.

^{*} A component of the Endangered *Banksia* Woodlands of the Swan Coastal Plain EPBC listed TEC.

^{**} Can be a component of the Endangered *Banksia* Woodlands of the Swan Coastal Plain EPBC listed TEC.



Vegetation condition

The vegetation condition was assessed and mapped in accordance with the vegetation condition rating scale for the South West and Interzone Botanical Provinces of Western Australia (devised by Keighery (1994) and adapted by EPA (2016)). The scale recognises the intactness of vegetation and consists of six rating levels. The vegetation condition rating scale is located in Appendix B.

Flora identification and nomenclature

Species well known to the survey botanists were identified in the field; all other species were collected and assigned a unique collection number to facilitate tracking. All specimens collected during the field assessment were dried and processed in accordance with the requirements of the WA Herbarium. Species were identified by a consultative taxonomist at the herbarium using taxonomic literature, electronic keys and online electronic databases.

The conservation status of all recorded flora was compared against the current lists available on FloraBase (WA Herbarium 1998–) and the EPBC Act Threatened species database provided by DEE (2018b).

Nomenclature used in this report follows that used by the WA Herbarium as reported on FloraBase (WA Herbarium 1998–).

Targeted surveys for Threatened Ecological Communities (TEC)

Targeted surveys for the presence of TECs were undertaken by identifying vegetation units and delineating boundaries using a combination of aerial photography, topographical features, field data/observations and statistical analyses (multivariate analyses). Vegetation units were described based on structure, dominant species and cover characteristics as defined by quadrat data and field observations.

Clay pans of the Swan Coastal Plain TEC assessment

A survey of clay pans of the Swan Coastal Plain TECs was undertaken by Ecoedge (2019) across 3.65 ha of vegetation potentially containing claypan TECs. Potential claypan TECs described based on structure, dominant species and cover characteristics as defined by quadrat and relevé data and field observations (Ecoedge 2019).

Corymbia calophylla - Xanthorrhoea preissii woodlands and shrublands of the Swan Coastal Plain (FCT 3c) TEC

Targeted surveys for the presence of *Corymbia calophylla - Xanthorrhoea preissii* woodlands and shrublands of the Swan Coastal Plain ecological community were undertaken. Potential occurrences were described based on structure, dominant species and cover characteristics by using quadrat sampling and field observations. Statistical analyses (multivariate analyses) was undertaken as well as comparisons of recorded species against Gibson *et al.* 1994 species recorded from FCT 3c quadrats and soil/landform characteristics.

Banksia Woodlands of the Swan Coastal Plain (TEC/PEC)

Targeted surveys for the presence of the Banksia Woodlands of the Swan Coastal Plain were undertaken. Potential occurrences were described based on structure, dominant species, condition and cover characteristics by using quadrat sampling and field observations.

The Banksia Woodlands of the Swan Coastal Plain was listed in September 2016 as an Endangered TEC under the EPBC Act. The Commonwealth TEC encompasses a number of FCTs, some of which area also listed as State TECs/PECs.

To determine extent and boundaries key diagnostic characteristics and condition thresholds to determine Banksia Woodlands TEC as outlined in Threatened Species Scientific Community (TSSC)



Approved Conservation Advice (TSSC 2016). The TSSC (2016) describes the key structural features of the community as:

- A prominent tree layer of Banksia, with scattered eucalypts and other tree species often present among, or emerging above, the canopy
- The understorey is a species rich mix of sclerophyllous shrubs, graminoides and forbs
- High endemism and considerable localised variation in species composition across its range.

The TSSC (2016) provides guidance for determining whether the TEC is present. These criteria are summarised in Table 2-4.

Table 2-4 Diagnostic characteristics and condition thresholds to determine Banksia Woodlands TEC (TSSC 2016)

Diagnostics characteristics / condition thresholds	Criteria
Floristic Community	Location and physical environment:
Туре	Occurs in the SCP IBRA Bioregion
	Soil and landform:
	 Typically occurs on well drained, low nutrient soils on sandplain landforms, particularly in deep Bassendean and Spearwood sands and occasionally on Quindalup sands.
	Structure:
	• The community is a low woodland to forest, but may also include shrubland, open woodland or forest under some classification systems. The percentage canopy cover is more than 2% and typically less than 50%. The structure and appearance may also vary due to disturbance history.
	Composition:
	• The canopy is commonly dominated by <i>Banksia attenuata</i> and or <i>B. menziesii</i> . Other <i>Banksia</i> species that dominate include <i>B. prionotes</i> or <i>B. ilicifolia</i> . The patch must include at least one of these diagnostic species.
Vegetation condition ¹ and minimum patch size	 Pristine – no minimum Excellent – 0.5 ha Very Good – 1 ha Good – 2 ha.

Areas of potential TEC were identified through the desktop review (including soils mapping), previous surveys in the area (GHD 2015a, Biota 2018, Ecoedge 2018), initial site reconnaissance visit and aerial photography. These areas were assessed (using quadrats and traverses) during the 2018 and 2019 surveys.

Surveys for conservation significant flora

Prior to the field survey, information obtained from the desktop assessments (e.g. aerial photography, geology, soils and topography data, EPBC Act PMST, TPFL, NatureMap and the WAHERB databases search results) was reviewed to determine conservation significant flora species, including for

-

¹ As per the Keighery (1994) condition scale presented in Bush Forever (Government of Western Australia 2000).



Caladenia sp, potentially present within the study area and locations. Additionally, ecological information (e.g. habitat, associated flora species and phenology) was sourced from FloraBase (WA Herbarium 1998–) to provide further details.

Potential habitats and locations of previous records were searched by opportunistic sampling. Locations within the survey area with differing hydrology, fire or disturbance history to the surrounding areas were also searched where identified. Where individuals were identified, the location and number of plants present were recorded using handheld GPS units.

Diuris drummondii survey

A targeted survey was completed for *Diuris drummondii*. The field survey was undertaken in reference to the Commonwealth of Australia - Draft Orchid Survey Guidelines (2013) and the methodology was discussed with Mr Andrew Webb (DBCA Flora Officer) prior to commencing the field work. The methodology employed involved:

- Identification of potential habitat this was based on the vegetation mapping and field observations during the spring surveys. Sites selected were within swamps / dampland areas within the PDE (Figure 1, Appendix A). Areas that had been completely cleared, heavily grazed paddocks that did not contain remnant vegetation, were excluded from the survey
- Prior to the field survey, Mr Andrew Webb confirmed that D. drummondii was flowering in the Bunbury region and one of the known sites (outside of the survey area) was visited to confirm that the species was in flower
- Surveys involved two senior botanists and a field ecologist, sites were traversed on foot with:
 - Higher quality habitat (sites that retained structure (had a upper / mid or ground layer that comprised native species) traversed on a parallel grid (at a 5-10 m intervals)
 - Lower quality sites (sites that were almost completed cleared / or contained scattered native sedged (such as *Juncus pallidus*) but were grazed and had high visibility through the ground layer were traversed via meander surveys
- In total, 72 person hours were spent surveying for *D. drummondii*.

Figure 2, Appendix A shows the survey sites assessed and track logs.

Drakaea survey

A targeted survey was completed for *Drakaea elastica* and *D. micrantha*. The field survey was undertaken in reference to the Commonwealth of Australia - Draft Orchid Survey Guidelines (2013) and the methodology was discussed with Mr Andrew Webb (DBCA Flora Officer) prior to commencing the field work. The methodology employed involved:

- Identification of potential habitat this was based on the vegetation mapping and field
 observations during the spring surveys. Sites selected were nearby swamps / dampland areas and
 contained Kunzea thickets with Banksia woodlands within the PDE (Figure 9, Appendix A). Areas
 that had been completely cleared, heavily grazed paddocks that did not contain remnant
 vegetation, were excluded from the survey
- Surveys were undertaken in mid to late August to coincide with the presence of *D. elastica* (and *D. micrantha*) leaf being conspicuous and detectable in the field
- Surveys involved a senior botanist and a botanist, sites were traversed on foot with:
 - Higher quality habitat (sites that retained structure (had a upper / mid or ground layer that comprised native species) traversed on a parallel grid (at 10 m intervals)
 - Lower quality sites (sites that were almost completed cleared / or contained scattered native species but were grazed and had high visibility through the ground layer were traversed via meander surveys
- In total, 80 person hours were spent surveying for D. elastica and D. micrantha.



Targeted surveys for conservation listed *Caladenia* sp were undertaken during the targeted searches for *Drakaea* sp in Banksia woodland habitat, which includes VT19 and 20.

Figure 2, Appendix A shows the survey sites assessed and track logs.

2.3 Desktop and field assessment limitations

2.3.1 Desktop

The EPBC Act PMST is based on bioclimatic modelling for the potential presence of species. As such, this does not represent actual records of the species within the area. The records from the DBCA searches of Threatened and Priority Flora provide more accurate information for the general area. However, some records of collections cannot be dated or are plain text interpretations of locations which can misrepresent the current range of Threatened or Priority species.

2.3.2 Field

The EPA (2016) Technical Guide states flora survey reports for environmental impact assessment in WA should contain a section describing the limitations of the survey methods used. The limitations and constraints associated with this field survey are discussed in Table 2-5. Based on this assessment, the present survey effort has not been subject to any constraints which affect the thoroughness of the assessment and the conclusions which have been formed.

Table 2-5 Field survey limitations

Aspect	Constraint	Comment	
Aspect	Constraint	Comment	
Sources of information and availability of contextual information.	Nil	 Adequate information is available for the survey area, this includes: Broad scale (1:250,000) mapping by Beard (1979), Heddle et al. (1980) and Webb et al. (2016) Regional biogeography (Mitchell et al. 2002) Previous flora surveys within and adjacent to the survey area (see section 4). 	
Scope (what life forms were sampled etc.)	Nil	Vascular flora was sampled during the survey. Non-vascular flora were not surveyed.	
Proportion of flora collected and identified (based on sampling, timing and intensity)	Nil	The detailed vegetation and flora survey was undertaken from 20 August 2018 to 19 December 2018. Targeted flora surveys were undertaken between 19 - 30 August 2019. The survey included early spring, mid-spring, late spring and summer survey periods. The flora recorded from the field survey is detailed in section 5.5 and a full flora species list is provided in Appendix F. The portion of flora collected and identified was considered moderate to high, based on survey effort and timing.	
Flora determination	Minor	Flora determination was undertaken by the GHD botanists in the field and consulting taxonomist at the WA Herbarium. 87% of species were identified to a species level. One species could only be identified as a moncot, 30 species could be identified / tentatively identified to genus level only (eight of these were weeds) and 16 species could be tentatively identified to species level, due to lack of flowering and/or fruiting material required for identification. Five of the orchid records could not be confirmed to species level due to a lack of key diagnostic features (flowering parts). It is likely this	



Aspect	Constraint	Comment	
		group is under-represented as they are cryptic, perennial species and not all known species would have been flowering during the survey period.	
Completeness and further work which might be needed (e.g. was the relevant area fully surveyed)	Minor	Access to the survey area was made by vehicle tracks which extended along the site. The majority of vegetated areas within the survey area were traversed on foot. Information gained from the survey was extrapolated across those small sections of the survey area not accessed on foot during the field survey to assist with determining the vegetation units and condition.	
Mapping reliability	Minor	The vegetation was mapped using high-resolution ESRI aerial imagery obtained from Landgate, topographical features, previous broad scale mapping and field data. Data was recorded in the field using hand-held GPS tools (e.g. Samsung tablets with ArcGIS collector and Garmin GPS). Certain atmospheric factors and other sources of error can affect the accuracy of GPS receivers. The Garmin GPS units used for this survey are accurate to within ±5 metres on average. Therefore the data points consisting of coordinates recorded from the GPS may contain inaccuracies.	
Timing/weather/ season/cycle	Nil	The field surveys were conducted between 20 August and 19 December 2018. Targeted flora surveys were undertaken between 19 - 30 August 2019. The closest weather recording station to the survey area is Bunbury (No. 9965) (Bureau or Meteorology (BoM) 2019). As shown in Plate 1, section 3.1 the long-term average (LTA) rainfall is lower than the 2018 period for June and July, with the 2018 period recording lower rainfall averages in September, November and December. The temperature statistics indicate that the 2018 minimum and maximum temperatures were consistent with the LTAs. The weather conditions recorded during the survey periods are considered unlikely to have impacted upon the vegetation and flora survey. The survey timing was considered appropriate for the flora field survey.	
Disturbances (e.g. fire, flood, accidental human intervention)	Nil	The survey area is largely located in an agricultural setting and as such has had previous land clearing. At the time of the survey no other disturbance such as fire / flooding etc. were present.	
Intensity (in retrospect, was the intensity adequate)	Nil	The vascular flora of the survey area was sampled in accordance with EPA (2016); a minimum of three quadrats per vegetation type were established (where possible) along with PPs to supplement the data. The survey area was sufficiently covered by the botanists during the survey.	



Aspect	Constraint	Comment
Resources	Nil	Adequate resources were employed during the field survey. Field survey teams consisted of one senior botanist (more than 10-15 years' experience) and a field ecologist (2+ years' field experience). In total, 12 field survey team days were spent undertaking vegetation and flora surveys. An additional three days by two senior botanists and one field ecologist were deployed for the targeted <i>Diuris drummondii</i> survey.
Access restrictions	Nil	The survey area included private properties, the BORR IPT arranged site access. However, not all properties were accessed for the survey. In some instances, access within and across properties was restricted due to biosecurity, electric fences and cattle. In these instances vegetation types and conditions were extrapolated from aerial photography / soil and landscape information and nearby survey points.
Experience levels	Nil	The botanists who executed the survey are practitioners suitably qualified and experienced in their respective fields. Senior Botanists have over 10-15 years' experience undertaking flora surveys within WA, including the southwest and Swan Coastal Plain. Senior Botanists have previously undertaken targeted Threatened orchid surveys on the Swan Coastal Plain and are highly familiar with the species taxonomy and habitat requirements. Field support staff (ecologists/botanists) have 2 – 4 years field experience.



3 DESKTOP ASSESSMENT

3.1 Climate

The Bunbury area experiences a Mediterranean climate and is characterised by warm, dry summers and cool, wet winters. Rainfall is largely received during the winter months as a result of cold fronts that regularly cross the South West coast. The closest BoM weather station is Bunbury (site number 009965) (BoM 2019). Climate statistics for the Bunbury weather station have been presented in Plate 1.

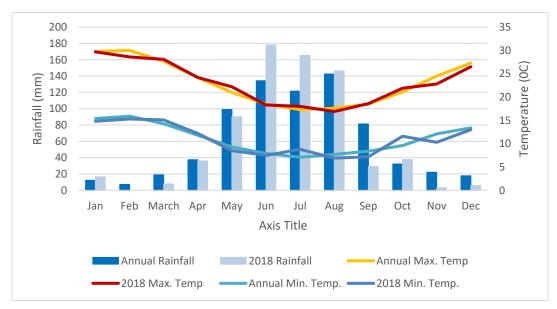


Plate 1 Climate statistics for Bunbury Weather Station (No. 9965) Annual and 2018 records

Note: April and May data for Bunbury Weather Station not available at time of writing therefore data from Australind weather station (No. 9273) has been used instead. Annual climate statistics are from November 1995 to current.

3.2 Province

The study area is located in the South West Botanical Province of WA (Beard 1990). The study area is located in the Swan Coastal Plain Bioregion and Perth (SWA2) subregion as described by the Interim Biogeographic Region of Australia (IBRA) (Department of the Environment 2012).

The Perth subregion is composed of colluvial and aeolian sands, alluvial river flats and coastal limestone. Heath and/or Tuart woodlands occur on limestone, Banksia and Jarrah-Banksia woodlands on Quaternary marine dunes of various ages and Marri on colluvial and alluvial soils. The subregion also includes a complex series of seasonal wetlands (Mitchell *et al.* 2002).

3.3 Geology, landforms and soils

Desktop assessment of broad geological formations indicates that the survey area occurs within three broad formations in addition to rivers and wetland areas, which are outlined in Table 3-1.



Table 3-1 Geology and landform information for the survey area (Geological Survey of WA 2009)

Formation	Geological Type	Geological Description/ Landform
Guildford Formation	Qpa	Mainly alluvial sandy clay
Bassendean Sand	Qpb	Low rounded sand dunes
	Qpb/Qpa	Thin Bassendean Sand over Guildford Formation
Rivers	Qhay	Alluvium, younger river terraces
	Qhao	Alluvium older river terraces

The Swan Coastal Plain is comprised of five major geomorphological units, which lie more or less parallel to the coast, being the Quindalup, Spearwood and Bassendean Dunes, the Pinjarra Plain and the Ridge Hill Shelf (McArthur and Bettenay 1960, Churchwood and McArthur 1980). The survey area lies within the Bassendean Dune and Pinjarra Plain elements, which are broadly described as:

- Bassendean dune and sandplain system: Pleistocene sand dunes with very low relief, leached grey siliceous sand intervening sandy and clayey swamps and gently undulating plains. These occur immediately west of, and partly overlie, the Pinjarra Plain
- Pinjarra Plain: Broad low relief plain west of the foothills, comprising predominantly Pleistocene fluvial sediments and some Holocene alluvium associated with major current drainage systems. Major soils are naturally poorly drained with many swamps.

The Department of Primary Industries and Regional Development soil-landscape mapping of the South West of WA (Government of Western Australia (GoWA) 2018a) provides soil and landform data compiled from various sources. This mapping identifies 28 different soil types within the survey area. In total, over 70 % of the mapped soil types occur within the Pinjarra Plain and 30 % within the Bassendean Dune system (Figure 3, Appendix A). The dominant soil types (greater than 100 ha / more than 12 % of the survey area each) are the:

- Bassendean B1a Phase (212Bs_B1a): Extremely low to very low relief dunes, undulating sandplain
 and discrete sand rises with deep bleached grey sands with an intensely coloured yellow B horizon
 occurring within 1 m of the surface; marri and jarrah dominant
- Pinjarra P1d Phase (213Pj_P1d): Flat to very gently undulating plain with deep acidic mottled yellow duplex soils. Shallow pale sand to sandy loam over clay; imperfect to poorly drained and moderately susceptible to salinity
- Pinjarra P3 Phase (213Pj_P3): Flat to very gently undulating plain with deep, imperfect to poorly
 drained acidic gradational yellow or grey-brown earths and mottled yellow duplex soils, with loam
 to clay loam surface horizons
- Pinjarra P1b Phase (213Pj_P1b): Flat to very gently undulating plain with deep acidic mottled yellow duplex soils. Moderately deep pale sand to loamy sand over clay: imperfectly drained and moderately susceptible to salinity in limited areas.

3.4 Hydrology

3.4.1 Watercourses

There are four main watercourses within the survey area (Figure 4, Appendix A):

- Brunswick River occurs immediately north of the survey area
- Collie River occurs near Raymond Road
- Ferguson River occurs near South West Highway and the railway line
- Preston River occurs at the southern end of the survey area.



In addition, a number of small drainage lines and man-made drains occur throughout the survey area. Large parts of the survey area have been extensively modified for agricultural irrigation / drainage. For the purposes of this report, these irrigation channels are considered part of the agricultural areas and are not mapped as waterways.

3.4.2 Wetlands

The survey area occurs extensively within a low-lying palusplain, which is seasonally inundated or has a high water table during winter. The EPBC Act PMST did not identify any wetlands of international importance (Ramsar wetland) or Nationally Important Wetlands within a 5 km buffer of the survey area.

The Geomorphic Wetlands Swan Coastal Plain dataset (Hill *et al.* 1996) identified 36 wetlands within the survey area (Figure 4, Appendix A). These included seven Conservation Category Wetlands (CCW), 26 Multiple Use Wetlands (MUW) and two Resource Enhancement Wetlands (REW) and one Not Assessed wetland (Artificial Lake). Approximately 87 % of the survey area is mapped as geomorphic wetlands.

This report only considers the vegetation and flora of wetlands. A separate wetland assessment has been completed (BORR IPT 2019) which provides further information on the geomorphic wetlands and an evaluation of their classification.

3.5 Vegetation and flora

3.5.1 Broad vegetation mapping and extents

Broad scale (1:250,000) pre-European vegetation mapping of the area has been completed by Beard (1979) at an association level. The mapping (Figure 5, Appendix A) indicates that the survey area intersects three vegetation associations:

- Mosaic: Medium forest; Jarrah-Marri / Low woodland; *Banksia* / Low forest; Teatree (*Melaleuca* spp.) (association 1000) occurs in the northern and southern extent of the survey area
- Medium woodland; *Eucalyptus rudis* & *Melaleuca rhaphiophylla* (association 1182) occurs near the Collie River in the northern section of the survey area
- Medium Woodland; Jarrah, Marri and Wandoo (association 968) occurs throughout the central section of the survey area.

The pre-European mapping has been adapted and digitised by Shepherd *et al.* (2002). The extent of the vegetation associations have been determined by the state-wide vegetation remaining extent calculations maintained by the DBCA (latest update December 2017 – GoWA 2018b). As shown in

Table 3-2, the current extents of vegetation associations 1000 and 1182 are less than 30 % of their pre-European extent at the IBRA Bioregion, IBRA subregion and within some of the Local Government Authority (LGA) levels. The current extent of vegetation association 968 is less than 10 % of its pre-European extent at the State, IBRA Bioregion, IBRA subregion and within some of the LGA levels.

Regional vegetation for the Swan Coastal Plain (at vegetation complex level) was mapped by Heddle *et al.* (1980) and updated and extended by Webb *et al.* (2016). The mapping (Figure 6, Appendix A) indicates that four vegetation complexes on Aeolian deposits of the Swan Coastal Plain are present within the survey area:

- Bassendean Complex Central and South: Vegetation ranges from woodland of Eucalyptus marginata (Jarrah) Allocasuarina fraseriana (Sheoak) Banksia species to low woodland of Melaleuca species, and sedgelands on the moister sites. Occurs in the northern extent of the survey area to Raymond Road
- Southern River Complex Open woodland of *Corymbia calophylla* (Marri) *Eucalyptus marginata* (Jarrah) *Banksia* species on elevated areas and a fringing woodland of *Eucalyptus rudis* (Flooded



- Gum) *Melaleuca rhaphiophylla* (Swamp Paperbark) along streams. South of the Murray River *Agonis flexuosa* (Peppermint) occurs in association with the Flooded Gum and Swamp Paperbark. Occurs in the northern and southern extent of the survey area along the eastern margin
- Swan Complex Fringing woodland of Eucalyptus rudis (Flooded Gum) Melaleuca rhaphiophylla (Swamp Paperbark) with localised occurrence of low open forest of Casuarina obesa (Swamp Sheoak) and Melaleuca cuticularis (Saltwater Paperbark). Occurs in a band near the Collie River and Preston River
- Guilford Complex A mixture of open forest to tall open forest of Corymbia calophylla (Marri) Eucalyptus wandoo (Wandoo) Eucalyptus marginata (Jarrah) and woodland of Eucalyptus
 wandoo (Wandoo) (with rare occurrences of Eucalyptus lane-poolei (Salmon White Gum)). Minor
 components include Eucalyptus rudis (Flooded Gum) Melaleuca rhaphiophylla (Swamp
 Paperbark). Occurs through the central section of the survey area.

GoWA (2018c) has assessed the vegetation complexes against presumed pre-European extents within the SWA IBRA Bioregion (Table 3-4) and LGA levels (Table 3-5). The current extents of all four complexes occurring within the survey area are less than 30 % of their pre-European distribution within the SWA IBRA Bioregion and LGAs.



Table 3-2 Extents of vegetation associations mapped within the survey area (GoWA 2018b)

VEGETATION ASSOCIATION	SCALE		PRE-EUROPEAN EXTENT (HA)	CURRENT EXTENT (HA)	REMAINING (%)	REMAINING WITHIN DBCA MANAGED LANDS (%)
Swan Coastal P	lain IB	RA Bioregion	1,501,221.93	578,997.37	38.57	38.47
968	State	e: WA	296,877.84	94,970.94	31.99	57.68
		Bioregion: Swan tal Plain	136,188.20	8,938.45	6.56	21.78
	Sub-	region: Perth	136,188.20	8,938.45	6.56	21.78
	LGA	City of Bunbury	4.51	1.11	24.52	NA
		Shire of Capel	6,657.26	660.36	9.92	3.49
		Shire of Dardanup	9,655.06	641.32	6.64	11.67
		Shire of Harvey	23,465.19	1,260.92	5.37	36.80
1000	State	e: WA	99,835.86	27,705.61	27.75	18.67
		Bioregion: Swan tal Plain	94,175.31	24,805.96	26.34	19.21
	Sub-	region: Perth	94,175.31	24,805.96	26.34	19.21
	LGA	City of Bunbury	2,171.67	621.00	28.60	2.12
		Shire of Capel	15,173.76	3,189.87	21.02	7.27
		Shire of Dardanup	3,375.44	820.85	24.32	NA
		Shire of Harvey	20,121.61	8,209.83	40.80	30.38
1182	State	e: WA	23,437.06	6,133.59	26.17	55.33
		Bioregion: Swan tal Plain	12,309.34	1,400.60	11.38	6.10
	Sub-	region: Perth	12,309.34	1,400.60	11.38	6.10
	LGA	City of Bunbury	280.10	86.93	31.03	NA
		Shire of Capel	4,028.76	1,132.73	28.12	33.11
		Shire of Dardanup	4,267.32	1,096.72	25.70	57.92
		Shire of Harvey	7,311.54	598.45	8.19	6.85



Table 3-3 Extent of vegetation complexes on the Swan Coastal Plain mapped within the survey area (GoWA 2018c)

VEGETATION COMPLEX	PRE- EUROPEA N EXTENT (HA)	CURRENT EXTENT (HA)	REMAINING EXTENT (%)	CURRENT EXTENT REMAINING WITHIN ALL DBCA MANAGED LAND (%)
Bassendean Complex – Central and South	87,476.25	23,533.09	26.90	4.99
Guildford Complex	90,513.13	4,522.01	5.00	0.30
Southern River Complex	58,781.48	10,828.04	18.42	1.59
Swan Complex	15,194.13	2,055.56	13.53	0.92

Table 3-4 Extent of vegetation complexes within Local Government Areas mapped within the survey area (GoWA 2018c)

VEGETATION COMPLEX	LGA	PRE- EUROPEA N EXTENT (HA)	CURRENT EXTENT (%)	REMAINING EXTENT (%)	PROPORTION OF THE VEGETATION COMPLEX WITHIN THE LGA (%)
Bassendean Complex – Central	City Bunbury	0.00	0.00	0.00	0.00
and South	Shire Capel	4,946.61	1,162.16	23.49	5.65
	Shire Dardanup	2.59	0.43	16.73	0.00
	Shire Harvey	19,017.49	8,155.02	42.88	21.74
Guildford Complex	City Bunbury	10.25	1.68	16.36	0.01
	Shire Capel	6,508.42	540.53	8.31	7.19
	Shire Dardanup	8,582.35	453.87	5.29	9.48
	Shire Harvey	16,378.82	534.93	3.27	18.10
Southern River Complex	City Bunbury	2,205.16	635.67	28.83	3.75
Complex	Shire Capel	7,876.12	1,794.33	22.78	13.40
	Shire Dardanup	3,331.04	811.88	24.37	5.67
	Shire Harvey	798.38	75.66	9.48	1.36
Swan Complex	City Bunbury	305.61	88.07	28.82	2.01
	Shire Capel	2,047.08	417.46	20.39	13.47
	Shire Dardanup	1,267.78	151.18	11.92	8.34
	Shire Harvey	1,512.04	259.38	17.15	9.95

Note: red and orange indicate that less than 10 % and 30 % , respectively, of the pre-European extent is remains.



Swan Coastal Plain Floristic Studies

Floristic studies on the Swan Coastal Plain include those completed by Gibson *et al.* (1994) and other unpublished data collected as part of the System 6 and Part System 1 Update program and from various sources (e.g. Weston *et al.* 1993, Griffin 1994, DEP 1996 and Keighery 1996). This data has been compiled into a dataset, referred to in this report as the SWA dataset. A search of the SWA dataset identified 17 FCTs that are known to occur within a 5 km buffer of the survey area (Table 3-5).

Table 3-5 SWA dataset FCTs within 5 km of the survey area

FCT	Description and status							
Foothills / Pinjarı	Foothills / Pinjarra Plain							
1b	Southern Corymbia calophylla woodlands on heavy soils.							
3 c	Corymbia calophylla – Xanthorrhoea preissii woodlands and shrublands							
Seasonal wetland	ds							
4	Melaleuca preissiana damplands							
5	Mixed shrub damplands							
6	Weed dominated wetlands on heavy soils							
7	Herb rich saline shrublands in clay pans							
8	Herb rich shrublands in clay pans							
9	Dense shrublands on clay flats							
11	Wet forests and woodlands							
13	Deeper wetlands on heavy soils							
17	Melaleuca rhaphiophylla – Gahnia trifida seasonal wetlands							
18	Shrublands on calcareous silts							
S01	Astartea aff. fascicularis / Melaleuca species dense shrublands							
S05	Acacia saligna wetlands							
Uplands centred	on Bassendean dunes and Dandaragan Plateau							
21a	Central Banksia attenuata – Eucalyptus marginata woodlands							
21b	Southern Banksia attenuata woodlands							
Uplands centred	on Spearwood and Quindalup Dunes							
25	Southern E. gomphocephala – Agonis flexuosa woodlands							

3.5.2 Conservation significant ecological communities

A search of the EPBC Act PMST identified four EPBC Act-listed TECs potentially occurring within the survey area. These TECs were also identified in a search of the DBCA TEC/PEC database as well as 6 PECs. There are multiple occurrences where TECs and PECs intersected the survey area (Table 3-6 and Figure 7, Appendix A). Much of the northern and southern extent of the survey area is mapped as the Banksia Woodlands (TEC/PEC) or its buffer area (which is typically a 500 m area surrounding this community). The remaining three TECs are restricted to scattered patches in the central (near the intersection with South Western Highway and Wireless Road) and southern extent of the survey area.



Table 3-6 Threatened and Priority Ecological Communities identified in the desktop searches

Floristic Community Type Name & ID	EPBC Act	DBCA / BC Act	Description	Location
Herb rich shrublands in clay pans (FCT - SCP08)	Critically Endangered	TEC - Endangered	This vegetation community type occurs in low lying flats with a clay impeding layer allowing seasonal inundation. This vegetation community type is dominated by one or more of the shrubs: Viminaria juncea, Melaleuca viminea, M. lateritia, Kunzea micrantha or K. recurva with occasional emergent of Eucalyptus wandoo. Species such as Hypocalymma angustifolium, Acacia lasiocarpa var. bracteolata long peduncle variant (G. J. Keighery 5026) (P1) and Verticordia huegelii occur at moderate frequencies. This vegetation community type has a high percentage of weeds and appears to be the clay pan vegetation community type that has the greatest disturbance (Threatened Species Scientific Committee (TSSC) 2012).	Four occurrences within the survey area: One at the intersection with South Western Hwy One at the South Western Hwy and Wireless Road One occurrence at the southern extent of the survey area at the termination of the existing BORR. One occurrence at the Davenport Link. Five occurrences within the 5 km buffer.
Dense shrublands on clay flats (FCT – SCP09)	Critically Endangered	TEC - Vulnerable	This vegetation community type is shrublands or low open woodlands on clay flats that are inundated for long periods because it usually occurs very low in the landscape. Sedges are more apparent in this ecological community and include <i>Chorizandra enodis, Cyathochaeta avenacea, Lepidosperma longitudinale</i> and <i>Meeboldina coangustata</i> . Shrubs include <i>Hakea varia</i> and <i>Melaleuca viminea</i> and occasionally <i>Xanthorrhoea preissii, X. drummondii</i> and <i>Kingia australis</i> . This vegetation community type has a lower species richness and weed frequency than in the other clay pan	Two occurrences within the survey area: One at the intersection with South Western Hwy One at the intersection of South Western Hwy and Wireless Road. Four occurrences within the 5 km buffer.

30 January 2020 | Rev 1 Page 22



Floristic Community Type Name & ID	EPBC Act	DBCA / BC Act	Description	Location
			community types, presumably because of the longer inundation times (TSSC 2012).	
Corymbia calophylla – Xanthorrhoea preissii woodlands and shrublands of the Swan Coastal Plain (SCP 3c)	Critically Endangered	TEC - Vulnerable	The Corymbia calophylla - Xanthorrhoea preissii woodlands and shrublands of the Swan Coastal Plain ecological community is one of three Corymbia calophylla dominated plant communities, which were historically probably some of the most common vegetation types on heavy soils on the eastern side of the Swan Coastal Plain. Gibson et al. (1994) recognised three distinct communities in this group. The floristic composition of these communities varies with water regime, with this driest type dominated by Corymbia calophylla and Xanthorrhoea preissii. This ecological community aligns with the Gibson et al. (1994) community type 3c (Endangered Species Scientific Subcommittee 2000).	•
Banksia woodlands of the Swan Coastal Plain (TEC) Banksia dominated woodlands of the Swan Coastal Plain IBRA region (PEC)	Endangered	Priority 3	The ecological community is a woodland associated with the Swan Coastal Plain. A key diagnostic feature is a prominent tree layer of <i>Banksia</i> , with scattered eucalypts and other tree species often present among or emerging above the <i>Banksia</i> canopy. The understorey is a species rich mix of sclerophyllous shrubs, graminoids and forbs. The ecological community is characterised by a high endemism and considerable localised variation in species composition across its range (TSSC 2016).	77 occurrences of mapped within the survey area. These occur in the northern extent (Brunswick River to Collie River), at the northern extent of the existing BORR near Moore Road to the south extent of the survey area at the Preston River). 986 occurrences within the 5 km buffer.



Floristic Community Type Name & ID	EPBC Act	DBCA / BC Act	Description	Location
Subtropical and Temperate Coastal Saltmarsh	Vulnerable	Priority 3	Consists of the assemblage of plants, animals and micro-organisms associated with saltmarsh in coastal regions of sub-tropical and temperate Australia. The habitat is tidal areas under tidal influence. It is typically restricted to the upper intertidal environment, generally between the elevation of the mean high tide, and the mean spring tide (TSSC 2013).	
SCP07 - Herb rich saline shrublands in clay pans (a component of the Critically Endangered Clay Pans of the Swan Coastal Plain TEC).	Critically Endangered	TEC - Vulnerable	This vegetation community type occurs on heavy clay soils that are generally inundated from winter to midsummer. Structurally this vegetation community type is quite variable ranging from woodlands to herblands, the most common overstorey species being Melaleuca viminea, M. uncinata, M. cuticularis or Casuarina obesa. Typical species in the understorey include the common herbs Brachyscome bellidioides, Centrolepis polygyna, Pogonolepis stricta and Cotula coronopifolia. In addition, species such as Angianthus aff. drummondii, Eryngium pinnatifidum subsp. Palustre (G.J. Keighery 13459) and Blennospora drummondii occur in low frequency (<50%) and are absent from the other four vegetation community types (SCP08, SCP09, SCP10a and 117) (TSSC 2012).	2 occurrences in the 5 km buffer.
SCP10a - Shrublands on dry clay flats (a component of the Critically Endangered Clay Pans of the Swan Coastal Plain TEC).	Critically Endangered	TEC - Endangered	This is the most rapidly drying of the clay flats vegetation community types. This vegetation community type has a high species richness and includes the aquatic annuals and geophytes typical of other clay pan and clay flat vegetation community types. The shrub layer is dominated by species of <i>Hakea</i>	



Floristic Community Type Name & ID	EPBC Act	DBCA / BC Act	Description	Location
			(<i>H. varia</i> and <i>H. sulcata</i>) which, along with <i>Pericalymma ellipticum,</i> is indicative of a short inundation period (TSSC 2012).	
SCP18 - Shrublands on calcareous silts of the Swan Coastal Plain		TEC - Vulnerable	Shrublands on calcareous silts of the Swan Coastal Plain	One occurrence within the 5 km buffer.
SCP1b - Corymbia calophylla woodlands on heavy soils of the southern Swan Coastal Plain		TEC - Vulnerable	Corymbia calophylla woodlands on heavy soils of the southern Swan Coastal Plain	One occurrence within the 5 km buffer.
SCP21b - Southern <i>Banksia</i> attenuata woodlands (a component of the Endangered Banksia Woodland TEC).	Endangered	Priority 3	This community is restricted to the sand sheets at the base of the Whicher Scarp, the sand sheets on elevated ridges or the sand plain south of Bunbury. Structurally, this community type is normally <i>Banksia attenuata</i> or <i>Eucalyptus marginata</i> — <i>B. attenuata</i> woodlands. Common species include <i>Acacia extensa</i> , <i>Jacksonia</i> sp. Busselton, <i>Laxmannia sessiliflora</i> , <i>Lysinema ciliatum</i> and <i>Johnsonia acaulis</i> (DBCA 2019).	Five occurrences in the 5 km buffer.
SCP21c - Low lying <i>Banksia</i> attenuata woodlands or shrublands (a component of the Banksia Woodlands TEC).	Endangered	Priority 3	This type occurs sporadically between Gingin and Bunbury, and is largely restricted to the Bassendean system. The type tends to occupy lower lying wetter sites and is variously dominated by <i>Melaleuca preissiana</i> , <i>Banksia attenuata</i> , <i>B. menziesii</i> , <i>Regalia ciliata</i> , <i>Eucalyptus marginata</i> or <i>Corymbia calophylla</i> . Structurally, this community type may either be a woodland or occasionally shrubland (DBCA 2019).	
SCP25 - Southern <i>Eucalyptus</i> gomphocephala - Agonis	Endangered	Priority 3	Woodlands of <i>E. gomphocephala – A. flexuosa</i> south of Woodman Point. Recorded from the Karrakatta,	Eight occurrences in the 5 km buffer.



Floristic Community Type Name	EPBC Act	DBCA / BC	Description	Location
& ID		Act		
flexuosa woodlands (can form a			Cottesloe and Vasse units. Dominants other than Tuart	
component of the Banksia			were occasionally recorded (including Corymbia	
Woodlands TEC or the Tuart			calophylla and E. decipiens) however Tuart was	
Woodlands of the SCP PEC).			emergent nearby (DBCA 2019).	
SCP30b - Quindalup Eucalyptus		Priority 3	This community is dominated by either Tuart or Agonis	One occurrence within the 5 km
gomphocephala and/or Agonis			flexuosa. The presence of Hibbertia cuneiformis,	buffer.
flexuosa woodlands (can form a			Geranium retrorsum and Dichondra repens differentiate	
component of the Tuart			this group from other Quindalup community types. This	
Woodlands of the Swan Coastal			type is found from the Leschenault Peninsular south to	
Plain PEC).			Busselton (DBCA 2019).	



3.5.3 Flora diversity

The NatureMap database search identified 656 plant species, representing 90 families recorded within the study area. This total comprised 522 native flora species and 134 introduced flora species. Dominant families recorded within the study area included Fabaceae (79 species), Orchidaceae (51 species), Poaceae (48 species), Cyperaceae (42 species) and Myrtaceae (37 species). The NatureMap database search is provided in Appendix C.

3.5.4 Conservation significant flora

Desktop searches of the EPBC Act PMST, NatureMap, DBCA TPFL, WAHERB databases and species provided by the DBCA flora officer identified the presence/potential presence of 50 conservation significant flora species within the study area. The desktop searches recorded 18 species listed under the EPBC Act and/or as Threatened under the BC Act and 32 listed as Priority species by the DBCA.

The locations of conservation significant flora registered on the DBCA databases are mapped in Figure 7, Appendix A.



4 SUMMARY OF PREVIOUS VEGETATION AND FLORA SURVEYS

4.1 Survey areas and methodology

Several studies have previously been undertaken over sections of the survey area. An overview of previous survey effort is included in Table 4-1 and the location of these surveys is provided in Figure 8, Appendix A. A summary of the key findings of these previous surveys is provided in Table 4-2.

Table 4-1 Summary of Previous Surveys

Ctudy name	Location / output in summer and	Mathadalagu
Study name GHD (2010) – Bunbury Port Access Road Project Stage 2 – Flora and Vegetation Survey	Location / extent in survey area Near Boyanup Picton Road to South Western Highway.	Methodology Survey completed on the 13, 14 and 17 October and the 4 – 5 November 2009. The survey included vegetation type and condition mapping.
GHD (2014) – Lot 1 Ducane Road, Environmental Values Assessment	Survey of Lot 1 Ducane Road (40.5 ha) — which is located south of the BORR North survey area.	Survey on the 13 June 2013. This survey included vegetation mapping and quadrat based sampling.
GHD (2015a) – Dardanup Structure Plan	Approximately 2,700 ha between Collie River and approximately Boyanup Picton Road.	Two season flora survey in accordance with EPA (2004). Late winter $(13 - 14)$ August 2014 and mid-spring $(30 - 31)$ October 2014). Vegetation type and condition mapping based on quadrats and opportunistic records. Searches for conservation significant flora.
GHD (2015b) – BORR South Flora Survey	Survey for the BORR South project area. This occurs immediately south of the current survey area and is used to provide context.	Survey completed on 21 – 23 September 2011 and 16 – 18 June 2014. Level 2 flora and vegetation survey including quadrat sampling, targeted searches and vegetation type / condition mapping.
Biota (2016) – Reassessment of Floristic Communities.	Target areas within the BORR South alignment. Two quadrats within the current survey area.	Additional quadrats and re-analysis of the FCTs presented in GHD (2015). Surveys carried out in September 2016.
Biota (2018) – Banksia TEC Assessment for BORR South	24 target areas within the BORR South area and surrounds. This report also provides context for the Banksia TEC assessment. One target site (Site 1) occurred within the current survey area.	Walking transects and quadrats within the target sites, surveys carried out in November 2017.
Ecoedge (2018) – A Flora and Vegetation survey on Lot 104 Willinge Drive Davenport.	Survey of the 83.3 ha within Lot 104 (North east of the Preston River.	Survey carried out on 30 October and 2 and 3 November 2017. Vegetation type and condition mapping and species lists presented.



Table 4-2 Summary of the key findings of previous flora surveys

Study name	Summary of vegetation types and condition	Species diversity	Conservation significant community / species
GHD (2010)	Three vegetation types: including <i>Corymbia calophylla</i> woodland, <i>Melaleuca rhaphiophylla</i> woodland and <i>Eucalyptus rudis</i> woodland. Condition ranged from Good (3) to Completed Degraded (6).	128 plant species, 31 introduced species.	None.
GHD (2014)	Five vegetation types; Jarrah / Marri / Banksia Woodland, Jarrah / Peppermint Woodland, Flooded Gum Woodland and <i>Astartea</i> closed heath. Previous disturbances by grazing and weeds present.	104 plant species, 23 introduced species.	No TECs or PECs – this survey was prior to the Banksia Woodland TEC being formally recognised. It is likely that some of the vegetation on site may meet this TEC. One conservation significant species recorded (<i>Acacia semitrullata</i> P4).
GHD (2015a)	Twelve vegetation types; it was noted that majority of the project area had been cleared for agriculture and consisted of paddocks used for dairy farming. Within the project area remnant vegetation occurred along the road reserves, rivers and creeklines, in small patches on private land and as scattered trees in paddocks, including <i>Melaleuca rhaphiophylla</i> , <i>Corymbia calophylla</i> and <i>Eucalyptus rudis</i> . Scattered clay pans occur throughout the project area. The majority of these had been cleared but the small patches that remain support seasonally-inundated shrublands and herblands. 91.7 % of the project area was in Completely Degraded condition.	201 flora species from 64 families and 151 genera within their project area. This included 102 native species and 99 introduced species. The species richness recorded in quadrats ranged from 7 to 32 species per 100 square metres.	 Possible – Clay pans TEC. GHD identified two DBCA conservation species and a potential third within project area Chamaescilla gibsonii (P3) Aponogeton hexatepalus (P4) Schoenus ? capillifolius (P3) – tentative identification due to insufficient flowering material. Potential for Eucalyptus rudis subsp. cratyantha (P4) to occur within the project area



Study name	Summary of vegetation types and condition	Species diversity	Conservation significant community / species
GHD (2015b)	Eleven vegetation types; two types mapped within the BORR North survey area: <i>Melaleuca</i> woodland and scattered remnant vegetation. Both types in Degraded to Completely Degraded condition.	198 species from 48 families and 118 genera within the project area. This included 145 native species and 53 introduced species.	Potential TEC and PECs present. Two conservation significant — Caladenia speciosa (P4) and Acacia semitrullata (P4).
Ecoedge (2018)	Seven vegetation types including <i>Eucalyptus marginata / Corymbia calophylla</i> and <i>Agonis flexuosa</i> woodlands, <i>Eucalyptus rudis</i> woodlands, <i>Melaleuca rhaphiophylla</i> woodlands and pasture / plantation. 78% (65.4 ha) in Completely Degraded condition, 16.1 % (13.3 ha) in Degraded condition and 5.1 % (4.2 ha) in Good condition.	•	No TECs —two units appear to be degraded examples of the Central <i>E. marginata — B. attenuata</i> woodlands (FCT21a). This forms part of the Endangered Banksia Woodlands TEC. However, the patches do not meet the condition and size criteria for the TEC. The fringe vegetation along the Preston River is similar to the TEC — Southern <i>Corymbia calophylla</i> Woodlands on Heavy Soils (FCT01b) — but may be an example of a riverine vegetation unit not sampled by Gibson <i>et al.</i> (1994). It is an example of a riverine community that has largely disappeared from the southern Swan Coastal Plain and is regionally significant.

30 January 2020 | Rev 1 Page 30



5 VEGETATION AND FLORA FIELD SURVEY RESULTS

5.1 Vegetation types

The survey area has been extensively cleared for agriculture and consists of paddocks used for dairy farming / grazing. Areas of native vegetation occur within road reserves, along rivers and creeklines, in patches on private land and as scattered trees in paddocks.

The survey area occurs on the Bassendean Dunes and Pinjarra Plain, and is mostly low relief, flat to undulating plains with low-lying seasonally inundated depressions. Prior to clearing vegetation would have comprised *Eucalyptus / Corymbia / Banksia* woodlands in higher relief areas with *Eucalyptus rudis / Melaleuca* woodlands in the low, seasonally inundated areas.

Remnant tracts of vegetation within the survey area that retain native structure / overstorey density are mostly restricted to patches within paddocks and sections of road reserves. Elsewhere, only scattered trees including *Melaleuca rhaphiophylla*, *M. preissiana*, *Agonis flexuosa*, *Corymbia calophylla*, *Eucalyptus marginata* and *E. rudis* remain over introduced pasture species.

The survey identified 25 vegetation types as well as cleared areas, planted vegetation and rehabilitated areas. The vegetation types include *Eucalyptus* and *Melaleuca* swamps / damplands, riverine / creekline vegetation, shrublands, *Eucalyptus* woodlands and *Eucalyptus* / *Banksia* woodlands as well as scattered remnant trees within road reserves and paddocks. Table 5-1 provides a summary of the vegetation types and mapping is provided in Figure 9, Appendix A.

5.1.1 Floristic analysis

Of these three scenarios the native species only had the lowest stress value (0.12), indicating a reasonable representation. Using this scenario the cluster analysis and resulting dendrogram (Appendix E) and two dimensional MDS scatter plot (Plate 2) showed general groupings of quadrats that broadly aligned with vegetation types.

Those vegetation units that most closely grouped were:

- VT12 Melaleuca rhaphiophylla and M. lateritia shrublands
- VT19 and VT20 representing the Eucalyptus and Banksia Woodlands
- VT15 *Corymbia calophylla* woodlands.

Those vegetation types that largely occurred in Degraded or worse condition and have experienced historical disturbance occurred on multiple clades and showed limited similarity.



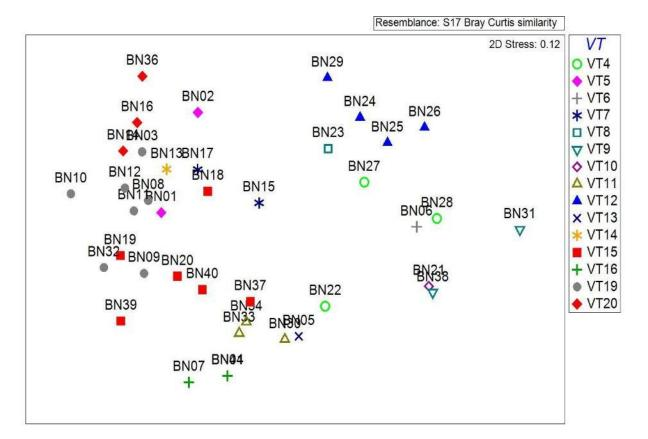


Plate 2 MDS showing general clustering of quadrats

The BORR IPT quadrats were compared to the FCT sites (see section 2.3). The cluster analysis and resulting dendrogram (Appendix E) showed little similarities between the BORR IPT quadrats and the SWA FCTs, with the BORR IPT quadrats clustered together. A two dimensional MDS scatter plot was also produced (Plate 3) and indicated that the BORR IPT quadrats have affinities to some FCTs. However, there was no strong statistical alignment with any of the FCTs, and the stress value of 0.22 indicated a poor/random representation. Overall the BORR IPT quadrats showed limited similarity to FCT quadrats in the SWA dataset, and the analysis indicates that, statistically, the vegetation recorded in the quadrats does not have strong affinities to any FCTs previously defined from the area (eg Gibson et al. 1994).

Additional analysis was undertaken to determine similarity between quadrat BN41 and SWA Gibson *et al.* (1994) FCT 3c quadrat dataset (Plate 4). Overall quadrat BN41 had low similiarity to FCT 3c quadrats in the SWA dataset.

Given the results of the statistical analyses, possibly due to the degraded nature of much of the survey area, it was difficult to make firm conclusions regarding the appropriate FCT to assign to each vegetation type. Best matches were drawn from a combination of the statistical analysis and interpretation of FCT descriptions.



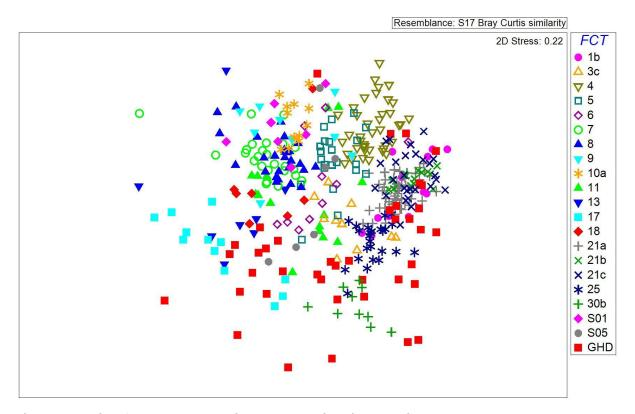


Plate 3 MDS showing BORR IPT quadrats compared to the SWA dataset

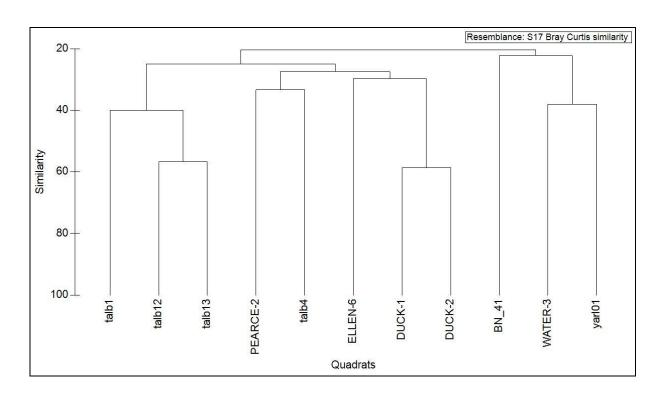


Plate 4 Dendrogram showing BORR quadrat BN41 compared with SWA FCT 3c quadrats



Table 5-1 Recorded vegetation types

Photograph Location, Condition Sample locations and FCT **Vegetation type description** and extent within comparison survey area Highly Modified / Cleared / Non-Native and Revegetation Highly Modified (HM -VT1) Occurs throughout Photo-points: PP28, BNA21, This includes areas such as existing roads, firebreaks and tracks, the survey area. BNA26, BNA29, BNC5 and buildings, yards and agricultural paddocks. These areas are either devoid Extent: 820 ha BNC7. of vegetation or are dominated by introduced grasses and herbs. Condition: FCT: N/A. Paddocks include of mixture introduced grasses (*Avena spp., *Bromus Completely sp. and *Cenchrus clandestinus) with a mixed herbland of *Arctotheca Degraded (7). Highly modified/cleared calendula, *Cotula turbinata, *Trifolium species and *Lotus species with occasional patches of *Pteridium esculentum* and *Lotus cosentinii. The areas have been lower lying areas (that would be seasonally inundated) and along the excluded and have man made drains and dams may also contain Juncus pallidus, J. kraussii, not been assigned a *Typha orientalis *Rumex crispus,*Watsonia meriana and *Polypogon condition score monspeliensis. Some areas of open water had aquatic species including *Callitriche stagnalis, Azolla rubra and Cycnogeton lineare.



Vegetation type description	Photograph	Location, Condition and extent within survey area	Sample locations and FCT comparison
Non-native Vegetation (NN – VT2) Non-native planted vegetation, including planted <i>Eucalyptus</i> species along internal fence lines and driveways, Blue gum plantations and land-scaping.	Showing a recently felled area of Blue gums.	Extent: 123 ha Condition: Completely Degraded (7). Highly modified/cleared areas have been excluded and have not been assigned a condition score	Photo-points: PP4, PP5, PP7, PP10, BNB06 and BNB28. FCT: N/A.
Revegetation / Planted (R/P – VT3) This includes revegetation as well as areas planted with a mixture of native and non-native vegetation. There are scattered remnant trees occasionally present (including Corymbia calophylla, Eucalyptus marginata, E. rudis, E. gomphocephala (uncommon), Agonis flexuosa, Casuarina obesa and Melaleuca species) with revegetation undertaken in the understorey. Common shrubs include Melaleuca nesophila, M. lanceolata, Kunzea glabrescens and Acacia saligna. Non-endemic species present include: *Corymbia citriodora, *Eucalyptus cladocalyx, *E. botryoides and E. lane-poolei (native to South West but not naturally occurring in study area). The understorey was mostly dominated by introduced grasses and herbs. The area along the existing BORR central contains more recent revegetation works (typically less than 1 m in height).		Along existing sections of BORR Central, Forrest Highway and in road reserves throughout the survey area. Extent: 34 ha Condition: ranged from Good to Degraded (4 – 6).	Photo-points: BNB02, BNB03, BNB04, BNA27, BNA30, BNA31, BNA32, BNA33, BNA34, BNA45, BNA55 and BNC8. FCT: N/A.



Vegetation type description	Photograph	Location, Condition and extent within survey area	Sample locations and FCT comparison
Eucalyptus and Melaleuca Swamps / Damplands			
Low woodland of Eucalyptus rudis and Melaleuca rhaphiophylla (ErMr – VT4) Woodland to very open woodland of Eucalyptus rudis and Melaleuca rhaphiophylla (occasionally M. preissiana) over mixed sedgeland over introduced grasses and herbs. Along St Helena Road Xanthorrhoea preissii and Melaleuca viminea form a shrubland with Eucalyptus rudis and M. rhaphiophylla dominant in the upper layer.		Scattered throughout the survey area in drainage lines and low lying / seasonally wet areas. On brown to black sandy clay. Extent: 22 ha. Condition: Degraded to Completely Degraded (6-7).	Quadrats: BN22, BN27 and BN28. Photo-points: BNB09, BNB10, BNB16, BNB20, BNB23, BNB29, BNB30, BNB33, BNB34, BNB35, BNA35, BNA35, BNA36, BNA37, BNC4 and BNC11. FCT: Difficult to assign FCT due to degraded nature. Likely to be FCT11. Mapped in Guildford Complex of which a minor component is noted as being E.rudis and M. rhaphiophylla.



Vegetation type description

Woodland of Melaleuca *preissiana / Kunzea glabrescens* over mixed sedgeland (MpKgS- VT5)

Woodland of *Melaleuca preissiana* with scattered *Corymbia calophylla* in higher elevation areas. The shrubland to open shrubland is dominated by *Kunzea glabrescens, Xanthorrhoea brunonis* and *Acacia pulchella* var. *glaberrima* over sedgeland of *Lepidosperma longitudinale, L. pubisquameum* and *Schoenus efoliatus*. This unit transitions into a *Corymbia* woodland (14) with *Banksia attenuata* and *Nuytsia floribunda* present (near Quadrat BN01).

Photograph



Location, Condition and extent within survey area

Occurs in one location in the southern extent of the survey area. On a low lying plain that would be seasonally wet with sand / clay substrates.

Extent: 2 ha.
Condition: Very
Good to Degraded (3
– 6).

Sample locations and FCT comparison

Quadrats: BN01 and BN02. Photo-points: BNA01, BNA02, BNA03, BNA04, BNA06, BNA07 and BNC18.

FCT: Affinity to FCT4 – This vegetation type occurs on the Southern River Complex and has *M. preissiana* as dominant in the overstorey.



Vegetation type description

Very open woodland of Melaleuca rhaphiophylla over introduced grasses and herbs in paddocks and road reserves (Mr - VT6)

Woodland to very open woodland of Melaleuca rhaphiophylla (occasionally *M. preissiana*) over introduced grasses and herbs including *Briza maxima and *Cynodon dactylon over herbland of *Cyperus eragrostis, *Cotula coronopifolia and *Callitriche stagnalis with occasional *Watsonia meriana var. bulbillifera. Often present as scattered trees of *M. rhaphiophylla*.

In some locations native sedges were present in the understorey including Juncus pallidus and Lepidosperma longitudinale. At Quadrat BN06 the vegetation was in Good to Degraded condition and included M. teretifolia in the upper layer with J. pallidus and introduced grasses and herbs in the ground layer.

Photograph





Location, Condition and extent within survey area

the survey area, often as scattered M. rhaphiophylla trees. Extent: 26 ha.

Condition: Good -Completely Degraded (4-7).

Sample locations and FCT comparison

Quadrats: BN06 (only one quadrat in Good-Degraded site). Remainder of locations in Degraded condition and surveyed via photo points.

Photo-points: PP8, PP9, PP31, BNB14, BNB15, BNB19, BNB25, BNB26, BNC3, BNC9, BNC13, BNC14 and BNC15.

FCT: It is difficult to assign this vegetation type to a FCT due to its Degraded to Completely Degraded condition. Likely to be

degraded form of FCT11.



Vegetation type description	Photograph	Location, Condition and extent within survey area	Sample locations and FCT comparison
Woodland of <i>Melaleuca preissiana</i> and <i>Kunzea glabrescens</i> in damplands (MpKg – VT7) Woodland to closed woodland of <i>Melaleuca preissiana</i> and <i>Kunzea glabrescens</i> over an open grassland / sedgeland of *Ehrharta calycina, Lyginia imberbis and *Oxalis pes-caprae and an open herbland of Dasypogon bromeliifolius, Hypochaeris glabra and Daucus glochidiatus. It is noted that at both locations there was no water present and tree death was evident.		Occurs in two locations in the northern extent of the survey area. Extent: 5 ha. Condition: Good — Degraded (4 - 6).	Quadrats: BN15 and BN17. Photo-points: PP24, BNA43, BNA40, BNA44, BNA57 and BNA58. FCT: This community lacked native species in the mid and ground layers. It may align with FCT4 based on the dominance of M. preissiana and D. bromellifolius.
Mosaic of Melaleuca rhaphiophylla, Corymbia calophylla and Eucalyptus rudis woodland (MrCcEr – VT8) Mosaic of vegetation types VT4 and VT17. This vegetation type occurs in road reserves where a mosaic of scattered trees of Melaleuca rhaphiophylla, Corymbia calophylla and Eucalyptus rudis occur over a ground-layer dominated by introduced grasses.		Extent: 4 ha. Condition: Degraded - Completely Degraded (6 - 7).	Quadrats: BN23 Photo-points: BNB13, BNB17, BNB18, BNC10 and BNC12. FCT: possibly forms part of FCT11 (based on presence of <i>E. rudis</i> and <i>M.</i> rhaphiophylla). However, only present in Degraded to Completely Degraded condition in narrow road reserves making assigning an FCT difficult.



Vegetation type description	Photograph	Location, Condition and extent within survey area	Sample locations and FCT comparison
Low closed forest of <i>Melaleuca rhaphiophylla</i> (sometimes with emergent <i>Eucalyptus rudis</i>) (MrAsVjXp – VT21) Ecoedge (2019) Low closed forest of <i>Melaleuca rhaphiophylla</i> (sometimes with emergent <i>Eucalyptus rudis</i>) over tall shrubland of <i>Acacia saligna, Viminaria juncea</i> and <i>Xanthorrhoea preissii</i> over herbland of <i>Cassytha racemosa</i> (climber) and * <i>Watsonia meriana</i> , sedgeland of <i>Leptocarpus roycei</i> and grassland of * <i>Briza maxima</i> and * <i>Ehrharta calycina</i> (Ecoedge 2019)		Extent: 0.2 ha. Condition: Good (4) to Degraded (6).	Quadrats: FCT: Possible forms part of FCT11 or FCT13 (Ecoedge 2019)
River / Creekline vegetation			
Woodland of Eucalyptus rudis and Corymbia calophylla over Melaleuca rhaphiophylla (ErCcMr – VT9) Woodland of Eucalyptus rudis and Corymbia calophylla over Melaleuca rhaphiophylla over grassland of *Cenchrus clandestina, * Briza minor and *Bromus diandrus and a herbland of *Geranium molle, *Stellaria media and *Alisma lanceolatum on red-brown clay loams.		Occurs in a main tributary leading into Preston River. Extent: 6 ha. Condition: Degraded – Completely Degraded (6 - 7).	Quadrats: BN31 and BN38. FCT: Degraded form of FCT11 (based on presence of <i>E. rudis</i> and <i>M. rhaphiophylla</i>). However, only present in Degraded or worse condition in narrow road reserves making assigning an FCT difficult.



Vegetation type description	Photograph	Location, Condition and extent within survey area	Sample locations and FCT comparison
Woodland of Melaleuca rhaphiophylla, Eucalyptus rudis and Casuarina obesa; fringing vegetation along Collie River (ErMrCo – VT10) Woodland of Melaleuca rhaphiophylla, Eucalyptus rudis and Casuarina obesa over sedgeland of Juncus species over grassland of introduced species including: *Cynodon dactylon, *Lolium rigidum, *Avena barbata and *Bromus diandrus.		Located along the Collie River. Extent: 2 ha. Condition: Good — Degraded (4 - 6).	Quadrats: BN21. Photo-points: BNB07. FCT: Form of FCT11 (based on presence of <i>E. rudis</i> and <i>M. rhaphiophylla</i>). However, Gibson <i>et al.</i> (1994) notes that further information on riverine communities was needed.
Open forest of Corymbia calophylla and Eucalyptus rudis over Agonis flexuosa along the Preston River (CcErAf – VT11) Open forest of Corymbia calophylla and Eucalyptus rudis over Agonis flexuosa over scattered shrubs of Acacia pulchella, Hardenbergia comptoniana and Macrozamia riedlei over herbland of *Oxalis pescaprae and Pteridium esculentum and open grassland of *Ehrharta longiflora on grey-brown sandy loam.		Occurs along the Preston River. Extent: 22 ha. Condition: Good — Completely Degraded (4 - 7).	Quadrats: BN30, BN33 and BN34. Photo-points: PP2, PP3, PP6, PP11, BNC16 and BNC17. FCT: undescribed, affinity to FCT1b (see notes in section 5.3.6).
Open forest of <i>Eucalyptus rudis</i> on the floodplain / upper banks of the Brunswick River (VT11a) Open forest of <i>Eucalyptus rudis</i> over introduced grasses on the upper banks / floodplain of the Brunswick River.		Occurs adjacent to the Bruswick River. Extent: 0.3 ha. Condition: Good – Degraded (4 - 6).	Photo-points: BNA54. FCT: N/A, only occurred as emergent trees over weeds.



Vegetation type description	Photograph	Location, Condition and extent within survey area	Sample locations and FCT comparison
Shrublands			
Astartea scoparia shrubland (As – VT13) Shrubland of Astartea scoparia over open sedgeland of Juncus pallidus, *Isolepis marginata and Isolepis ? stellata over grassland of *Avena barbata, *Lotus subbiflorus and *Cynodon dactylon. Occurs in a low lying / seasonally inundated area adjacent to cleared agricultural land. Scattered Melaleuca rhaphiophylla and Agonis flexuosa woodlands occur nearby.		Occurs in one location in the northern extent of the survey area. Extent: 0.2 ha. Condition: Good (4).	Quadrats: BN05. FCT: N/A, likely to have formed part of a broader Melaleuca rhaphiophylla dampland given the small extent and surrounding distured landscape. An FCT cannot be drawn.
Open tall shrubland of Acacia saligna, (Melaleuca viminea) over herbland (AsMvGt - VT13b) Ecoedge (2019) Open tall shrubland of Acacia saligna, (Melaleuca viminea) over herbland of Cycnogeton lineare (in drains), *Oxalis glabra, *O. pes-caprae and *Watsonia meriana and grassland of *Cenchrus clandestinus and *Cynodon dactylon and open sedgeland of Gahnia trifida on red-brown clay-loam.	(Ecoedge 2019)	Extent: 0.3 ha. Condition: Degraded - Completely Degraded (6 - 7).	Quadrats: Ecoedge (2019) FCT: Too degraded to be determined by FCT analysis.



Vegetation type description	Photograph	Location, Condition and extent within survey area	Sample locations and FCT comparison
Shrubland of Acacia incurva, A. saligna, Hakea varia, Hypocalymma angustifolium, Melaleuca lateritia, M. pauciflora, Olearia elaeophila and Xanthorrhoea preissii (HvMIMpVjXp - VT13c) Ecoedge (2019)		Extent: 0.7 ha. Condition: Excellent (2), Very Good (3) Good to Degraded (4	Quadrats: Ecoedge (2019) FCT: FCT08 Herb rich shrublands in clay pans — State Vulnerable TEC
Shrubland of Acacia incurva, A. saligna, Hakea varia, Hypocalymma angustifolium, Melaleuca lateritia, M. pauciflora, Olearia elaeophila and Xanthorrhoea preissii with emergent tall shrubs of Viminaria juncea over sedgeland of Leptocarpus roycei and Schoenus sp. and open herbland of Agrostocrinum scabrum subsp. scabrum, Borya sphaerocephala, Cycnogeton lineare, Drosera erythrorhiza, Haemodorum simplex and Opercularia vaginata on yellow-brown clay.	(Ecoedge 2019)	Good to Degraded (4 - 6).	State Valliciasie IEE
Scattered tall shrubs of Acacia saligna, Viminaria juncea and Xanthorrhoea preissii (AsVjXp - VT13d) Ecoedge (2019) Scattered tall shrubs of Acacia saligna, Viminaria juncea and Xanthorrhoea preissii, with occasional Melaleuca rhaphiophylla trees over grassland of *Briza maxima, *Cenchrus clandestina and *Ehrharta calycina on yellow-brown clay loam.	(Ecoedge 2019)	Extent: 0.4 ha. Condition: Degraded - Completely Degraded (6 - 7).	Quadrats: Ecoedge (2019) FCT: Probably degraded areas of FCT08 and FCT11



Vegetation type description	Photograph	Location, Condition and extent within survey area	Sample locations and FCT comparison
Shrubland of <i>Melaleuca lateritia, Astartea affinis</i> and <i>Olearia elaeophila</i> over sedgeland of <i>Lepyrodia glauca</i> (MIMpAfOI - VT13e) Ecoedge (2019) Shrubland of <i>Melaleuca lateritia, Astartea affinis</i> and <i>Olearia elaeophila</i> over sedgeland of <i>Lepyrodia glauca</i> and (small sedge) over very open herbland of <i>Aponogeton hexatepalus</i> and <i>Cycnogeton linearis</i> on yellowbrown clay – the <i>M. lateritia</i> dominated claypans may be surrounded by a tall shrubland of <i>Acacia saligna, Hakea varia, Melaleuca viminea</i> and <i>Viminaria juncea</i> . Near Wireless road this community also includes <i>Melaleuca pauciflora</i> and the sedge <i>Leptocarpus roycei</i> on yellow-brown clay.	(Ecoedge 2019)	Extent: 0.1 ha. Condition: Excellent to Very Good (2 - 3).	Quadrats: Ecoedge (2019) FCT: FCT09 Dense shrublands on clay flats State Vulnerable TEC

Woodlands

Woodland of *Corymbia calophylla* and *Agonis flexuosa* over weedy grass and herbland (CcAf – VT 14)

Woodland of *Corymbia calophylla* and *Agonis flexuosa* with occasional *Eucalyptus marginata* typically over introduced grasses and herbs. At quadrat BN13 native structure remains with woodland *C. calophylla, E. marginata* and *A. flexuosa* over *Jacksonia furcellata, Xanthorrhoea brunonis* and *Hypocalymma angustifolium* over a herbland / sedgeland of *Opercularia hispidula, Dasypogon bromeliifolius* and *Lepidosperma pubisquameum*.



Occurs throughout the survey area, mostly within road reserves. **Extent**: 7 ha.

Condition: Good – Completely Degraded (4 - 7). Quadrats: BN13 , BN37. BN39 and BN40 Photo-points: BNA38, BNA39, BNA52 and BNA63.

FCT: affinity to 25. However, *C. calophylla* is dominant and Tuart was not

observed.



Vegetation type description	Photograph	Location, Condition and extent within survey area	Sample locations and FCT comparison
Open woodland of <i>Corymbia calophylla</i> and <i>Eucalyptus marginata</i> over introduced grasses in road reserves and paddocks (CcEm – VT15) Woodland of <i>Corymbia calophylla</i> and <i>Eucalyptus marginata</i> with occasionally a lower tree layer of <i>Agonis flexuosa</i> over a shrubland of <i>Kunzea glabrescens, Xylomelum occidentale</i> and <i>Xanthorrhoea brunonis</i> over a grassland of introduced grasses including * <i>Ehrharta calycina.</i> , * <i>Lolium perenne</i> and * <i>Avena barbata.</i> Similar to VT 14 – with <i>A. flexuosa</i> less dominant in the overstorey. Often in the road reserves this occurs as <i>C. calophylla / E. marginata</i> over introduced grasses.		Extent: 24 ha. Condition: Good — Completely Degraded (4 - 7).	Quadrats: BN18, BN19 and BN20. Photo-points: BNB05, BNB7_2, BNB08, BNB11, BNB22, BNB31, BNA08, BNA09, BNC6 and BNC19. FCT: affinity to 25. However, C. calophylla/E. margianta are dominant and Tuart was not observed.
Open woodland to scattered trees of <i>Corymbia calophylla</i> over a open shrubland of <i>Xanthorrhoea preissii, Hypocalymma angustifolium</i> and <i>Hakea varia</i> (CcXp – VT15b) Open woodland to scattered trees of <i>Corymbia calophylla</i> over a open shrubland of <i>Xanthorrhoea preissii, Hypocalymma angustifolium</i> and <i>Hakea varia</i> over <i>Cyathochaeta avenacea, Lepidosperma apricola</i> and <i>Mesomelaena tetragona</i> open sedges and * <i>Briza maxima</i> and * <i>Ehrharta calycina</i> open grassland in road reserves. Recorded in road reserves.		Extent: 1 ha. Condition: Good — Completely Degraded (4 - 7).	Quadrats: BN41 Photo-points: BNB24 FCT: affinity to Corymbia calophylla - Xanthorrhoea preissii woodlands and shrublands of the Swan Coastal Plain (FCT 3c) TEC



Vegetation type description	Photograph	Location, Condition and extent within survey area	Sample locations and FCT comparison
Woodland of Casuarina obesa, Eucalyptus rudis and Melaleuca rhaphiophylla (CcErMr – VT15c) Ecoedge (2019) Woodland of Casuarina obesa, Eucalyptus rudis and Melaleuca rhaphiophylla over open shrubland of Astartea scoparia, Melaleuca incana, M. lateritia over open herbland of *Watsonia meriana (with Cassytha racemosa, a climber), open grassland of *Cenchrus clandestinus and scattered sedges of Ficinia nodosa and Leptocarpus roycei on redbrown clay.		Extent: 1 ha. Condition: Excellent (2), Very good (3) Good — Completely Degraded (4 - 7).	Quadrats: Ecoedge (2019) FCT: Possible a variant of FCT08
Agonis flexuosa closed woodland over pasture grasses (Af – VT16) This unit occurs as Agonis flexuosa woodland to closed woodland over introduced grasses. It occurs throughout the survey area, with stands of this community occurring near Clifton Road in the northern extent of the survey area.	(Ecoedge 2019)	Extent: 26 ha. Condition: Good — Completely Degraded (4 - 7).	Quadrats: BN04, BN07 and BN35. Photo-points: PP20, PP32, PP39, PP40, BNB21, BNA11, BNA13, BNA14, BNA15, BNA16, BNA18, BNA19, BNA20, BNA22, BNA24, BNA25, BNA41, BNA51 and BNA64. FTC: affinity to FCT25. However, A. flexuosa is dominant and Tuart was not observed.



Vegetation type description	Photograph	Location, Condition and extent within survey area	Sample locations and FCT comparison
Scattered / Isolated Trees	ATTERNATIVE STREET, STREET STREET, STREET, ASTREET, ASTRE		
Scattered Eucalyptus rudis (Er – VT 17) Scattered trees of Eucalyptus rudis over grassland of introduced grasses, *Cynodon dactylon and *Briza maxima.		Extent: 1 ha. Condition: Degraded - Completely Degraded (6 - 7).	Photo-points: BNB27 and BNB36. FCT: N/A, scattered trees, insufficient structure / asssemblages to align with FCT.
Isolated trees of <i>Eucalyptus</i> species / <i>Agonis flexuosa</i> and <i>Melaleuca</i> species in paddocks (EspAfMsp – VT18) Isolated trees of <i>Eucalyptus</i> (<i>E. marginata</i> / <i>E. rudis</i> and <i>Corymbia</i> calophylla), <i>Agonis flexuosa</i> or <i>Melaleuca rhaphiophylla</i> in paddocks or road reserves.		Extent: 11 ha. Condition: Degraded - Completely Degraded (6 - 7).	Photo-points: BNC18. FCT: N/A, scattered trees; insufficient strucutre / asssemblages to align with FCT.



Vegetation type description	Photograph	Location, Condition and extent within survey area	Sample locations and FCT comparison
Eucalyptus and Banksia Woodlands			
Woodland of Eucalyptus marginata over Agonis flexuosa, Banksia attenuata and B. ilicifolia (EmAfBaBi – VT19) Woodland of Eucalyptus marginata and Corymbia calophylla with lower tree layer of Agonis flexuosa, Banksia attenuata and B. ilicifolia. The diverse shrubland (when present) was dominated by Hibbertia racemosa, Macrozamia riedlei and Xanthorrhoea brunonis over herbland / sedgeland including Desmocladus fasciculatus, Lomandra species and Dasypogon bromeliifolius. Introduced grass species were common including *Briza maxima and *Ehrharta species on grey sand. This was often in a Degraded condition, with only the tree layer present.	BN03 in Very Good condition BN08 in Degraded condition	Extent: 23 ha. Condition: Very Good – Completely Degraded (3 - 7).	Quadrats: BN03, BN08, BN09, BN10, BN11, BN12 and BN32. Photo-points: PP1, PP25, PP27, PP30, PP36, PP37, PP38, PP50, PP52, BNA10, BNA17, BNA17, BNA28, BNA56, BNA59, BNA60, BNA61, BNA62 and BNA65. FCT: FCT21a.



Vegetation type description	Photograph	Location, Condition and extent within survey area	Sample locations and FCT comparison
Woodland of Eucalyptus marginata, Banksia spp., Kunzea glabrescens (EmBKg – VT20) Eucalyptus marginata woodland with Banksia ilicifolia and Banksia attenuata low woodland over Kunzea glabrescens, Xanthorrhoea brunonis and Acacia pulchella var. glaberrima over sedgeland / herbland of Lomandra caespitosa, Hypolaena exsulca and Lyginia barbata. Introduced grass species including *Ehrharta species and *Briza maxima. This community was noted by Great Southern Biologic (GS Biologic) (2018) as being Dieback infested. The density of Banksia and other Proteaceae species varied throughout the community but generally was between 2 and 30 %.	Int.	Extent: 3 ha. Condition: Good - Degraded (4 - 6).	Quadrats: BN14, BN16 and BN36. Photo-points: BNA10, BNA42, BNA46, BNA47, BNA48, BNA50, BNC1 and BNC2. FCT: FCT21a.

30 January 2020 | Rev 1 Page 49



5.2 Vegetation condition

The vegetation condition within the survey area was rated from Excellent to Completely Degraded. The majority of the survey area was rated as Degraded to Completely Degraded (93.2 %), which includes scattered trees with very limited connectivity. These were typically small, disjunct patches within paddocks that had scattered trees but lacked structure and were dominated by introduced grasses and herbs in the ground layer.

Some larger patches of native vegetation within agricultural areas were present, particularly in the northern and southern extent of the survey area (along Preston River and adjacent to Clifton Road). These areas have historically been / are currently grazed and were often devoid of native mid and ground layers, with a remnant overstorey of species such as Marri, Jarrah, Peppermint and Banksia present. Vegetation was rated as Degraded where a native overstorey was retained but no native mid or ground layers were present. When these patches had native species in the mid / ground layers and an intact native overstorey, they were rated as Good condition.

The road reserves and patches of vegetation within private land holdings had some small areas rated as Good to Excellent. Vegetation rated as Very Good to Excellent had few weed species, structural layers present and showed few signs of disturbance, however, only occurred over 4 ha (0.12 %) of the survey area. Areas in Good condition (19 ha / 4.88 % of the survey area) had native vegetation in the upper, mid and ground layers resembling native structure but had obvious disturbances including weeds and dieback. Areas in these condition classes occurred in the northern extent along sections of Forrest Highway and also on the South Western Highway near the current BORR Central termination. The remainder of the road reserves were rated as Degraded to Completely Degraded.

The dieback survey (GS Biologic 2018) identified dieback within most low lying wetlands areas with some limited spread into elevated areas. Several areas of vegetation were classified as un-infested and these were typically associated with elevated areas where public access is limited or restricted. Significant areas of vegetation were also classified as uninterpretable, as the vegetation communities did not contain suitable numbers of disease indicator species to inform condition assessments.

A summary of the vegetation condition is provided in Table 5-2 and vegetation condition mapping is shown in Figure 10, Appendix A.

Table 5-2 Extent of vegetation condition ratings mapped within the survey area

Vegetation condition and extent in survey area (ha)

Excellent (2) to Very Good (3): 1 ha (0.12 % of the survey area)

Photograph and description



Showing minor disturbances and very few weeds. Vegetation structure is intact, native shrubs, herbs, sedges and rushes present.



Vegetation condition and extent in survey area (ha)

Photograph and description

Very Good (3): 2 ha (0.20 % of the survey area)



Showing on minor disturbances (e.g. weeds / dieback/ edge effect from nearby roads and land uses). Vegetation structure is intact, native shrubs, herbs, sedges and rushes present.

Good (4): 19 ha (1.63 % of the survey area)



Showing native vegetation in the upper, mid and ground layers resembling native structure. Obvious disturbances including weeds and dieback (rated Good).

Good (4) to Degraded (6): 57 ha (4.88 % of the survey area)



Good – Degraded was assigned when some structure and native species remained in the mid and ground layers but introduced species were dominant.

Degraded (6): 92 ha (7.90 % of the survey area)



Showing vegetation that is highly disturbed, structure altered or absent. Dominance of weeds in the understorey and no mid storey.



Showing a woodland with a tree layer but absence of any mid storey and a ground layer dominated by introduced grasses and herbs.

Degraded (6) - Completely Degraded (7): 46 ha (3.92 % of the survey area)



Assigned to vegetation that occurs as scattered trees with very limited connectivity.



Vegetation condition and extent in survey area (ha)

Completely Degraded (7): 949 ha (81.35 % of the survey area)

Photograph and description



Paddock – cleared of native vegetation and dominated by pasture grasses. Isolated trees occasionally present.

5.3 Threatened and Priority Ecological Communities

Four TECs and one PEC were identified within the Survey Area (Table 5-3). As previously described in Section 2.2 (*Targeted surveys for Threatened Ecological Communities*). TECs and PECs were identified by assessing the vegetation types, landform features and field observations, coupled with the statistical analyses.

Table 5-3 Status and Extent of TECs and PECs identified within the Survey area

TEC / PEC	EPBC Act Status	BC Act Status	Extent in survey area
Banksia Woodlands of the Swan Coastal Plain TEC	Threatened TEC –		15 ha
Banksia dominated woodlands of the Swan Coastal Plain IBRA region PEC		Priority PEC	25 ha
Herb rich shrublands in clay pans (FCT08) TEC	Critically Endangered TEC	Vulnerable TEC	1 ha
Dense shrublands on clay flats (FCT09) TEC	Critically Endangered TEC	Vulnerable TEC	0.1 ha
Corymbia calophylla - Xanthorrhoea preissii woodlands and shrublands of the Swan Coastal Plain (FCT 3c) TEC	Endangered TEC	Critically Endangered TEC	2 ha

A discussion is also provided on other TECs / PECs considered to show affinities to vegetation but were deemed to not meet the descriptions / criteria for TEC or PEC determination. The spatial distribution of these TECs and PECs are presented in Figure 11, Appendix A.

5.3.1 Banksia dominated woodlands of the Swan Coastal Plain IBRA region PEC

The field assessment confirmed the presence of the Banksia dominated woodlands of the Swan Coastal Plain IBRA region PEC, listed as Priority 3 by DBCA. This PEC differs from the TEC in that it has no minimum condition and patch size thresholds. Vegetation types VT19 and VT20 are representative of the Banksia dominated woodlands of the Swan Coastal Plain IBRA region PEC.

There is 25 ha of the Banksia dominated woodlands of the Swan Coastal Plain IBRA region PEC present within the survey area, ranging from Excellent to Degraded in condition (this total includes 14 ha which also aligns with the Banksia Woodlands of the Swan Coastal Plain EPBC Act TEC).



5.3.2 Banksia Woodlands of the Swan Coastal Plain TEC

Vegetation types 19 and 20 were considered to be potentially representative of the Banksia woodland TEC. However, not all occurrences of these vegetation types are considered to be the Commonwealth TEC, as many do not meet the patch size / condition thresholds. Table 5-4 provides a summary of the Commonwealth Banksia Woodland TEC assessment. In total, 14 ha of vegetation types 19 and 20 met the criteria for the Banksia TEC. These were all in the northern extent of the survey area, near the Forrest Highway and Clifton Road intersections.

The spatial distribution of these TECs and PECs are presented in Figure 11, Appendix A. Appendix G outlines the full TEC assessment and patch sampling details.



Table 5-4 Summary of field assessment for Banksia Woodland TEC

Site	Mapped VT and survey sites	Condition and Size	TEC notes	Photograph	Outcome (Yes / No)
Site 1 - Forrest Highway road reserve (eastern side) (north of Clifton Road).	VT 20 – EmBKg. Quadrat BN16.	Good within the survey area. Not mapped in the adjacent private land, visual assessment only ranged from Good to Degraded. Patch size in survey area:	Eucalyptus marginata over Banksia ilicifolia and B. attenuata over mixed shrubs and herbs. Banksia ilicifolia and B. attenuata present in patch at 2 – 10 % cover. Private land to the east had no access, visual assessment only. Patch size outside PDE is approximately > 30 ha in size of EmBKg vegetation type. Dieback survey (GS Biologic 2018) identifies that area as dieback infested.		Yes – including broader patch in adjacent private land >30 ha in size.
Site 2 – Forrest Hwy road reserve (western side – North of Paris Road).	VT 20 – EmBKg. Quadrats BN36 and BN14. Photo-points: PPMT50, SRU, 49, 48, 47, 46, SPT.	Good to Degraded. Patch size: 1.20 ha in Good Condition. 1.29 ha in Good to Degraded condition.	Eucalyptus marginata over Banksia ilicifolia and B. attenuata over mixed shrubs and herbs. Banksia ilicifolia and B. attenuata present in patch at 2 – 30 % cover. In some areas, tree death and an absence of dieback susceptible species was more evident. Banksia cover reduced to less than 2 % in sections. These sections were assigned a score of Degraded. As the condition occurred in a mosaic pattern (with small sections grading into each other) the overall patch was assigned the Good and Degraded. It is considered that given the overall patch size is 2.49 ha (and gaps of degraded vegetation were less than the 30 m		Yes – Patch size outside PDE is > 1 ha (approximately) in size.



Site	Mapped VT and survey sites	Condition and Size	TEC notes	Photograph	Outcome (Yes / No)
			distance criteria) that the overall patch meets the TEC requirements.		
			Dieback survey (GS Biologic 2018) identifies that area as dieback infested.		
Site 3 - Paris Road / Forrest Hwy intersection.	VT19 – EmAfBaBi. Quadrat BN03. Photo-points PPMT42 and PPMT10.	Patch (1.02 ha) in Excellent Condition to Very Good.	Small patch in Excellent condition meets floristic, condition and size thresholds. Dieback survey (GS Biologic) — Un-infested then into infested.	BN03	Yes
Site 4 Forrest Highway road reserve south of Clifton Road (eastern side) / Raymond Road.	EmAfBaBi.	Mosaic of Good and Degraded condition. Two patches in Good condition (2.73 ha, 1.18 ha and 1.63 ha) with a total of 5.54 ha in Good condition. Remaining 5.34 ha in Degraded condition.	Patch is 10.86 ha in size with more than 50% in Good (4) condition (5.34 ha). Edge effects from adjacent agricultural land (weeds) and evidence of dieback. Eucalyptus marginata (2 – 10 %, 10-20 m) over Agonis flexuosa, Banksia attenuata and B. ilicifolia (10 – 30 %, 6 – 10 m) over Xanthorrhoea brunonis, Hibbertia hypericoides, Dasypogon bromeliifolius and Lyginia barbata (30 %, 0.5 m). Introduced grasses dominant dominate the ground layer. Meets floristic and condition criteria for part of the site. As per guidance statement patch		Yes



Site	Mapped VT and survey sites	Condition and Size	TEC notes	Photograph	Outcome (Yes / No)
			requirements the whole patch forms part of the TEC as over 50% meets the requirements.		
Site 5 Lot 104 and Lot 5 Clifton Road.	VT19 – EmAfBaBi. Quadrats: BN08, BN09 and BN10.	Patch size: 1.74 ha patch in Good condition. Surrounding 6.04 ha in Degraded condition.	Does not meet patch size criteria for the TEC. Dieback survey – un-infested and Infested.		No
Site 6 Lot 104 – near Preston River.	VT19 – EmAfBaBi. Quadrat: BN32.	Patch size: 3.02 ha in Degraded Condition.	Does not meet condition threshold for the TEC. Dieback survey – un-infested.		No



5.3.3 Clay pans of the Swan Coastal Plain TEC

The clay pans of the Swan Coastal Plain ecological community occurs where clay soils form an impermeable layer close to the ground surface, and wetlands form that rely solely on rainfall to fill and then dry to impervious pans in summers (TSSC 2012).

A distinctive feature of the clay pan wetlands is the suite of geophytes and annual flora that germinates, grows and flowers sequentially as these areas dry over summer. The clay pans have a high species richness, a number of local endemics and are the most floristically diverse of the SCP wetlands.

The clay pans Commonwealth TEC (Critically Endangered) corresponds to five separate FCTs, which are also State TECs / PEC, these being:

- Herb rich saline shrublands in clay pans (FCT07) State Vulnerable TEC / Critically Endangered EPBC
- Herb rich shrublands in clay pans (FCT08) State Vulnerable TEC / Critically Endangered EPBC
- Dense shrublands on clay flats (FCT09) State Vulnerable TEC / Critically Endangered EPBC
- Shrublands on dry clay flats (FCT10a) State Endangered TEC / Critically Endangered EPBC
- Clay plans with shrubs over herbs (community 117) State Priority 1 PEC.

For a community to be considered a claypan TEC under the EPBC Act it should have a functioning hydrological regime and meet at least the Good condition category (TSSC 2012). Given the ecological community occurs in very localised locations that can be very small, no minimum patch size is recommended in the TSSC (2012).

A targeted survey for clay pans of the Swan Coastal Plain TECs was undertaken by Ecoedge (2019) across 3.65 ha of vegetation potentially containing claypan TECs. The TEC Herb rich shrublands in clay pans (FCT08) were recorded at six locations, including on Railway Road and Bell Road (Ecoedge 2019). Ecoedge (2019) identified 1.04 ha of TEC Herb rich shrublands in clay pans (FCT08) within the survey area ranging from Excellent to Completely Degraded condition. The TEC Dense shrublands on clay flats (FCT09) was also recorded with a total of 0.07 ha from two locations within the survey area. The condition ranged from Excellent to Very Good.

The Ecoedge (2019) report is provided in Appendix H and the spatial distribution of this TEC is presented in Figure 11, Appendix A.

5.3.4 *Corymbia calophylla - Xanthorrhoea preissii* woodlands and shrublands of the Swan Coastal Plain (FCT 3c) TEC

The Corymbia calophylla - Xanthorrhoea preissii woodlands and shrublands of the Swan Coastal Plain ecological community is one of three Marri dominated plant communities, which historically were probably some of the most common vegetation types on heavy soils on the eastern side of the Swan Coastal Plain. Gibson et al. (1994) recognised three distinct communities in this group. The floristic composition of these communities varies with water regime, with this driest type dominated by Corymbia calophylla and Xanthorrhoea preissii. This ecological community aligns with the Gibson et al. (1994) FCT 3c (ESSS 2000).

The Corymbia calophylla dominated vegetation types (VT15) on the heavier soils through the central section of the survey area (that overlaps with the Guildford Complex) may align with this community. However, a review of the key species recorded in the three quadrats within the VT15 indicates that very few of the common species recorded in this community were present within quadrats and it is considered that in these areas the structure of the vegetation has been highly modified and that it no longer represents FCT 3c. Many of areas are on highly modified road reserves.

Further targeted assessment carried out in August 2019 identified patches of *Corymbia calophylla* over *Xanthorrhoea preissii* on clay soils located on the Guildford Complex that are considered to represent FCT 3c TEC. Vegetation type 15b (CcXp) open woodland to scattered trees of *Corymbia calophylla* over an open shrubland of *Xanthorrhoea preissii*, *Hypocalymma angustifolium* and *Hakea varia* on clay soils is considered to represent the FCT 3c TEC. VT 15b ranged from Good to Degraded condition and is subject to edge effects.



The similarity between BN41 quadrat to Gibson *et al.* (1994) FCT 3c quadrats was examined using PRIMER comparing all species (base quadrat data). Overall quadrat BN41 had low similarity to FCT 3c quadrats in the SWA dataset. Given the results of the statistical analyses, possibly due to the degraded nature of much of the survey area, it was difficult to make firm conclusions regarding the appropriate FCT to assign to each vegetation type based on statistical analysis only. Best matches were drawn from a combination of the statistical analysis and interpretation of FCT descriptions.

A comparison of commonly occurring species (>60%) in Gibson *et al.* 1994 FCT 3c quadrats to species recorded in BN41 was undertaken (Table 5-5). Many of the key indicator species were present in BN41 quadrat when compared with Gibson *et al.* 1994. Based on the presence of key indicator species, clay soil substrate, location on the Guildford Complex and location of nearby FCT 3c occurrences it is likely that FCT 3c occurs within the PDE, based on the precautionary principal.

Six patches representing FCT 3c (VT 15b) were recorded within the survey area, all occurring on road reserves. Four patches were recorded by GHD during the August 2019 targeted survey and two patches were recorded by Ecoedge (2019) (Appendix H). A total of 2.11 ha of FCT 3c was recorded from the survey area ranging from Good to Degraded condition.

The spatial distribution of these occurrences is presented in Figure 11, Appendix A.

Table 5-5 Indicator species comparison between FCT 3c quadrats and BORR quadrat BN41

Species occurring in >60% of Gibson <i>et al</i> (1994) FCT 3c quadrats	Present in Quadrat BH41
Corymbia calophylla	Х
Xanthorrhoea preissii	X
* Briza maxima	X
Caesia micrantha	
Burchardia congesta	
Cyathochaeta avenacea	X
Mesomelaena tetragona	X
Tetaria octandra	X
Gompholobium marginatum	
Neurachne alopecuroidea	X
Banksia nivea (formerly Dryandra nivea)	
Desmocladus flexuosus	X (Desmocladus fascicularis)
Opercularia vaginata	
Lepidosperma sp. (Eastern terete) (BJ Keighery and N Gibson 232) – note name not current	X (Lepidosperma apricola)

5.3.5 Tuart (Eucalyptus gomphocephala) woodlands of the Swan Coastal Plain PEC

Mostly confined to Quindalup Dunes and Spearwood Dunes from Jurien Bay to the Sabina River, with outliers along some rivers. Tuart is the key dominant canopy species, however; Tuart communities comprise a variety of flora and fauna assemblages. Flora commonly occurring with Tuart include *Agonis flexuosa*, *Banksia*



attenuata, B. grandis, Allocasuarina fraseriana, Xylomelum occidentale, Macrozamia riedlei, Xanthorrhoea preissii, Spyridium globulosum, Templetonia retusa and Diplolaena dampieri.

In the survey area, Tuart occurred in scattered locations but did not form continuous canopy cover and was not the dominant overstorey in any of the vegetation types described. The FCT analysis / comparison identified several vegetation types that had affinities to FCT25 — Southern Swan Coastal Plain *E. gomphocephala* — *A. flexuosa* woodlands. However, given that Tuart was not present and that the vegetation units were mostly in Degraded or worse condition it is not considered that they are representative of this PEC. There are no occurrences of the Tuart (*Eucalyptus gomphocephala*) woodlands of the Swan Coastal Plain PEC within the survey area.

5.3.6 Corymbia calophylla woodlands on heavy soils of the southern Swan Coastal Plain (FCT 1b) TEC

Vegetation type 11 (Open forest of *Corymbia calophylla* and *Eucalyptus rudis* over *Agonis flexuosa*) which occurs as a fringe along the Preston River is similar to FCT1b. However, even though it was rated as Good in condition, it has a depauperate understorey and lacks many of the species characteristic of FCT1b TEC (Ecoedge 2018). This may be a different community altogether and be an example of a riverine vegetation type not sampled by the survey of Gibson *et al.* (1994), which acknowledged it had not covered riverine communities sufficiently, mainly because examples in good or better condition are rare. Smith (2002) found a similar community in a survey of riverine and alluvial plain communities. His Community III, the *'Eucalyptus rudis – Corymbia calophylla – Agonis flexuosa* Community' had low numbers of understorey species and all examples had been impacted by livestock grazing (Ecoedge 2018). The vegetation along the Preston River is not considered to be the FCT1b TEC.

Ecoedge (2018) noted that the vegetation unit along the Preston River is an example of a riverine community that has largely disappeared on the southern Swan Coastal Plain and is regionally significant. There is 21.63 ha of riverine vegetation associated with the Preston River present within the survey area.

5.4 Other significant vegetation

The survey area traverses a number of rivers, small drainage lines, as well as seasonally inundated areas (wetlands) that support riparian vegetation. The majority of the vegetation (over 80 %) in these areas was rated as Degraded to Completely Degraded in condition with scattered trees over introduced grasses.

Excluding vegetation associated with the Preston River (see section 5.3.5), the survey mapped 10.27 ha of riparian vegetation in Good – Degraded or better condition. This vegetation was considered to be representative of 'other significant vegetation', and includes:

Very Good (3): 1.62 ha

• Good (4): 1.81 ha

Good to Degraded (5): 6.84 ha.

5.5 Flora diversity

Four hundred and fourteen flora species (including subspecies and varieties and un-identified species) representing 70 families and 210 genera were recorded from the survey area during the field survey. This total comprised 299 native species and 115 introduced / planted flora species.

Dominant families recorded from the survey area included:

- Fabaceae (48 species including 16 introduced species)
- Myrtaceae (40 species including 10 introduced / planted species)
- Orchidaceae (32 species including one introduced species)
- Cyperaceae (32 species including 3 introduced)
- Poaceae (29 species including 20 introduced species).



A flora species list for the survey area is provided in Appendix F.

A species accumulation curve was generated using PRIMER to assess adequacy of sampling effort within the survey area. The species accumulation curve for the survey area, based on flora recorded within quadrats, is approaching an asymptote, which suggests that the current survey effort is sufficient. Furthermore, the bootstrap estimate of species richness generated from this data indicates that 216.28 species could be expected from the survey area based on the diversity recorded within quadrats. The total species recorded from the survey area was 414 flora species, which is substantially above the predicted species diversity estimate. The survey area is considered representative of the floristic diversity in the area.

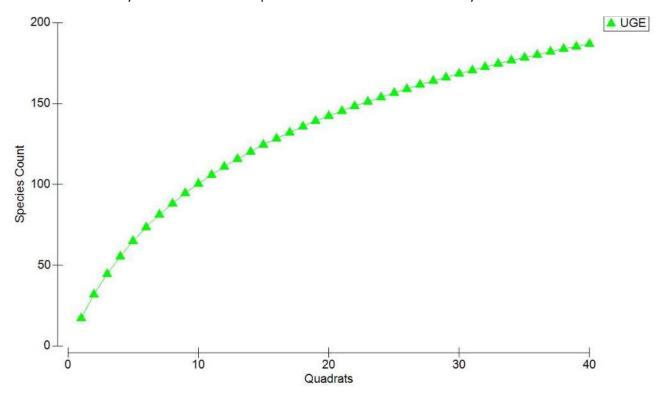


Plate 4 Species accumulation curve

5.6 Conservation significant flora

No EPBC Act or BC Act listed flora were recorded within the survey area. Five DBCA Priority-listed flora species were recorded within the survey area during the field survey.

The locations of the recorded DBCA Priority-listed flora recorded within the survey area are mapped in Figure 11, Appendix A. Species location data and number of plants recorded is presented in Appendix F.

Acacia semitrullata – Priority 4 (Plate 5)

Acacia semitrullata is an erect, pungent shrub to about 0.5 m high with cream-white flowers. The species grows in white to grey sand on sand plains and is recorded from the Jarrah Forrest, Swan Coastal Plain and Warren IBRA Bioregions (WA Herbarium 1998—). Acacia semitrullata was recorded from 88 locations (144 plants) within the survey area. It was frequently recorded from Eucalyptus woodlands and Eucalyptus / Banksia woodlands (VT19 and VT20) and within the Melaleuca preissiana and Kunzea glabrescens damplands (VT5). All records were from the norther extent of the survey area, in the vicinity of Forrest Highway and Clifton Road.

It is likely this plant would be scattered throughout these vegetation types where they are in Good or better condition.



Chamaescilla gibsonii - Priority 3 (Plate 6)

Chamaescilla gibsonii is a clumped tuberous herb with blue flowers. It occurs on clay to sandy clay in winter wet flats and shallow water filled claypans. Plants of this species were recorded from two locations within the survey area (as a less than 2% component of the vegetation). It was recorded from low lying sites that would be seasonally inundated. One record was within the *Melaleuca rhaphiophylla* and *Melaleuca lateritia* Shrubland (VT12) and the other from *Melaleuca preissiana / Kunzea glabrescens* dampland (VT7).

Caladenia speciosa – Priority 4 (Plate 7 and Plate 8)

The Sandplain White Spider Orchid (*Caladenia speciosa*) is a tuberous, perennial herb approximately 0.35 to 0.6 m high, with white to pink flowers. This species is reported to flower in September to October. It grows in white, grey or black sands and is recorded from the Jarrah Forest and Swan Coastal Plain IBRA Bioregions (WA Herbarium 1998–). *C. speciosa* was recorded from fifteen locations within the survey area in *Eucalyptus / Banksia* woodland along the western side of Forrest Highway. The survey period was towards the end of this species flowering season, and it is likely this species would occur at more locations within the *Eucalyptus / Banksia* woodlands.

Eucalyptus rudis subsp. cratyantha - Priority 4

Eucalyptus rudis subsp. cratyantha is a tree to 20 m high with rough box-type bark. This species flowers between July and September. It grows on loam and clay soils often near drainage lines and flood plains and is recorded from the Jarrah Forest, Warren and Swan Coastal Plain IBRA Bioregions (WA Herbarium 1998-). One individual of E. rudis subsp. cratyantha was recorded at one location within the survey area in Corymbia calophylla and Melaleuca preissiana open woodland on clay flats. It is likely this subspecies occurs at more locations within E. rudis habitat across the survey area.

Schoenus aff. Ioliaceus - Priority 2

Ecoedge (2019) (Appendix G) recorded *Schoenus* aff. *Ioliaceus* in claypan vegetation within Waterloo Reserve immediately east of Wireless Road. Identification was uncertain because of the poor quality of the specimen. For the purposes of this report, it is considered to be the priority species until determined otherwise.



Plate 5 Acacia semitrullata



Plate 6 Chamaescilla gibsonii





Plate 7 Caladenia speciosa



Plate 8 Caladenia speciosa

Targeted search results

Desktop searches have identified several EPBC Act / BC Act flora that are known / predicted to occur. Further information on the likelihood of occurrence for these species is provided below post survey:

- Caladenia huegelii (King Spider Orchid). EPBC Act Endangered / BC Act Critically Endangered
- Diuris drummondii (Tall Donkey orchid). EPBC Act/ BC Act Vulnerable
- Diuris micrantha (Dwarf bee-orchid). EPBC Act/ BC Act Vulnerable
- Drakaea elastica (Glossy-leaved hammer orchid). EPBC Act Endangered / BC Act Critically Endangered
- Drakaea micrantha (Dwarf hammer orchid). EPBC Act Vulnerable / BC Act Endangered
- Eleocharis keigheryi (Keighery's Eleocharis). EPBC Act/BC Act Vulnerable

Drakaea elastica and Drakaea micrantha

Drakaea elastica was historically recorded from one location, at the northern extent near the Brunswick River within the Forrest Highway road reserve.

The section of road reserve was also searched for *D. elastica* by a Main Roads environmental scientist familiar with the species on 28 August 2017, by a Senior Botanist and Botanist on 21 August 2018 and 2019, and by DBCA Flora Officer Mr Andrew Webb on 20 August 2018 and the species was not observed.

A further six target *Drakaea* survey sites were searched by Senior Botanist/Botanist between 19 and 30 August 2019. These searches did not locate any *Drakaea elastica* and/or *D. micrantha*. Mapping showing the location of the search sites is shown in Figure 2 (Appendix A) and a description of each search site is provided in Appendix D.

The post survey likelihood for both *Drakaea elastica* and *D. micrantha* concludes that these species are unlikely to occur in the survey area when considering that suitable survey effort covering all potential habitats over multiple surveys has been undertaken during the preferred survey timing for species detection. While suitable habitat exists within the survey area, disturbances such as weed invasion, grazing, edge effects, tracks, clearing and rubbish dumping have led to the habitat being disturbed and reducing the habitat condition. Known locations of *Drakaea elastica* and *D. micrantha* outside of the survey area are typically in larger continuous patches containing suitable habitat that is in Very Good to Excellent condition. The preferred habitat for the species consists of thickets of *Kunzea glabrescens* with open patches of white sand, often shaded, near damplands. This specific habitat was not commonly recorded in the survey area, and when targeted the habitat was often degraded by one or a number of disturbances listed above. While the species may not flower each year, targeted surveys for the presence of the *Drakaea* leaf were undertaken early in the season to ensure that if *Drakaea* species were present it would have been detected through adequate survey effort.



Diuris drummondii

A targeted survey for *Diuris drummondii* was carried out in December 2018 of 20 sites within the PDE. Prior to completing the search a nearby known location of *Diuris drummondii* was visited, and the species was confirmed to be flowering.

Grid and meander searches of the 20 sites were carried out by two senior botanists and a support ecologist over of three days. Mapping showing the location of the search sites is shown in Figure 2 (Appendix A) and a description of each search site is provided in Appendix D.

No *D. drummondii* were observed from any of the search areas. Many of the sites are highly disturbed with limited native species remaining, high weed invasion and grazed by cattle. It is considered that *Diuris drummondii* is unlikely to occur in the survey area when considering that suitable survey effort covering all potential habitats was undertaken during the preferred survey timing for species detection. While the species may not flower each year, targeted surveys for the presence of the *Diuris drummondii* were undertaken during appropriate survey timing for the species the species was not detected either from flowering or vegetative growth (long stem and leaf).

The *D. drummondii* conservation advice (DEWHA 2008) notes that inappropriate fire regimes, in particular fire between July and early January, will damage the above ground parts of this plant. It is considered that fire history did not have an impact on the likely detectability of the species as recent occurrences of fires were not recorded within the targeted search areas.

Diuris micrantha

It is considered that *D. micrantha* is unlikely to occur in the survey area when considering that suitable survey effort covering all potential habitats, such as Kunzea thickets in Banksia Woodlands near wetlands. Targeted surveys were undertaken over multiple trips during the preferred survey timing for species detection. In addition, the claypan assessment (Ecoedge 2019) undertook targeted searches for conservation listed species in and near wetlands and did not record the species. Suitable small areas of habitat exists within the survey area, however disturbances such as weed invasion, edge effects, tracks, clearing and rubbish dumping have led to the habitat being disturbed and reducing the habitat condition. Areas in better condition, were adequately surveyed.

Caladenia huegelii

The post survey likelihood for *Caladenia huegelii* is unlikely to occur in the survey area when considering that suitable survey effort using systematic transects covering all potential habitats over multiple surveys has been undertaken during the preferred survey timing for species detection. These surveys were undertaken during the targeted searches for *Drakaea* sp in Banksia woodland habitat, which includes VT19 and 20. Mapping showing the location of the search sites (*Drakaea* sp search areas) is shown in Figure 2 (Appendix A). While suitable habitat exists within the survey area, however disturbances such as weed invasion, grazing, edge effects, tracks, clearing and rubbish dumping have led to the habitat being disturbed and reducing the habitat condition.

Eleocharis keigheryi

The post survey likelihood for *Eleocharis keigheryi* is unlikely to occur in the survey area when considering that suitable survey effort covering all potential specific claypan habitats has been undertaken during the preferred survey timing for species detection. In addition the claypan assessment (Ecoedge 2019, Appendix H) undertook targeted searches for conservation listed species in and near wetlands and did not record the species. Suitable small areas of claypan habitat exists within the survey area, disturbances such as weed invasion, edge effects, tracks, clearing and rubbish dumping have led to the habitat being disturbed and reducing the habitat condition. Areas in better condition, were adequately surveyed. The closest known record is near St Helena Road, east of the central area of the development envelope and approximately 600 m north east from the easternmost extent of the Harris Road development area, this location is considered



unreliable as the point is located in a cleared paddock. Suitable survey effort in this area in potential habitat did not record the species and it is considered unlikely to occur in the survey area.

5.6.1 Likelihood of occurrence

A likelihood of occurrence assessment was conducted post-field survey for all conservation significant flora species identified in the desktop assessment, including TPFL and WAHERB database records (Appendix I). This assessment took into account previous records, habitat requirements, efficacy of the survey, intensity of the survey, flowering times and the cryptic nature of species.

The likelihood of occurrence assessment post-field survey concluded that five species are known to occur (including one species not identified in the desktop assessment), and 16 species possibly occur. A summary of conservation significant species which are known, likely or possibly occur within the survey area has been included in Table 5-6.

Table 5-6 Summary of conservation significant species recorded as occuring or potentially occuring within or near the survey area

Species	EPBC Act Status	BC Act / DBCA Status	Likelihood of Occurrence
Synaphea odocoileops	-	P1	Possible
Leptomeria furtiva	-	P2	Possible
Leucopogon sp. Busselton (D. Cooper 243)	-	P2	Possible
Schoenus Ioliaceus	-	P2	Possible
Angianthus drummondii	-	P3	Possible
Blennospora doliiformis	-	P3	Possible
Carex tereticaulis	-	P3	Possible
Chamaescilla gibsonii	-	P3	Known
Schoenus benthamii	-	P3	Possible
Schoenus capillifolius	-	P3	Possible
Verticordia attenuata	-	P3	Possible
Acacia flagelliformis	-	P4	Possible
Acacia semitrullata	-	P4	Known
Aponogeton hexatepalus (Stalked Water Ribbons)	-	P4	Possible
Caladenia speciosa	-	P4	Known
Eucalyptus rudis subsp. cratyantha	-	P4	Known
Pultenaea skinneri	-	P4	Possible
Rumex drummondii	-	P4	Possible
Schoenus natans	-	P4	Possible
Stylidium longitubum (Jumping Jacks)	-	P4	Possible

 $Note: CE: Critically\ Endangered,\ E:\ Endangered,\ V:\ Vulnerable,\ P:\ Priority.$



5.7 Other flora of interest

Ecoedge (2019) recorded a species of *Lepidosperma* that is tentatively identified as *Lepidosperma aff.* apricola until verification at the W.A. Herbarium is completed. This species is considered a flora of interest as it was previously known from the Darling Plateau and would represent a range extension into a new habitat (clay pans) (Ecoedge 2019).

5.8 Introduced flora

One hundred and fifteen introduced flora species were recorded in the survey area. Of the introduced species, five are listed as Declared Pests under the *Biosecurity and Management Act 2007* and/or as a Weed of National Significance (WONS):

- * Gomphocarpus fruticosus (Narrowleaf Cottonbush) Declared Pest
- * Asparagus asparagoides (Bridal Creeper) Declared Pest and WONS
- * Zantedeschia aethiopica (Arum lily) Declared Pest
- *Moraea flaccida (One-leaf Cape Tulip) Declared Pest
- * Solanum linnaeanum (Apple of Sodom) Declared Pest.

The remaining introduced species are considered environmental weeds and all have been previously recorded on the Swan Coastal Plain. The locations of the declared weeds is shown in Figure 9, Appendix A. Species location data and number of plants recorded is presented in Appendix F.



6 REFERENCES

Beard, JS 1979, Vegetation Survey of Western Australia: the Vegetation of the Perth Area Western Australia, map and explanatory memoir 1:250,000 series, Applecross, Vegmap Publications.

Beard, JS 1990, Plant Life of Western Australia, Perth, Kangaroo Press.

Biota Environmental Sciences 2016, *Bunbury Outer Ring Road Southern Section – Reassessment of Floristic Communities*, unpublished report prepared for Main Roads Western Australia, December 2016.

Biota Environmental Sciences 2018, *Bunbury Outer Ring Road Southern Section – Banksia Woodlands TEC Assessment*, unpublished report prepared for Main Roads Western Australia, February 2018.

Bureau of Meteorology (BoM) 2019, *Climate Data Online*, retrieved January 2019, from http://www.bom.gov.au/climate/data/.

Churchward, HM and McArthur, WM 1980, Landforms and Soils of the Darling System, Western Australia, in Atlas of Natural Resources, Darling System Western Australia, Department of Conservation and Environment, Western Australia.

Clarke, KR and Gorley, RN 2006, PRIMER v6, Plymouth, United Kingdom, PRIMER-E.

Commonwealth of Australia 2013, Survey Guidelines for Australia's Threatened Orchids – Guidelines for Detecting Orchids Listed as Threatened under the Environment Protection and Biodiversity Conservation Act 1999, retrieved November 2018 from http://www.environment.gov.au/resource/draft-survey-guidelines-australias-threatened-orchids

Department of Biodiversity, Conservation and Attractions (DBCA) 2007–, *NatureMap: Mapping Western Australia's Biodiversity*, retrieved August 2018, from http://naturemap.dpaw.wa.gov.au/default.aspx/.

Department of Biodiversity, Conservation and Attractions (DBCA) 2019, *Priority Ecological Communities for Western Australia*, *version 28*, retrieved January 2019, from https://www.dpaw.wa.gov.au/images/documents/plants-animals/threatened-species/Listings/priority_ecological_communities_list.pdf

Department of Environmental Protection (DEP) 1996, System 6 and Part System 1 Update Programme, unpublished bushland plot and area records and analysis. Perth, WA.

Department of the Environment 2012, *Interim Biogeographic Regionalisation for Australia (IBRA), version 7*, retrieved August 2018, from http://www.environment.gov.au/land/nrs/science/ibra/australias-bioregions-maps.

Department of the Environment and Energy (DEE) 2018a, Environmental Protection and Biodiversity Conservation Act 1999 Protected Matters Search Tool Results, retrieved July 2018, from http://www.environment.gov.au/epbc/pmst/index.html.

Department of the Environment and Energy (DEE) 2018b, *Environment Protection and Biodiversity Act 1999 List of Threatened Flora*, retrieved December 2018, from http://www.environment.gov.au/cgibin/sprat/public/publicthreatenedlist.pl?wanted=flora.

Department of the Environment, Water, Heritage and the Arts (DEHA) 2008. *Approved Conservation Advice for Diuris drummondii (Tall Donkey Orchid)*. Canberra.

Ecoedge 2018, A Flora and Vegetation survey on Lot 104 Willinge Drive Davenport, unpublished report prepared for Main Roads Western Australia, February 2018.



Ecoedge 2019, Bunbury Outer Ring Road Central and Northern Sections Claypan Threatened Ecological Community Assessment Survey, unpublished report prepared for Main Roads Western Australia, August 2019.

Endangered Species Scientific Subcommittee 2000, Commonwealth Listing Advice on Corymbia calophylla - Xanthorrhoea preissii woodlands and shrublands of the Swan Coastal Plain, retrieved December 2018, from http://www.environment.gov.au/biodiversity/threatened/communities/calophylla-x-preissii.html

EPA 2004, Guidance of the Assessment of Environmental Factors, Terrestrial Flora and Vegetation Surveys for Environmental Impact Assessment in Western Australia, Guidance Statement No. 51, Perth, Environmental Protection Authority.

Environmental Protection Authority (EPA) 2016, *Technical Guidance – Terrestrial Vertebrate Fauna Surveys*, Perth, Environmental Protection Authority.

Executive Steering Committee for Australian Vegetation Information (ESCAVI) 2003, Australian Vegetation Attribute Manual: National Vegetation Information System, Version 6.0, Canberra, Department of the Environment and Heritage.

Geological Survey of WA 2009, Bunbury, 1:100,000 resource potential for land use planning, East Perth WA.

Gibson, N, Keighery, BJ, Keighery, GJ, Burbridge, AH and Lyons, MN 1994, *A Floristic Survey of the Southern Swan Coastal Plain*, Perth, Unpublished Report for the Australian Heritage Commission prepared by Department of Conservation and Land Management and the Conservation Council of Western Australia (Inc).

GHD Pty Ltd (GHD) 2010, *Bunbury Port Access Road Project Stage 2, Flora and Vegetation Survey*, unpublished report prepared for Main Roads Western Australia.

GHD 2014, Lot 1 Ducane Road, Environmental Values Assessment, unpublished report for Main Roads Western Australia.

GHD Pty Ltd (GHD) 2015a, Waterloo Urban and Industrial Expansion, Flora and Fauna Survey, unpublished report prepared for the Shire of Dardanup, March 2015.

GHD Pty Ltd (GHD) 2015b, Bunbury Outer Ring Road, South Western Highway to Bussell Highway, Flora and Vegetation Assessment, Phase 1 and Phase 2, unpublished report for Main Roads Western Australia, December 2015.

Government of Western Australia (GoWA) 2000, Bush Forever Volume 2, Directory of Bush Forever Sites Perth, Perth, Department of Environmental Protection.

Government of Western Australia (GoWA) 2018a, *Data WA*, retrieved August 2018, from https://data.wa.gov.au/.

Government of Western Australia (GoWA) 2018b, 2017 Statewide Vegetation Statistics incorporating the CAR Reserve Analysis (Full report), Current as of December 2017, Perth, Australia, Department of Biodiversity, Conservation and Attractions, retrieved December 2018, from https://data.wa.gov.au/.

Government of Western Australia (GoWA) 2018c, 2017 South West Vegetation Complex Statistics, Current as of October 2017, Perth, Australia, Department of Biodiversity, Conservation and Attractions, retrieved December 2018, from https://data.wa.gov.au/.

Griffin EA 1994, Floristic Survey of Northern Sandplains between Perth and Geraldton, unpublished report to the Heritage Council of WA for the Australian Heritage Commission, Canberra, Australian Capital Territory.

Great Southern Biologic (GS Biologic) 2018, *Phytophthora Dieback Occurrence Survey, Bunbury Outer Ring Road North*, unpublished report prepared for GHD, October 2018.



Hill, AL, Semeniuk, CA, Seneniuk, V and del Marco, A 1996, Wetlands of the Swan Coastal Plain, Volume 2: Wetland Mapping, Classification and Evaluation – Wetland Atlas, prepared for the Water and Rivers Commission and the Department of Environmental Protection, Perth, Western Australia.

Heddle, EM, Loneragan. OW and Havel JJ 1980, *Vegetation Complexes of the Darling System, Western Australia*, in Atlas of Natural Resources, Darling System Western Australia, Department of Conservation and Environment.

Keighery, BJ 1994, Bushland Plant Survey: A Guide to Plant Community Survey for the Community, Nedlands, Australia, Wildflower Society of Western Australia (Inc.).

Keighery GJ 1996, *Plot records from Tuart dominated communities*. Unpublished database. Department of Conservation and Land Management, Wanneroo, WA

McArthur, WM and Bettenay, E 1960, *The development and distribution of the soils on the Swan Coastal Plain*, Western Australia, CSIRO, Melbourne.

Mitchell, D, Williams, K & Desmond, A 2002, Swan Coastal Plain 2 (SWA2 — Swan Coastal Plain subregion), in Department of Conservation and Land Management (ed), A Biodiversity Audit of Western Australia's 53 Biogeographical Subregions in 2002, pp 724.

Shepherd, DP, Beeston, GR, and Hopkins, AJM 2002, *Native Vegetation in Western Australia – Extent, Type and Status*, Resource Management Technical Report 249, Department of Agriculture, Western Australia.

Smith, RS 2002, A botanical survey of vegetation remnants on heavy soils between Harvey and Dardanup, unpublished report for the Department of Conservation and Land Management, Bunbury.

Threatened Species Scientific Committee (TSSC) 2012, Commonwealth Listing Advice on Claypans of the Swan Coastal Plain. Department of Sustainability, Environment, Water, Population and Communities. Canberra, ACT. Available from: http://www.environment.gov.au/biodiversity/threatened/communities/pubs/121-listing-advice.pdf

Threatened Species Scientific Community (TSSC) 2013, Commonwealth Conservation Advice for Subtropical and Temperate Coastal Saltmarsh, Canberra: Department of Sustainability, Environment, Water, Population and Communities, Canberra. Available at

http://www.environment.gov.au/biodiversity/threatened/communities/pubs/118-conservation-advice.pdf.

Threatened Species Scientific Community (TSSC) 2016, Environmental Protection and Biodiversity Conservation Act 1999 Approved Conservation Advice (incorporating listing advice) for the Banksia Woodlands of the Swan Coastal Plain Ecological Community, Department of the Environment and Energy, Canberra. Available at: http://www.environment.gov.au/biodiversity/threatened/communities/pubs/131-conservation-advice.pdf.

Webb, A, Kinloch, J, Keighery, G and Pitt G 2016, *The extension of vegetation complex mapping to landform boundaries with the Swan Coastal Plain landform and forested region of south-west Western Australia*, Perth, WA, DBCA.

Western Australian (WA) Herbarium 1998–, *FloraBase–the Western Australian Flora*, Biodiversity, Conservation and Attractions, retrieved December 2018, from http://florabase.dpaw.wa.gov.au/.

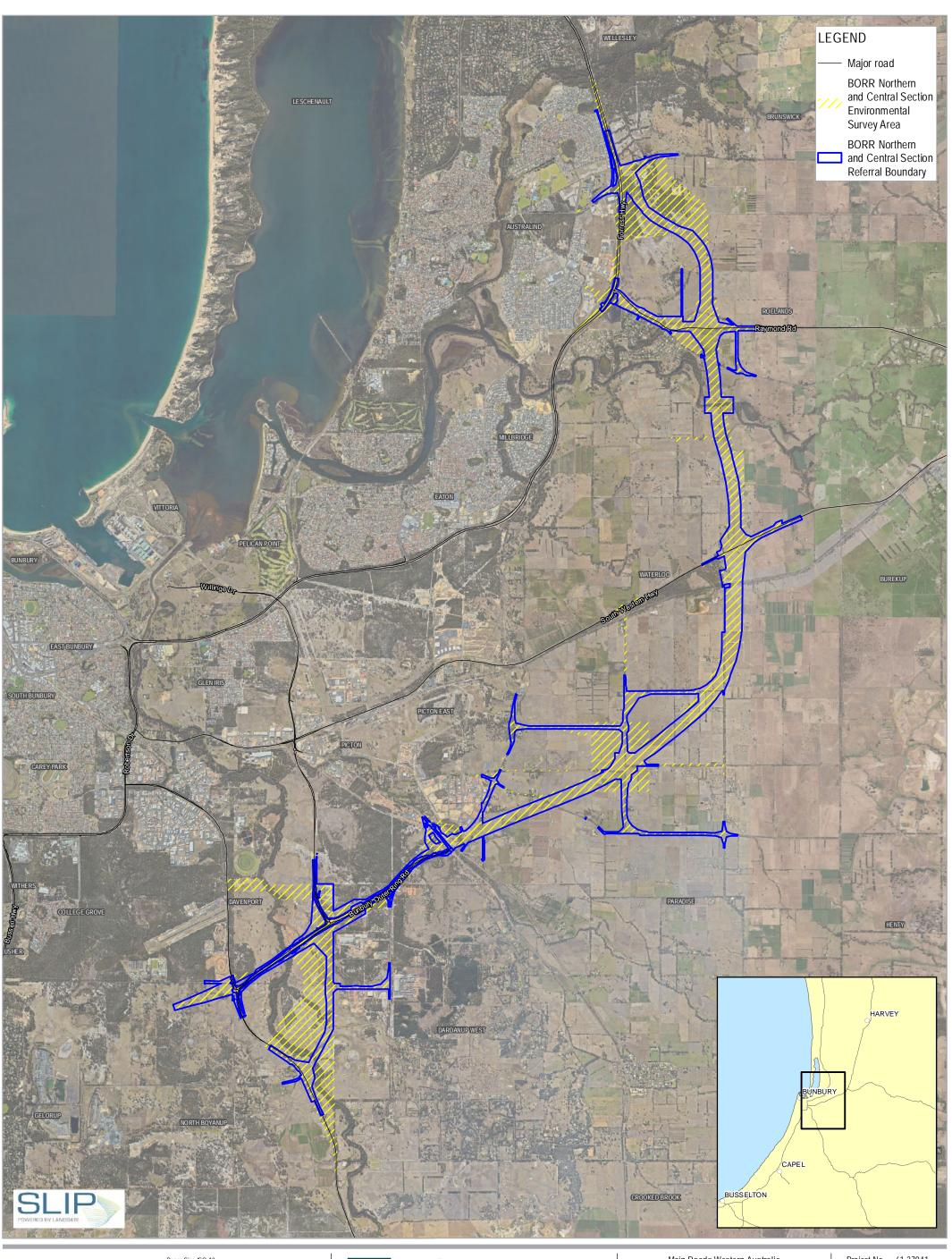
Weston AS, Griffin EA and Trudgen M 1993, Flora and Vegetation Conservation Values of the Ellenbrook Estate. Conducted for Bowman Bishaw Gorham 1993.




APPENDIX A

Figures

Figure 1	Project locality
Figure 2	Survey area and sample locations
Figure 3	Soil-landscape types within the survey area
Figure 4	Hydrological aspects within the survey area
Figure 5	Vegetation association mapping within the survey area
Figure 6	Vegetation complex mapping within the survey area
Figure 7	Biological constraints within the survey area
Figure 8	Previous survey extents
Figure 9	Vegetation types
Figure 10	Vegetation condition and significant weeds
Figure 11	Conservation and other significant ecological communities and flora





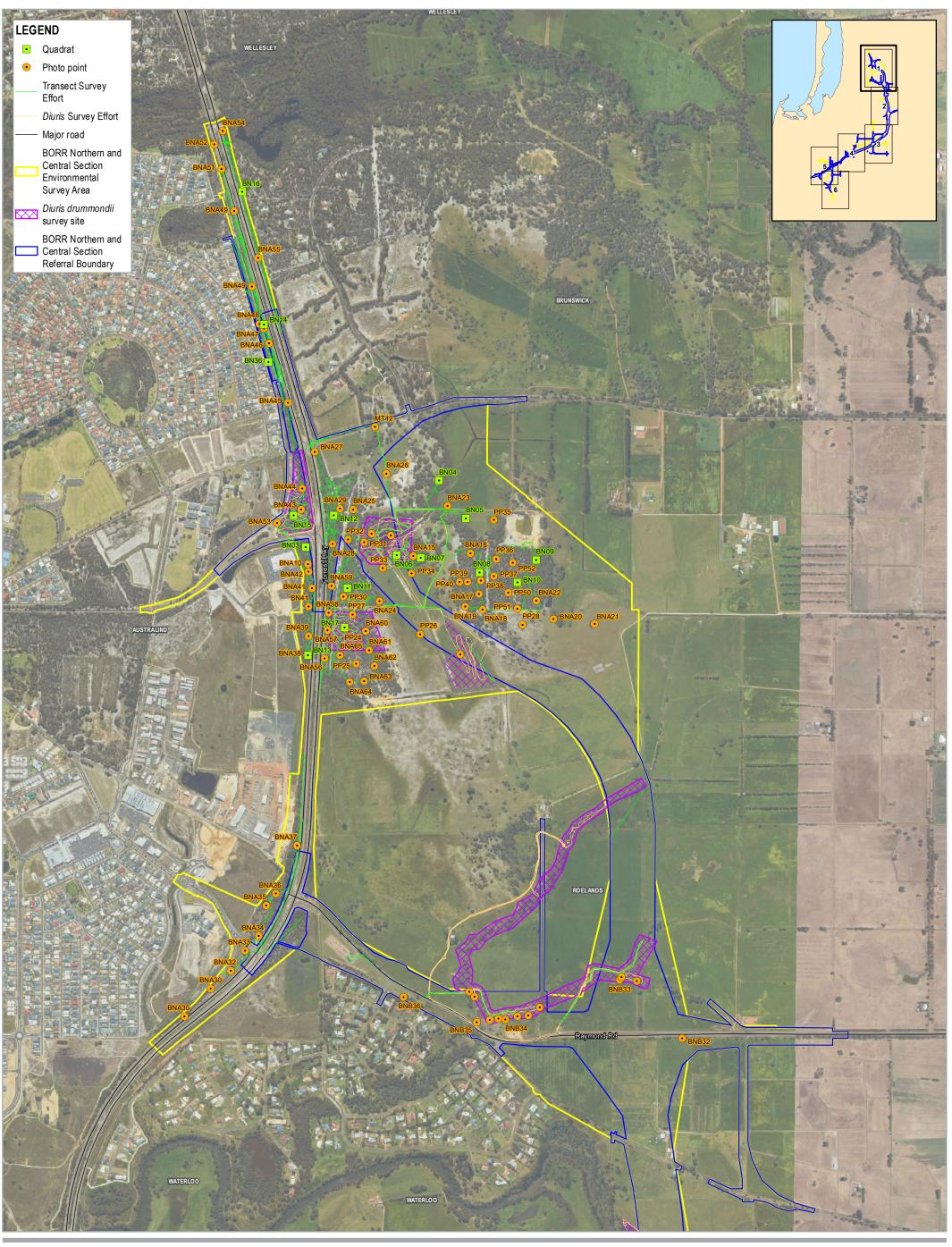






Main Roads Western Australia Bunbury Outer Ring Road Project No. 61-37041 Revision No. 2 Date 19 Nov 2019

Project Location







Metres Map Projection: Transverse Mercator Horizontal Datum: GDA 1994 Grid: GDA 1994 Perth Coastal Grid 1994



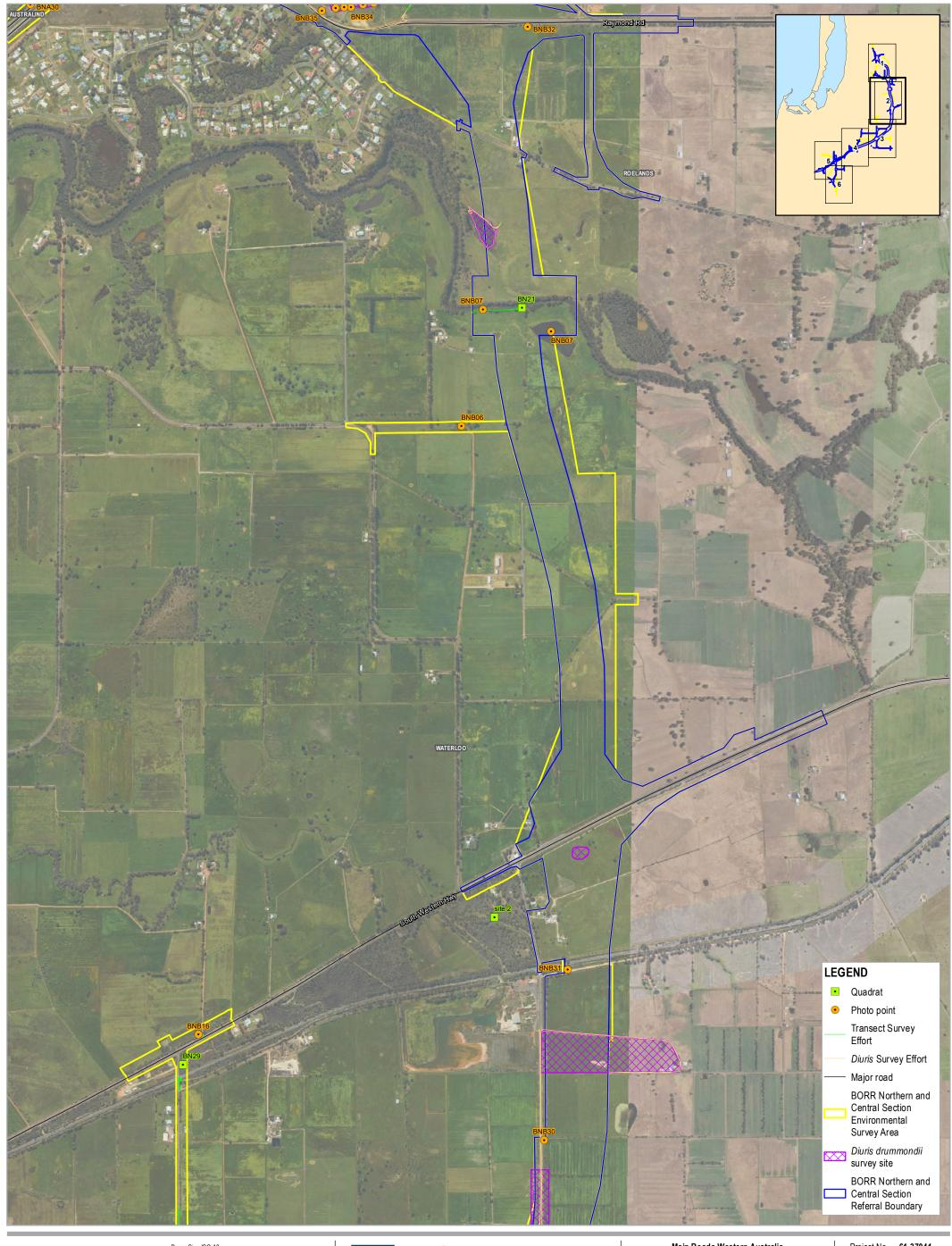




Main Roads Western Australia **Bunbury Outer Ring Road**

Project No. 61-37041 Revision No. 2 Date 28 Jan 2020

Page 1 of 6





Paper Size ISO A3



Metres Map Projection: Transverse Mercator Horizontal Datum: GDA 1994 Grid: GDA 1994 Perth Coastal Grid 1994





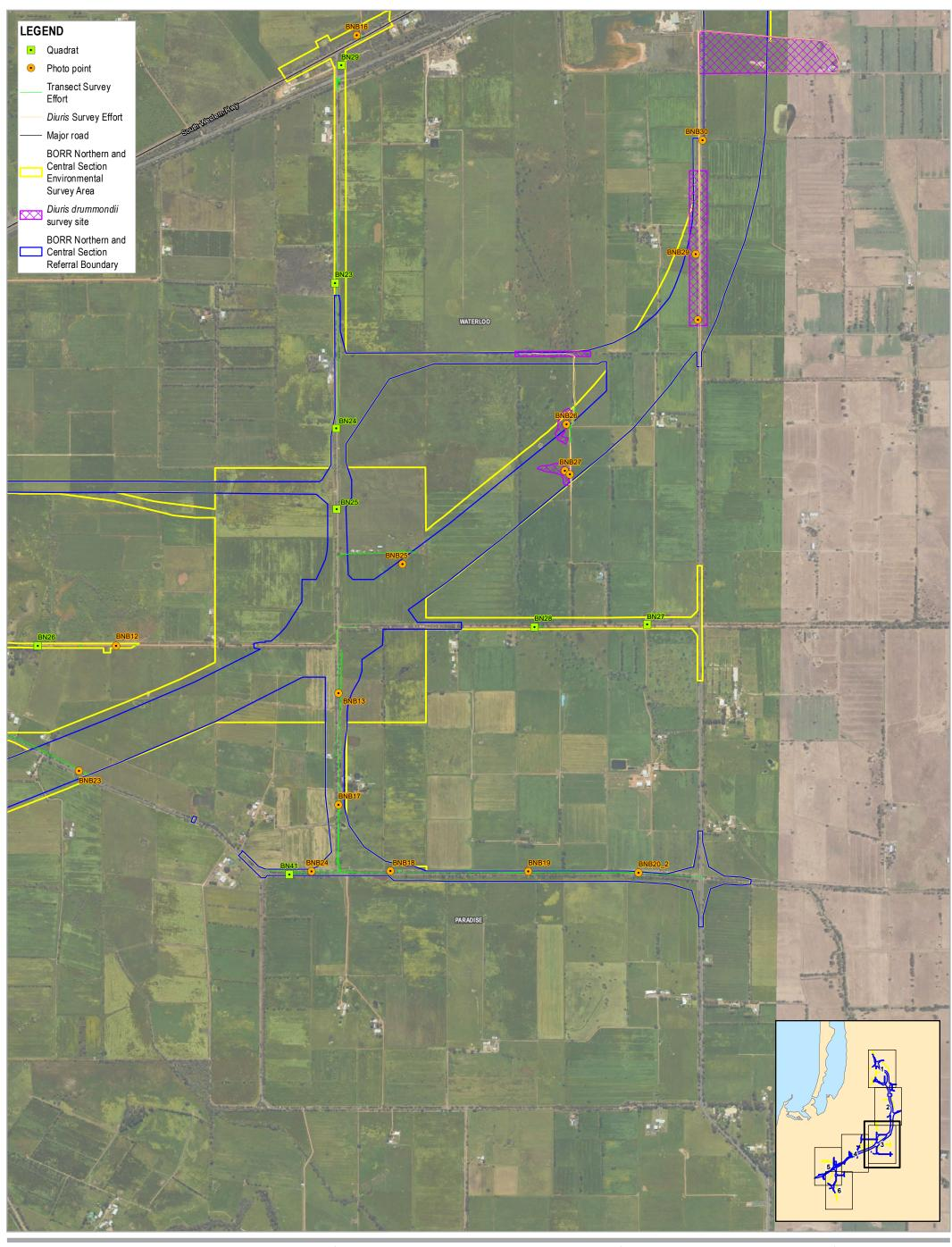




Main Roads Western Australia **Bunbury Outer Ring Road**

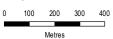
Project No. 61-37041 Revision No. 2 on No. **2**Date **28 Jan 2020**

Page 2 of 6









Map Projection: Transverse Mercator Horizontal Datum: GDA 1994 Grid: GDA 1994 Perth Coastal Grid 1994





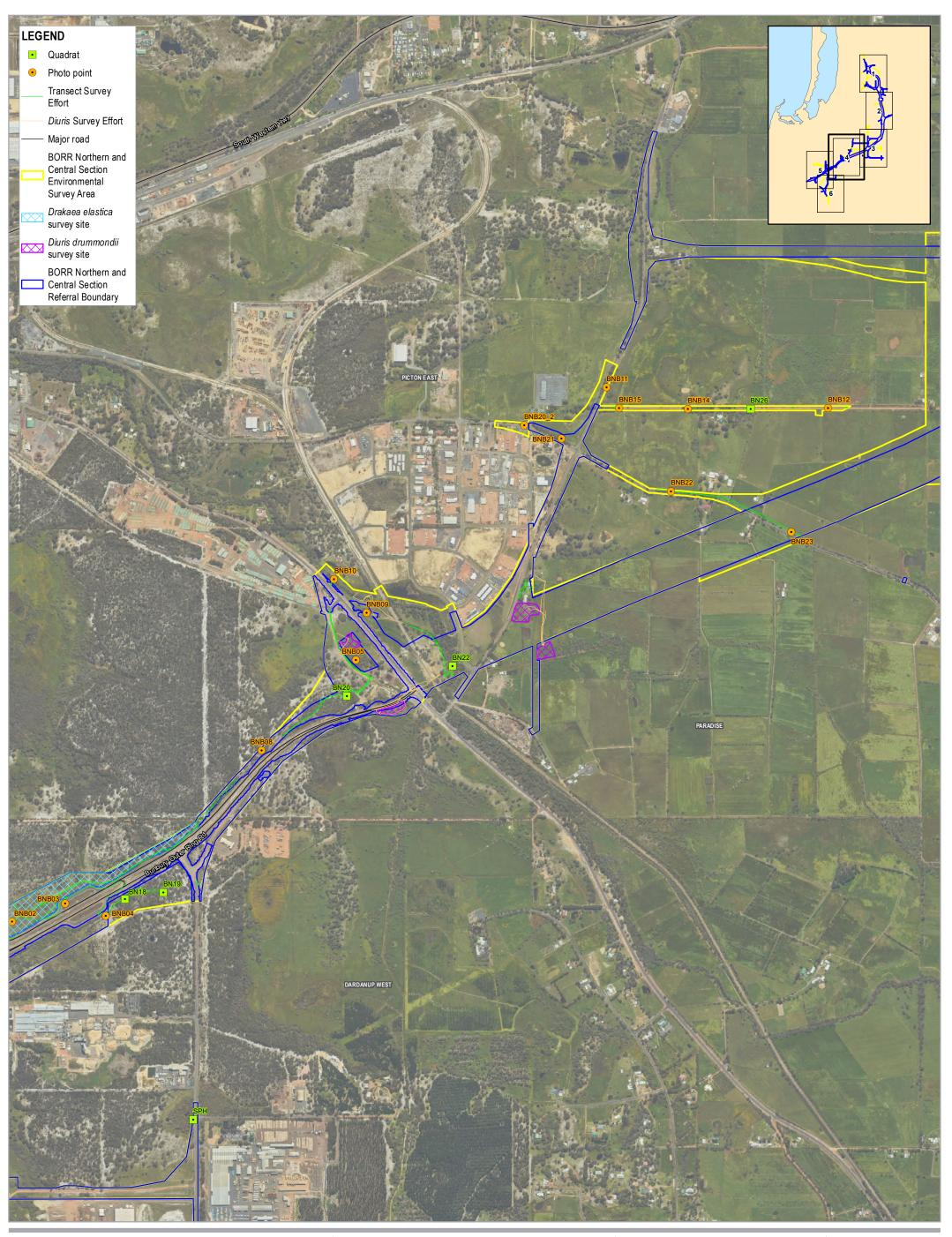




Main Roads Western Australia **Bunbury Outer Ring Road**

Project No. 61-37041 Revision No. 2 Date 28 Jan 2020

Page 3 of 6





Paper Size ISO A3



G:16137041\19_0_GISIMaps\Working\BORR North Flora and \\
\text{Veg}\(\)6137041_002_Survey\Extents\And\Locations_\text{Rev2}\text{.mxd}
\text{Print}\(\) date: 28 Jan 20 20 - 12:37

Metres
Map Projection: Transverse Mercator
Horizontal Datum: GDA 1994
Grid: GDA 1994 Perth Coastal Grid 1994

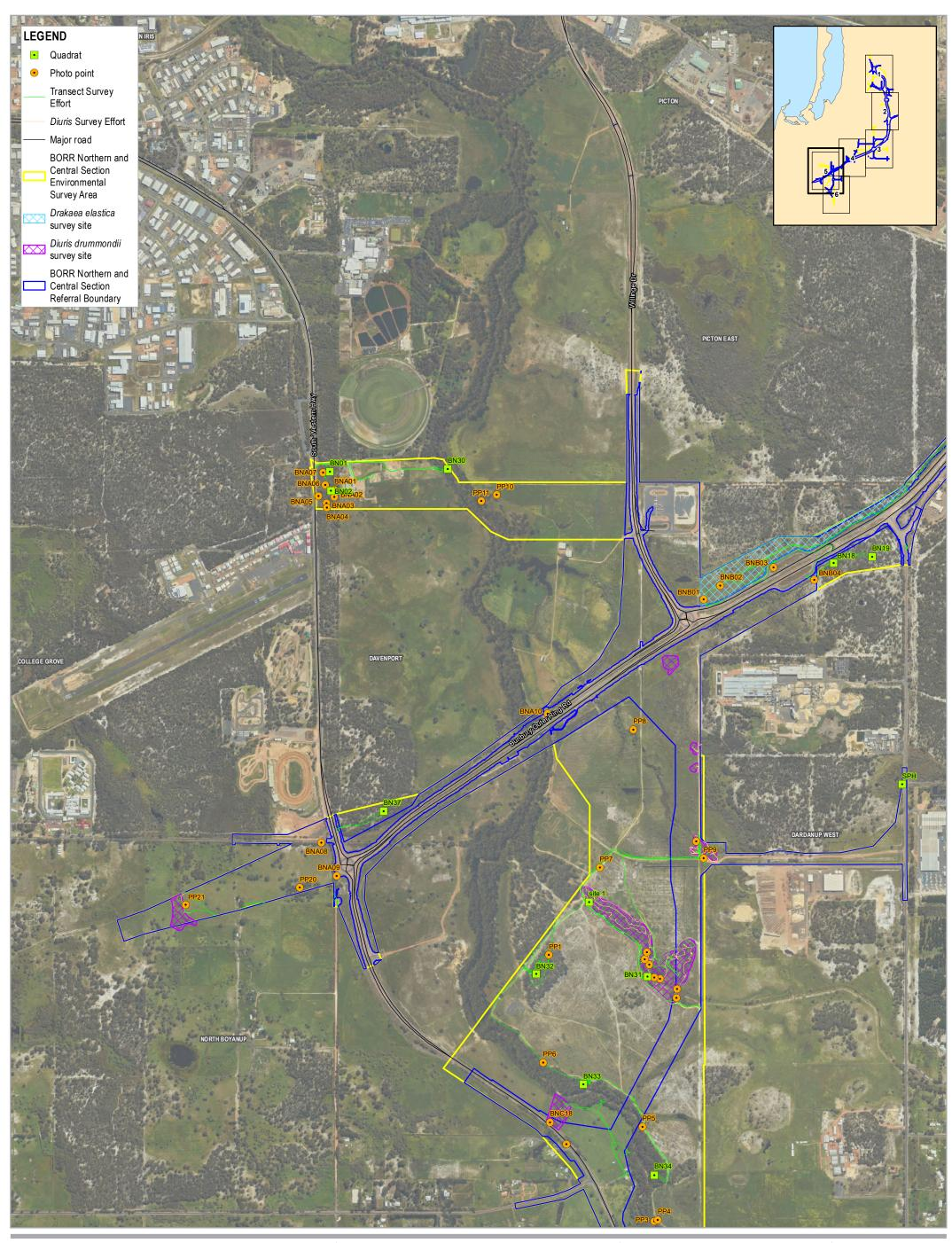






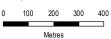
Main Roads Western Australia Bunbury Outer Ring Road Project No. 61-37041
Revision No. 2
Date 28 Jan 202

Date 28 Jan 2020









Map Projection: Transverse Mercator Horizontal Datum: GDA 1994 Grid: GDA 1994 Perth Coastal Grid 1994





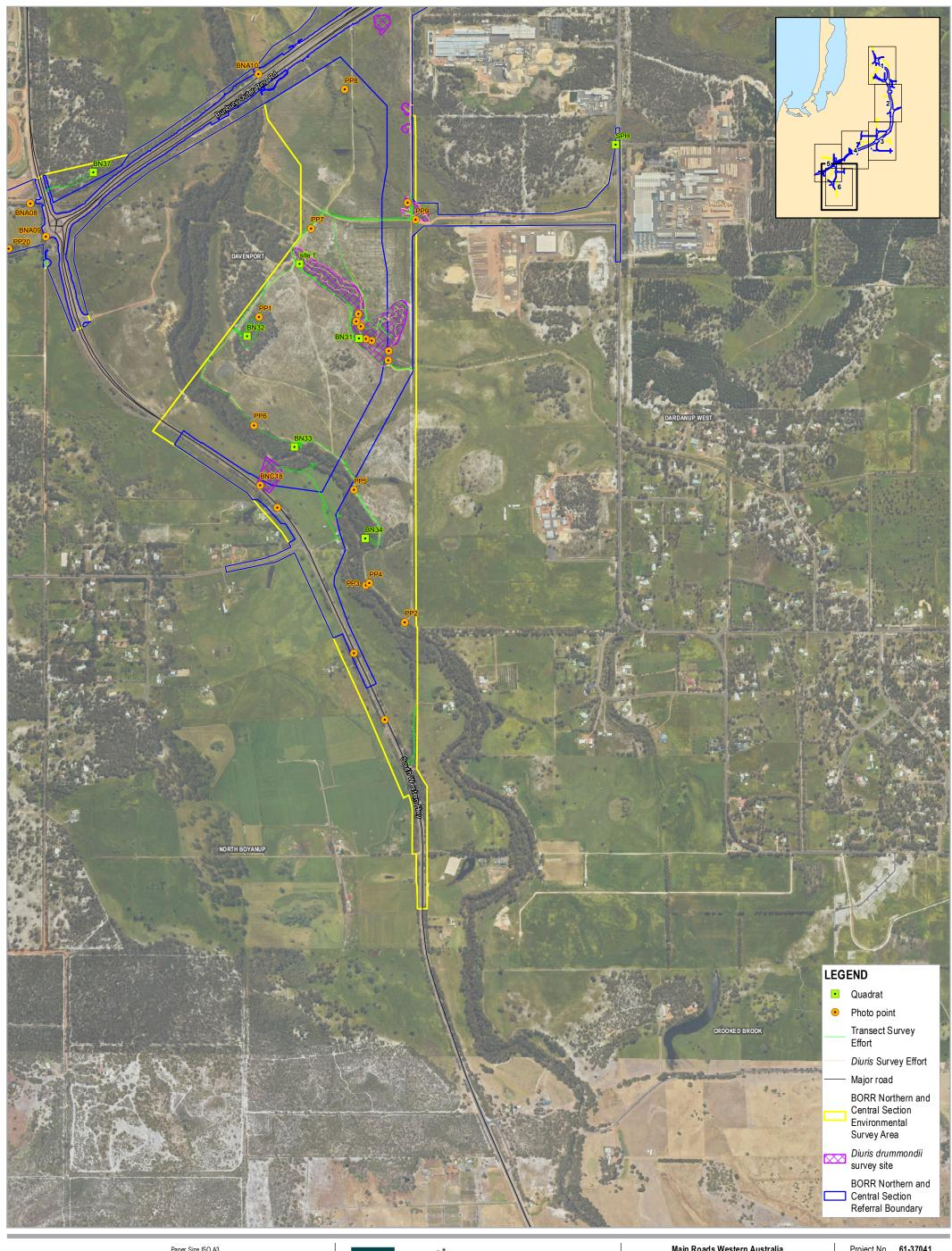




Main Roads Western Australia **Bunbury Outer Ring Road**

Project No. 61-37041 Revision No. 2 Date 28 Jan 2020

Page 5 of 6





Paper Size ISO A3



Metres Map Projection: Transverse Mercator Horizontal Datum: GDA 1994 Grid: GDA 1994 Perth Coastal Grid 1994









Main Roads Western Australia **Bunbury Outer Ring Road**

Survey area and

Project No. 61-37041
Revision No. 2
Date 28 Jan 2020

Page 6 of 6

