

## APPENDIX C ATTACHMENTS LIST (BORR IPT 2019a - Part 6 of 12)

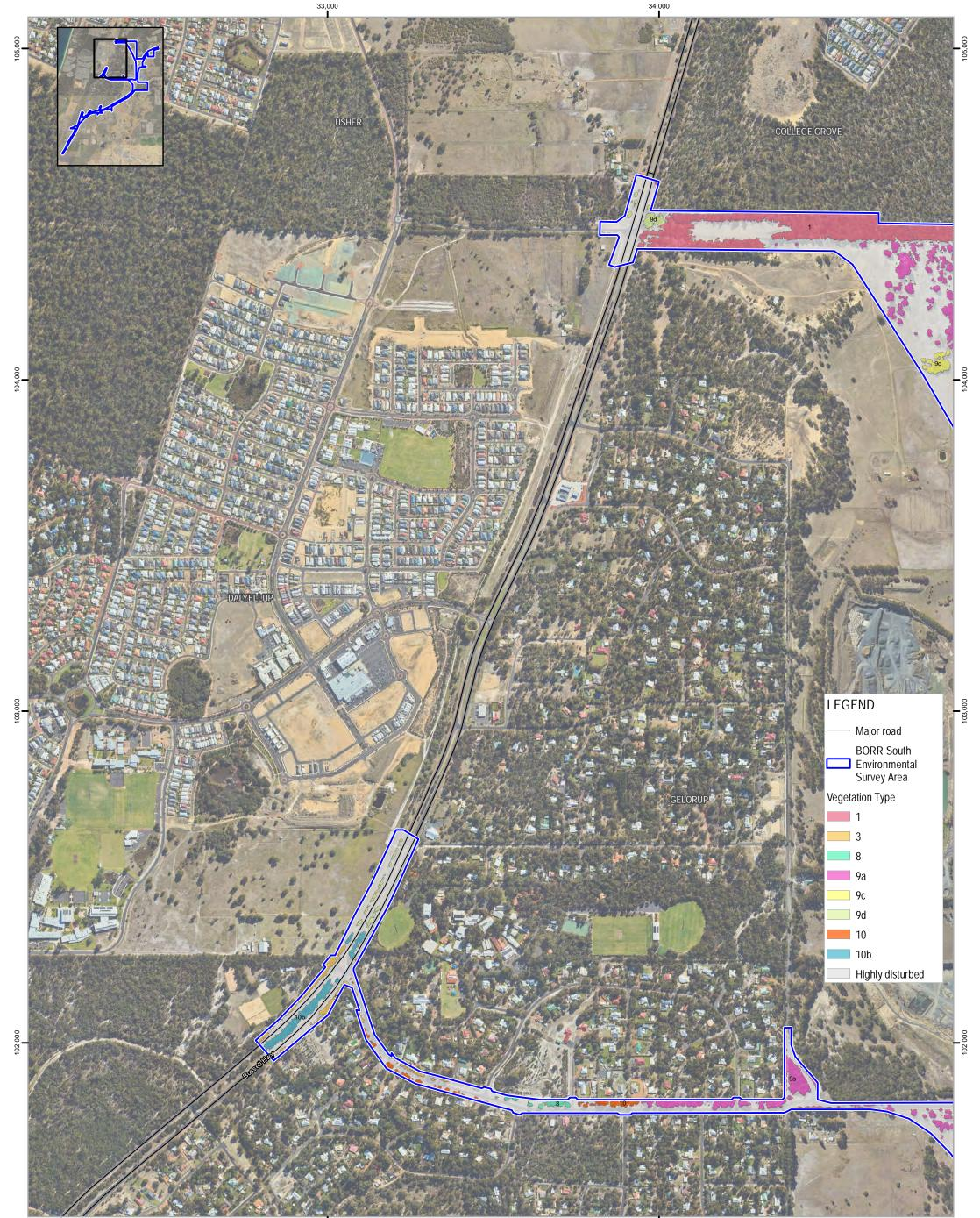
Biota. (2019b). *Bunbury Outer Ring Road Southern Section Targeted Fauna Assessment*. Unpublished report prepared for Main Roads Western Australia.

BORR IPT. (2019a). *Bunbury Outer Ring Road Southern Section Vegetation and Flora Study*. Unpublished report prepared for Main Roads Western Australia.

Brad Goode & Associates. (2012). *Aboriginal Heritage Survey Report of the Proposed Bunbury Outer Ring Road Stage 2, Western Australia*. Unpublished report prepared for GHD Pty Ltd on behalf of Main Roads Western Australia.

Main Roads WA. (2018). Environmental Policy.

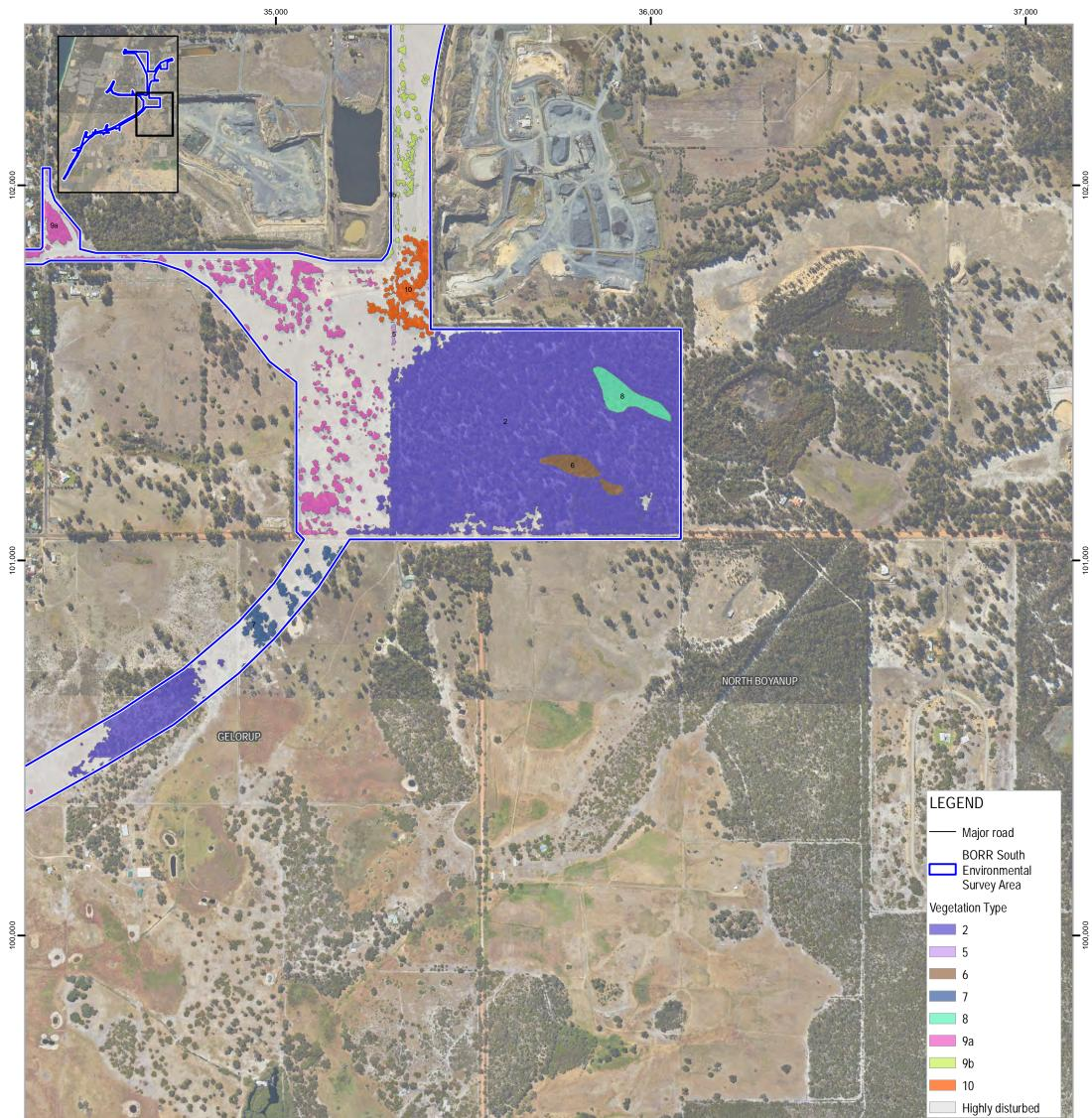
WRM. (2019). Bunbury Outer Ring Road Southern Investigation Area: Targeted Conservation Significant Aquatic Fauna Survey. Unpublished report prepared for BORR IPT on behalf of Main Roads Western Australia.






G\61\37041\19\_0\_GISWAps\Working\BORR GBRS Flora and Vegetation Report\6137041\_009\_VegetationTypes\_Rev0.mxd Print date: 02 Sep 2019 - 14:22

Data source: BORR team: South environmental survey area - 20180730, Vegetation types - 20190



102,000

101,000



**BUILDING OUR FUTURE** 

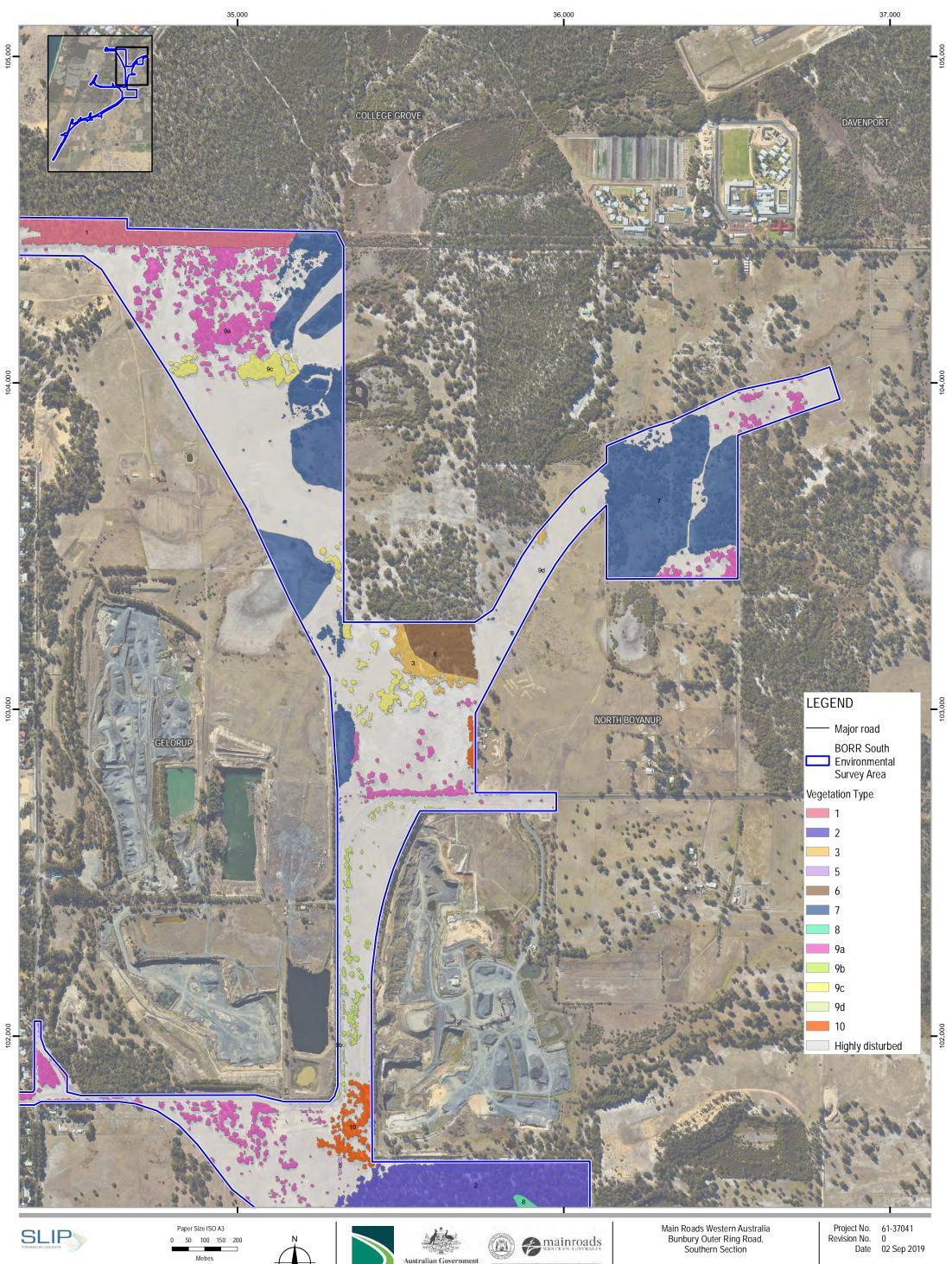
Vegetation Types

Page 5 of 6

FIGURE 9

G\61137041\19\_0\_GISIMapsiWorkinglBORR GBRS Flora and Vegetation Report\6137041\_009\_VegetationTypes\_Rev0.mxd Print date: 02 Sep 2019 - 14:22

Data source: BORR team: South environmental survey area - 20180730, Vegetation types - 20190215



Vegetation Types

Page 6 of 6

FIGURE 9

G\61\37041\19\_0\_GISI\Maps\Working\BORR GBRS Flora and Vegetation Report\6137041\_009\_VegetationTypes\_Rev0.mxd Print date: 02 Sep 2019 - 14:23 BORR Team

**BUILDING OUR FUTURE** 

Map Projection: Transverse Mercator Horizontal Datum: GDA 1994 Grid: GDA 1994 Perth Coastal Grid 1994

Data source: BORR team: South environmental survey area - 20180730, Vegetation types - 20190219; Landgate: Roads - 201805, Imagery - WA Now accessed: 20190827. Created by: mmikkonen