

APPENDIX C ATTACHMENTS LIST (BORR IPT 2019a - Part 8 of 12)

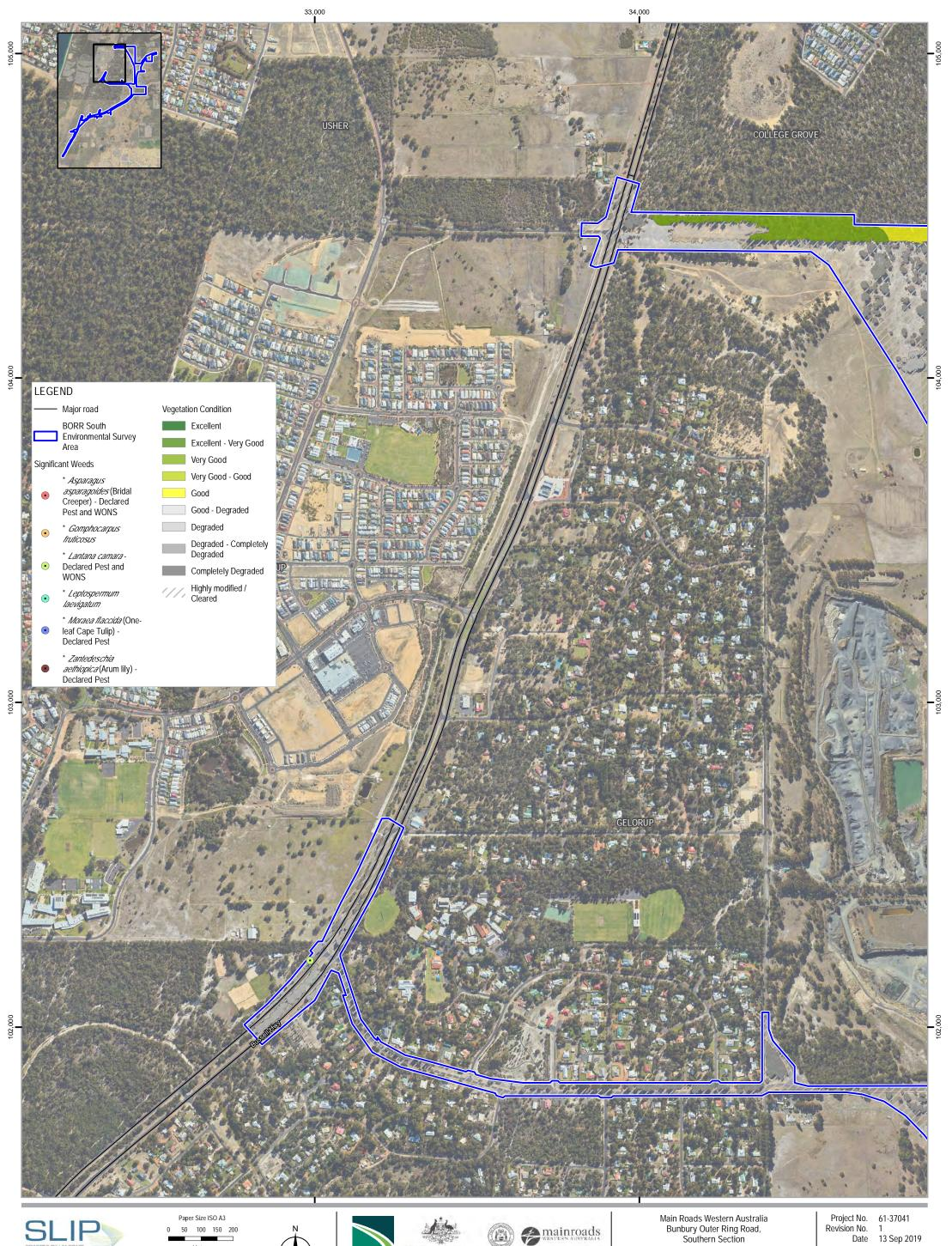
Biota. (2019b). *Bunbury Outer Ring Road Southern Section Targeted Fauna Assessment.* Unpublished report prepared for Main Roads Western Australia.

BORR IPT. (2019a). Bunbury Outer Ring Road Southern Section Vegetation and Flora Study. Unpublished report prepared for Main Roads Western Australia.

Brad Goode & Associates. (2012). Aboriginal Heritage Survey Report of the Proposed Bunbury Outer Ring Road Stage 2, Western Australia. Unpublished report prepared for GHD Pty Ltd on behalf of Main Roads Western Australia.

Main Roads WA. (2018). Environmental Policy.

WRM. (2019). Bunbury Outer Ring Road Southern Investigation Area: Targeted Conservation Significant Aquatic Fauna Survey. Unpublished report prepared for BORR IPT on behalf of Main Roads Western Australia.







Map Projection: Transverse Mercator Horizontal Datum: GDA 1994 Grid: GDA 1994 Perth Coastal Grid 1994





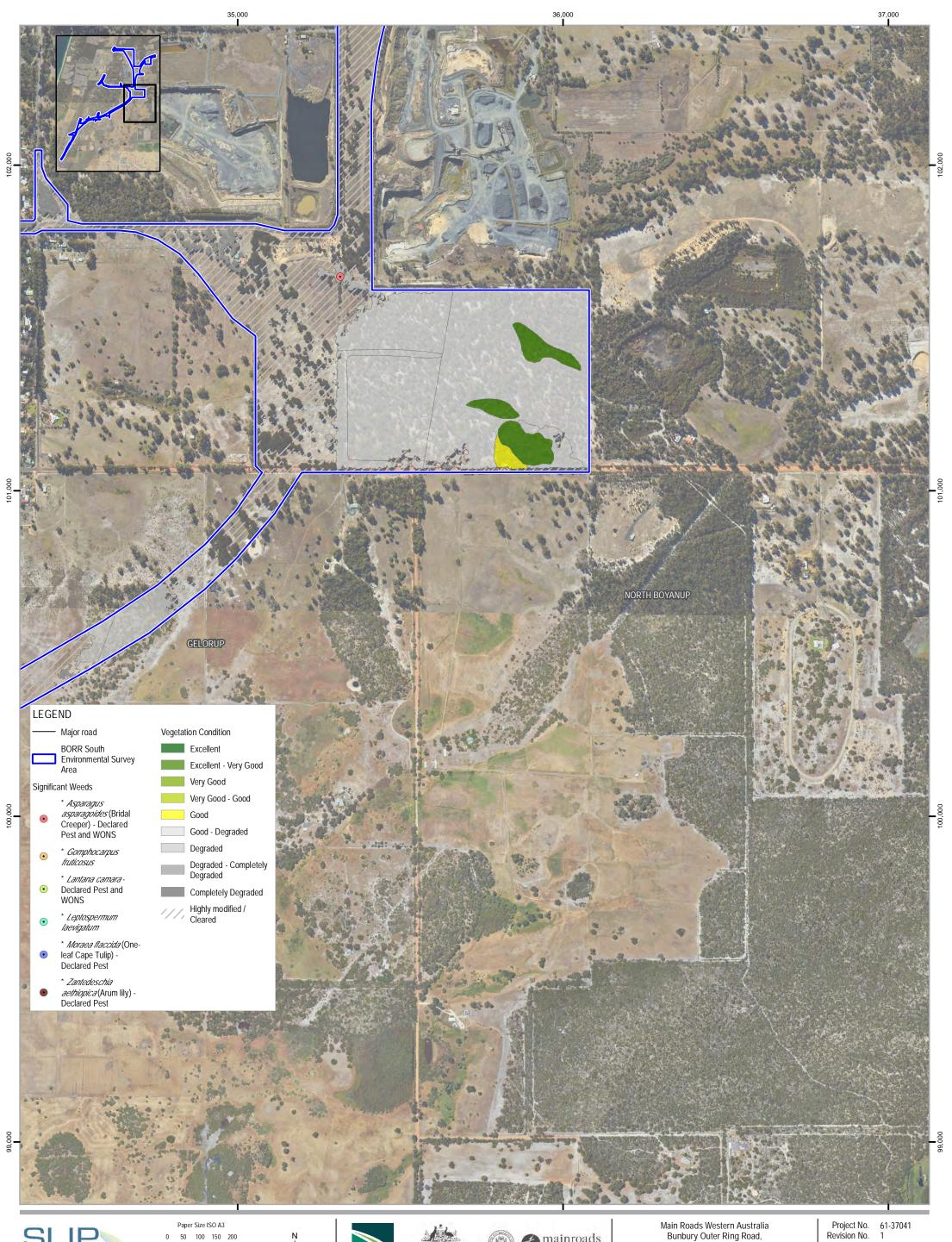


Bunbury Outer Ring Road, Southern Section

Vegetation Condition and Significant Weeds

Page 4 of 6

FIGURE 10







Map Projection: Transverse Mercator Horizontal Datum: GDA 1994 Grid: GDA 1994 Perth Coastal Grid 1994



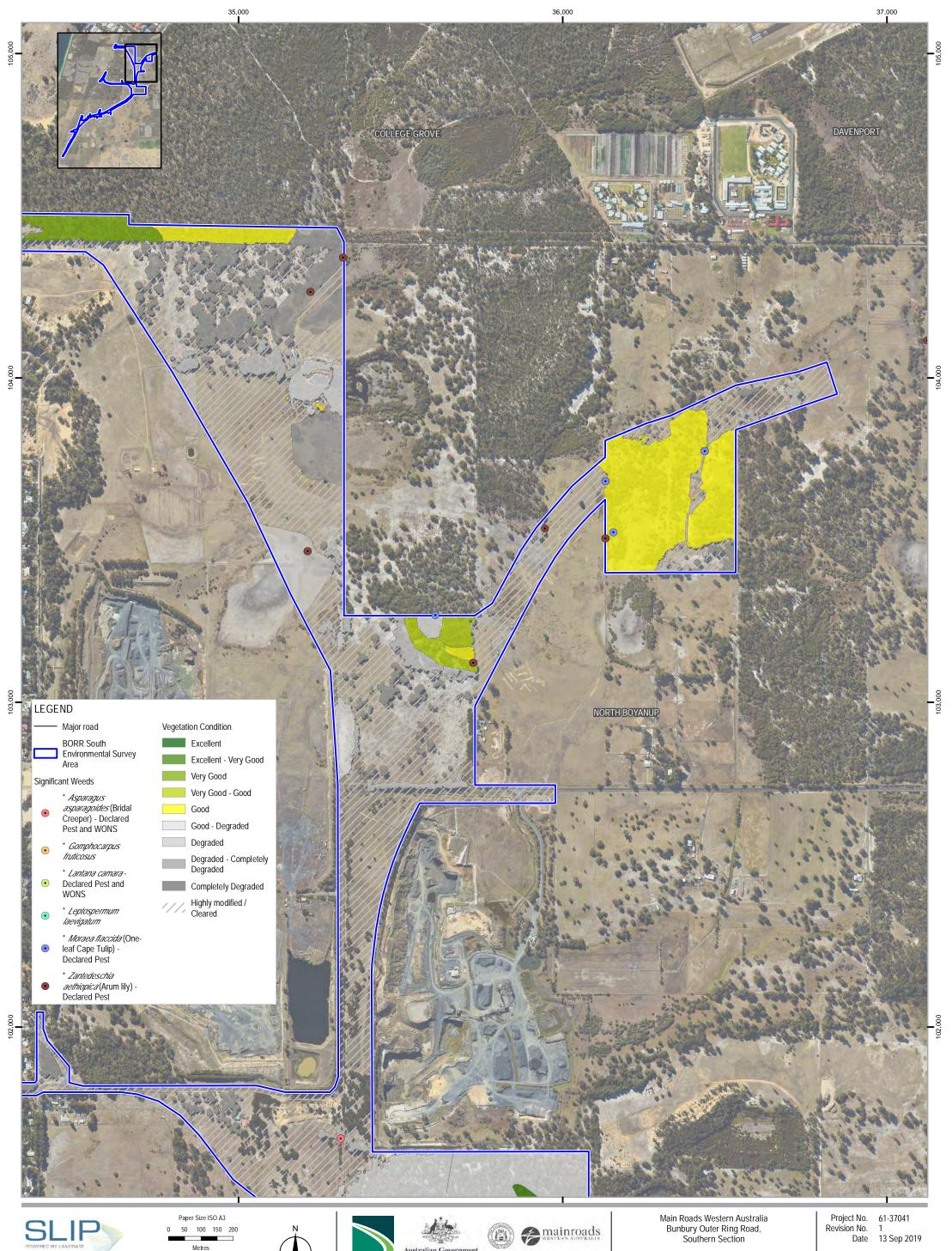




Main Roads Western Australia Bunbury Outer Ring Road, Southern Section

13 Sep 2019

Page 5 of 6





BORR Team

BUILDING OUR FUTURE