

## APPENDIX C ATTACHMENTS LIST (BORR IPT 2019a - Part 7 of 12)

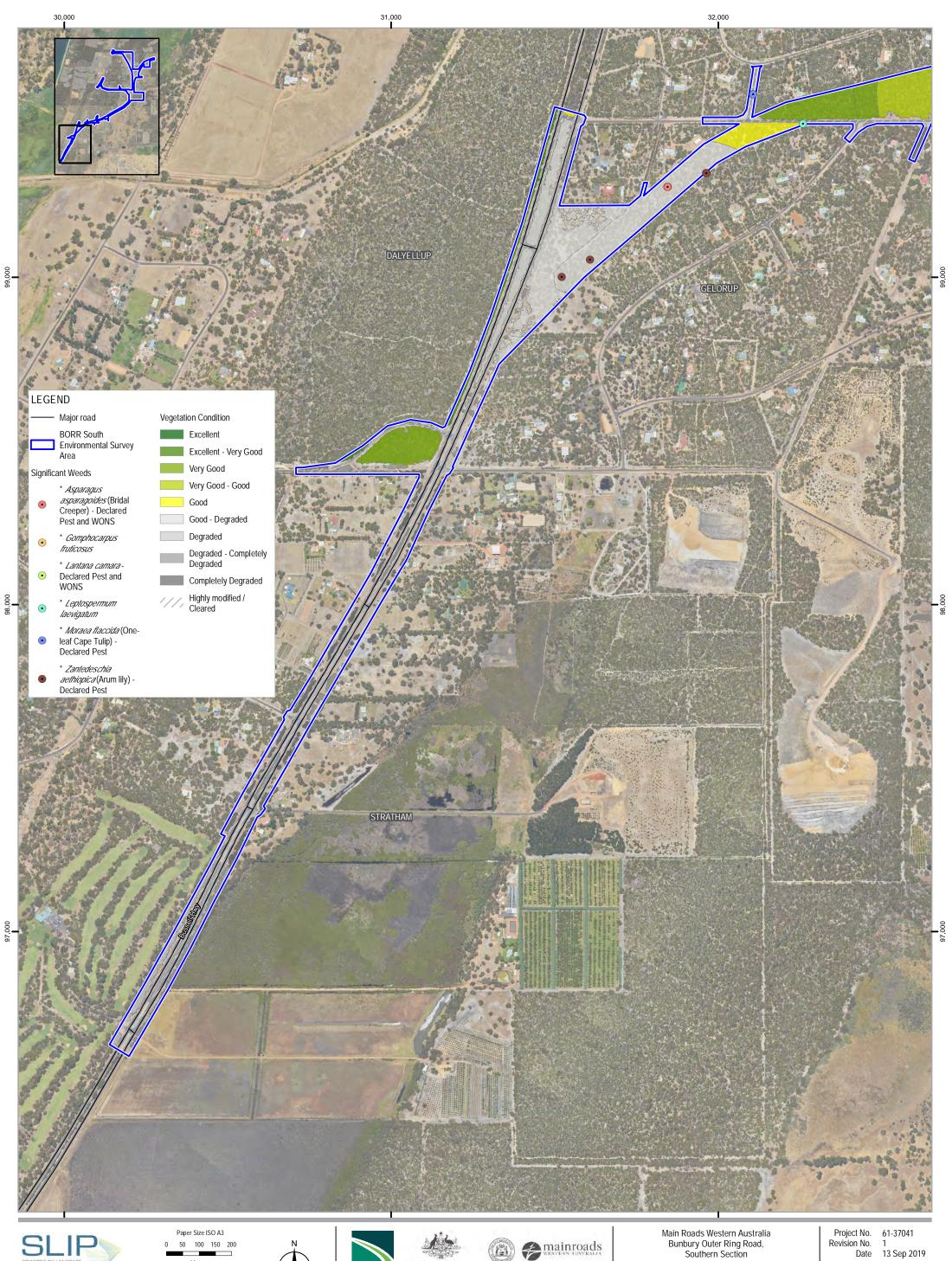
Biota. (2019b). *Bunbury Outer Ring Road Southern Section Targeted Fauna Assessment*. Unpublished report prepared for Main Roads Western Australia.

BORR IPT. (2019a). Bunbury Outer Ring Road Southern Section Vegetation and Flora Study. Unpublished report prepared for Main Roads Western Australia.

Brad Goode & Associates. (2012). Aboriginal Heritage Survey Report of the Proposed Bunbury Outer Ring Road Stage 2, Western Australia. Unpublished report prepared for GHD Pty Ltd on behalf of Main Roads Western Australia.

Main Roads WA. (2018). Environmental Policy.

WRM. (2019). Bunbury Outer Ring Road Southern Investigation Area: Targeted Conservation Significant Aquatic Fauna Survey. Unpublished report prepared for BORR IPT on behalf of Main Roads Western Australia.





Metres

Map Projection: Transverse Mercator Horizontal Datum: GDA 1994 Grid: GDA 1994 Perth Coastal Grid 1994



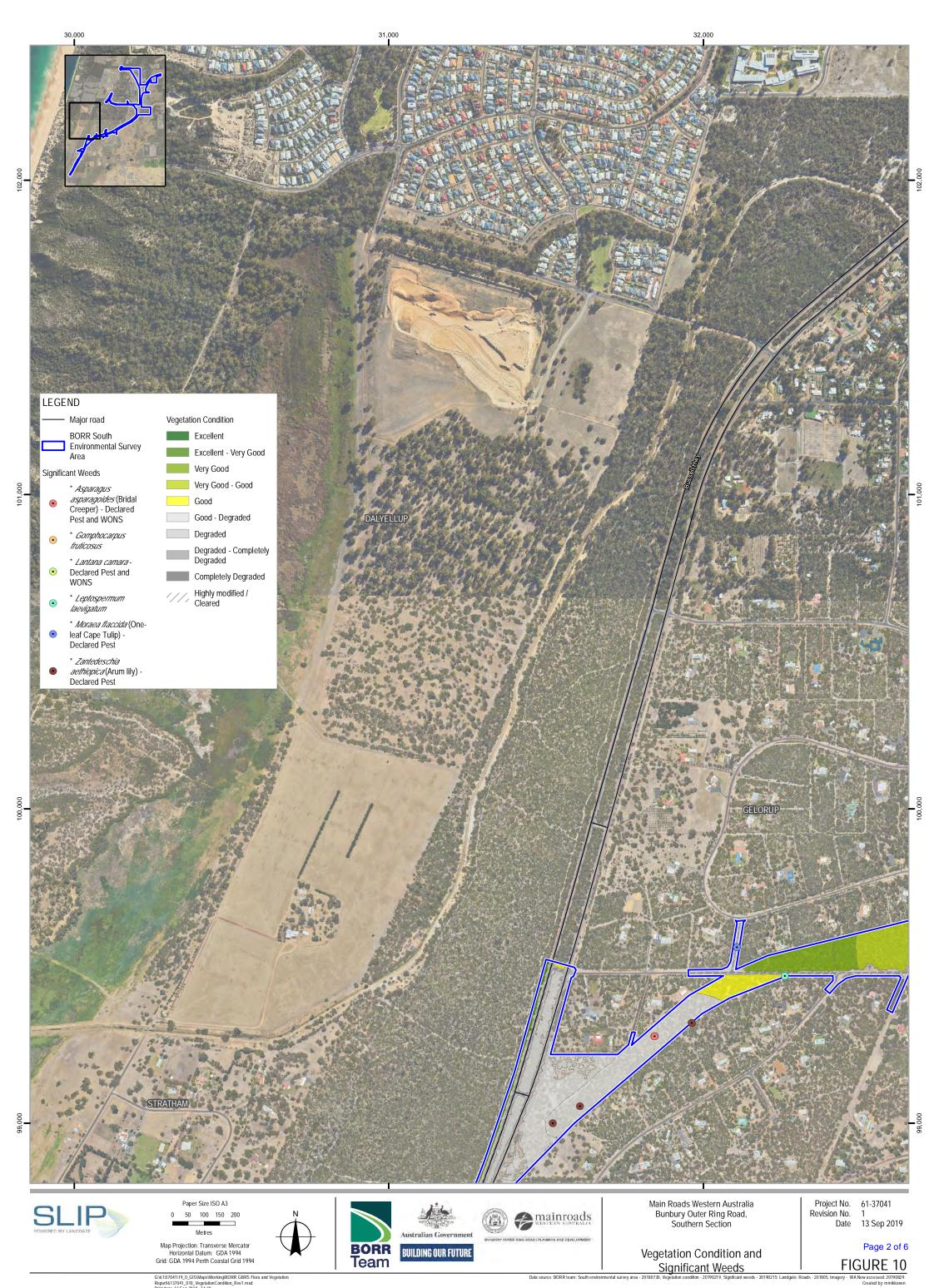


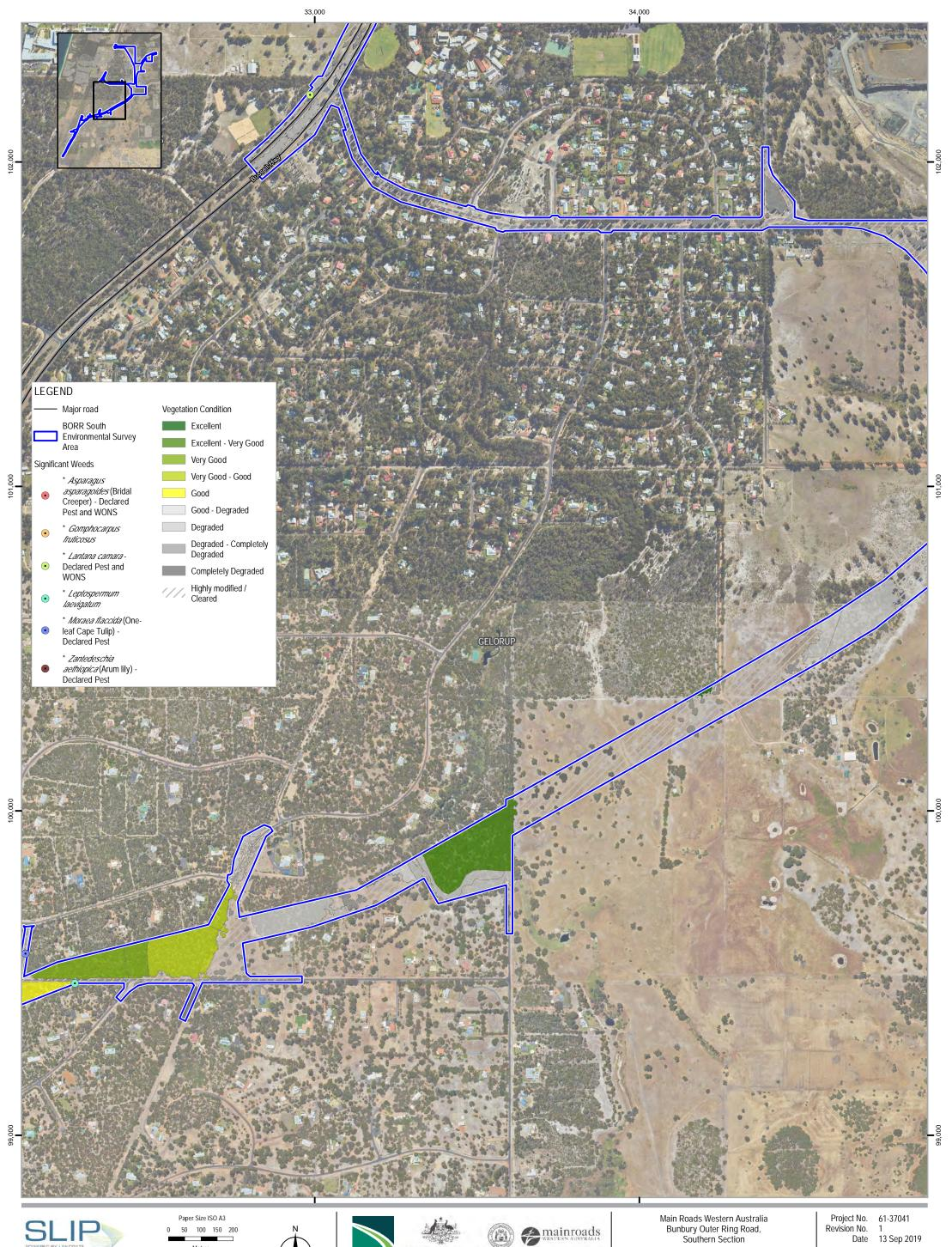


Vegetation Condition and
Significant Weeds

Page 1 of 6

FIGURE 10









Map Projection: Transverse Mercator Horizontal Datum: GDA 1994 Grid: GDA 1994 Perth Coastal Grid 1994









Vegetation Condition and Significant Weeds

Page 3 of 6

FIGURE 10