

APPENDIX C ATTACHMENTS LIST (Biota 2019b - Part 2 of 2)

Biota. (2019b). *Bunbury Outer Ring Road Southern Section Targeted Fauna Assessment*. Unpublished report prepared for Main Roads Western Australia.

BORR IPT. (2019a). Bunbury Outer Ring Road Southern Section Vegetation and Flora Study. Unpublished report prepared for Main Roads Western Australia.

Brad Goode & Associates. (2012). Aboriginal Heritage Survey Report of the Proposed Bunbury Outer Ring Road Stage 2, Western Australia. Unpublished report prepared for GHD Pty Ltd on behalf of Main Roads Western Australia.

Main Roads WA. (2018). Environmental Policy.

WRM. (2019). Bunbury Outer Ring Road Southern Investigation Area: Targeted Conservation Significant Aquatic Fauna Survey. Unpublished report prepared for BORR IPT on behalf of Main Roads Western Australia.

5.4 Black-cockatoos

5.4.1 Observations

Black-cockatoos were not observed within the Proposal area, but were seen in close proximity on four occasions. Three of the records were of Forest Red-tailed Black-cockatoos, often observed feeding within Marri woodland, while one group of eight white-tailed black-cockatoos was also observed at a distance (these were not identifiable to species). The locations of black-cockatoo observations are shown in Figure 5.4.

5.4.2 Breeding Habitat Assessment

Black-cockatoo breeding habitat trees were considered to be those of relevant species with a DBH of 50 cm or greater as defined in the Commonwealth referral guidelines (DSEWPaC 2012a). A total of 1,017 suitable DBH trees recorded within the survey area, comprising 551 Marri, 287 Jarrah, 115 Tuart and 64 of indeterminate species (largely dead stags and introduced Eucalypts). Of the 1,017 trees, 115 trees with hollows were the subject of a separate hollow-suitability assessment using an RPA, as described in Section 5.4.2.1.

The survey extent and locations of all trees with greater than 50 cm DBH are shown in Figure 5.5 and Figure 5.6.

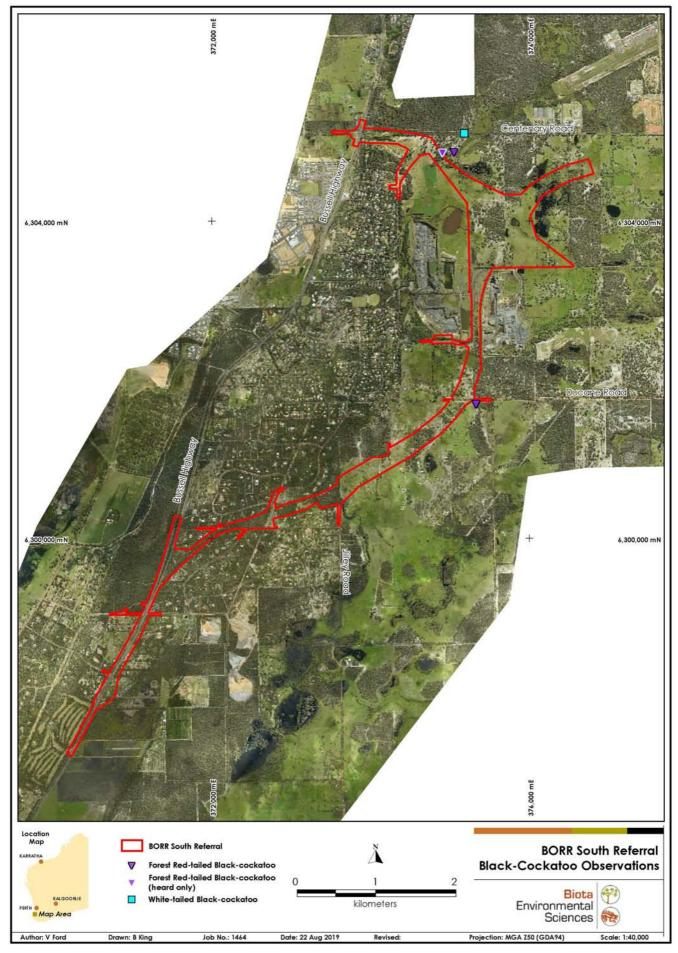


Figure 5.4: Black-cockatoo observations in relation to the Proposal area.

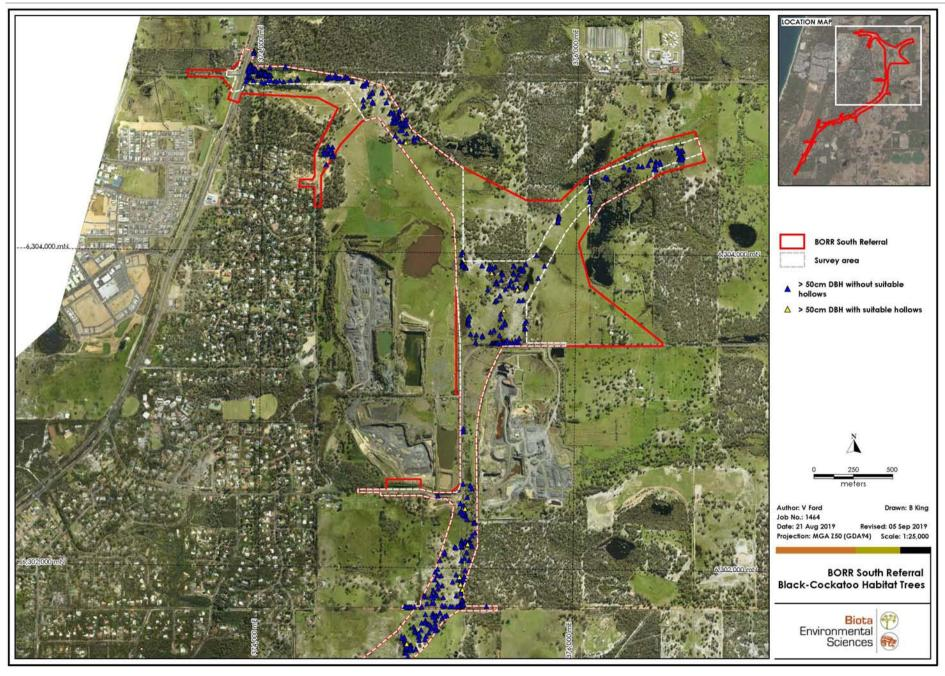


Figure 5.5: Trees >50 cm DBH of hollow-forming species recorded within the Proposal area, including those bearing suitable black-cockatoo breeding hollows (north map 1/2).

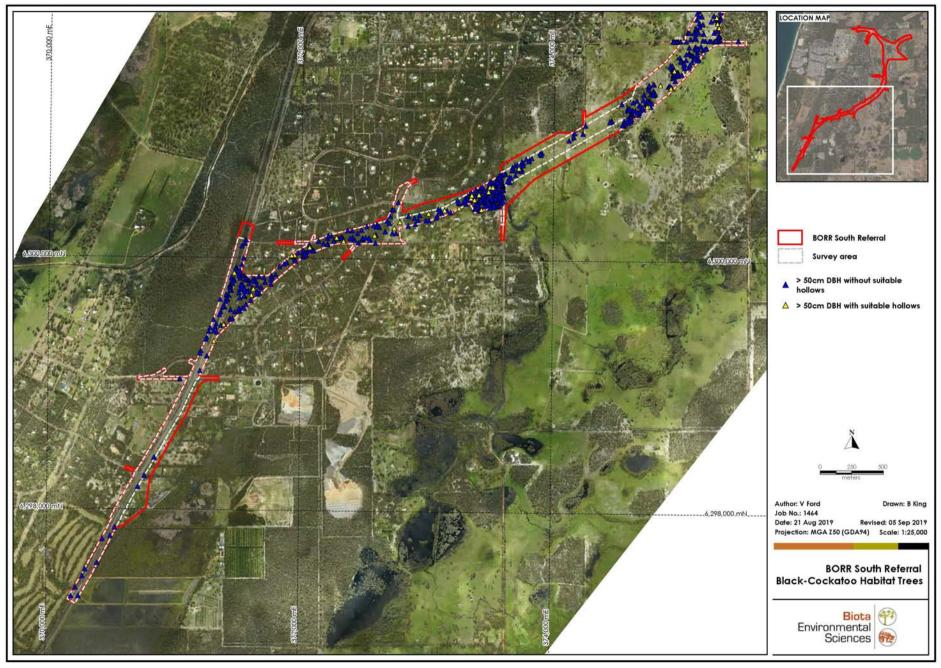


Figure 5.6: Trees >50 cm DBH of hollow-forming species recorded within the Proposal area, including those bearing suitable black-cockatoo breeding hollows (south map 2/2).

5.4.2.1 Cockatoo Hollow Assessment

Of the 115 trees included in the hollow assessment, 18 trees were found to have a hollow suitable for black-cockatoo nesting, including eight that showed evidence of use (although not conclusively that of black-cockatoos); 24 trees had a hollow that fulfilled some but not all suitability criteria and so were designated "Limited suitability"; 64 trees did not contain any suitable hollows; and nine trees supported hollows that were not accessible by drone. A total of 233 hollows were assessed across the 115 trees. The results of the hollow assessment are displayed in Figure 5.7 and Figure 5.8. In this figure, for trees that had multiple hollows, the symbology represents the most suitable hollow.

No direct signs of black-cockatoo breeding were observed during either the current or the 2017 survey; that is, cockatoos were not observed returning to hollows to nest or tend to chicks. However, a Forest Red-tailed Black-cockatoo egg was found on the ground in the vicinity of breeding habitat trees during the 2017 study (Plate 5.1).



Plate 5.1: Forest Red-tailed Black-cockatoo eggshell found on the ground in 2017.

Examples of photographs taken from the survey area using the RPA are shown in Plate 5.2 and Plate 5.3.



Plate 5.2: Common Brushtail Possum in hollow.



Plate 5.3: Suitable hollow but containing Wood Duck eggs.

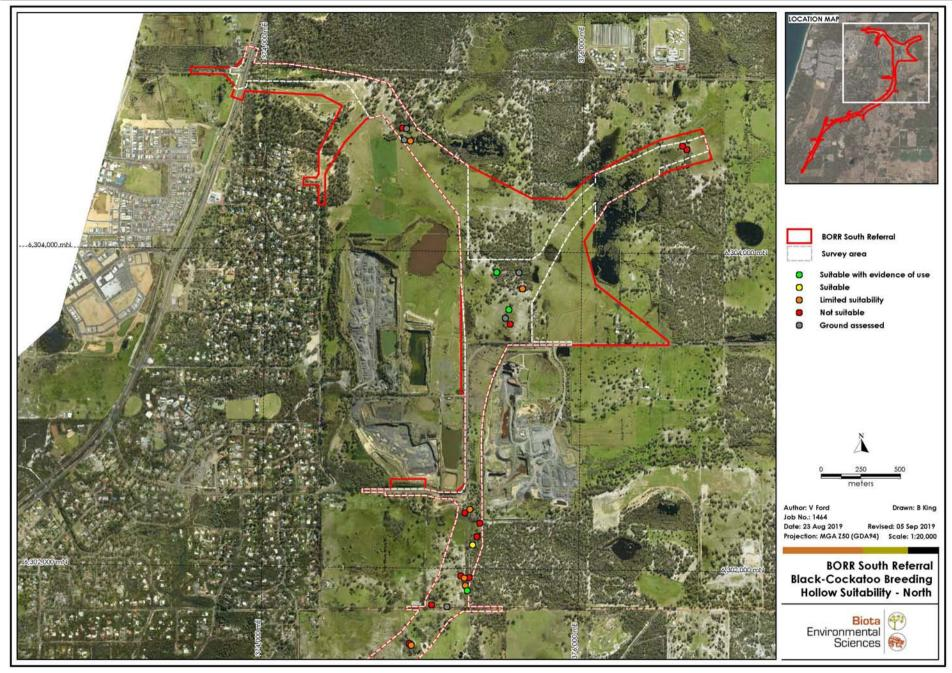


Figure 5.7: Black-cockatoo breeding hollow suitability (north map 1/2).

For multi-hollow trees, status of the most suitable hollow shown.



Figure 5.8: Black-cockatoo breeding hollow suitability (south map 2/2). For multi-hollow trees, status of the most suitable hollow shown.

5.4.2.2 Foraging Habitat

The survey area included 59.36 ha of foraging habitat, primarily comprising Marri and Jarrah woodland. Evidence of all three species of black-cockatoo utilising this habitat was found during the field surveys. The areas of Marri/Eucalyptus woodland (42.6 ha) are considered to represent higher value foraging habitat than the areas of largely scattered Marri/Eucalyptus in paddocks and road reserves (16.8 ha).

Foraging by Forest Red-tailed Black-cockatoos and Carnaby's Black-cockatoo was most commonly recorded but also the more easily identified. However, Marri nuts with chew marks indicative of Baudin's Black-cockatoo were also located. Examples of Marri nuts with chew marks of each black-cockatoo species are shown as Plate 5.4 to Plate 5.6.



Plate 5.4: Carnaby's Black-cockatoo Marri nut chew.



Plate 5.5: Baudin's Black-cockatoo Marri nut chews.



Plate 5.6: Forest Red-tailed Black-cockatoo Marri nut chews.

The black-cockatoo foraging habitat within the Proposal area has been considered in the context of wider availability in Figure 5.9 by mapping the occurrence of each Swan Coastal Plain (DPaW 2017) vegetation complex both within the Proposal area and out to a 12 km radius. This radius was chosen as it represents the typical maximum distance that black-cockatoos will fly from roosting locations to forage.

Four vegetation complexes occur within the Proposal area (SCP Veg. 42, 44, 49 and 56); each is defined in Table 5.2 and their occurrence (in hectares) both within the Proposal area and out to a 12 km radius is presented. The large majority of the vegetation within the study area is mapped as SCP Veg. 44 and 49; together these comprise 93% of the native vegetation and both are dominated by suitable foraging plants for black-cockatoos.

The most common complex within the Proposal area is the Bassendean Complex Central and South (SCP Veg. 44), which occurs in fragments throughout the northern half of the Proposal area. Lot 1 Ducane Road, located directly east and adjacent to the Proposal area, represents an undisturbed example of this habitat type. The Karrakatta Complex-Central and South (SCP Veg. 49) occurs in the Jilley Road to Bussell Highway section of the Proposal area and is continuous with this same complex adjacent to the corridor, although it is interspersed by networks of roads and housing.

The Southern River Complex (SCP Veg. 42) occurs as small isolated fragments within the Proposal area, however significant large areas of the complex occur directly to the north of the Proposal area (e.g. in Manea Park). Little of the Yoongarillup Complex (SCP Veg. 56) remains in the local area. Of the vegetation complexes within the Proposal area, this complex represents lower quality foraging habitat for black-cockatoos, being generally devoid of preferred foraging plants (e.g. Marri, Jarrah and Banksia).

Table 5.2: Occurrence of the Swan Coastal Plain vegetation complexes (DPaW 2017) within the Proposal area and out to 12 km.

SCP Veg.	Complex Name	Complex Definition	Area in Proposal Area (ha)	Amount Remaining Within 12 km (ha)
44	Bassendean Complex – Central and South	Vegetation ranges from woodland of Eucalyptus marginata (Jarrah) - Allocasuarina fraseriana (Sheoak) - Banksia species to low woodland of Melaleuca species, and sedgelands on the moister sites. This area includes the transition of Eucalyptus marginata to Eucalyptus todtiana (Pricklybark) in the vicinity of Perth.	50.0	1,162.2
49	Karrakatta Complex – Central and South	Predominantly open forest of Eucalyptus gomphocephala (Tuart) - Eucalyptus marginata (Jarrah) - Corymbia calophylla (Marri) and woodland of Eucalyptus marginata - Banksia species. Agonis flexuosa (Peppermint) is codominant south of the Capel River.	46.0	2,840.3
42	Southern River Complex	Open woodland of Corymbia calophylla (Marri) - Eucalyptus marginata (Jarrah) - Banksia species with fringing woodland of Eucalyptus rudis (Flooded Gum) - Melaleuca rhaphiophylla (Swamp Paperbark) along creek beds.	6.4	2,397.4
56	Yoongarillup Complex	Woodland to tall woodland of Eucalyptus gomphocephala (Tuart) with Agonis flexuosa in the second storey. Less consistently an open forest of Eucalyptus gomphocephala - Eucalyptus marginata (Jarrah) - Corymbia calophylla (Marri). South of Bunbury is characterized by Eucalyptus rudis (Flooded Gum) - Melaleuca species open forests.	1.1	336.6

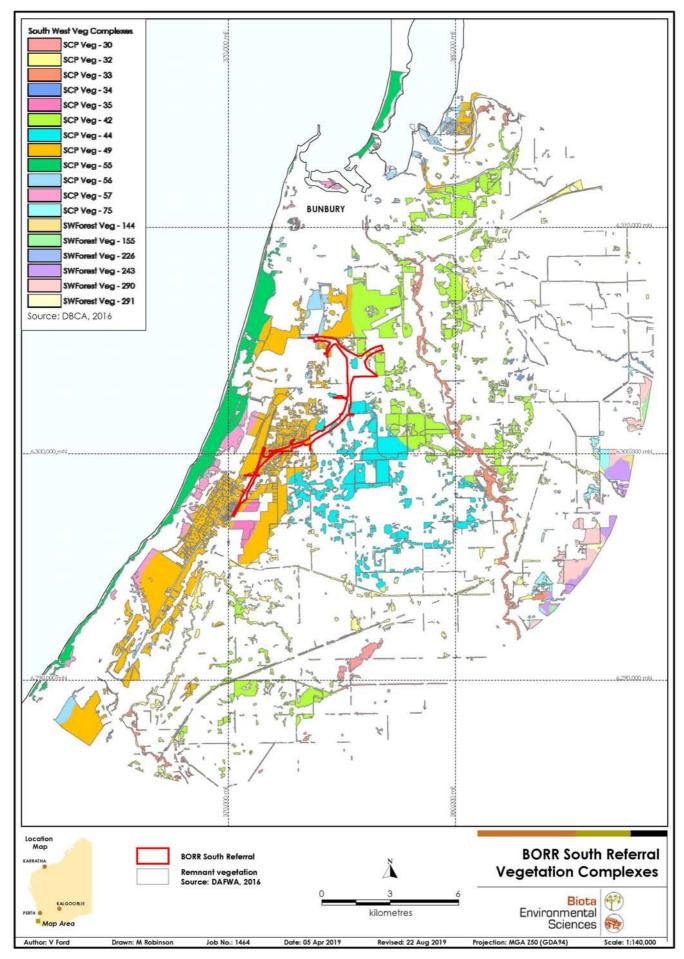


Figure 5.9: Remnant vegetation and Swan Coastal Plain Vegetation Mapping (DPaW 2017) within a 12 km radius of the Proposal area.

6.0 Conservation Significant Species

This section provides an assessment of the likelihood of occurrence of the target species and other conservation significant fauna species returned from the desktop; that is, those species protected by the EPBC Act, BC Act or listed as DBCA Priority species. Appendix 1 details categories of conservation significance recognised under these three frameworks.

As detailed in Section 4.2, the assessment of likelihood of occurrence for each species has been made based on availability of suitable habitat, whether it is core or secondary, as well as records of the species during the current or past studies included in the desktop review. Table 6.1 details the likelihood assessment for each conservation significant species returned from the desktop review. Further species information is provided in Sections 6.1 to 6.3.

This page is intentionally left blank.

Table 6.1: Conservation significant fauna returned from the desktop review and their likelihood of occurrence within the Proposal area.

Species Name	Common Name	State Listing	C'wealth Listing	NatureMap	EPBC PMST	Lot 15 (2010)	BORR (2012)	Lot 1 Ducane (2014)	Waterloo (2015)	Nearest Record in km (year), No. of Nearby Records	Marri / Eucalyptus woodland	Marri / Eucalyptus in paddocks and road reserves	Dampland with Melaleuca shrubland and/or woodland	Notes	Likelihood of Occurrence
Pseudocheirus occidentalis	Western Ringtail Possum	S1	CR	•	•	•	•	•	•	0.05 (2017), 1489	Foraging Breeding	Foraging Breeding		Resident.	Occurs
Calyptorhynchus baudinii	Baudin's Black-Cockatoo	S2	EN	•	•					2.4 (1999), 26	Foraging Breeding	Foraging Breeding		Foraging visitor, potential breeding.	Occurs
Calyptorhynchus latirostris	Carnaby's Black-Cockatoo	S2	EN	•	•		•			0.5 (2008), 117	Foraging Breeding	Foraging Breeding		Foraging visitor, potential breeding.	Occurs
Calyptorhynchus banksii naso	Forest Red-tailed Black- Cockatoo	\$3	VU	•					•	1.9 (2000), 31	Foraging Breeding	Foraging Breeding		Foraging visitor, potential breeding.	Occurs
Isoodon fusciventer	Southern Brown Bandicoot	P4		•			•	•		0.9 (2008), 29	Foraging Breeding	Foraging Breeding	Foraging Breeding	Resident.	Occurs
Phascogale tapoatafa wambenger	Wambenger Brush-tailed Phascogale	\$6		•						6.7 (2013), 35	Foraging Breeding			Requires multiple canopy strata.	Likely to occur
Falco peregrinus	Peregrine Falcon	S7		•					•	9.3 (2006), 2	2.000	Foraging		Potential foraging visitor. No breeding habitat available.	Likely to occur
Galaxiella nigrostriata	Black-striped Dwarf Galaxias, Black-stripe Minnow	\$2	EN							0.4 (2018)			Foraging Breeding	Ephemeral wetlands.	Likely
Dasyurus geoffroii	Chuditch, Western Quoll	\$3	VU	•	•					0.4 (2004), 5	Foraging Breeding			Foraging visitor.	Possible (foraging visitor)
Ctenotus ora	Coastal Plains Skink	P3		•						7.6 (1982), 2				Lack of species records precludes definitive assessment.	Possible
Falsistrellus mackenziei	Western False Pipistrelle, Western Falsistrelle	P4		•						0.5 (2007), 3	Foraging Breeding			Roosts in tree hollows.	Possible
Notamacropus irma	Western Brush Wallaby	P4		•						0 (1975), 19	Foraging			Rarely recorded on SCP; large woodland areas required to support a resident population. Possible visitor.	Possible
Oxyura australis	Blue-billed Duck	P4		•						5.9 (2002), 84			Foraging		Possible
Setonix brachyurus	Quokka	\$3	VU	•	•					0 (1976), 12	Foraging		Foraging	Prefers dense understorey with water nearby. Only one population recorded on the SCP.	Unlikely to occur
Hydromys chrysogaster	Water-Rat	P4		•					•	4.7 (1953), 12				Requires significant drainage / waterbody with riparian cover.	Unlikely to occur
Bettongia penicillata ogilbyi	Woylie, Brush-tailed Bettong	\$1	EN	•						2.9 (2009), 1	Foraging Breeding				Unlikely to occur
Numenius madagascariensis	Eastern Curlew	\$1; \$5	CR, MI	•	•					8.6 (2015), 4					Unlikely to occur
Botaurus poiciloptilus	Australasian Bittern	S2	EN	•						2.6 (2011), 1					Unlikely to occur
Calidris ferruginea	Curlew Sandpiper	\$1; \$5	CR, MI	•	•					9.3 (2001), 1					Unlikely to occur
Oxyura australis	Blue-billed Duck	P4		•						5.9 (2002), 84			Foraging		Unlikely to occur
Westralunio carteri	Carter's Freshwater Mussel	\$3	VU							8 (1905–2016)					Unlikely to occur

This page is intentionally left blank.

Biota

6.1 Target Species

6.1.1 Western Ringtail Possum

The Western Ringtail Possum or Ngwayir (*Pseudocheirus occidentalis*) is listed as Schedule 1 (Critically Endangered) under the BC Act, a classification that indicates that it is rare or is likely to become extinct as critically endangered fauna. The species is also listed as Critically Endangered under the EPBC Act and is thereby significant in a national context.

The Western Ringtail Possum is a medium-sized arboreal marsupial, endemic to south-western Western Australia. The species is exclusively folivorous, feeding on leaves of myrtaceous species, predominantly Peppermint, but also Marri and Jarrah. During the day, possums rest in tree hollows or dreys (nests constructed from vegetation, which are generally in the canopy but can occasionally be found at ground level). Home range size varies with the productivity of the habitat but is generally less than 5 ha, although densities of up to 20 individuals per hectare have been recorded in Peppermint woodland near Busselton (Department of Parks and Wildlife 2017). Some populations breed throughout the year, but on the southern Swan Coastal Plain females give birth to one young (more rarely up to three) in autumn (April-June); these are weaned and independent at six to seven months (Department of Parks and Wildlife 2017).

The species was once widely distributed across southern and south-western Western Australia but due to habitat clearing and fragmentation for agricultural and urban development, it is now restricted to three areas: the southern Swan Coastal Plain, the Jarrah forests near Manjimup and the south coast between Albany and Walpole (Department of Parks and Wildlife 2017). Habitat loss and fragmentation continue to represent the major threat to the species, while other threats include predation by introduced carnivores, climate change, logging, fire and competition for nest hollows (DBCA 2017).

Likelihood of occurrence: The Western Ringtail Possum was recorded throughout the Proposal area wherever woodland fragments, particularly mixed woodland, occurred.

6.1.2 Black-cockatoos

Three species of black-cockatoo in the south-west of Western Australia have documented breeding areas overlapping the Proposal area, however it is only located in the typical breeding distribution of the Forest Red-tailed Black-cockatoo (Johnstone and Storr 1998, DSEWPaC 2012a). Black-cockatoos require tree hollows with suitable dimensions for nesting and breeding, which typically occur in larger trees over 200 years old (DSEWPaC 2012a). As such, breeding habitat trees are defined in the Federal guidelines as any tree with a DBH equal to or greater than 50 cm (DSEWPaC 2012a). Activities such as logging and deforestation for agriculture have contributed to a decline in abundance and range of black cockatoos, hence their listing as conservation significant species.

6.1.2.1 Carnaby's Black-cockatoo (*Calyptorhynchus latirostris*)

Carnaby's Black-cockatoo is listed as Schedule 2 – Endangered under the BC Act and Endangered under the EPBC Act.

This species is distributed from Kalbarri to Esperance. During the breeding season, between July and November, they have been historically concentrated in the Wheatbelt region (Johnstone and Storr 1998, Saunders et al. 2014b). Here, they primarily nest in Salmon Gum (E. salmonophloia) and Wandoo (E. wandoo) but are also known to nest in Tuart (E. gomphocephala), Marri (Corymbia calophylla), Red Morrel (E. longicornis) and York Gum (E. loxophleba) (Johnstone and Storr 1998).

The Swan Coastal Plain has historically been more important as a foraging area than for breeding, with the birds moving into the area after breeding and occurring in the autumn and winter months. However, the species' breeding stronghold in the Wheatbelt has been moving onto the Swan Coastal Plain more recently (DSEWPaC 2012). Expansion in the breeding range further south and

west towards the Jarrah - Marri forests of the Darling Scarp and Tuart forests of the Swan Coastal Plain (including near Bunbury) has occurred in the past 10 to 30 years (Johnstone et al. 2010). Long-term studies show that Carnaby's Black-cockatoos utilise hollows ranging from 10 – 65 cm in diameter (average 26 cm) and approximately 130 cm deep (Saunders et al. 2014a, 2014b). They also frequent coastal areas outside of the breeding season where they forage in large flocks (Saunders et al. 2011), feeding on the seeds of *Banksia*, and *Eucalyptus* species such as Jarrah, Marri and Karri (E. diversicolor).

Likelihood of occurrence: Occurs; foraging evidence was recorded within the Proposal area.

6.1.2.2 Baudin's Black-cockatoo (*Calyptorhynchus baudinii*)

Baudin's Black-cockatoo is listed as Schedule 2 – Endangered under the BC Act and Vulnerable under the EPBC Act.

The species occurs in the humid and subhumid areas of the southwest, distributed from Gidgegannup in the north to Naturaliste National Park and Augusta, also occurring in the Stirling and Porongurup Ranges and east along the south coast to Waychinicup (Johnstone and Storr 1998). Between March and September, the majority of the population migrates north from the cooler Karri forest to the central and northern Darling Range and eastern Swan Coastal Plain (Johnstone et al. 2010). They feed mainly on the seeds of Marri trees, as well as various species of Banksia and Hakea (Johnstone and Storr 1998).

Although the breeding requirements of this species are still poorly known, breeding has been recorded in the southwest north to Serpentine and east to Kojonup and Albany (Johnstone et al. 2010). Baudin's Black-cockatoos nest mainly in hollows of Karri, Marri and Wandoo trees. Breeding typically occurs between March and October, but egg laying has also been reported less frequently in November and December (Johnstone and Storr 1998, Johnstone et al. 2010). Specific dimensions of hollows used for breeding have not previously been studied for Baudin's Black-cockatoo, but they are likely to be similar to those hollows used by Carnaby's Black-cockatoo.

Bunbury represents a known breeding area for Baudin's Black-cockatoo (DSEWPaC 2012).

Likelihood of occurrence: Occurs; secondary feeding evidence was recorded in several locations from the distinct chew pattern on Marri nuts.

6.1.2.3 Forest Red-tailed Black-cockatoo (Calyptorhynchus banksii naso)

The Forest Red-tailed Black-cockatoo is listed as Schedule 3 – Vulnerable under the BC Act and Vulnerable under the EPBC Act.

This species occurs from Gingin in the north across to near Albany in the south (Johnstone and Storr 1998). It typically nests in Marri, Jarrah and Karri tree hollows with entrance diameters ranging from 12 – 150 cm (average 34 cm) and depths of 100 – 500 cm (average 144 cm) (Johnstone and Storr 1998, Johnstone et al. 2013). Females lay eggs between October and November and incubation is approximately 29 – 31 days, during which time the female stays with the egg and is fed by the male (Johnstone and Storr 1998). They feed mainly on Jarrah and Marri seeds but also Sheoak (Allocasuarina fraseriana), Snottygobble (Persoonia longifolia) and Swan River Blackbutt (E. patens) (Johnstone et al. 2010).

Likelihood of occurrence: Occurs. Forest Red-tailed Black-cockatoo were recorded adjacent to the Proposal area by observation of feeding individuals, and within the Proposal area secondarily via feeding evidence.

6.1.3 Chuditch (*Dasyurus geoffroii*)

The Chuditch (Dasyurus geoffroii) is listed as Schedule 3 – Vulnerable under the BC Act and Vulnerable under the EPBC Act.

Chuditch were previously known from most of Australia, occurring in every mainland state and territory. The species was relatively abundant until European settlement, when it underwent a drastic decline and range contraction. The species went extinct in New South Wales in the 1940s, Victoria in the 1950s and in Queensland between 1880 and 1910. It is now largely restricted to the South-west of Western Australia, with small numbers in the Midwest, Wheatbelt and South Coast regions where continuous forest or suitable fragments remain. Historically, Chuditch inhabited a wide range of habitats, but today this species predominantly occurs in Jarrah (Eucalyptus marginata) forest, wet and dry sclerophyll forest, and mallee remnants in Western Australia (Menkhorst and Knight 2011).

Chuditch are seasonal breeders, with mating occurring in late April – early July (Menkhorst and Knight 2011). Chuditch utilise hollow logs and burrows as dens or refuges, and occur in Eucalypt forests, dry woodlands and mallee shrublands (Strahan 1995).

The Chuditch faces a number of threats including predation and competition with the Red Fox and the Feral Cat, altered fire regimes, direct mortality as a result of road trauma, habitat loss and degradation (Morris et al. 2003).

Likelihood of Occurrence: Possible. The Chuditch was not recorded within the Proposal area or any contextual sites, despite intensive spotlighting effort. The Chuditch has been assessed as a 'Possible' occurrence within the Proposal area. There are few records of the species in close proximity, with only four records between 1972 and 2012 ranging from 2.9-7.1 km away. While the Proposal area does contain woodland habitat, the Chuditch would only be considered a potential visitor where vegetation within the Proposal area is continuous with larger remnants outside the Proposal area. Such examples include the small southern fringe where Manea Park occurs within the Proposal area; and possibly where the study intersects with Bussell Highway, as Reserve 23000 occurs adjacent to the west (however the Bussell Highway would represent a considerable barrier to movement).

6.1.4 Wambenger Brush-tailed Phascogale (*Phascogale tapoatafa wambenger*)

The Brush-tailed Phascogale (*Phascogale tapoatafa wambenger*) is listed as Schedule 6 – Conservation Dependent Fauna under the BC Act.

Populations of the Brush-tailed Phascogale occur at the extreme coastal extents of Australia and are threatened across most of their range. The Southwest population was described as a distinct subspecies in 2015 (Aplin et al. 2015) and is distributed between Perth and Albany. It occurs at low densities in the northern Jarrah forest, with the highest densities occurring in the Perup/Kingston area, Collie River valley, and near Margaret River and Busselton (DBCA 2012).

The wambenger subspecies has been observed in dry sclerophyll forests and open woodlands that contain hollow-bearing trees but a sparse ground cover. Records from wetter forests are less common. Brush-tailed Phascogales are nocturnal arboreal carnivores that forage for food under the bark of trees (van Dyck and Strahan 2008). This feeding mode and the use of tree hollows for shelter results in a preference for large trees, particularly Jarrah and Marri with over 95 cm DBH (Rhind 1996).

Brush-tailed Phascogales are short-lived, with all males dying at the end of the breeding season and a small number of females living up to 2.5 years, long enough to produce a litter in their second year (Rhind and Bradley 2002). They maintain relatively large territories (over 20 ha) and female territories are exclusive; as a result, densities tend to be low.

Likelihood of occurrence: Likely to occur. The Brush-tailed Phascogale was not recorded within the Proposal area, however several individuals were recorded in the adjacent Reserve 23000 and suitable habitat occurs within the Proposal area.

6.2 Non-target Species with the Potential to Occur

6.2.1 Southern Brown Bandicoot, Quenda (*Isoodon obesulus fusciventer*)

The Southern Brown Bandicoot is listed as a Priority 4 species by the DBCA (see DBCA 2018).

It is patchily distributed, occurring along the Swan Coastal Plain and in Jarrah and Karri forests from just north of Perth to east of Esperance. It occurs in habitats with sandy soil supporting dense vegetation in the lower stratum. Along the Swan Coastal Plain, the species is often associated with wetlands (van Dyck and Strahan 2008, van Dyck et al. 2013).

The Southern Brown Bandicoot is a medium-sized ground-dwelling marsupial that is territorial. Breeding in this species is opportunistic, beginning in winter and peaking in spring, and lasting 6 – 8 months. The species constructs a nest of ground litter over a shallow depression next to or under logs, shrubs or debris piles. It is mostly nocturnal, but is sometimes active during the day when it searches for invertebrates, fungi and subterranean plant material (van Dyck and Strahan 2008, van Dyck et al. 2013).

Likelihood of occurrence: Occurs; diggings of the Southern Brown Bandicoot were recorded within the Proposal area. In addition, numerous NatureMap records place the species in close proximity to the Proposal area.

6.2.2 Western False Pipistrelle (Falsistrellus mackenziei)

This bat is listed as a Priority 4 species by the DBCA (see DBCA 2018).

This species is restricted to the south-western corner of Western Australia and has not been seen in the northern part of its range (north of Collie in the Jarrah forest, north of Mandurah on the Swan Coastal Plain) since 1993 (Armstrong et al. 2017). It occurs in high rainfall areas dominated by Jarrah, Karri, Marri and Tuart. It prefers tall mature forest, but has also been recorded from Banksia woodland on the Swan Coastal Plain (Armstrong et al. 2017). This species forages under the tree canopy and along forest tracks, and roosts within tree hollows and fallen hollow logs. No information on the breeding biology of this species is available (Armstrong et al. 2017).

The Western False Pipistrelle faces multiple threats, including habitat loss as a result of logging, burning and clearing, as well as competition for resources from introduced species such as the European Honey Bee and Rainbow Lorikeet (Armstrong et al. 2017).

Likelihood of occurrence: Possible. In recent years, the species has been recorded from near Stratham and Australind. Where woodland habitat in the Proposal area is continuous with larger areas outside, it is possible that this species may occur.

6.2.3 Western Brush Wallaby (Notamacropus irma)

The Western Brush Wallaby is listed as a Priority 4 species by the DBCA (see DBCA 2018).

This species is endemic to the south-west of Western Australia, where it is distributed from north of Kalbarri to near Cape Arid. It inhabits a wide range of habitats, including open forest and woodland, mallee, heathland, low open grasslands and thickets (Woinarksi and Burbidge 2016). It is absent from Karri forests with dense undergrowth.

Breeding occurs between April and May, with young emerging from the pouch from October to November.

Historically, population declines were caused by poachers trading skins, the introduction of the fox and clearing of habitat for agriculture. Foxes are still a threat to the survival of this species, with juveniles most at risk of predation.

Likelihood of occurrence: Possible visitor. The Western Brush Wallaby is not commonly recorded in the Bunbury area (based on NatureMap records); the most recent record for the species, almost 5 km from the Proposal area, was in 2015. However, given the availability of woodland habitat within the Proposal area, this species has been assessed as a 'Possible' occurrence.

6.2.4 Peregrine Falcon (*Falco peregrinus*)

The Peregrine Falcon is listed as Schedule 7 – Specially Protected under the BC Act.

The Peregrine Falcon has an almost cosmopolitan distribution across Australia, but is absent from most deserts and the Nullarbor Plain (Johnstone and Storr 1998).

This species inhabits a wide range of habitats including forest, woodlands, wetlands and open country (Pizzey and Knight 2007). The Peregrine Falcon, like other birds of prey, is a relatively long-lived species, with low reproductive rates and low population density. These factors, combined with the fact that they are a top-end predator and limited by their prey, make them particularly vulnerable to human impact.

Likelihood of occurrence: Likely as a foraging visitor. Although the Proposal area lacks the preferred nesting habitat for the species, it is possible it would forage within it at times.

6.2.5 Blue-billed Duck (Oxyura australis)

The Blue-billed Duck is listed as a Priority 4 species by DBCA (see DBCA 2018).

In Western Australia, the Blue-billed duck occurs predominantly in the southwest, with their range extending from Lake Pinjarrega in the north and east across to Esperance (Johnstone and Storr 1998). They are almost exclusively aquatic, with preferred habitat including deep freshwater swamps or lakes and occasionally saltwater lakes or estuaries inundated with fresh water.

Breeding occurs from early August to the end of March; nests are made from trampled bulrushes 10–30 cm above water (Johnstone and Storr 1998).

Likelihood of occurrence: Possible visitor. The species has been recorded commonly on the Leschenault Inlet and Collie River. Although no core habitat for the species is present in the Proposal area, it may occasionally occur within it when the ephemeral wetland areas support water.

6.2.6 Black-stripe Minnow, Black-striped Dwarf Galaxias (*Galaxiella nigrostriata*)

The Black-stripe Minnow is listed as Schedule 2 – Endangered BC Act and Endangered under the EPBC Act.

This small freshwater Galaxid fish is endemic to the southwest of Western Australia. The species aestivates in the sediments of seasonal wetlands when the wetlands dry over summer. Once thought to be more extensively distributed in coastal wetlands between Moore River and Albany, this species is now only found in three remnant populations on the Swan Coastal Plain and wetlands between Augusta and Albany (Galeotti et al. 2010).

Likelihood of occurrence: Likely. This species has been recorded from ephemeral wetland habitat that is continuous with the north of the Proposal area (WRM 2019a). As such it has been categorised as a likely to occur within the Proposal area, although the extent of wetland habitat is very small.

6.2.7 Coastal Plains Skink (*Ctenotus ora*)

The Coastal Plains Skink is listed as a Priority 3 species by the DBCA (see DBCA 2018).

This species is relatively newly described, having been grouped with *Ctenotus labillardieri* prior to 2012 (Kay and Keogh 2012). Records of the species are sparse but it is described as inhabiting open eucalypt woodland over banksia, and low vegetation on sandy coastal plains and dunes.

Likelihood of occurrence: Possible. Records of the skink have been largely coastal to date, but include one record from Eaton. Given the paucity of data, a conservative approach has been taken and this species is considered as a possible resident.

6.3 Conservation Significant Species that are Unlikely to Occur

The following species were returned from database searches but are considered unlikely to occur in the Proposal area based on habitat preference and known distributions.

6.3.1 Woylie, Brush-tailed Bettong (*Bettongia penicillata ogilbyi*)

The Woylie is listed as Schedule 1 – Critically Endangered under the BC Act and Endangered under the EPBC Act.

Once very common and distributed over much of Australia, the species suffered severe decline following European colonisation and the introduction of feral predators. This medium weight range marsupial is nocturnal and forages primarily for native fungi.

Likelihood of occurrence: Unlikely to occur. One record of the Woylie was returned from the NatureMap database, however the species is now known to have a distribution restricted to two small areas (the Upper Warren and Dryandra Woodland). Translocated populations occur at Batalling and inside fenced areas in Mt Gibson, Karakamia and Whiteman Park.

6.3.2 Quokka (Setonix brachyurus)

The Quokka is listed as a Schedule 3 – Vulnerable species under the BC Act and as Vulnerable under the EPBC Act.

The Quokka occurs in isolated populations on Rottnest Island, Bald Island and fragmented areas of the mainland between the Hunter Valley and Jarrah forests south of Perth. The Quokka has specific habitat requirements, preferring dense understorey vegetation or a complex vegetation structure (comprising at least three layers) that provides ample protection from predators. The Quokka also requires water to be nearby and is often found in swampy or riparian areas. Critical habitat in both the northern and southern extent of its range is described as patches of varying fire age, with some areas more recently burnt. This may reflect their preference to feed on new growth vegetation in recently burnt areas.

Historically, disease and the introduction of the Red Fox have been responsible for major population declines. Current threats include uncontrolled fox populations and loss of habitat through inappropriate fire regimes. The Quokka is also indirectly affected by dieback disease, which has the potential to severely alter vegetation structure.

Likelihood of occurrence: Unlikely to occur. The nearest record of the species is from swampland near Stratham (<5 km from the Proposal area), however this represents the only known remaining population on the Swan Coastal Plain and appears to be restricted to that particular swamp.

6.3.3 Water Rat (*Hydromys chrysogaster*)

The Water Rat or Rakali is listed as a Priority 4 species by the DBCA (see DBCA 2018).

The Water Rat is widely distributed around Australia and its offshore islands, New Guinea and some adjacent islands. It occurs in fresh or brackish water habitats in the southwest of Western Australia, but occurs in marine environments along the Pilbara coastline and offshore islands (Strahan 1995).

The Water Rat is an opportunistic predator, feeding on large aquatic insects, fish, crustaceans, mussels, frogs, lizards, small mammals, fresh carrion and water birds (van Dyck and Strahan 2008). The Water Rat is not entirely nocturnal; it is most active around sunset but may forage during the day. Breeding occurs throughout the year, but most young are born between spring and late summer (van Dyck and Strahan 2008).

The Water Rat faces predation by the Feral Cat (*Felis catus*) and the European Red Fox (*Vulpes vulpes*), and as such faces the threat of population decline via direct mortality. Swamp reduction and flood mitigation have also removed habitat, and salinity and degradation of waterways have caused significant declines in southwest populations (van Dyck and Strahan 2008).

Likelihood of occurrence: The Water Rat was considered 'Unlikely to occur' due to the relatively small and ephemeral nature of watered habitat within the Proposal area. This assessment is supported by the results of an aquatic survey over much of the Proposal area by WRM (2019b).

6.3.4 Australasian Bittern (*Botaurus poiciloptilus*)

The Australasian Bittern is listed as Schedule 2 – Endangered under the BC Act and Endangered under the EPBC Act.

The Australasian Bittern is a relatively large bittern with streaked brown and buff plumage. It is secretive and well camouflaged in dense vegetation. It occurs in swamps with tall dense vegetation, especially reeds, rushes and sedges (Menkhorst et al. 2017). In Western Australia, it is primarily found in the deep south-west.

Likelihood of occurrence: Unlikely to occur. The Proposal area is generally devoid of the species' preferred habitat, which includes significant reed beds to provide cover and nest within.

6.3.5 Curlew Sandpiper (*Calidris ferruginea*) and Eastern Curlew (*Numenius madagascariensis*)

Both the Curlew Sandpiper and Eastern Curlew are listed as Schedule 1 – Critically Endangered and Schedule 5 – Endangered under the BC Act and as Critically Endangered, Marine and Migratory under the EPBC Act.

These small shorebirds are general found in large flocks on intertidal mudflats in sheltered coastal areas and less frequently on inland freshwater wetlands (Geering et al. 2007).

Likelihood of occurrence: Unlikely to occur. Both species have been recorded along the Bunbury coast north to Australiand, but there are few inland records. These waders may occur as occasional visitors to better watered areas of the Proposal area, but no core (intertidal) habitat is present within the Proposal area.

6.3.6 Carter's Freshwater Mussel (Westralunio carteri)

Carter's Freshwater Mussel is listed as Schedule 3 – Vulnerable under the BC Act and Vulnerable under the EPBC Act.

The only freshwater mussel in south-west Western Australia, Carter's Freshwater Mussel was added to both State and Federal conservation listings in 2018 following recognition of its declining distribution, thought to be primarily caused by increasing salinity and drying of its habitat. Comparing historical and current records indicates that the species is likely to have undergone a 49% reduction in its distribution in three generations (Klunzinger et al. 2015). Once distributed from Moore River in the north to King George Sound in the south and inland to the Avon River, the species now only occurs within freshwater streams, rivers, reservoirs and lakes within 50 – 100 km of the coast, from Gingin Brook southward to the Kent River, Goodga River and Waychinicup River.

The life-history of the species contributes to its vulnerability, with an age at sexual maturity of 3–6 years and complex maturation stages, including a parasitic larval stage where glochidia must attach to the gills of host fish (Klunzinger et al. 2014).

The species is patchily distributed in sandy/muddy sediments of freshwater lakes, rivers and streams, with greatest densities associated with exposed submerged tree roots of Flooded Gums (Eucalyptus rudis), Melaleuca spp. and others, woody debris, and overhanging riparian vegetation near stream banks and edges of lakes/dams. Precise habitat requirements and quantification within habitat types are in the early stages of study for this species. Juveniles may require specific micro-habitats and are difficult to locate in the wild.

Likelihood of occurrence: Unlikely to occur; there is no suitable habitat within the Proposal area. This assessment is supported by the results of an aquatic survey over much of the Proposal area by WRM (2019b).

7.0 Discussion

Based on their known occurrence, habitat suitability and listing at both state and Commonwealth level, the three black-cockatoo species (Forest Red-tailed Black-cockatoo, Carnaby's Black-cockatoo and Baudin's Black-cockatoo) and the Western Ringtail Possum were the primary focus of the current targeted survey work. However, the methods used and intensity of sampling to target these species was also applicable to the detection of most other conservation significant species with the potential to occur within the Proposal area, including the Chuditch and Brushtailed Phascogale.

7.1 Western Ringtail Possum

The Proposal area was strip sampled in August 2019, yielding a total of 73 individual Western Ringtail Possums. This very comprehensive sampling technique affords a high level of confidence in the estimate for this point in time, although it may represent a slight underestimate of the total number of individuals due to access restrictions to some small areas of habitat (see Figure 5.3).

Recent surveying for Western Ringtail Possums at both the local scale (Biota in prep., 2018c, 2018d, 2018e) and regional scale (Biota in prep.) allows for the potential impact to Western Ringtail Possums occurring within the Proposal area to be considered within considerable context.

7.1.1 Local Context

It is possible to provide a broad estimate of Western Ringtail Possum presence and abundance based in the local area using a combination of sampling at local sites together with the habitat mapping of Shedley and Williams (2014). The report of Shedley and Williams (2014) provides broad-scale habitat suitability mapping for the Western Ringtail Possum over the southern Swan Coastal Plain from Binningup to Dunsborough. The mapping is based on a combination of existing landscape scale thematic layers tested against known abundances of Western Ringtail Possums, where these data were available. The factors found to be most important in predicted Western Ringtail Possum presence included habitat quality derived from soil and vegetation attributes, presence and dominance of Peppermint, area of patch, area of other habitat within its neighbourhood and distance to the nearest other high quality patch. The suitability mapping within and surrounding the Proposal area is shown in Figure 7.1.

This habitat mapping is qualitative due to its reliance on existing thematic layers (not ground truthed) and aims to highlight areas of habitat most important to the persistence of the Western Ringtail Possum on the southern Swan Coastal Plain. The reliance on existing thematic layers means that at the scale of Proposal area, gaps of unmapped habitat appear; as such, it should be considered as an underestimate of the total habitat available. This mapping qualitatively describes the majority of the vegetation within the Proposal area as representing Medium quality (62.26 ha), with a portion of the Jilley Road to Bussell Highway section described as High quality (10.34 ha). None of the Proposal area was defined as Very High suitability, while very little of the vegetation was described as Low (3.47 ha) or Very Low (0.41 ha) suitability.

We have chosen the local area of consideration as displayed in Figure 7.1 comprising 10,935 ha; while somewhat arbitrary, this does coincide with obvious breaks in habitat to the north created by metropolitan Bunbury, to the west by the coastline and to the east and south by extensively cleared agricultural land. Within this local context area, Biota has previously sampled five context sites using a line-transect Distance sampling approach: Lot 1 Ducane Road (directly adjacent east the Proposal area), Shire of Capel Reserve 23000 (directly adjacent west), Manea Park (directly adjacent north the Proposal area), Lots 266 – 268 Ducane Road and Southern Lots. The Jilley Road to Bussell Highway portion of the Proposal area has also been previously sampled using line-transect Distance sampling methods (February, July and August 2018). The full methods and results relating to this context work have been reported separately (Biota 2018d, 2019) and results are summarised here. The locations of the context sites in relation to the Proposal area are shown

in Figure 7.1, which also displays the records of Western Ringtail Possums within the context sites together with the records from the Proposal area from the August 2019 strip-sampling exercise. When interpreting this map, it is important to note that the Proposal area and context sites have been sampled at differing intensities and using different techniques (strip sampling at 20 m transect spacing and Distance sampling at 75 m transect spacing).

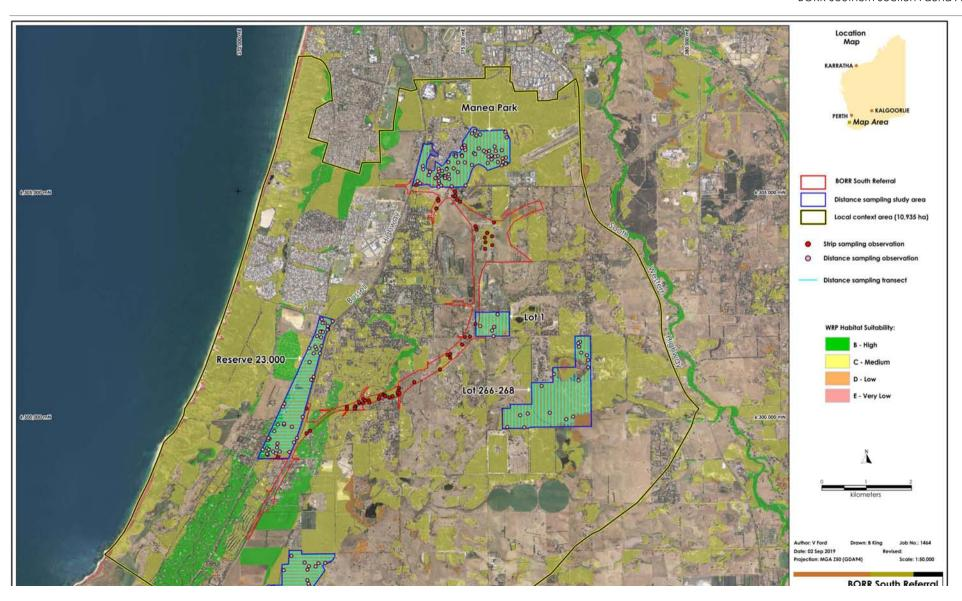
Comparison of the sites in terms of densities and abundances is presented in Table 7.1. The Jilley Road to Bussell Highway portion of the Proposal area was found to have a lower density during the August 2019 strip sampling survey (1.57 individuals per hectare) than when previously sampled using Distance techniques, which gave an estimate of 2.08 - 2.34 individuals per hectare. At the context sites, the highest densities were recorded at Manea Park (1.1 \pm 0.21 per ha), followed by Lots 266-268 Ducane Road (0.8 \pm 0.19 per ha), Shire of Capel Reserve 23000 (0.5 \pm 0.11 per ha, August 2018), Southern Lots (0.4 \pm 0.11 per ha) and Lot 1 Ducane Road (0.26 \pm 0.16 per ha). The density estimates within the Jilley Road to Bussell Highway portion of the Proposal area have been consistently higher than those at these context sites, although the overall density found within the vegetated portion of the Proposal area (0.73 individuals per hectare from strip-sampling) sits well within the range of densities estimated for the context sites.

Table 7.1: Results of previous Western Ringtail Possum sampling within the Proposal area (Jilley Road to Bussell Highway) and local context sites within 5 km.

Location	Area (ha)	Method	Date	Individuals (Observations)	Density (per ha)	Abundance	
Proposal Area			<u> </u>	·		<u> </u>	
Entire Proposal Area	296.73	Strip Sampling	August 2019	73 (59)	0.73	73	
(Jilley Rd to Bussell Hwy part)	(24.01)			38 (30)	1.57	38	
			February 2018	22 (30)	2.23 ± 0.58	53.85 ± 13.94	
Jilley Rd to Bussell Hwy	24.15	Distance Sampling	July 2018	20 (26)	2.08 ± 0.45	50.30 ± 10.74	
			August 2018	23 (30)	2.34 ± 0.59	56.51 ± 14.30	
Context Sites			<u> </u>	·		<u> </u>	
Manea Park	155.0	Distance Sampling	October 2018	74 (103)	1.10 ± 0.21	169.99 ± 33.97	
Lot 266 -268 Ducane Road	216.2	Distance Sampling	July 2019	55 (45)	0.8 ± 0.19	155 ± 38	
		5:1 0 "	February 2018	56 (75)	0.78 ± 0.2	114.07 ± 28.94	
Reserve 23,000 Shire of Capel	146.1	Distance Sampling	August 2018	54 (60)	0.53 ± 0.11	76.77 ± 15.56	
Southern Lots	188	Distance Sampling	November 2018	25 (33)	0.39 ± 0.11	73.42 ± 20.08	
			February 2018	7 (8)	0.21 ± 0.12	8.53 ± 4.64	
Lot 1 Ducane Road	40.5	Distance Sampling	July 2018	8 (10)	0.47 ± 0.27	19.20 ± 11.06	
			August 2018	5 (6)	0.26 ± 0.16	10.67 ± 6.47	

To provide context to the abundance estimate of 73 individuals recorded within the Proposal area, we may try to coarsely estimate the number of Western Ringtail Possums in the local context area by considering the proportion of habitat that has been sampled and how much other habitat remains. Of the 10,935 ha in this area, 4,818.1 ha has been mapped as Western Ringtail Possum habitat by Shedley and Williams (2014). Of this, 173.6 ha has been mapped as low to very low suitability and as such has been removed from consideration, giving a total of 4,644.5 ha of medium to high quality habitat. Of this 4,644.5 ha of habitat, 783.6 ha (17%) has been sampled as part of this project. Within this sampled area a total abundance of 579 individuals has been estimated, using the abundance from sites that have been sampled on multiple occasions and using the strip-sampling result from within the Proposal area. Extrapolating the individuals within the surveyed areas over the remainder of the local context area results in an estimate of 3,409 individual Western Ringtail Possums in the local context area.

This clearly represents a very broad extrapolation and as such the resultant estimate is indicative only, however we may also consider just the areas that have been sampled and their contiguous habitat. For some context sites, particularly Manea Park and the Southern Lots, the area surveyed represented a subsampling of a continuous and much larger vegetation remnant. The surveyed area of Manea Park represents only a portion (30%) of the total extent of the contiguous remnant patch, which encompasses a further 310 ha of apparently similar habitat (based on aerial imagery). If this supports Western Ringtail Possums at a comparable density to the surveyed section, it would yield a further 342 individuals. The total number of Western Ringtail Possums in this single remnant would therefore be estimated at approximately 512 ± 99 individuals. The Southern Lots remnant similarly extends further to the north and west compared to what was sampled; if this density estimate is likewise extended to the contiguous sections of the remnant (an additional 185 ha), a further 72 ± 20 Western Ringtail Possums are estimated. This would take the total estimate to 145 ± 40 Western Ringtail Possums for the single contiguous remnant (approximately 373 ha in size) of which the Southern Lots forms a part. The last of the contextual sites, Reserve 23000, yielded an abundance estimate of 77 ± 16 individuals; applying the density estimate to the 40 ha remnant to the north of Harewood Road, a further 21 \pm 4 individuals are estimated to occur in the broader remnant patch. The Ducane lots were estimated to support 10.67 ± 6.47 in the case of Lot 1 and 155 ± 38 within Lot 266-268 Ducane Road. Together, the number of Western Ringtail Possums across these context sites increases from 506 individuals within the sampled portions to 876 individuals when the density within the sampled areas are extrapolated to the remainder of each vegetation fragment.



7.1.2 Regional (Swan Coastal Plain) Contextual Scale

For the purpose of defining this scale, we have adopted the boundary of the Swan Coastal Plain (sub-region SWA02) as defined by the Interim Biogeographic Regionalisation of Australia (DSEWPaC 2012b). This sub-region largely coincides with the area of interest considered by Shedley and Williams (2014), but extends further north (Myalup was the northern extent of the Shedley and Williams (2014) mapping) to encompass the population in the Yalgorup National Park. Populations of Western Ringtail Possums on the Swan Coastal Plain are not known from north of the Dawesville Channel.

The mapped occurrence of Western Ringtail Possum habitat (south of Myalup; Shedley and Williams 2014) encompassed by the Swan Coastal Plain IBRA region totals 354 km². Within this same region, Biota sampled approximately 35 km² (10%) of the mapped habitat using a line-transect distance sampling approach. A further 12 km² of habitat was surveyed in Yalgorup National Park.

The line-transect distance sampling estimated abundance for the surveyed region is $6,445 \pm 311$ (95% confidence interval: 5,864 - 7,088). The overall abundance within the entire Swan Coastal Plain bioregion will be higher, given that approximately 90% of mapped habitat remains unsurveyed. However, the line-transect distance sampling program did sample most of the very high quality habitat on the Swan Coastal Plain, and much of the remaining habitat would likely support much lower densities than those that contributed to the regional estimate.

The population estimate of 2000 for the Swan Coastal Plain cited in the IUCN assessment (Burbidge and Zichy-Woinarski 2017) was for the adult population, whereas the above estimate (of $6,445 \pm 311$) is for all individuals, including young with their mothers. A second estimate which collapses all detections of multiple individuals to a single observation (thereby excluding young, but also some adults), yielded an estimate of $4,938 \pm 235$ individuals, which is still two and a half times the IUCN estimate.

7.1.3 Estimated Extent of Occupation Contextual Scale

The largest scale of contextual consideration represents the Estimated Extent of Occupation (EEO) for the species, spanning Yalgorup National Park to Albany and encompassing the Swan Coastal Plain, Jarrah Forest and Warren IBRA regions. Within the EEO, surveys using a distance sampling approach to estimate abundance were conducted at 40 locations encompassing a combined area of over 1,050 km² (Biota in prep.), representing 3% of the EEO (40,000 km²) reported in the IUCN assessment of the species (Burbidge and Zichy-Woinarski 2017) (Table 7.2).

Sites surveyed by the regional distance sampling program broadly fell within the regions encompassing the sub-populations identified in the IUCN assessment (Burbidge and Zichy-Woinarski 2017), namely the Swan Coastal Plain, Cape to Cape, Upper Warren and Around Albany (the Inland Rivers sub-population was not surveyed). The derived population estimates for each of these regions are presented in Table 7.2.

The 2014 population estimates were obtained by expert elicitation and are for the adult population across the entire EEO for the Western Ringtail Possum. The 2019 population estimates are derived from a robust distance sampling program conducted across 40 locations and estimate all individuals (adults and young) but only within the combined extent of the surveyed area (i.e. 1,050 km²). The distance program spanned seven months (between January 2019 and August 2019), traversed over 1,100 km of transects and directly observed 3,604 individual Western Ringtail Possums.

Table 7.2: Population estimates of the Western Ringtail Possum derived from IUCN expert elicitation in 2014 (Burbidge and Zichy-Woinarski 2017) and a 2019 regional population assessment using line transect distance sampling (Biota in prep.).

IUCN Assessment Sub-population	2014 IUCN Population Estimate (adults)	2019 Distance Sampling Estimate (95% confidence interval) (all individuals)			
Swan Coastal Plain	2,000	6,445 ± 311 (5,864 – 7,088)			
Cape to Cape	500	2,263 ± 186 (1924 – 2661)			
Upper Warren	100	7,680 ± 1,774 (4,891 – 12,059)			
Other Manjimup Sites	Not assessed	Approx. 250			
Around Albany	500	3,045 ± 208 (2,663 – 3,482)			
Other Forest Rivers	300	Not assessed			
Crooked Brook	Not assessed	721 ± 130 (506 – 1,028)			
Total	Approx. 3,400 (40,000 km²) *	Approx 20,000 (1,050 km ²)**			

²⁰¹⁴ population estimate (adult population) obtained by expert elicitation for the entire Expected Extent of Occupation, equal to 40,000 km².

7.2 **Black-cockatoos**

The field survey recorded evidence of all three species of black-cockatoo utilising the survey area for foraging purposes, although no evidence of night roosting was recorded. Areas dominated by Eucalypts and Marri were considered foraging habitat; in some instances this habitat also included lower strata dominated by Banksia. Only the small areas comprising uniform stands of Melaleuca shrubs and Peppermint woodland were considered unlikely to contain foraging or breeding habitat.

Suitable foraging habitat comprised 59.36 ha of the survey area. Some gaps between the survey area and Proposal comprising native vegetation area (28.25 ha) remain to be assessed for their quality as foraging and breeding habitat.

The known breeding distribution of all three species of black-cockatoos includes the area south of Bunbury as presented in the EPBC Act referral guidelines (DSEWPaC 2012a). Eucalypt woodland habitat dominated the survey area and a total of 1,017 individual trees met the >50 cm DBH criteria for a potential breeding habitat tree (that is, a tree of a size with potential to form a suitable hollow). Of these 1,017 trees, using photographs from a remotely piloted aircraft, 18 trees were found to support hollows suitable for black-cockatoo nesting. These trees will be revisited shortly to re-assess their breeding status.

63

^{** 2019} population estimate (all individuals) for the surveyed area of 1,050 km² and derived from a robust distance sampling program.

This page is intentionally left blank.

8.0 References

Aplin, K. P., S. G. Rhind, J. Ten Have, and R. T. Chesser (2015). Taxonomic revision of *Phascogale tapoatafa* (Meyer, 1793) (Dasyuridae; Marsupialia), including descriptions of two new subspecies and confirmation of *P. pirata* Thomas, 1904 as a 'Top End' endemic. *Zootaxa* 4055.

Armstrong, K., J. Woinarksi, and A. A. Burbidge (2017). *Falsistrellus mackenziei* The IUCN Red List of Threatened Species [WWW Document]. Retrieved from http://www.iucnredlist.org/details/17348/0.

Biota (in prep.). Phase 3 Survey for the Western Ringtail Possum in the Bunbury Outer Ring Road. Letter report for GHD, Biota Environmental Sciences.

Biota (in prep.). A Regional Survey of Western Ringtail Possum. Unpublished Report for Main Roads Western Australia, Biota Environmental Sciences.

Biota (2017). Bunbury Outer Ring Road (Southern Section) Black Cockatoo Tree Survey. Unpublished report prepared for Main Roads WA, Biota Environmental Sciences, Western Australia.

Biota (2018a). Bunbury Outer Ring Road (Southern Section) Black Cockatoo Tree Survey. Unpublished report prepared for Main Roads WA, Biota Environmental Sciences, Western Australia.

Biota (2018b). Bunbury Outer Ring Road, Southern Section Western Ringtail Possum Assessment. Unpublished report prepared for Main Roads, Biota Environmental Sciences, Western Australia.

Biota (2018c). Phase 1 Survey for the Western Ringtail Possum in the BORR, Lot 1, Bussell Highway, Gelorup and Dardanup Localities. Letter report for GHD, Biota Environmental Sciences.

Biota (2018d). Phase 2 Survey for the Western Ringtail Possum in the Bunbury Outer Ring Road. Letter report for GHD, Biota Environmental Sciences, Western Australia.

Biota (2018e). Bunbury Outer Ring Road, Southern Section Western Ringtail Possum Assessment. Unpublished report prepared for Main Roads Western Australia, November 2018, Biota Environmental Sciences, Western Australia.

Biota (2019). Targeted Fauna Survey: Lots 266-268, 153 Ducane Road, Gelorup. Unpublished report prepared for Main Roads WA, Biota Environmental Sciences.

BORR Team (2019). Bunbury Outer Ring Road Southern Section Vegetation and Flora Study. Unpublished report prepared for Main Roads Western Australia.

Burbidge, A. A., and J. Zichy-Woinarski (2017). *Pseudocheirus occidentalis*. The IUCN Red List of Threatened Species: e.T18492A21963100. [WWW Document]. Retrieved April 9, 2019, from http://dx.doi.org/10.2305/IUCN.UK.2017-3.RLTS.T18492A21963100.en.

Christidis, L., and W. E. Boles (2008). Systematics and Taxonomy of Australian Birds. CSIRO Publishing, Melbourne.

DBCA (2017). Fauna Profile - Western Ringtail Possum *Pseudocheirus occidentalis*. Department of Biodiversity, Conservation and Attractions. Retrieved from https://www.dpaw.wa.gov.au/images/documents/plants-animals/animal_profiles/western_ringtail_possum_profile.pdf.

DBCA (2018). Threatened and Priority Fauna List, 11 September 2018. Species and Communities Branch, Department of Biodiversity, Conservation and Attractions.

Department of Parks and Wildlife (2017). Western Ringtail Possum (*Pseudocheirus occidentalis*) Recovery Plan. Wildlife Management Program No. 58. Department of Parks and Wildlife, Perth WA.

DEWHA (2009). Significant impact guidelines for the vulnerable western ringtail possum (*Pseudocheirus occidentalis*) in the southern Swan Coastal Plain, Western Australia. Department of the Environment, Water, Heritage and the Arts.

DotE (2013). Matters of National Environmental Significance - Significant Impact Guidelines 1.1 *Environment Protection and Biodiversity Conservation Act 1999*. Department of the Environment, Canberra, Australia.

DotEE (2017). Revised draft referral guideline for three threatened black cockatoo species: Carnaby's Cockatoo (Calyptorhynchus latirostris), Baudin's Cockatoo (Calyptorhynchus baudinii) and the Forest Red-tailed Black Cockatoo (Calyptorhynchus banksii naso). Department of the Environment and Energy, Commonwealth of Australia.

DPaW (2017). South West Vegetation Complex Statistics. Current as of December 2016. Departhment of Parks and Wildlife, Perth, Western Australia.

DSEWPaC (2012a). EPBC Act referral guidelines for three threatened black cockatoo species: Carnaby's cockatoo (endangered), Calyptorhynchus latirostris; Baudin's cockatoo (vulnerable), Calyptorhynchus baudinii; Forest red-tailed black cockatoo (vulnerable), Calyptorhynchus banksii naso. Department of Sustainability, Environment, Water, Population and Communities, Commonwealth of Australia.

DSEWPaC (2012b). Interim Biogeographic Regionalisation for Australia (IBRA), Version 7 (Subregions) - States and Territories. Department of Sustainability, Environment, Water, Population and Communities, Canberra. Retrieved from http://www.environment.gov.au/topics/land/national-reserve-system/science-maps-and-data/australias-bioregions-ibra.

van Dyck, S., I. Gynther, and A. Baker (Eds.) (2013). Field Companion to the Mammals of Australia. New Holland Publishers, Sydney, Australia.

EPA (2016a). Environmental Factor Guideline: Terrestrial Fauna. Environmental Protection Authority, Western Australia.

EPA (2016b). Technical Guidance: Terrestrial Fauna Surveys. Environmental Protection Authority, Western Australia.

Galeotti, D. M., C. D. McCullough, and M. A. Lund (2010). Black-stripe minnow *Galaxiella* nigrostriata (Shipway 1953) (Pisces: Galaxiidae), a review and discussion. *Journal of the Royal Society of Western Australia* 93:13–20.

Geering, A., L. Agnew, and S. Harding (2007). Shorebirds of Australia. CSIRO Publishing, Melbourne.

GHD (2010a). Lot 1 Wallrodt Road, Picton Environmental Values Assessment. Unpublished report prepared for Main Roads Western Australia, GHD, Perth, Western Australia.

GHD (2010b). Lot 15 Bunbury Outer Ring Road (Stage 2) Environmental Values Assessment. Unpublished report prepared for Main Roads Western Australia, GHD, Perth, Western Australia.

GHD (2010c). Bunbury Port Access Road Project Stage 2 Rare Fauna Survey. Unpublished report prepared for Main Roads Western Australia, GHD, Perth, Western Australia.

GHD (2012). Bunbury Outer Ring Road Southern Section, South Western to Bussell Highways - Fauna Assessment. Unpublished report prepared for Main Roads Western Australia, March 2012, GHD, Perth, Western Australia.

GHD (2014). Lot 1 Ducane Road Environmental Values Assessment. Unpublished report prepared for Main Roads Western Australia, GHD, Perth, Western Australia.

GHD (2015). Shire of Dardanup Waterloo Urban and Industrial Expansion Flora and Fauna Survey. GHD, Perth, Western Australia.

Harewood, G. (2013). Western Ringtail Possum Survey & Black Cockatoo Habitat Assessment of Sabina Vale Loc 3819.

Johnstone, R. E., C. Johnstone, and T. Kirkby (2010). Carnaby's Cockatoo (Calyptorhynchus latirostris), Baudin's Cockatoo (Calyptorhynchus baudinii) and the Forest Red-tailed Black Cockatoo (Calyptorhynchus banksii naso) on the Swan Coastal Plain (Lancelin – Dunsborough), Western Australia. Studies on distribution, status, breeding, food, movements and historical changes. Department of Planning, Western Australia.

Johnstone, R. E., and T. Kirkby (2008). Distribution, status, social organisation, movements and conservation of Baudin's Cockatoo (*Calyptorhynchus baudinii*) in South-west Western Australia. *Records of the Western Australian Museum* 25:107–118.

Johnstone, R. E., and T. Kirkby (2011). Black Cockatoos on the Swan Coastal Plain. Department of Planning, Western Australia.

Johnstone, R. E., T. Kirkby, and K. Sarti (2013). The breeding biology of the Forest Red-tailed Black Cockatoo *Calyptorhynchus banksii naso* Gould in south-western Australia. I. Characteristics of nest trees and nest hollows. *Pacific Conservation Biology* 19:121–142. doi: 10.1071/PC130121.

Johnstone, R. E., and G. M. Storr (1998). Handbook of Western Australian Birds Volume I - Non-Passerines (Emu to Dollarbird). Western Australian Museum, Perth.

Kay, G., and S. Keogh (2012). Molecular phylogeny and morphological revision of the *Ctenotus labillardieri* (Reptilia: Squamata: Scincidae) species group and a new species of immediate conservation concern in the southwestern Australian biodiversity hotspot. *Zootaxa* 3390:1–18.

Klunzinger, M. W., S. J. Beatty, D. L. Morgan, A. M. Pinder, and A. J. Lymbery (2015). Range decline and conservation status of Westralunio carteri Iredale, 1934 (Bivalvia: Hyriidae) from south-western Australia. Australian Journal of Zoology 63(2):127–135.

Klunzinger, M. W., W. R. Haag, S. J. Beatty, D. L. Morgan, and A. J. Lymbery (2014). Age and growth in the Australian freshwater mussel, Westralunio carteri, with calcein as an in situ experimental growth marker. Freshwater Science. 33(4):1127–1135.

Menkhorst, P., and F. Knight (2011). A Field Guide to the Mammals of Australia, 3rd edition. Oxford University Press, Australia.

Menkhorst, P., D. Rogers, R. Clarke, J. Davies, P. Marsack, and K. Franklin (2017). The Australian Bird Guide. CSIRO Publishing.

Morris, K., B. Johnson, P. Orell, G. Gaikhorst, A. Wayne, and D. Moro (2003). Recovery of the threatened chuditch Dasyurus geoffroii: a case study. Pages 435–45 Predators with Pouches: the biology of carnivorous marsupials. CSIRO Publishing, Collingwood, Victoria.

Pizzey, G., and F. Knight (2007). The Field Guide to the Birds of Australia. Page (P. Menkhorst, Ed.), 8th edition. Harper Collins Publishers, Sydney.

Rhind, S. G. (1996). Habitat tree requirements and the effects of removal during logging on the marsupial Brush-tailed Phascogale (*Phascogale tapoatafa*) in Western Australia. The Western Australian Naturalist 21:1–22.

Rhind, S. G., and J. S. Bradley (2002). The effect of drought on body size, growth and abundance of wild brush-tailed phascogales (*Phascogale tapoatafa*) in south-western Australia. *Wildlife Research* 29:235–245.

Saunders, D. A. (1979). Distribution and Taxonomy of the White-tailed and Yellow-tailed Black-Cockatoos Calyptorhynchus spp. Emu 79:215–227.

Saunders, D. A., R. Dawson, A. Doley, J. Lauri, A. Le Souef, P. R. Mawson, K. Warren, and N. White (2014a). Nature conservation on agricultural land: a case study of the endangered Carnaby's Cockatoo Calyptorhynchus latirostris breeding at Koobabbie in the northern wheatbelt of Western Australia. Nature Conservation 9:19–43.

Saunders, D. A., P. Mawson, and R. Dawson (2011). The impact of two extreme weather events and other causes of death on Carnaby's Black Cockatoo: a promise of things to come for this species? *Pacific Conservation Biology* 17:141–148. doi: https://doi.org/10.1071/PC110141.

Saunders, D. A., P. R. Mawson, and P. R. Dawson (2014b). Use of tree hollows by Carnaby's Cockatoo and the fate of large hollow-bearing trees at Coomallo Creek, Western Australia 1969–2013. *Biological Conservation* 177:185–193. doi: https://doi.org/10.1016/j.biocon.2014.07.002.

Serventy, D. L., and H. M. Whittell (1976). *Birds of Western Australia*. University of Western Australia Press.

Shedley, E., and K. Williams (2014). An assessment of habitat for Western Ringtail Possum (*Pseudocheirus occidentalis*) on the southern Swan Coastal Plain (Binningup to Dunsborough). Unpublished report for the Department of Parks and Wildlife, Bunbury, Western Australia., .

Strahan, R. (Ed.) (1995). The Mammals of Australia. Reed/Australian Museum.

van Dyck, S., and R. Strahan (Eds.) (2008). The Mammals of Australia, 3rd edition. Reed New Holland, Sydney.

Whitford, K., and M. R. Williams (2002). Hollows in jarrah (Eucalyptus marginata) and marri (Corymbia calophylla) trees II. Selecting trees to retain for hollow dependent fauna. Forest Ecology and Management 160:215–232.

Woinarksi, J., and A. A. Burbidge (2016). *Macropus irma*. The IUCN Red List of Threatened Species [WWW Document]. Retrieved from http://dx.doi.org/10.2305/IUCN.UK.2016-2.RLTS.T12626A21953231.en.

WRM (2019a). Bunbury Outer Ring Road Northern Alignment: Targeted Conservation Significant Aquatic Fauna Survey 2018. Unpublished final report by Wetland Research & Management to BORR Team Pty Ltd. March 2019. Research & Management to BORR Team Pty Ltd. March 2019.

WRM (2019b). Bunbury Outer Ring Road Southern Alignment: Targeted Conservation Significant Aquatic Fauna Survey. Unpublished draft v2 to BORR Team, Wetland Research and Management.

Appendix 1

Statutory Framework





Commonwealth EPBC Act 1999

Fauna species of national environmental significance are listed under the Commonwealth *EPBC* Act, and may be classified as 'critically endangered', 'endangered', 'vulnerable' or 'lower risk', which are consistent with IUCN categories.

Critically Endangered (CR): a taxon is Critically Endangered when it is facing an extremely high risk of extinction in the wild in the immediate future.

Endangered (EN): a taxon is Endangered when it is not Critically Endangered but is facing a very high risk of extinction in the wild in the near future.

Vulnerable (VU): a taxon is Vulnerable when it is not Critically Endangered or Endangered but is facing a high risk of extinction in the wild in the medium-term future.

Lower Risk (LR): a taxon is Lower Risk when it has been evaluated, does not satisfy the criteria for any of the categories Critically Endangered, Endangered or Vulnerable. Taxa included in the Lower Risk category can be separated into three subcategories:

- Conservation Dependent (CD). Taxa which are the focus of a continuing taxon-specific or habitat-specific conservation program targeted towards the taxon in question, the cessation of which would result in the taxon qualifying for one of the threatened categories above within a period of five years.
- 2. **Near Threatened (NT).** Taxa which do not qualify for Conservation Dependent, but which are close to qualifying for Vulnerable.
- 3. **Least Concern (LC).** Taxa which do not qualify for Conservation Dependent or Near Threatened.

Migratory species are also protected under the *EPBC Act* as species of national environmental significance. Migratory species are those animals that migrate to Australia and its external territories, or pass through or over Australian waters during their annual migrations. The list of migratory species consists of those species listed under the following international conventions:

- 1. Convention on the Conservation of Migratory Species of Wild Animals (Bonn Convention);
- 2. China-Australia Migratory Bird Agreement (CAMBA);
- 3. Japan-Australia Migratory Bird Agreement (JAMBA); and,
- 4. Republic of Korea-Australia Migratory Bird Agreement (ROKAMBA).

Marine species are also protected under the *EPBC* Act, and are listed to ensure the long-term conservation of the species. Marine species include all Australian sea snakes, seals, crocodiles, dugongs, marine turtles, seahorses and seabirds that naturally occur in the Commonwealth marine area.

Western Australian Biodiversity Conservation Act 2016

Classification of rare and endangered fauna under the state Wildlife Conservation (Specially Protected Fauna) Notice 2018¹, recognises seven distinct schedules of taxa:

Schedule 1: fauna that are rare or likely to become extinct as critically endangered fauna (CR).

Schedule 2: fauna that are rare or likely to become extinct as endangered fauna (EN).

Schedule 3: fauna that are rare or likely to become extinct as vulnerable fauna (VU).

Schedule 4: fauna presumed to be extinct (EX).

Schedule 5: birds that are subject to an agreement between the government of Australia and the governments of Japan, China and the Republic of Korea relating to the protection of

¹ Specially protected fauna notice (September 2018) was issued under the *Wildlife Conservation Act 1950*, which was repealed on 1st January 2019. However an updated gazetted notice has not yet been issued under the *Biodiversity Conservation Act 2016*.

migratory birds, and birds in danger of extinction, which are declared to be fauna in need of special protection.

Schedule 6: fauna that is of special conservation need as conservation dependent fauna (CD). This category of species contains those taxa that do not meet the criteria for listing as threatened, but which are being maintained by specific management programs.

Schedule 7: Other specially protected fauna (OS). This category contains those taxa that are at risk from harvesting, or other human interactions, which have potential to affect their conservation status if not appropriately managed.

Department of Biodiversity, Conservation and Attractions Priority Listing

In addition, the DBCA maintains a list of Priority species that have not been assigned statutory protection under the *Biodiversity Conservation Act 2016*. Species on this list are considered to be of conservation priority because there is insufficient information to make an assessment of their conservation status or they are considered to be rare but not threatened and are in need of monitoring. Under this list, species are classified according to five Priority categories:

Priority One: Taxa with few, poorly known populations on threatened lands

Taxa which are known from few specimens or sight records from one or a few localities on lands not managed for conservation, e.g. agricultural or pastoral lands, urban areas, active mineral leases. The taxon needs urgent survey and evaluation of conservation status before consideration can be given to declaration as threatened fauna.

Priority Two: Taxa with few, poorly known populations on conservation lands

Taxa that are known from few specimens or sight records from one or a few localities on lands not under immediate threat of habitat destruction or degradation, e.g. national parks, conservation parks, nature reserves, State forest, unallocated Crown land, water reserves, etc. The taxon needs urgent survey and evaluation of conservation status before consideration can be given to declaration as threatened fauna.

Priority Three: Taxa with several, poorly known populations, some on conservation lands

Taxa that are known from few specimens or sight records from several localities, some of which are on lands not under immediate threat of habitat destruction or degradation. The taxon needs urgent survey and evaluation of conservation status before consideration can be given to declaration as threatened fauna.

Priority Four: Taxa in need of monitoring

Taxa that are considered to have been adequately surveyed, or for which sufficient knowledge is available, and which are considered not currently threatened or in need of special protection, but could be if present circumstances change. These taxa are usually represented on conservation lands.

Priority Five: Taxa in need of monitoring

Taxa that are not considered threatened but are subject to a specific conservation program, the cessation of which would result in the species becoming threatened within five years.

Appendix 2

DBCA Regulation 17 Licence





DEPARTMENT OF PARKS AND WILDLIFE





Enquiries: 17 DICK PERRY AVE, KENSINGTON, WESTERN AUSTRALIA

Telephone: 08 9219 9000 Facsimile: 08 9219 8242

Correspondance:

Web Site: https://wildlifelicensing.dpaw.wa.gov.au

Locked Bag 30

Bentley Delivery Centre WA 6983 NO.

Wildlife Conservation Act 1950 REGULATION 17

Regulation 17 – Licence to take fauna for scientific purposes (Regulation 17 - Standard)

The undermentioned person may take fauna for research or other scientific purposes and where authorised, keep it in captivity, subject to the following and attached conditions, which may be added to, suspended or otherwise varied as considered fit.

Director General

PAGE

08-002773-2

Conditions

- 1 The licensee must comply with the provisions of the Wildlife Conservation Act 1950, Wildlife Conservation Regulations 1970 and any Notices in force under this legislation.
- 2 The licensee shall take fauna only in the manner stated on the endorsed Regulation 17 licence application form and endorsed related correspondence.
- 3 Unless specifically authorised in the conditions of this Licence or otherwise in writing by the Director General, species of fauna declared as likely to become extinct, rare or otherwise in need of special protection shall not be taken.
- 4 Any by-catch of fauna, which is declared to be rare, likely to become extinct, or otherwise in need of special protection shall be released immediately at the point of capture. Where such fauna taken under this licence is injured or deceased, the licensee shall contact the Department's Wildlife Licensing Section for advice on disposal. Records must be kept of any such fauna so captured and details are to be included in the report required under further condition below
- Any interaction involving Gazetted Threatened Fauna that may be harmful to the fauna and/or invasive may require approval from the Commonwealth Department of the Environment ph 02 6274 1111. Interaction with such species is controlled by the Commonwealth Environment Protection and Biodiversity Conservation Act 1999 and Environment Protection and Biodiversity Conservation Act 1950 and Wildlife Conservation Regulations 1970.
- 6 No fauna shall be taken in areas where it would impinge on pre-existing scientific research programs.
- 7 Except in the case of approved lethal traps, the licensee shall ensure that measures are taken in the capture and handling of fauna to prevent injury or mortality resulting from that capture or handling. Where traps or other mechanical means or devices are used to capture fauna these shall be deployed so as to prevent exposure of trapped animals to ants and debilitating weather conditions and inspected at regular intervals throughout each day of their use. At the conclusion of research all markers used, and signs and structures erected by the licensee shall be removed and the environment returned to its original condition.
- 8 Not more than ten specimens of any one protected species of fauna shall be taken and removed from any location less than 20km apart. Where exceptional circumstances make it necessary to take a larger number of specimens from a particular location in order to obtain adequate statistical data, the collector must proceed with circumspection and justify their actions to the Director General in advance.
- 9 The licensee shall not release any fauna or their progeny in any area where it does not naturally occur, nor hand such fauna over to any other person or authority unless approved by the Director General, nor dispose of the remains of such fauna in any manner likely to confuse the natural or present day distribution of the species.
- **10** Bioprospecting involving the removal of sample aquatic and terrestrial organisms for chemical extraction and bioactivity screening shall not be conducted without specific written approval by the Director General.
- 11 No fauna is to be taken from any CALM land, as defined in the Conservation and Land Management Regulations 2002, without prior written approval of the Director General. No fauna is to be taken from any public land without the prior written approval of the Government Authority managing that land.
- 12 The licensee must not enter upon any private property or pastoral lease for the purposes of this licence, nor take any fauna from any private land or pastoral lease without the prior consent in writing of the owner or occupier. Similarly, in the case of Aboriginal lands, the licensee must not enter upon or take fauna from such lands without the written approval of the Department of Aboriginal Affairs and/or the relevant native title holders or applicants.
- 13 Copies of this licence and any written approval or consent required by conditions of this licence must be carried by the licensee and any person/s authorised under the licence at all times when conducting activities relevant to the licence

DEPARTMENT OF PARKS AND WILDLIFE





Enquiries: 17 DICK PERRY AVE, KENSINGTON, WESTERN AUSTRALIA

Telephone: 08 9219 9000 Facsimile: 08 9219 8242

Web Site: https://wildlifelicensing.dpaw.wa.gov.au

Locked Bag 30

Bentley Delivery Centre WA 6983 NO. 08-002773-2

PAGE

and must be presented to an authorised officer of the Department upon request.

Correspondance:

- 14 All holotypes and syntypes and a half share of paratypes of species or subspecies permitted to be permanently taken under this licence shall be donated to the Western Australian Museum. Duplicates (one pair in each case) of any species collected, which represents a significant extension of geographic range shall upon request be donated to the Western Australian Museum.
- 15 To prevent any unnecessary collecting in this State, all specimens and material taken and retained under the authority of this license shall, upon request, be loaned to the Western Australian Museum. Any unused portion or portions of any specimen collected under the authority of this license shall be offered to the Western Australian Museum for inclusion in its collection or made available to other scientific workers if so required.
- 16 Within one month of the expiration of this licence, the holder shall submit an electronic return into the department's Wildlife Licensing System, detailing the locality, site, geocode, date and number of each species of fauna captured, sighted or vouchered during the currency of the licence. A copy of any paper, report or thesis resulting from the research shall upon completion be lodged with the Director General.

Purpose

Bunbury Outer Ring Road Alternate Alignments Fauna Assessment for Main Roads WA, targeting conservation significant species, including but not limited to; western ringtail possum (Pseudocheirus occidentalis), Carnaby's cockatoo (Calyptorhynchus latirostris), Baudin's cockatoo (Calyptorhynchus baudinii), forest red-tailed black cockatoo (Calyptorhynchus banksii naso), south-western brush-tailed Phascogale (Phascogale tapoatafa wambenger), Chuditch (Dasyurus geoffroii) and Carter's Freshwater Mussel (Westralunio carteri). Fauna surveys by spotlighting / head torching, aural survey, secondary evidence and habitat assessment, and using camera traps, bat detectors, cage traps and Elliott traps. Captured fauna will have morphometrics and physical condition details recorded prior to release at capture site. Location:

Locations

Bunbury Outer Ring Road Alternate Alignments project area; within City of Bunbury, Shire of Capel and Shire of Dardanup.

Authorised Person

Surname	Given name(s)
Teale	Roy
Ford	Stewart
King	Jacinta
Graff	John
Greenham	Michael
Brooshooft	Penny
Joshua	Keen
Priddle	Shane
King	Brandon

DEPARTMENT OF PARKS AND WILDLIFE





Enquiries: 17 DICK PERRY AVE, KENSINGTON, WESTERN AUSTRALIA

Telephone: 08 9219 9000 Facsimile: 08 9219 8242

Web Site: https://wildlifelicensing.dpaw.wa.gov.au

Correspondance: Locked Bag 30

Bentley Delivery Centre WA 6983 NO. 08-002773-2

PAGE

 Date of Issue
 24/10/2018

 Valid From
 24/10/2018

 Date of Expiry
 31/12/2018

Licensee: Dr Victoria Anne Cartledge
Address Biota Environmental Sciences

12 Bates Road Innaloo WA 6018

Australia

Issued by a Wildlife Licensing Officer of the Department of Parks and Wildlife under delegation from the Minister for Environment pursuant to section 133(1) of the Conservation and Land Management Act 1984.

Appendix 3

Desktop Review Results





A3: Mammals

Species Name	Common Name	State Listing	C'wealth Listing	NatureMap	EPBC PMST	GHD 2010	Lot 1 Ducane 2014	GHD 2012	Waterloo 2015
Bettongia penicillata ogilbyi	Woylie, Brush-tailed Bettong	\$1	EN	•					
Bos taurus	European Cattle			•	•	•	•		
Canis lupus familiaris	Domestic Dog				•		•	•	
Cercartetus concinnus	Western Pygmy-possum, Mundarda			•					
Dasyurus geoffroii	Chuditch, Western Quoll	\$3	VU	•	•				
Equus caballus	Horse					•	•		
Falsistrellus mackenziei	Western Falsistrelle	P4		•					
Felis catus	Cat			•	•	•		•	•
Feral Deer	Feral Deer				•				
Hydromys chrysogaster	Water-rat, Rakali	P4		•					•
Isoodon fusciventer	Southern Brown Bandicoot	P4		•			•	•	
Macropus fuliginosus	Western Grey Kangaroo			•			•	•	•
Mus musculus	House Mouse			•					
Notamacropus irma	Western Brush Wallaby	P4		•					
Oryctolagus cuniculus	Rabbit			•		•	•	•	•
Phascogale tapoatafa wambenger	Wambenger Brush-tailed Phascogale	S6		•					
Pseudocheirus occidentalis	Western Ringtail Possum	\$1	CR	•	•	•	•	•	•
Rattus fuscipes	Western Bush Rat			•					
Rattus rattus	Black Rat			•				•	
Setonix brachyurus	Quokka	\$3	VU	•	•				
Sus scrofa	Pig			•					
Tachyglossus aculeatus	Short-beaked Echidna							•	
Trichosurus vulpecula	Common Brushtail Possum			•			•	•	•
Vulpes vulpes	Fox					•	•	•	•

A3: Birds

Species Name	Common Name	State Listing	C'wealth Listing	NatureMap	EPBC PMST	GHD 2010	GHD 2012	Lot 1 Ducane 2014	Waterloo 2015
Acanthiza apicalis	Inland Thornbill			•					
Acanthiza chrysorrhoa	Yellow-rumped Thornbill			•			•	•	•
Acanthiza inornata	Western Thornbill			•			•	•	
Acanthorhynchus superciliosus	Western Spinebill			•					•
Accipiter cirrocephalus	Collared Sparrowhawk			•					
Accipiter fasciatus	Brown Goshawk		MA	•					•
Acrocephalus australis	Australian Reed-Warbler			•					
Actitis hypoleucos	Common Sandpiper	\$5	M; MA	•	•				
Aegotheles cristatus	Australian Owlet-nightjar			•					
Anas castanea	Chestnut Teal			•					
Anas gracilis	Grey Teal			•					•
Anas superciliosa	Pacific Black Duck			•			•		•
Anhinga novaehollandiae	Australasian Darter			•					
Anthochaera carunculata	Red Wattlebird			•			•	•	•
Anthochaera lunulata	Western Wattlebird			•			•		
Anthus novaeseelandiae	Australasian Pipit		MA			•	•		•
Apus pacificus	Fork-tailed Swift	\$5	M; MA		•				
Aquila audax	Wedge-tailed Eagle			•			•		
Ardea alba	Great Egret			•	•				
Ardea pacifica	White-necked Heron			•					
Arenaria interpres	Ruddy Turnstone	\$5	M; MA	•					
Artamus cinereus	Black-faced Woodswallow			•			•		•
Artamus cyanopterus	Dusky Woodswallow			•		•			•
Aythya australis	Hardhead			•					
Barnardius zonarius	Australian Ringneck			•		•	•	•	•
Biziura lobata	Musk Duck		MA	•					•

Species Name	Common Name	State Listing	C'wealth Listing	NatureMap	EPBC PMST	GHD 2010	GHD 2012	Lot 1 Ducane 2014	Waterloo 2015
Botaurus poiciloptilus	Australasian Bittern	\$2	EN	•	•				
Bubulcus ibis	Cattle Egret			•	•				
Burhinus grallarius	Bush Stone-curlew			•					
Butorides striata	Striated Heron								•
Cacatua pastinator	Western Corella	\$6		•					
Cacatua sanguinea	Little Corella			•					•
Cacomantis flabelliformis	Fan-tailed Cuckoo		MA	•			•		
Calidris acuminata	Sharp-tailed Sandpiper	\$5	M; MA	•	•				
Calidris alba	Sanderling	\$5	M; MA	•					
Calidris ferruginea	Curlew Sandpiper	\$1; \$5	CR; M; MA	•	•				
Calidris melanotos	Pectoral Sandpiper	\$5	M; MA		•				
Calidris ruficollis	Red-necked Stint	\$5	M; MA	•					
Calyptorhynchus banksii naso	Forest Red-tailed Black-Cockatoo	\$3	VU	•	•		•	•	•
Calyptorhynchus baudinii	Baudin's Black-Cockatoo	\$2	EN	•	•				
Calyptorhynchus latirostris	Carnaby's Black-Cockatoo	\$2	EN	•	•		•	•	
Chalcites lucidus	Shining Bronze-Cuckoo			•					
Chenonetta jubata	Australian Wood Duck			•			•		•
Chroicocephalus novaehollandiae	Silver Gull		MA	•					
Cincloramphus mathewsi	Rufous Songlark								•
Circus approximans	Swamp Harrier		MA	•					
Cladorhynchus leucocephalus	Banded Stilt			•					
Colluricincla harmonica	Grey Shrike-thrush			•			•	•	•
Columba livia	Rock Dove			•	•				•
Coracina novaehollandiae	Black-faced Cuckoo-shrike		MA	•		•	•	•	•
Corvus bennetti	Little Crow								•
Corvus coronoides	Australian Raven			•		•	•	•	•
Coturnix pectoralis	Stubble Quail		MA	•					

Species Name	Common Name	State Listing	C'wealth Listing	NatureMap	EPBC PMST	GHD 2010	GHD 2012	Lot 1 Ducane 2014	Waterloo 2015
Cracticus nigrogularis	Pied Butcherbird			•					•
Cracticus torquatus	Grey Butcherbird			•			•		•
Cygnus atratus	Black Swan			•					
Dacelo novaeguineae	Laughing Kookaburra			•			•	•	•
Daphoenositta chrysoptera	Varied Sittella			•			•		
Dromaius novaehollandiae	Emu			•					
Egretta garzetta	Little Egret		MA						•
Egretta novaehollandiae	White-faced Heron			•			•		•
Elanus axillaris	Black-shouldered Kite								•
Elseyornis melanops	Black-fronted Dotterel			•					•
Eolophus roseicapilla	Galah			•			•	•	•
Eopsaltria australis	Eastern Yellow Robin			•			•		
Epthianura albifrons	White-fronted Chat			•					•
Eurostopodus argus	Spotted Nightjar		MA	•					
Falco berigora	Brown Falcon			•					•
Falco cenchroides	Nankeen Kestrel		MA	•		•	•		•
Falco longipennis	Australian Hobby			•			•		
Falco peregrinus	Peregrine Falcon	\$7		•					•
Falcunculus frontatus	Crested Shrike-tit			•					
Fulica atra	Eurasian Coot			•			•		•
Gallinula tenebrosa	Dusky Moorhen			•					•
Gavicalis virescens	Singing Honeyeater					•	•		•
Gerygone fusca	Western Gerygone			•			•	•	•
Glossopsitta porphyrocephala	Purple-crowned Lorikeet						•		
Grallina cyanoleuca	Magpie-lark		MA	•			•		•
Gymnorhina tibicen	Australian Magpie			•		•	•	•	•
Haliastur sphenurus	Whistling Kite		MA	•			•	•	

Species Name	Common Name	State Listing	C'wealth Listing	NatureMap	EPBC PMST	GHD 2010	GHD 2012	Lot 1 Ducane 2014	Waterloo 2015
Heteroscenes pallidus	Pallid Cuckoo			•					•
Hieraaetus morphnoides	Little Eagle			•					
Himantopus leucocephalus	Pied Stilt			•					
Hirundo neoxena	Welcome Swallow		MA	•			•	•	•
Hypotaenidia philippensis	Buff-banded Rail			•					
Lichmera indistincta	Brown Honeyeater			•		•	•	•	•
Malacorhynchus membranaceus	Pink-eared Duck			•					
Malurus elegans	Red-winged Fairy-wren			•				•	
Malurus splendens	Splendid Fairy-wren			•			•		•
Melithreptus brevirostris	Brown-headed Honeyeater			•					
Merops ornatus	Rainbow Bee-eater		MA	•	•	•			
Microcarbo melanoleucos	Little Pied Cormorant			•			•		•
Microeca fascinans	Jacky Winter						•		
Motacilla cinerea	Grey Wagtail	\$5	M; MA		•				
Neophema elegans	Elegant Parrot			•			•		•
Neophema petrophila	Rock Parrot		MA	•					
Ninox boobook	Southern Boobook					•		•	•
Numenius madagascariensis	Eastern Curlew	\$1; \$5	CR; M; MA	•	•				
Numenius phaeopus	Whimbrel	\$5	M; MA	•					
Nycticorax caledonicus	Nankeen Night-Heron		MA	•					
Ocyphaps lophotes	Crested Pigeon			•					•
Oxyura australis	Blue-billed Duck	P4		•					
Pachycephala pectoralis	Golden Whistler						•	•	
Pachycephala rufiventris	Rufous Whistler			•		•	•	•	•
Pandion haliaetus	Eastern Osprey			•	•				
Pardalotus punctatus	Spotted Pardalote			•					•
Pardalotus striatus	Striated Pardalote			•		•	•		•

Species Name	Common Name	State Listing	C'wealth Listing	NatureMap	EPBC PMST	GHD 2010	GHD 2012	Lot 1 Ducane 2014	Waterloo 2015
Pelecanus conspicillatus	Australian Pelican		MA	•					
Petrochelidon nigricans	Tree Martin		MA	•			•		
Petroica multicolor	Scarlet Robin			•		•	•	•	
Phalacrocorax carbo	Great Cormorant			•					
Phalacrocorax fuscescens	Black-faced Cormorant		MA	•					
Phalacrocorax sulcirostris	Little Black Cormorant			•					•
Phalacrocorax varius	Pied Cormorant			•					
Phaps chalcoptera	Common Bronzewing			•			•	•	•
Phaps elegans	Brush Bronzewing			•					
Phylidonyris niger	White-cheeked Honeyeater			•					
Phylidonyris novaehollandiae	New Holland Honeyeater			•			•	•	•
Platalea flavipes	Yellow-billed Spoonbill			•			•		•
Platalea regia	Royal Spoonbill			•					
Plegadis falcinellus	Glossy Ibis	\$5	M; MA	•					
Pluvialis fulva	Pacific Golden Plover	\$5	M; MA	•					
Podargus strigoides	Tawny Frogmouth			•			•	•	
Podiceps cristatus	Great Crested Grebe			•					
Poliocephalus poliocephalus	Hoary-headed Grebe			•					
Polytelis anthopeplus	Regent Parrot			•			•		•
Poodytes gramineus	Little Grassbird			•				•	
Porphyrio porphyrio	Purple Swamphen		MA	•					•
Purpureicephalus spurius	Red-capped Parrot			•		•	•	•	•
Quoyornis georgianus	White-breasted Robin			•					
Recurvirostra novaehollandiae	Red-necked Avocet		MA	•					
Rhipidura fuliginosa	Grey Fantail			•		•	•		•
Rhipidura leucophrys	Willie Wagtail			•		•	•	•	•
Rhipidura rufiventris	Northern Fantail			•					

Species Name	Common Name	State Listing	C'wealth Listing	NatureMap	EPBC PMST	GHD 2010	GHD 2012	Lot 1 Ducane 2014	Waterloo 2015
Rostratula australis	Australian Painted-snipe	\$2	EN		•				
Sericornis frontalis	White-browed Scrubwren			•			•		
Smicrornis brevirostris	Weebill			•		•	•	•	•
Spatula rhynchotis	Australasian Shoveler			•					
Stictonetta naevosa	Freckled Duck			•					
Stipiturus malachurus	Southern Emu-wren			•					
Strepera versicolor	Grey Currawong			•			•		•
Streptopelia chinensis	Spotted Dove			•					
Streptopelia senegalensis	Laughing Dove			•	•			•	
Sturnus vulgaris	Common Starling				•				
Tachybaptus novaehollandiae	Australasian Grebe			•					
Tadorna tadornoides	Australian Shelduck			•			•		•
Threskiornis moluccus	Australian White Ibis						•	•	•
Threskiornis spinicollis	Straw-necked Ibis		MA	•			•		•
Todiramphus sanctus	Sacred Kingfisher		MA	•				•	•
Trichoglossus moluccanus	Rainbow Lorikeet			•				•	
Tringa brevipes	Grey-tailed Tattler	S5; P4	М	•					
Tringa glareola	Wood Sandpiper	\$5	M; MA	•					
Tringa nebularia	Common Greenshank	\$5	M; MA	•	•				
Tringa stagnatilis	Marsh Sandpiper	\$5	M; MA	•					
Turnix varius varius	Australian Painted Button-quail		-						
Vanellus tricolor	Banded Lapwing			•					
Xenus cinereus	Terek Sandpiper	\$5	M; MA	•					
Zapornia tabuensis	Spotless Crake			•					
Zosterops lateralis	Silvereye		MA	•			•	•	•

A3: Reptiles

Species Name	Common Name	State Listing	C'wealth Listing	NatureMap	EPBC PMST	GHD 2010	GHD 2012	Lot 1Ducane 2014	Waterloo 2015
Acritoscincus trilineatus	Western Three-lined Skink			•			•		
Aprasia repens	Sand-plain Worm-lizard			•					
Christinus marmoratus	Marbled Gecko			•		•			
Cryptoblepharus buchananii				•			•		
Ctenotus australis				•					
Ctenotus fallens				•					
Ctenotus impar				•					
Ctenotus labillardieri				•					
Ctenotus ora	Coastal Plains Skink	P3		•					
Egernia kingii	King's Skink			•		•			•
Egernia napoleonis				•			•		•
Elapognathus coronatus	Crowned Snake			•					
Hemiergis gracilipes				•					
Hemiergis quadrilineata				•			•		
Lerista distinguenda				•					
Lerista elegans				•					
Lialis burtonis				•					
Lissolepis luctuosa	Western Swamp Skink			•					
Menetia greyii				•		•	•		•
Morethia lineoocellata				•					•
Morethia obscura						•	•		
Neelaps bimaculatus	Black-naped Snake			•					
Notechis scutatus	Tiger Snake			•					
Parasuta gouldii				•					
Parasuta nigriceps				•					
Pogona minor	Dwarf Bearded Dragon			•		•			
Pseudonaja affinis	Dugite			•			•		•
Simoselaps bertholdi	Jan's Banded Snake			•					
Tiliqua rugosa				•		•	•		

A3: Amphibians

Species Name	Common Name	State Listing	EPBC Act	NatureMap	EPBC PMST	GHD 2010	GHD 2012	Lot 1 Ducane 2014	Waterloo 2015
Crinia georgiana	Quacking Frog			•					•
Crinia glauerti	Clicking Frog			•			•	•	•
Crinia insignifera	Squelching Froglet			•			•	•	•
Crinia pseudinsignifera	Bleating Froglet			•					
Geocrinia leai	Ticking Frog			•				•	
Heleioporus eyrei	Moaning Frog			•					•
Limnodynastes dorsalis	Western Banjo Frog			•					•
Litoria adelaidensis	Slender Tree Frog			•			•		•
Litoria moorei	Motorbike Frog			•					•
Pseudophryne guentheri	Crawling Toadlet			•					

Appendix 4

NatureMap Database Search Results







NatureMap Species Report

Created By Guest user on 07/03/2019

Current Names Only Yes Core Datasets Only Yes Species Group Mammals Method 'By Line'

> **Vertices** 33° 23′ 14″ S,115° 39′ 49″ E 33° 24′ 50″ S,115° 39′ 06″ E 33° 26′ 06″ S,115° 37′ 06″ E 33° 27′ 24" S.115° 36' 11" E

	Name ID	Species Name	Naturalised	Conservation Code	¹ Endemic To Query Area
1.	24208	Arctocephalus forsteri (New Zealand Fur Seal, long-nosed fur-seal)		S	
2.	24209	Arctocephalus tropicalis (Subantarctic fur-seal)		Ţ	
3.	24044	Balaenoptera acutorostrata (Dwarf Minke Whale)			
4.	24162	Bettongia penicillata subsp. ogilbyi (Woylie, Brush-tailed Bettong)		Т	
5.	24251	Bos taurus (European Cattle)	Υ		
6.	24072	Caperea marginata (Pygmy Right Whale)			
7.	24086	Cercartetus concinnus (Western Pygmy-possum, Mundarda)			
8.	24092	Dasyurus geoffroii (Chuditch, Western Quoll)		T	
9.	24043	Eubalaena australis (Southern Right Whale)		Т	
10.	24189	Falsistrellus mackenziei (Western False Pipistrelle, Western Falsistrelle)		P4	
11.	24041	Felis catus (Cat)	Υ		
12.	24215	Hydromys chrysogaster (Water-rat, Rakali)		P4	
13.	48588	Isoodon fusciventer (Quenda, southwestern brown bandicoot)		P4	
14.		Lobodon carcinophaga			
15.	24132	Macropus fuliginosus (Western Grey Kangaroo)			
16.	24051	Megaptera novaeangliae (Humpback Whale)		S	
17.	24076	Mesoplodon bowdoini (Andrew's Beaked Whale)			
18.	24078	Mesoplodon grayi (Gray's Beaked Whale)			
19.	24081	Mesoplodon mirus (True's Beaked Whale)			
20.	24213	Mirounga leonina (Southern Elephant Seal)			
21.	24223	Mus musculus (House Mouse)	Υ		
22.	24210	Neophoca cinerea (Australian Sea-lion)		Т	
23.	48022	Notamacropus irma (Western Brush Wallaby)		P4	
24.	24085	Oryctolagus cuniculus (Rabbit)	Υ		
25.	25508	Phascogale tapoatafa (Brush-tailed Phascogale)		S	
26.	48070	Phascogale tapoatafa subsp. wambenger (South-western Brush-tailed Phascogale, Wambenger)		S	
27.	24073	Physeter macrocephalus (Sperm Whale)		Ţ	
28.	24166	Pseudocheirus occidentalis (Western Ringtail Possum, ngwayir)		Т	
29.	24243	Rattus fuscipes (Western Bush Rat)			
30.	24245	Rattus rattus (Black Rat)	Υ		
31.	24145	Setonix brachyurus (Quokka)		Т	
32.	48113	Stenella coeruleoalba (Striped Dophin)			
33.	48114	Stenella longirostris (Spinner Dolphin)		P4	
34.	24259	Sus scrofa (Pig)	Υ		
35.	25521	Trichosurus vulpecula (Common Brushtail Possum)			
36.	24158	Trichosurus vulpecula subsp. vulpecula (Common Brushtail Possum)			
37.	30954	Tursiops aduncus (Indo-Pacific Bottlenose Dolphin)			
38.	24069	Tursiops truncatus (Bottlenose Dolphin)			

Conservation Codes
T - Rare or likely to become extinct
X - Presumed extinct
IA - Protected under international agreement
S - Other specially protected fauna
1 - Priority 1
2 - Priority 2
3 - Priority 2
4 - Priority 4
5 - Priority 4
5 - Priority 5





¹ For NatureMap's purposes, species flagged as endemic are those whose records are wholely contained within the search area. Note that only those records complying with the search criterion are included in the calculation. For example, if you limit records to those from a specific datasource, only records from that datasource are used to determine if a species is restricted to the query area.



NatureMap Species Report

Created By Guest user on 07/03/2019

Current Names Only Yes

Core Datasets Only Yes

Species Group Birds

Method 'By Line'

Vertices 33° 23' 14" S,115° 39' 49" E 33° 24' 50" S,115° 39' 06" E 33° 26' 06" S,115° 37' 06" E 33° 27' 24" S,115° 36' 11" E

	Name ID	Species Name	Naturalised	Conservation Code	¹ Endemic To Query Area
1.	24260	Acanthiza apicalis (Broad-tailed Thornbill, Inland Thornbill)			7.1.02
2.	24261	Acanthiza chrysorrhoa (Yellow-rumped Thornbill)			
3.	24262	Acanthiza inornata (Western Thornbill)			
4.	24560	Acanthorhynchus superciliosus (Western Spinebill)			
5.	25535	Accipiter cirrocephalus (Collared Sparrowhawk)			
6.	25536	Accipiter fasciatus (Brown Goshawk)			
7.	25755	Acrocephalus australis (Australian Reed Warbler)			
8.	41323	Actitis hypoleucos (Common Sandpiper)		IA	
9.	25544	Aegotheles cristatus (Australian Owlet-nightjar)			
10.	24310	Anas castanea (Chestnut Teal)			
11.	24312	Anas gracilis (Grey Teal)			
12.	24313	Anas platyrhynchos (Mallard)			
13.		Anas platyrhynchos subsp. domesticus			
14.	24315	Anas rhynchotis (Australasian Shoveler)			
15.	24316	Anas superciliosa (Pacific Black Duck)			
16.	47414	Anhinga novaehollandiae (Australasian Darter)			
17.	24561	Anthochaera carunculata (Red Wattlebird)			
18.	24562	Anthochaera lunulata (Western Little Wattlebird)			
19.	24285	Aquila audax (Wedge-tailed Eagle)			
20.	25558	Ardea ibis (Cattle Egret)			
21.	41324	Ardea modesta (great egret, white egret)			
22.	24340	Ardea novaehollandiae (White-faced Heron)			
23.	24341	Ardea pacifica (White-necked Heron)			
24.	41326	Ardenna carneipes (Flesh-footed Shearwater, Fleshy-footed Shearwater)		T	
25.	25736	Arenaria interpres (Ruddy Turnstone)		IA	
26.	25566	Artamus cinereus (Black-faced Woodswallow)			
27.	24353	Artamus cyanopterus (Dusky Woodswallow)			
28.	24318	Aythya australis (Hardhead)			
29.		Barnardius zonarius			
30.	24319	Biziura lobata (Musk Duck)			
31.	24345	Botaurus poiciloptilus (Australasian Bittern)		T	
32.	24359	Burhinus grallarius (Bush Stone-curlew)			
33.	25714	Cacatua pastinator (Western Long-billed Corella)			
34.	25716	Cacatua sanguinea (Little Corella)			
35.	25598	Cacomantis flabelliformis (Fan-tailed Cuckoo)			
36.	42307	Cacomantis pallidus (Pallid Cuckoo)			
37.	24779	Calidris acuminata (Sharp-tailed Sandpiper)		IA	
38.	24780	Calidris alba (Sanderling)		IA	
39.	25738	Calidris canutus (Red Knot, knot)		IA	
40.	24784	Calidris ferruginea (Curlew Sandpiper)		Ţ	
41.	24788	Calidris ruficollis (Red-necked Stint)		IA	
42.	24790	Calidris tenuirostris (Great Knot)		T	
43.	25717	Calyptorhynchus banksii (Red-tailed Black-Cockatoo)			
44.	24731	Calyptorhynchus banksii subsp. naso (Forest Red-tailed Black Cockatoo)		Ţ	
45.	24733	Calyptorhynchus baudinii (Baudin's Cockatoo, White-tailed Long-billed Black		-	
		Cockatoo)		Т	
46.	24734	Calyptorhynchus latirostris (Carnaby's Cockatoo, White-tailed Short-billed Black		-	
		Cockatoo)		Т	
47.	48400	Calyptorhynchus sp. (white-tailed black cockatoo)		Т	
48.	25575	Charadrius leschenaultii (Greater Sand Plover)		T	
49.	24377	Charadrius ruficapillus (Red-capped Plover)			
50.	24321	Chenonetta jubata (Australian Wood Duck, Wood Duck)			

NatureMap is a collaborative project of the Department of Parks and Wildlife and the Western Australian Museum.







	Name ID	Species Name	Naturalised	Conservation Code	¹ Endemic To Query Area
51.		Chroicocephalus novaehollandiae			
52.		Chrysococcyx lucidus subsp. plagosus (Shining Bronze Cuckoo)			
53.		Circus approximans (Swamp Harrier)			
54.		Cladorhynchus leucocephalus (Banded Stilt)			
55.		Colluricincla harmonica (Grey Shrike-thrush)	V		
56. 57.		Columba livia (Domestic Pigeon) Coracina novaehollandiae (Black-faced Cuckoo-shrike)	Υ		
58.		Corvus coronoides (Australian Raven)			
59.		Corvus coronoides subsp. perplexus (Australian Raven)			
60.		Coturnix pectoralis (Stubble Quail)			
61.		Cracticus nigrogularis (Pied Butcherbird)			
62.		Cracticus tibicen (Australian Magpie)			
63.		Cracticus torquartus			
64.	25596	Cracticus torquatus (Grey Butcherbird)			
65.	24322	Cygnus atratus (Black Swan)			
66.	30901	Dacelo novaeguineae (Laughing Kookaburra)	Υ		
67.	25673	Daphoenositta chrysoptera (Varied Sittella)			
68.	25618	Diomedea exulans (Wandering Albatross)		Т	
69.		Diomedea exulans subsp. exulans (Snowy Albatross)		Т	
70.	24470	Dromaius novaehollandiae (Emu)			
71.		Egretta garzetta			
72.		Egretta novaehollandiae			
73.	47027	Elanus axillaris			
74. 75.	4/93/	Elseyornis melanops (Black-fronted Dotterel) Eolophus roseicapillus			
75. 76.	24651	Eopsaltria australis subsp. griseogularis (Western Yellow Robin)			
77.		Eopsaltria georgiana (White-breasted Robin)			
78.		Epthianura albifrons (White-fronted Chat)			
79.		Eudyptes chrysocome subsp. filholi (Rockhopper Penguin)			Υ
80.		Eurostopodus argus (Spotted Nightjar)			
81.	25621	Falco berigora (Brown Falcon)			
82.	25622	Falco cenchroides (Australian Kestrel, Nankeen Kestrel)			
83.	25623	Falco longipennis (Australian Hobby)			
84.	25624	Falco peregrinus (Peregrine Falcon)		S	
85.	24616	Falcunculus frontatus subsp. leucogaster (Western Shrike-tit, Crested Shrike-tit)			
86.		Fulica atra (Eurasian Coot)			
87.		Fulica atra subsp. australis (Eurasian Coot)			
88.		Gallinula tenebrosa (Dusky Moorhen)			
89.		Gallinula tenebrosa subsp. tenebrosa (Dusky Moorhen)			
90. 91.		Gallirallus philippensis (Buff-banded Rail) Gerygone fusca (Western Gerygone)			
92.		Grallina cyanoleuca (Magpie-lark)			
93.		Haematopus longirostris (Pied Oystercatcher)			
94.		Haliaeetus leucogaster (White-bellied Sea-Eagle)			
95.		Haliastur sphenurus (Whistling Kite)			
96.		Halobaena caerulea (Blue Petrel)			
97.	47965	Hieraaetus morphnoides (Little Eagle)			
98.	25734	Himantopus himantopus (Black-winged Stilt)			
99.	24491	Hirundo neoxena (Welcome Swallow)			
100.	48587	Hydroprogne caspia (Caspian Tern)		IA	
101.		Larus novaehollandiae subsp. novaehollandiae (Silver Gull)			
102.		Larus pacificus (Pacific Gull)			
103.		Lichmera indistincta (Brown Honeyeater)			
104.		Limosa lapponica (Bar-tailed Godwit)		IA .	
105. 106.		Limosa limosa (Black-tailed Godwit) Macronectes giganteus (Southern Giant Petrel)		IA IA	
100.				IA	
108.		Malurus elegans (Red-winged Fairy-wren)			
100.		Malurus splendens (Splendid Fairy-wren)			
110.		Megalurus gramineus (Little Grassbird)			
111.		Melithreptus brevirostris (Brown-headed Honeyeater)			
112.					
113.		Microcarbo melanoleucos			
114.	48008	Morus serrator (Australasian Gannet)			
115.	24738	Neophema elegans (Elegant Parrot)			
116.	24739	Neophema petrophila (Rock Parrot)			
117.	24798	Numenius madagascariensis (Eastern Curlew)		T	
118.		Numenius phaeopus (Whimbrel)		IA	
119.		Nycticorax caledonicus (Rufous Night Heron)			
120.	24497	Oceanites oceanicus (Wilson's Storm-petrel)		IA	
				Department	of miseu

NatureMap is a collaborative project of the Department of Parks and Wildlife and the Western Australian Museum.







	Name ID	Species Name	Naturalised	Conservation Code	¹ Endemic To Quer Area
121.	24407	Ocyphaps lophotes (Crested Pigeon)			
122.	41347	Onychoprion anaethetus (Bridled Tern)		IA	
123.		Oxyura australis (Blue-billed Duck)		P4	
124.		Pachycephala rufiventris (Rufous Whistler)			
125.		Pachyptila belcheri (Slender-billed Prion)			
126. 127.		Pachyptila desolata (Antarctic Prion)			
127.		Pachyptila salvini (Salvin's Prion) Pandion cristatus (Osprey, Eastern Osprey)		IA	
129.		Pardalotus punctatus (Spotted Pardalote)		IA	
130.		Pardalotus striatus (Striated Pardalote)			
131.		Passer domesticus (House Sparrow)	Υ		
132.	24642	Passer montanus (Eurasian Tree Sparrow)	Υ		
133.	24649	Pelecanoides urinatrix subsp. exsul (Common Diving Petrel)			
134.	24648	Pelecanus conspicillatus (Australian Pelican)			
135.	48061	Petrochelidon nigricans (Tree Martin)			
136.	48066	Petroica boodang (Scarlet Robin)			
137.	25697	Phalacrocorax carbo (Great Cormorant)			
138.		Phalacrocorax carbo subsp. novaehollandiae (Great Cormorant)			
139.		Phalacrocorax fuscescens (Black-faced Cormorant)			
140.		Phalacrocorax melanoleucos (Little Pied Cormorant)			
141.		Phalacrocorax sulcirostris (Little Black Cormorant)			
142.		Phalacrocorax varius (Pied Cormorant)			
143.		Phalacrocorax varius subsp. hypoleucos (Pied Cormorant)			
144.		Phaps chalcoptera (Common Bronzewing)			
145.		Phaps elegans (Brush Bronzewing) Phylidapyria pigar (White phaeled Hangyastar)			
146.		Phylidonyris niger (White-cheeked Honeyeater)			
147.		Phylidonyris novaehollandiae (New Holland Honeyeater)			
148. 149.		Platalea flavipes (Yellow-billed Spoonbill)			
150.		Platalea regia (Royal Spoonbill) Platycercus icterotis (Western Rosella)			
151.		Platycercus icterotis (western nosella) Platycercus icterotis subsp. icterotis (Western Rosella)			
151.		Platycercus spurius (Red-capped Parrot)			
153.		Platycercus zonarius (Australian Ringneck, Ring-necked Parrot)			
154.		Plegadis falcinellus (Glossy Ibis)		IA	
155.		Pluvialis fulva (Pacific Golden Plover)		IA	
156.		Pluvialis squatarola (Grey Plover)		IA	
157.		Podargus strigoides (Tawny Frogmouth)			
158.	25704	Podiceps cristatus (Great Crested Grebe)			
159.	24681	Poliocephalus poliocephalus (Hoary-headed Grebe)			
160.	25722	Polytelis anthopeplus (Regent Parrot)			
161.	25731	Porphyrio porphyrio (Purple Swamphen)			
162.	24767	Porphyrio porphyrio subsp. bellus (Purple Swamphen)			
163.	24771	Porzana tabuensis (Spotless Crake)			
164.	24388	Psophodes nigrogularis subsp. nigrogularis (Western Whipbird (western heath))		Т	
165.	24702	Pterodroma brevirostris (Kerguelen Petrel)			
166.	24703	Pterodroma lessonii (White-headed Petrel)			
167.		Pterodroma macroptera subsp. macoptera			
168.	25711	Pterodroma mollis (Soft-plumaged Petrel)			
169.	24711	Puffinus assimilis subsp. assimilis (Little Shearwater)			
170.		Purpureicephalus spurius			
171.		Recurvirostra novaehollandiae (Red-necked Avocet)			
172.		Rhipidura albiscapa (Grey Fantail)			
173.		Rhipidura leucophrys (Willie Wagtail)			
174.		Rhipidura rufiventris (Northern Fantail)			
175.		Sericornis frontalis (White-browed Scrubwren)			
176.		Smicrornis brevirostris (Weebill) Storna horgii (Crosted Torn)			
177.		Sterna bergii (Crested Tern) Sterna birundo (Common Tern)		IA	
178.		Sterna hirundo (Common Tern)		IA	
179. 180.		Sternula nereis (Fairy Tern) Stictonetta naevosa (Freckled Duck)			
181.		Stipiturus malachurus (Southern Emu-wren)			
182.		Stipiturus malachurus (Southern Emu-wren) Stipiturus malachurus subsp. westernensis (Southern Emu-wren)			
183.		Strepera versicolor (Grey Currawong)			
		Streptopelia chinensis (Spotted Turtle-Dove)	Υ		
		Streptopelia senegalensis (Laughing Turtle-Dove)	Y		
184.	25590				
184. 185.		Tachybaptus novaehollandiae (Australasian Grebe. Black-throated Grebe)			
184.	25705	Tachybaptus novaehollandiae (Australasian Grebe, Black-throated Grebe) Tachybaptus novaehollandiae subsp. novaehollandiae (Australasian Grebe, Black-			
184. 185. 186.	25705				
184. 185. 186.	25705 24682	Tachybaptus novaehollandiae subsp. novaehollandiae (Australasian Grebe, Black-			
184. 185. 186. 187.	25705 24682 24331	Tachybaptus novaehollandiae subsp. novaehollandiae (Australasian Grebe, Black-throated Grebe)		Т	







	Name ID	Species Name	Naturalised	Conservation Code	¹ Endemic To Query Area
190.	44607	Thalassarche melanophris (Black-browed Albatross)		T	
191.	48597	Thalasseus bergii (Crested Tern)		IA	
192.	48135	Thinornis rubricollis (Hooded Plover, Hooded Dotterel)		P4	
193.	24845	Threskiornis spinicollis (Straw-necked Ibis)			
194.	25549	Todiramphus sanctus (Sacred Kingfisher)			
195.	25723	Trichoglossus haematodus (Rainbow Lorikeet)			
196.	24755	Trichoglossus haematodus subsp. moluccanus (Rainbow Lorikeet)	Υ		
197.	24803	Tringa brevipes (Grey-tailed Tattler)		P4	
198.	24806	Tringa glareola (Wood Sandpiper)		IA	
199.	24808	Tringa nebularia (Common Greenshank, greenshank)		IA	
200.	24809	Tringa stagnatilis (Marsh Sandpiper, little greenshank)		IA	
201.	24386	Vanellus tricolor (Banded Lapwing)			
202.	41351	Xenus cinereus (Terek Sandpiper)		IA	
203.	25765	Zosterops lateralis (Grey-breasted White-eye, Silvereye)			

Conservation Codes

7. Rare or likely to become extinct
Parametric did xithict
IA. - Frotected under international agreement
S. - Other specially protected fauna
1. - Priority 2
2. - Priority 2
3. - Priority 3
4. - Priority 4
5. - Priority 5



¹ For NatureMap's purposes, species flagged as endemic are those whose records are wholely contained within the search area. Note that only those records complying with the search criterion are included in the calculation. For example, if you limit records to those from a specific datasource, only records from that datasource are used to determine if a species is restricted to the query area.



NatureMap Species Report

Created By Guest user on 04/09/2019

Current Names Only Yes Core Datasets Only Yes Species Group Reptiles

Method 'By Line'

Vertices 33° 23′ 14″ S,115° 39′ 49″ E 33° 24′ 50″ S,115° 39′ 06″ E 33° 26′ 06″ S,115° 37′ 06″ E 33° 27′

Group By 24" S,115° 36' 11" E

Species Group

Species Group	Species	Records
Reptile	36	202
TOTAL	36	202

	Name ID	Species Name	Naturalised	Conservation Code	¹ Endemic To Query Area
Reptile					
1.	42368	Acritoscincus trilineatus (Western Three-lined Skink)			
2.		Aprasia repens (Sand-plain Worm-lizard)			
3.	25335	Caretta caretta (Loggerhead Turtle)		Т	
4.		Chelonia mydas (Green Turtle)		Т	
5.	24980	Christinus marmoratus (Marbled Gecko)			
6.	30893	Cryptoblepharus buchananii			
7.	25027	Ctenotus australis			
8.	25039	Ctenotus fallens			
9.	25047	Ctenotus impar			
10.	25049	Ctenotus labillardieri			
11.	41641	Ctenotus ora (Coastal Plains Skink)		P3	
12.	25096	Egernia kingii (King's Skink)			
13.	25100	Egernia napoleonis			
14.	25250	Elapognathus coronatus (Crowned Snake)			
15.	30919	Hemiergis gracilipes (skink)			
16.	25119	Hemiergis quadrilineata			
17.	44656	Hydrophis major (Olive-headed seasnake, greater seasnake)			
18.	42410	Hydrophis ornatus (Ornate Reef Seasnake, Sea Snake)			
19.	43384	Hydrophis platurus (Yellow-bellied Seasnake)			
20.	25131	Lerista distinguenda			
21.	25133	Lerista elegans			
22.	25005	Lialis burtonis			
23.	42413	Lissolepis luctuosa (Western Swamp Skink)			
24.	25184	Menetia greyii			
25.	25191	Morethia lineoocellata			
26.	25344	Natator depressus (Flatback Turtle)		T	
27.	25248	Neelaps bimaculatus (Black-naped Snake)			
28.	25252	Notechis scutatus (Tiger Snake)			
29.	25253	Parasuta gouldii			
30.	25255	Parasuta nigriceps			
31.	25510	Pogona minor (Dwarf Bearded Dragon)			
32.	24907	Pogona minor subsp. minor (Dwarf Bearded Dragon)			
33.		Pseudonaja affinis subsp. affinis (Dugite)			
34.		Simoselaps bertholdi (Jan's Banded Snake)			
35.		Tiliqua rugosa			
36.	25207	Tiliqua rugosa subsp. rugosa			

Conservation Codes
T - Rare or likely to become extinct
X - Presumed extinct
IA - Protected extinct
IA - Protected under international agreement
S - Other specially protected fauna
1 - Priority 1
2 - Priority 2
3 - Priority 2
4 - Priority 4
5 - Priority 5







Name ID Species Name

Naturalised

Conservation Code ¹Endemic To Query Area

¹ For NatureMap's purposes, species flagged as endemic are those whose records are wholely contained within the search area. Note that only those records complying with the search criterion are included in the calculation. For example, if you limit records to those from a specific datasource, only records from that datasource are used to determine if a species is restricted to the query area.







NatureMap Species Report

Created By Guest user on 04/09/2019

Kingdom Animalia

Current Names Only Yes

Core Datasets Only Yes

Species Group Amphibians

Method 'By Line'

Vertices 33° 23' 14" S,115° 39' 49" E 33° 24' 50" S,115° 39' 06" E 33° 26' 06" S,115° 37' 06" E 33° 27'

Group By 24" S,115° 36' 11" E

Species Group

Species Group	Species	Records
Amphibian	10	300
TOTAL	10	300

Conservation Code ¹Endemic To Query Area Name ID Species Name Naturalised

Amphibian	
1.	25398 Crinia georgiana (Quacking Frog)
2.	25399 Crinia glauerti (Clicking Frog)
3.	25400 Crinia insignifera (Squelching Froglet)
4.	25401 Crinia pseudinsignifera (Bleating Froglet)
5.	25404 Geocrinia leai (Ticking Frog)
6.	25410 Heleioporus eyrei (Moaning Frog)
7.	25415 Limnodynastes dorsalis (Western Banjo Frog)
8.	25378 Litoria adelaidensis (Slender Tree Frog)
9.	25388 Litoria moorei (Motorbike Frog)
10.	25433 Pseudophryne guentheri (Crawling Toadlet)

Conservation Codes

- Conservation Codes
 T Rare or likely to become extinct
 X Presumed extinct
 IA Protected under international agreement
 S Other specially protected fauna
 1 Priority
 1 Priority
 2 Priority
 3 Priority
 4 Priority
 5 Priority
 5 Priority
 5 Priority
 6 Priority
 7 Priority
 8 Priority
 9 -






¹ For NatureMap's purposes, species flagged as endemic are those whose records are wholely contained within the search area. Note that only those records complying with the search criterion are included in the calculation. For example, if you limit records to those from a specific datasource, only records from that datasource are used to determine if a species is restricted to the query area.

Appendix 5

EPBC Act Protected Matters Search Tool Results







EPBC Act Protected Matters Report

This report provides general guidance on matters of national environmental significance and other matters protected by the EPBC Act in the area you have selected.

Information on the coverage of this report and qualifications on data supporting this report are contained in the caveat at the end of the report.

Information is available about <u>Environment Assessments</u> and the EPBC Act including significance guidelines, forms and application process details.

Report created: 29/10/18 15:42:29

Summary

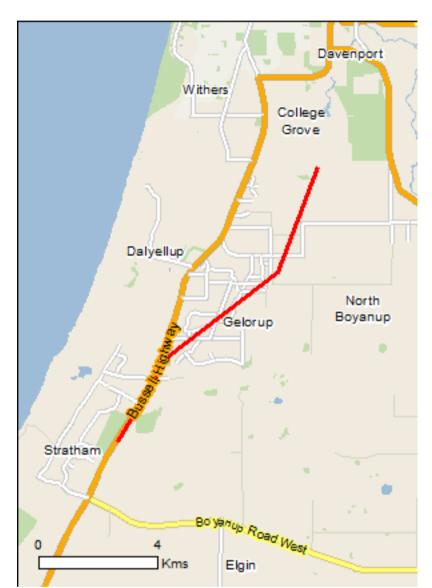
Details

Matters of NES
Other Matters Protected by the EPBC Act

Extra Information

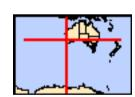
Caveat

Acknowledgements



This map may contain data which are ©Commonwealth of Australia (Geoscience Australia), ©PSMA 2010

Coordinates
Buffer: 10.0Km



Summary

Matters of National Environmental Significance

This part of the report summarises the matters of national environmental significance that may occur in, or may relate to, the area you nominated. Further information is available in the detail part of the report, which can be accessed by scrolling or following the links below. If you are proposing to undertake an activity that may have a significant impact on one or more matters of national environmental significance then you should consider the <u>Administrative Guidelines on Significance</u>.

World Heritage Properties:	None
National Heritage Places:	None
Wetlands of International Importance:	1
Great Barrier Reef Marine Park:	None
Commonwealth Marine Area:	1
Listed Threatened Ecological Communities:	3
Listed Threatened Species:	66
Listed Migratory Species:	43

Other Matters Protected by the EPBC Act

This part of the report summarises other matters protected under the Act that may relate to the area you nominated. Approval may be required for a proposed activity that significantly affects the environment on Commonwealth land, when the action is outside the Commonwealth land, or the environment anywhere when the action is taken on Commonwealth land. Approval may also be required for the Commonwealth or Commonwealth agencies proposing to take an action that is likely to have a significant impact on the environment anywhere.

The EPBC Act protects the environment on Commonwealth land, the environment from the actions taken on Commonwealth land, and the environment from actions taken by Commonwealth agencies. As heritage values of a place are part of the 'environment', these aspects of the EPBC Act protect the Commonwealth Heritage values of a Commonwealth Heritage place. Information on the new heritage laws can be found at http://www.environment.gov.au/heritage

A <u>permit</u> may be required for activities in or on a Commonwealth area that may affect a member of a listed threatened species or ecological community, a member of a listed migratory species, whales and other cetaceans, or a member of a listed marine species.

Commonwealth Land:	2
Commonwealth Heritage Places:	None
Listed Marine Species:	69
Whales and Other Cetaceans:	13
Critical Habitats:	None
Commonwealth Reserves Terrestrial:	None
Australian Marine Parks:	1

Extra Information

This part of the report provides information that may also be relevant to the area you have nominated.

State and Territory Reserves:	5
Regional Forest Agreements:	None
Invasive Species:	31
Nationally Important Wetlands:	None
Key Ecological Features (Marine)	2

Details

Matters of National Environmental Significance

Wetlands of International Importance (Ramsar)	[Resource Information]
Name	Proximity
Vasse-wonnerup system	Within 10km of Ramsar

Commonwealth Marine Area

[Resource Information]

Approval is required for a proposed activity that is located within the Commonwealth Marine Area which has, will have, or is likely to have a significant impact on the environment. Approval may be required for a proposed action taken outside the Commonwealth Marine Area but which has, may have or is likely to have a significant impact on the environment in the Commonwealth Marine Area. Generally the Commonwealth Marine Area stretches from three nautical miles to two hundred nautical miles from the coast.

Name

EEZ and Territorial Sea

Marine Regions [Resource Information]

If you are planning to undertake action in an area in or close to the Commonwealth Marine Area, and a marine bioregional plan has been prepared for the Commonwealth Marine Area in that area, the marine bioregional plan may inform your decision as to whether to refer your proposed action under the EPBC Act.

Name

South-west

Listed Threatened Ecological Communities

[Resource Information]

For threatened ecological communities where the distribution is well known, maps are derived from recovery plans, State vegetation maps, remote sensing imagery and other sources. Where threatened ecological community distributions are less well known, existing vegetation maps and point location data are used to produce indicative distribution maps.

Name	Status	Type of Presence
Banksia Woodlands of the Swan Coastal Plain ecological community	Endangered	Community likely to occur within area
Clay Pans of the Swan Coastal Plain	Critically Endangered	Community likely to occur
Subtropical and Temperate Coastal Saltmarsh	Vulnerable	within area Community likely to occur within area
Listed Threatened Species		[Resource Information]
Name	Status	Type of Presence
Birds		
Anous tenuirostris melanops		
Australian Lesser Noddy [26000]	Vulnerable	Species or species habitat may occur within area
Botaurus poiciloptilus		
Australasian Bittern [1001]	Endangered	Species or species habitat
		known to occur within area
<u>Calidris canutus</u>		
Red Knot, Knot [855]	Endangered	Species or species habitat
		known to occur within area
<u>Calidris ferruginea</u>		
Curlew Sandpiper [856]	Critically Endangered	Species or species habitat
		known to occur within area
Calyptorhynchus banksii naso		
Forest Red-tailed Black-Cockatoo, Karrak [67034]	Vulnerable	Species or species habitat
		known to occur within area

Name	Status	Type of Presence
Calyptorhynchus baudinii Baudin's Cockatoo, Long-billed Black-Cockatoo [769]	Endangered	Breeding known to occur within area
Calyptorhynchus latirostris Carnaby's Cockatoo, Short-billed Black-Cockatoo [59523]	Endangered	Species or species habitat known to occur within area
Diomedea amsterdamensis Amsterdam Albatross [64405]	Endangered	Species or species habitat may occur within area
<u>Diomedea dabbenena</u> Tristan Albatross [66471]	Endangered	Species or species habitat may occur within area
Diomedea epomophora Southern Royal Albatross [89221]	Vulnerable	Foraging, feeding or related behaviour likely to occur within area
Diomedea exulans Wandering Albatross [89223]	Vulnerable	Foraging, feeding or related behaviour likely to occur within area
Diomedea sanfordi Northern Royal Albatross [64456]	Endangered	Foraging, feeding or related behaviour likely to occur within area
Halobaena caerulea Blue Petrel [1059]	Vulnerable	Species or species habitat may occur within area
<u>Limosa lapponica baueri</u> Bar-tailed Godwit (baueri), Western Alaskan Bar-tailed Godwit [86380]	Vulnerable	Species or species habitat likely to occur within area
<u>Limosa lapponica menzbieri</u> Northern Siberian Bar-tailed Godwit, Bar-tailed Godwit (menzbieri) [86432]	Critically Endangered	Species or species habitat may occur within area
Macronectes giganteus Southern Giant-Petrel, Southern Giant Petrel [1060]	Endangered	Species or species habitat may occur within area
Macronectes halli Northern Giant Petrel [1061]	Vulnerable	Species or species habitat may occur within area
Numenius madagascariensis Eastern Curlew, Far Eastern Curlew [847]	Critically Endangered	Species or species habitat known to occur within area
Pachyptila turtur subantarctica Fairy Prion (southern) [64445]	Vulnerable	Species or species habitat likely to occur within area
Phoebetria fusca Sooty Albatross [1075]	Vulnerable	Species or species habitat may occur within area
Pterodroma mollis Soft-plumaged Petrel [1036]	Vulnerable	Species or species habitat may occur within area
Rostratula australis Australian Painted-snipe, Australian Painted Snipe [77037]	Endangered	Species or species habitat may occur within area
Sternula nereis nereis Australian Fairy Tern [82950]	Vulnerable	Foraging, feeding or related behaviour known to occur within area
Thalassarche carteri Indian Yellow-nosed Albatross [64464]	Vulnerable	Foraging, feeding or

Name	Status	Type of Presence
		related behaviour may occur within area
Thalassarche cauta cauta Shy Albatross, Tasmanian Shy Albatross [82345]	Vulnerable	Foraging, feeding or related behaviour likely to occur within area
Thalassarche cauta steadi		
White-capped Albatross [82344] <u>Thalassarche impavida</u>	Vulnerable	Foraging, feeding or related behaviour likely to occur within area
Campbell Albatross, Campbell Black-browed Albatross [64459]	Vulnerable	Species or species habitat may occur within area
Thalassarche melanophris Black-browed Albatross [66472]	Vulnerable	Species or species habitat may occur within area
Fish		
Nannatherina balstoni Balston's Pygmy Perch [66698]	Vulnerable	Species or species habitat likely to occur within area
Mammals		
Balaenoptera musculus Blue Whale [36]	Endangered	Species or species habitat likely to occur within area
Dasyurus geoffroii Chuditch, Western Quoll [330]	Vulnerable	Species or species habitat known to occur within area
Eubalaena australis		
Southern Right Whale [40]	Endangered	Breeding known to occur within area
Megaptera novaeangliae Humpback Whale [38]	Vulnerable	Congregation or aggregation known to occur within area
Neophoca cinerea Australian Sea-lion, Australian Sea Lion [22]	Vulnerable	Species or species habitat may occur within area
Pseudocheirus occidentalis Western Ringtail Possum, Ngwayir, Womp, Woder, Ngoor, Ngoolangit [25911] Setonix brachyurus	Critically Endangered	Breeding known to occur within area
Quokka [229]	Vulnerable	Species or species habitat known to occur within area
Other		
Westralunio carteri Carter's Freshwater Mussel, Freshwater Mussel [86266]	Vulnerable	Species or species habitat known to occur within area
Plants		
Andersonia gracilis Slender Andersonia [14470]	Endangered	Species or species habitat may occur within area
Austrostipa bronwenae [87808]	Endangered	Species or species habitat known to occur within area
Austrostipa jacobsiana [87809]	Critically Endangered	Species or species habitat known to occur within area
Banksia nivea subsp. uliginosa Swamp Honeypot [82766]	Endangered	Species or species habitat may occur within area

Name	Status	Type of Presence
Banksia squarrosa subsp. argillacea Whicher Range Dryandra [82769]	Vulnerable	Species or species habitat may occur within area
Brachyscias verecundus Ironstone Brachyscias [81321]	Critically Endangered	Species or species habitat may occur within area
Caladenia busselliana Bussell's Spider-orchid [24369]	Endangered	Species or species habitat likely to occur within area
Caladenia huegelii King Spider-orchid, Grand Spider-orchid, Rusty Spider-orchid [7309]	Endangered	Species or species habitat known to occur within area
Chamelaucium sp. S coastal plain (R.D.Royce 4872) Royce's Waxflower [87814]	Vulnerable	Species or species habitat may occur within area
<u>Diuris drummondii</u> Tall Donkey Orchid [4365]	Vulnerable	Species or species habitat likely to occur within area
Diuris micrantha Dwarf Bee-orchid [55082]	Vulnerable	Species or species habitat likely to occur within area
Diuris purdiei Purdie's Donkey-orchid [12950]	Endangered	Species or species habitat may occur within area
Drakaea elastica Glossy-leafed Hammer Orchid, Glossy-leaved Hammer Orchid, Warty Hammer Orchid [16753]	Endangered	Species or species habitat known to occur within area
Drakaea micrantha Dwarf Hammer-orchid [56755]	Vulnerable	Species or species habitat known to occur within area
Eleocharis keigheryi Keighery's Eleocharis [64893]	Vulnerable	Species or species habitat known to occur within area
Gastrolobium papilio Butterfly-leaved Gastrolobium [78415]	Endangered	Species or species habitat may occur within area
Lambertia echinata subsp. occidentalis Western Prickly Honeysuckle [64528]	Endangered	Species or species habitat may occur within area
Petrophile latericola Laterite Petrophile [64532]	Endangered	Species or species habitat may occur within area
Synaphea sp. Fairbridge Farm (D. Papenfus 696) Selena's Synaphea [82881]	Critically Endangered	Species or species habitat known to occur within area
Synaphea sp. Serpentine (G.R. Brand 103) [86879]	Critically Endangered	Species or species habitat known to occur within area
Synaphea stenoloba Dwellingup Synaphea [66311]	Endangered	Species or species habitat known to occur within area
Verticordia densiflora var. pedunculata Long-stalked Featherflower [55689]	Endangered	Species or species habitat known to occur within area
Reptiles		

Name	Status	Type of Presence
Caretta caretta Loggerhead Turtle [1763] Chelonia mydas	Endangered	Foraging, feeding or related behaviour known to occur within area
Green Turtle [1765]	Vulnerable	Foraging, feeding or related behaviour known to occur within area
Dermochelys coriacea Leatherback Turtle, Leathery Turtle, Luth [1768]	Endangered	Breeding likely to occur within area
Natator depressus Flatback Turtle [59257]	Vulnerable	Foraging, feeding or related behaviour known to occur within area
Sharks		
Carcharias taurus (west coast population) Grey Nurse Shark (west coast population) [68752]	Vulnerable	Species or species habitat known to occur within area
Carcharodon carcharias White Shark, Great White Shark [64470]	Vulnerable	Species or species habitat known to occur within area
Rhincodon typus Whale Shark [66680]	Vulnerable	Species or species habitat may occur within area
Listed Migratory Species		[Resource Information]
* Species is listed under a different scientific name on	the EPBC Act - Threatened	d Species list.
Name	Threatened	Type of Presence
Migratory Marine Birds		
Anous stolidus Common Noddy [825]		Species or species habitat may occur within area
Apus pacificus Fork-tailed Swift [678]		Species or species habitat likely to occur within area
Ardenna carneipes Flesh-footed Shearwater, Fleshy-footed Shearwater [82404]		Species or species habitat likely to occur within area
<u>Diomedea amsterdamensis</u> Amsterdam Albatross [64405]	Endangered	Species or species habitat may occur within area
<u>Diomedea dabbenena</u> Tristan Albatross [66471]	Endangered	Species or species habitat may occur within area
Diomedea epomophora Southern Royal Albatross [89221]	Vulnerable	Foraging, feeding or related behaviour likely to occur within area
Diomedea exulans Wandering Albatross [89223]	Vulnerable	Foraging, feeding or related behaviour likely to occur within area
Diomedea sanfordi Northern Royal Albatross [64456]	Endangered	Foraging, feeding or related behaviour likely to occur within area
Hydroprogne caspia Caspian Tern [808] Macropectes giganteus		Foraging, feeding or related behaviour known to occur within area
Macronectes giganteus Southern Giant-Petrel, Southern Giant Petrel [1060]	Endangered	Species or species habitat may occur within area

Name	Threatened	Type of Presence
Macronectes halli Northern Giant Petrel [1061]	Vulnerable	Species or species habitat may occur within area
Onychoprion anaethetus Bridled Tern [82845]		Foraging, feeding or related behaviour likely to occur within area
Phoebetria fusca Sooty Albatross [1075]	Vulnerable	Species or species habitat may occur within area
Thalassarche carteri Indian Yellow-nosed Albatross [64464]	Vulnerable	Foraging, feeding or related behaviour may occur within area
Thalassarche cauta Tasmanian Shy Albatross [89224]	Vulnerable*	Foraging, feeding or related behaviour likely to occur within area
Thalassarche impavida Campbell Albatross, Campbell Black-browed Albatross [64459]	Vulnerable	Species or species habitat may occur within area
Thalassarche melanophris Black-browed Albatross [66472]	Vulnerable	Species or species habitat may occur within area
Thalassarche steadi White-capped Albatross [64462]	Vulnerable*	Foraging, feeding or related behaviour likely to occur within area
Migratory Marine Species		
Balaena glacialis australis Southern Right Whale [75529]	Endangered*	Breeding known to occur within area
Balaenoptera edeni Bryde's Whale [35]		Species or species habitat may occur within area
Balaenoptera musculus Blue Whale [36]	Endangered	Species or species habitat likely to occur within area
Caperea marginata Pygmy Right Whale [39]		Species or species habitat may occur within area
Carcharodon carcharias White Shark, Great White Shark [64470]	Vulnerable	Species or species habitat known to occur within area
Caretta caretta Loggerhead Turtle [1763]	Endangered	Foraging, feeding or related behaviour known to occur within area
Chelonia mydas Green Turtle [1765]	Vulnerable	Foraging, feeding or related behaviour known to occur within area
<u>Dermochelys coriacea</u> Leatherback Turtle, Leathery Turtle, Luth [1768]	Endangered	Breeding likely to occur within area
<u>Lagenorhynchus obscurus</u> Dusky Dolphin [43]		Species or species habitat may occur within area
Manta alfredi Reef Manta Ray, Coastal Manta Ray, Inshore Manta Ray, Prince Alfred's Ray, Resident Manta Ray [84994]		Species or species habitat may occur within area
Manta birostris Giant Manta Ray, Chevron Manta Ray, Pacific		Species or species

Name	Threatened	Type of Presence
Manta Ray, Pelagic Manta Ray, Oceanic Manta Ray		habitat may occur within
[84995]		area
Megaptera novaeangliae Humpback Whale [38]	Vulnerable	Congregation or
Humpback Whale [56]	vuirierable	aggregation known to occur
		within area
Natator depressus		
Flatback Turtle [59257]	Vulnerable	Foraging, feeding or related behaviour known to occur
		within area
Orcinus orca		
Killer Whale, Orca [46]		Species or species habitat
		may occur within area
Rhincodon typus		
Whale Shark [66680]	Vulnerable	Species or species habitat
		may occur within area
Migratory Terrestrial Species		
Motacilla cinerea		
Grey Wagtail [642]		Species or species habitat
		may occur within area
Migratory Wetlands Species		
Actitis hypoleucos		
Common Sandpiper [59309]		Species or species habitat
		known to occur within area
Calidris acuminata		
Sharp-tailed Sandpiper [874]		Species or species habitat
		known to occur within area
<u>Calidris canutus</u>		
Red Knot, Knot [855]	Endangered	Species or species habitat
	gerea	known to occur within area
Calidria forruginas		
Calidris ferruginea Curlew Sandpiper [856]	Critically Endangered	Species or species habitat
	Officially Efficience	known to occur within area
Calidris melanotos Pasteral Candainer [959]		Chasing or anguing habitat
Pectoral Sandpiper [858]		Species or species habitat may occur within area
		may occar minim area
<u>Limosa lapponica</u>		
Bar-tailed Godwit [844]		Species or species habitat known to occur within area
		Known to occur within area
Numenius madagascariensis		
Eastern Curlew, Far Eastern Curlew [847]	Critically Endangered	Species or species habitat
		known to occur within area
Pandion haliaetus		
Osprey [952]		Species or species habitat
		known to occur within area
Tringa nebularia		
Common Greenshank, Greenshank [832]		Species or species habitat
		likely to occur within area

Other Matters Protected by the EPBC Act

Commonwealth Land [Resource Information] The Commonwealth area listed below may indicate the presence of Commonwealth land in this vicinity. Due to the unreliability of the data source, all proposals should be checked as to whether it impacts on a Commonwealth area, before making a definitive decision. Contact the State or Territory government land department for further information.

N	lar	n	e
---	-----	---	---

Diomedea epomophora

Southern Royal Albatross [89221]

Commonwealth Land - Defence - BUNBURY TRAINING DEPOT		
Listed Marine Species		[Resource Information]
* Species is listed under a different scientific name	on the EPBC Act - Threater	ned Species list.
Name	Threatened	Type of Presence
Birds		
Actitis hypoleucos Common Sandpiper [59309]		Species or species habitat known to occur within area
Anous stolidus Common Noddy [825]		Species or species habitat may occur within area
Anous tenuirostris melanops Australian Lesser Noddy [26000]	Vulnerable	Species or species habitat may occur within area
Apus pacificus Fork-tailed Swift [678]		Species or species habitat likely to occur within area
Ardea alba Great Egret, White Egret [59541]		Breeding known to occur within area
Ardea ibis Cattle Egret [59542]		Species or species habitat may occur within area
Calidris acuminata Sharp-tailed Sandpiper [874]		Species or species habitat known to occur within area
Calidris canutus Red Knot, Knot [855]	Endangered	Species or species habitat known to occur within area
Calidris ferruginea Curlew Sandpiper [856]	Critically Endangered	Species or species habitat known to occur within area
Calidris melanotos Pectoral Sandpiper [858]		Species or species habitat may occur within area
Catharacta skua Great Skua [59472]		Species or species habitat may occur within area
<u>Diomedea amsterdamensis</u> Amsterdam Albatross [64405]	Endangered	Species or species habitat may occur within area
<u>Diomedea dabbenena</u> Tristan Albatross [66471]	Endangered	Species or species habitat may occur within area

Vulnerable

Foraging, feeding or related

behaviour likely to occur

within area

Name	Threatened	Type of Presence
<u>Diomedea exulans</u>		
Wandering Albatross [89223]	Vulnerable	Foraging, feeding or related behaviour likely to occur within area
<u>Diomedea sanfordi</u>		
Northern Royal Albatross [64456]	Endangered	Foraging, feeding or related behaviour likely to occur within area
Haliaeetus leucogaster		
White-bellied Sea-Eagle [943]		Species or species habitat known to occur within area
<u>Halobaena caerulea</u>		
Blue Petrel [1059]	Vulnerable	Species or species habitat may occur within area
<u>Limosa Iapponica</u>		
Bar-tailed Godwit [844]		Species or species habitat known to occur within area
Macronectes giganteus		
Southern Giant-Petrel, Southern Giant Petrel [1060]	Endangered	Species or species habitat may occur within area
Macronectes halli		
Northern Giant Petrel [1061]	Vulnerable	Species or species habitat may occur within area
Merops ornatus		
Rainbow Bee-eater [670]		Species or species habitat may occur within area
Motacilla cinerea		
Grey Wagtail [642]		Species or species habitat may occur within area
Numenius madagascariensis		
Eastern Curlew, Far Eastern Curlew [847]	Critically Endangered	Species or species habitat known to occur within area
Pachyptila turtur		
Fairy Prion [1066]		Species or species habitat likely to occur within area
Pandion haliaetus		
Osprey [952]		Species or species habitat known to occur within area
Phoebetria fusca		
Sooty Albatross [1075]	Vulnerable	Species or species habitat may occur within area
Pterodroma mollis		_
Soft-plumaged Petrel [1036]	Vulnerable	Species or species habitat may occur within area
<u>Puffinus assimilis</u>		
Little Shearwater [59363]		Foraging, feeding or related behaviour known to occur within area
Puffinus carneipes Flesh-footed Shearwater, Fleshy-footed Shearwater		Species or species habitat
[1043]		likely to occur within area
Rostratula benghalensis (sensu lato) Rainted Spine (1990)	Endangered*	Species or species hebitet
Painted Snipe [889]	Endangered*	Species or species habitat may occur within area
Sterna anaethetus		
Bridled Tern [814]		Foraging, feeding or related behaviour likely to occur within area

Name	Threatened	Type of Presence
Sterna caspia		
Caspian Tern [59467]		Foraging, feeding or related behaviour known to occur within area
Thalassarche carteri Indian Yellow-nosed Albatross [64464]	Vulnerable	Foraging, feeding or related behaviour may occur within area
Thalassarche cauta Tasmanian Shy Albatross [89224]	Vulnerable*	Foraging, feeding or related behaviour likely to occur within area
Thalassarche impavida Campbell Albatross, Campbell Black-browed Albatross [64459]	Vulnerable	Species or species habitat may occur within area
Thalassarche melanophris Black-browed Albatross [66472]	Vulnerable	Species or species habitat may occur within area
Thalassarche steadi		
White-capped Albatross [64462]	Vulnerable*	Foraging, feeding or related behaviour likely to occur within area
Thinornis rubricollis Hooded Plover [59510]		Species or species habitat known to occur within area
Tringa nebularia Common Greenshank, Greenshank [832]		Species or species habitat likely to occur within area
Fish		
Acentronura australe		
Southern Pygmy Pipehorse [66185]		Species or species habitat may occur within area
Campichthys galei		
Gale's Pipefish [66191]		Species or species habitat may occur within area
Heraldia nocturna Upside-down Pipefish, Eastern Upside-down Pipefish, Eastern Upside-down Pipefish [66227]		Species or species habitat may occur within area
Hippocampus angustus Western Spiny Seahorse, Narrow-bellied Seahorse [66234]		Species or species habitat may occur within area
Hippocampus breviceps Short-head Seahorse, Short-snouted Seahorse [66235]		Species or species habitat may occur within area
Hippocampus subelongatus West Australian Seahorse [66722]		Species or species habitat may occur within area
Histiogamphelus cristatus Rhino Pipefish, Macleay's Crested Pipefish, Ring-back Pipefish [66243]		Species or species habitat may occur within area
<u>Lissocampus caudalis</u> Australian Smooth Pipefish, Smooth Pipefish [66249]		Species or species habitat may occur within area
Lissocampus fatiloquus Prophet's Pipefish [66250]		Species or species habitat may occur within area
Lissocampus runa Javelin Pipefish [66251]		Species or species habitat may occur within area

Name	Threatened	Type of Presence
Maroubra perserrata		
Sawtooth Pipefish [66252]		Species or species habitat may occur within area
Mitotichthys meraculus		
Western Crested Pipefish [66259]		Species or species habitat may occur within area
Nannocampus subosseus		
Bonyhead Pipefish, Bony-headed Pipefish [66264]		Species or species habitat may occur within area
Phycodurus eques		
Leafy Seadragon [66267]		Species or species habitat may occur within area
Phyllopteryx taeniolatus		
Common Seadragon, Weedy Seadragon [66268]		Species or species habitat may occur within area
Pugnaso curtirostris		
Pugnose Pipefish, Pug-nosed Pipefish [66269]		Species or species habitat may occur within area
Solegnathus lettiensis		
Gunther's Pipehorse, Indonesian Pipefish [66273]		Species or species habitat may occur within area
Stigmatopora argus		
Spotted Pipefish, Gulf Pipefish, Peacock Pipefish [66276]		Species or species habitat may occur within area
Stigmatopora nigra		
Widebody Pipefish, Wide-bodied Pipefish, Black Pipefish [66277]		Species or species habitat may occur within area
<u>Urocampus carinirostris</u>		
Hairy Pipefish [66282]		Species or species habitat may occur within area
Vanacampus margaritifer		
Mother-of-pearl Pipefish [66283]		Species or species habitat may occur within area
Vanacampus phillipi		
Port Phillip Pipefish [66284]		Species or species habitat may occur within area
Vanacampus poecilolaemus		
Longsnout Pipefish, Australian Long-snout Pipefish, Long-snouted Pipefish [66285]		Species or species habitat may occur within area
Mammals		
Arctocephalus forsteri		
Long-nosed Fur-seal, New Zealand Fur-seal [20]		Species or species habitat may occur within area
Neophoca cinerea		
Australian Sea-lion, Australian Sea Lion [22]	Vulnerable	Species or species habitat may occur within area
Reptiles		
Caretta caretta Laggerhand Turtle [1763]	Endangarad	Foreging fooding or related
Loggerhead Turtle [1763]	Endangered	Foraging, feeding or related behaviour known to occur within area
Chelonia mydas Green Turtle [1765]	Vulnerable	Forgaina fooding or related
Green Turtle [1765]	v uli lei able	Foraging, feeding or related behaviour known to occur within area
<u>Dermochelys coriacea</u> Leatherback Turtle, Leathery Turtle, Luth [1768]	Endangered	Breeding likely to occur
		within area

Name	Threatened	Type of Presence
Natator depressus Flatback Turtle [59257]	Vulnerable	Foraging, feeding or related behaviour known to occur within area
Whales and other Cetaceans		[Resource Information]
Name	Status	Type of Presence
Mammals		
Balaenoptera acutorostrata Minke Whale [33]		Species or species habitat may occur within area
Balaenoptera edeni Bryde's Whale [35]		Species or species habitat may occur within area
Balaenoptera musculus Blue Whale [36]	Endangered	Species or species habitat likely to occur within area
Caperea marginata Pygmy Right Whale [39]		Species or species habitat may occur within area
<u>Delphinus delphis</u> Common Dophin, Short-beaked Common Dolphin [60]		Species or species habitat may occur within area
Eubalaena australis Southern Right Whale [40]	Endangered	Breeding known to occur
Grampus griseus Risso's Dolphin, Grampus [64]		within area Species or species habitat may occur within area
<u>Lagenorhynchus obscurus</u> Dusky Dolphin [43]		Species or species habitat may occur within area
Megaptera novaeangliae Humpback Whale [38]	Vulnerable	Congregation or aggregation known to occur within area
Orcinus orca Killer Whale, Orca [46]		Species or species habitat may occur within area
Stenella attenuata Spotted Dolphin, Pantropical Spotted Dolphin [51]		Species or species habitat may occur within area
Tursiops aduncus Indian Ocean Bottlenose Dolphin, Spotted Bottlenose Dolphin [68418]		Species or species habitat likely to occur within area
Tursiops truncatus s. str. Bottlenose Dolphin [68417]		Species or species habitat may occur within area
Australian Marine Parks		[Resource Information]
Name	Label	
Geographe		oose Zone (Mining
	i r	` •

Extra Information

State and Territory Reserves	[Resource Information]
Name	State
Leschenault Peninsula	WA
NTWA Bushland covenant (0022)	WA
Tuart Forest	WA
Unnamed WA03249	WA
Unnamed WA40552	WA

Invasive Species [Resource Information]

Weeds reported here are the 20 species of national significance (WoNS), along with other introduced plants that are considered by the States and Territories to pose a particularly significant threat to biodiversity. The following feral animals are reported: Goat, Red Fox, Cat, Rabbit, Pig, Water Buffalo and Cane Toad. Maps from Landscape Health Project, National Land and Water Resouces Audit, 2001.

Name	Status	Type of Presence
Birds		
Anas platyrhynchos Mallard [974]		Species or species habitat likely to occur within area
Columba livia Rock Pigeon, Rock Dove, Domestic Pigeon [803]		Species or species habitat likely to occur within area
Passer domesticus House Sparrow [405]		Species or species habitat likely to occur within area
Passer montanus Eurasian Tree Sparrow [406]		Species or species habitat likely to occur within area
Streptopelia chinensis Spotted Turtle-Dove [780]		Species or species habitat likely to occur within area
Streptopelia senegalensis Laughing Turtle-dove, Laughing Dove [781]		Species or species habitat likely to occur within area
Sturnus vulgaris Common Starling [389]		Species or species habitat likely to occur within area
Mammals		
Bos taurus Domestic Cattle [16]		Species or species habitat likely to occur within area
Canis lupus familiaris Domestic Dog [82654]		Species or species habitat likely to occur within area
Felis catus Cat, House Cat, Domestic Cat [19]		Species or species habitat likely to occur within area
Feral deer Feral deer species in Australia [85733]		Species or species habitat likely to occur within area
Mus musculus House Mouse [120]		Species or species habitat likely to occur within area
Oryctolagus cuniculus Rabbit, European Rabbit [128]		Species or species habitat likely to occur

Name	Status	Type of Presence
		within area
Rattus rattus Black Rat, Ship Rat [84]		Species or species habitat likely to occur within area
Sus scrofa Pig [6]		Species or species habitat likely to occur within area
Vulpes vulpes Red Fox, Fox [18]		Species or species habitat likely to occur within area
Plants		
Anredera cordifolia Madeira Vine, Jalap, Lamb's-tail, Mignonette Vine, Anredera, Gulf Madeiravine, Heartleaf Madeiravine, Potato Vine [2643] Asparagus asparagoides Bridal Creeper, Bridal Veil Creeper, Smilax, Florist's		Species or species habitat likely to occur within area Species or species habitat
Smilax, Smilax Asparagus [22473]		likely to occur within area
Asparagus declinatus Bridal Veil, Bridal Veil Creeper, Pale Berry Asparagus Fern, Asparagus Fern, South African Creeper [66908]		Species or species habitat likely to occur within area
Asparagus plumosus Climbing Asparagus-fern [48993]		Species or species habitat likely to occur within area
Brachiaria mutica Para Grass [5879]		Species or species habitat may occur within area
Cenchrus ciliaris Buffel-grass, Black Buffel-grass [20213]		Species or species habitat may occur within area
Chrysanthemoides monilifera Bitou Bush, Boneseed [18983]		Species or species habitat may occur within area
Genista linifolia Flax-leaved Broom, Mediterranean Broom, Flax Broon [2800]	n	Species or species habitat likely to occur within area
Genista sp. X Genista monspessulana Broom [67538]		Species or species habitat may occur within area
Lycium ferocissimum African Boxthorn, Boxthorn [19235]		Species or species habitat likely to occur within area
Olea europaea Olive, Common Olive [9160]		Species or species habitat may occur within area
Pinus radiata Radiata Pine Monterey Pine, Insignis Pine, Wilding Pine [20780]		Species or species habitat may occur within area
Rubus fruticosus aggregate Blackberry, European Blackberry [68406]		Species or species habitat likely to occur within area
Salix spp. except S.babylonica, S.x calodendron & S.x Willows except Weeping Willow, Pussy Willow and Sterile Pussy Willow [68497]	reichardtii	Species or species habitat likely to occur within area
Solanum elaeagnifolium Silver Nightshade, Silver-leaved Nightshade, White Horse Nettle, Silver-leaf Nightshade,		Species or species habitat likely to occur

Name Status Type of Presence Tomato Weed, White Nightshade, Bull-nettle, Prairie- within area

Tomato Weed, White Nightshade, Bull-nettle, Prairieberry, Satansbos, Silver-leaf Bitter-apple, Silverleafnettle, Trompillo [12323]

Key Ecological Features (Marine)

[Resource Information]

Key Ecological Features are the parts of the marine ecosystem that are considered to be important for the biodiversity or ecosystem functioning and integrity of the Commonwealth Marine Area.

Name
Commonwealth marine environment within and
Western rock lobster
South-west

Caveat

The information presented in this report has been provided by a range of data sources as acknowledged at the end of the report.

This report is designed to assist in identifying the locations of places which may be relevant in determining obligations under the Environment Protection and Biodiversity Conservation Act 1999. It holds mapped locations of World and National Heritage properties, Wetlands of International and National Importance, Commonwealth and State/Territory reserves, listed threatened, migratory and marine species and listed threatened ecological communities. Mapping of Commonwealth land is not complete at this stage. Maps have been collated from a range of sources at various resolutions.

Not all species listed under the EPBC Act have been mapped (see below) and therefore a report is a general guide only. Where available data supports mapping, the type of presence that can be determined from the data is indicated in general terms. People using this information in making a referral may need to consider the gualifications below and may need to seek and consider other information sources.

For threatened ecological communities where the distribution is well known, maps are derived from recovery plans, State vegetation maps, remote sensing imagery and other sources. Where threatened ecological community distributions are less well known, existing vegetation maps and point location data are used to produce indicative distribution maps.

Threatened, migratory and marine species distributions have been derived through a variety of methods. Where distributions are well known and if time permits, maps are derived using either thematic spatial data (i.e. vegetation, soils, geology, elevation, aspect, terrain, etc) together with point locations and described habitat; or environmental modelling (MAXENT or BIOCLIM habitat modelling) using point locations and environmental data layers.

Where very little information is available for species or large number of maps are required in a short time-frame, maps are derived either from 0.04 or 0.02 decimal degree cells; by an automated process using polygon capture techniques (static two kilometre grid cells, alpha-hull and convex hull); or captured manually or by using topographic features (national park boundaries, islands, etc). In the early stages of the distribution mapping process (1999-early 2000s) distributions were defined by degree blocks, 100K or 250K map sheets to rapidly create distribution maps. More reliable distribution mapping methods are used to update these distributions as time permits.

Only selected species covered by the following provisions of the EPBC Act have been mapped:

- migratory and
- marine

The following species and ecological communities have not been mapped and do not appear in reports produced from this database:

- threatened species listed as extinct or considered as vagrants
- some species and ecological communities that have only recently been listed
- some terrestrial species that overfly the Commonwealth marine area
- migratory species that are very widespread, vagrant, or only occur in small numbers

The following groups have been mapped, but may not cover the complete distribution of the species:

- non-threatened seabirds which have only been mapped for recorded breeding sites
- seals which have only been mapped for breeding sites near the Australian continent

Such breeding sites may be important for the protection of the Commonwealth Marine environment.

Coordinates

 $-33.38722\ 115.66361, -33.41389\ 115.65167, -33.435\ 115.61833, -33.45667\ 115.60306$

Acknowledgements

This database has been compiled from a range of data sources. The department acknowledges the following custodians who have contributed valuable data and advice:

- -Office of Environment and Heritage, New South Wales
- -Department of Environment and Primary Industries, Victoria
- -Department of Primary Industries, Parks, Water and Environment, Tasmania
- -Department of Environment, Water and Natural Resources, South Australia
- -Department of Land and Resource Management, Northern Territory
- -Department of Environmental and Heritage Protection, Queensland
- -Department of Parks and Wildlife, Western Australia
- -Environment and Planning Directorate, ACT
- -Birdlife Australia
- -Australian Bird and Bat Banding Scheme
- -Australian National Wildlife Collection
- -Natural history museums of Australia
- -Museum Victoria
- -Australian Museum
- -South Australian Museum
- -Queensland Museum
- -Online Zoological Collections of Australian Museums
- -Queensland Herbarium
- -National Herbarium of NSW
- -Royal Botanic Gardens and National Herbarium of Victoria
- -Tasmanian Herbarium
- -State Herbarium of South Australia
- -Northern Territory Herbarium
- -Western Australian Herbarium
- -Australian National Herbarium, Canberra
- -University of New England
- -Ocean Biogeographic Information System
- -Australian Government, Department of Defence
- Forestry Corporation, NSW
- -Geoscience Australia
- -CSIRO
- -Australian Tropical Herbarium, Cairns
- -eBird Australia
- -Australian Government Australian Antarctic Data Centre
- -Museum and Art Gallery of the Northern Territory
- -Australian Government National Environmental Science Program
- -Australian Institute of Marine Science
- -Reef Life Survey Australia
- -American Museum of Natural History
- -Queen Victoria Museum and Art Gallery, Inveresk, Tasmania
- -Tasmanian Museum and Art Gallery, Hobart, Tasmania
- -Other groups and individuals

The Department is extremely grateful to the many organisations and individuals who provided expert advice and information on numerous draft distributions.

Please feel free to provide feedback via the Contact Us page.

