



BUILDING OUR FUTURE



Bunbury Outer Ring Road Southern Community Reference Group

4 September 2018

Community Reference Group Process

Jul 2018 Aug 2018 Sep 2018 Oct 2018 Nov 2018 Dec 2018 Jan 2019 Feb 2019 Mar 2019 Apr 2019 May 2019 Jun 2019 Jul 2019 Aug 2019 Sep 2019 Oct 2019





Agenda

5.45	Arrival – light refreshments available	
6:00	Welcome – meeting purpose and process	Linton Pike
6:10	Previous Workshop Summary and actions arising	All
6:25	Project update (both sections)	Padraic Murphy
6:35	Questions and answers	All
6:45	Southern section – main alignment, connectivity and interchange options	Padraic Murphy
7:00	Questions and answers	All
7:10	Consultation and engagement update	Tammy Mitchell
7:20	Questions and answers	All
7:30	CRG member comment	CRG members
7:55	Next steps	Tammy Mitchell
8:00	Close	





BUILDING OUR FUTURE

Introductions – BORR Team

• Dominic Boyle

- Padraic Murphy
- Hannah Ruprecht
- Bruce Walker
- Tammy Mitchell
- Chris Mitchell





Project Update

Padraic Murphy - BORR Team Services Delivery Manager



Focus since Previous CRG

- Preferred northern main alignment refinement
- Network connectivity considered further
- Directly affected landowner contact
- Continued investigative work

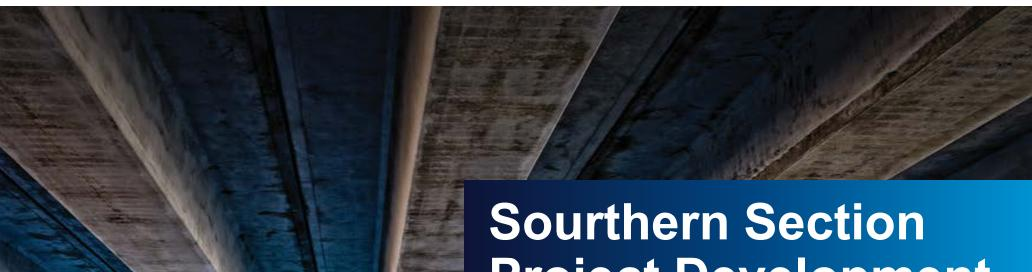
- Met with various stakeholder groups:
 - Local Government Advisory Group
 - Freight and Road User Group
 - Project Enabling Group
 - Steering Committee
- Considered interchange options



Investigations

Geotechnical

- Completed 27 monitoring wells with data loggers
 Traffic
- 25 classified traffic count sites
- 15 turning video counts
- 2 x 17 hour Origin Destination surveys at 11 key locations
 Environmental
- Western Ring Tail Possum Spotlighting and Distance survey along southern GBRS corridor (July)
- Site Investigation Management Plan completed
- Forrest Highway Cockatubes Review issued to Main Roads



Sourthern Section Project Development Work

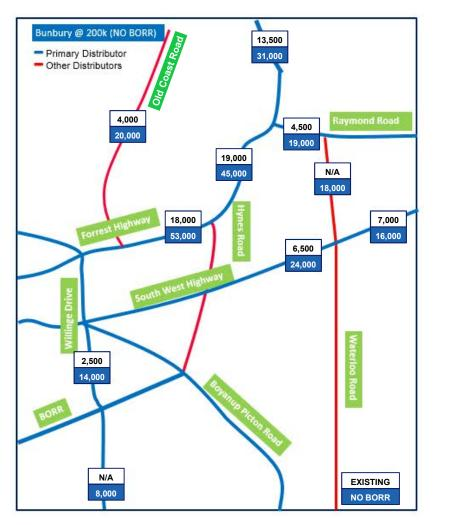
Padraic Murphy - BORR Team Services Delivery Manager

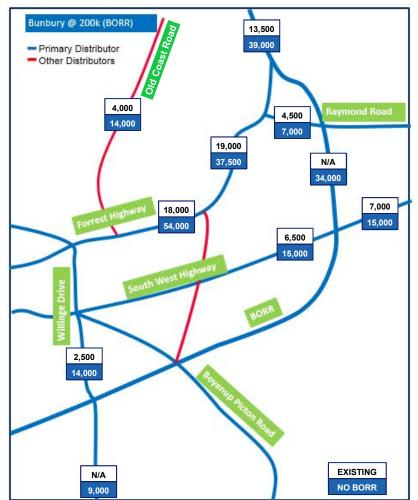
Existing Traffic Volumes

Legend			
Traffic volume			
— 0 - 1,500			
1,501 - 3,000			
3,001 - 6,000			
6,001 - 9,000			
9,001 - 12,000			
12,001 - 18,000			



11 Approximate Daily Traffic Volumes -Bunbury regional population of 200,000





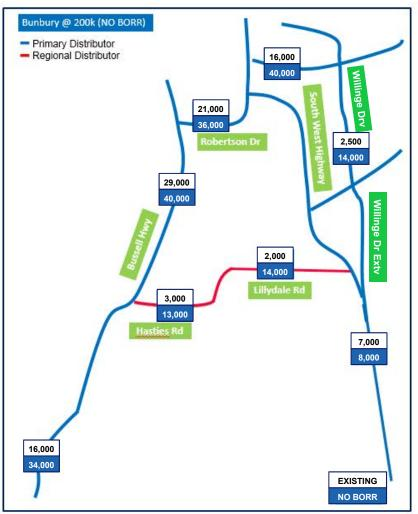
Australian Government

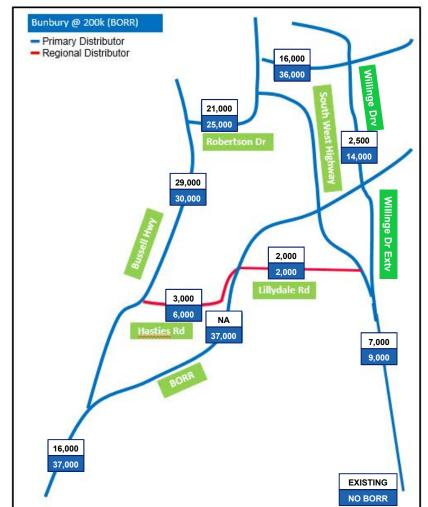
BUILDING OUR FUTURE

🗲 mainroads

BUNBURY OUTER RING ROAD | PLANNING AND DEVELOPMENT

¹²Approximate Daily Traffic Volumes -Bunbury regional population of 200,000





Australian Government

BUILDING OUR FUTURE

mainroads

BUNBURY OUTER RING ROAD | PLANNING AND DEVELOPMENT



BUILDING OUR FUTURE



BUNBURY OUTER RING ROAD | PLANNING AND DEVELOPMENT

Other Ongoing Work Includes

Drainage Strategy

- Material Sourcing Strategy
- Waterways Investigation
- Utility Consultation
- Freight Planning





BUILDING OUR FUTURE

ALIGNMENT – BORR North



BUILDING OUR FUTURE



BUNBURY OUTER RING ROAD | PLANNING AND DEVELOPMENT

BORR North Alignment – Study Sections

<u>Section 1</u>: Forrest Hwy to Collie River Crossing

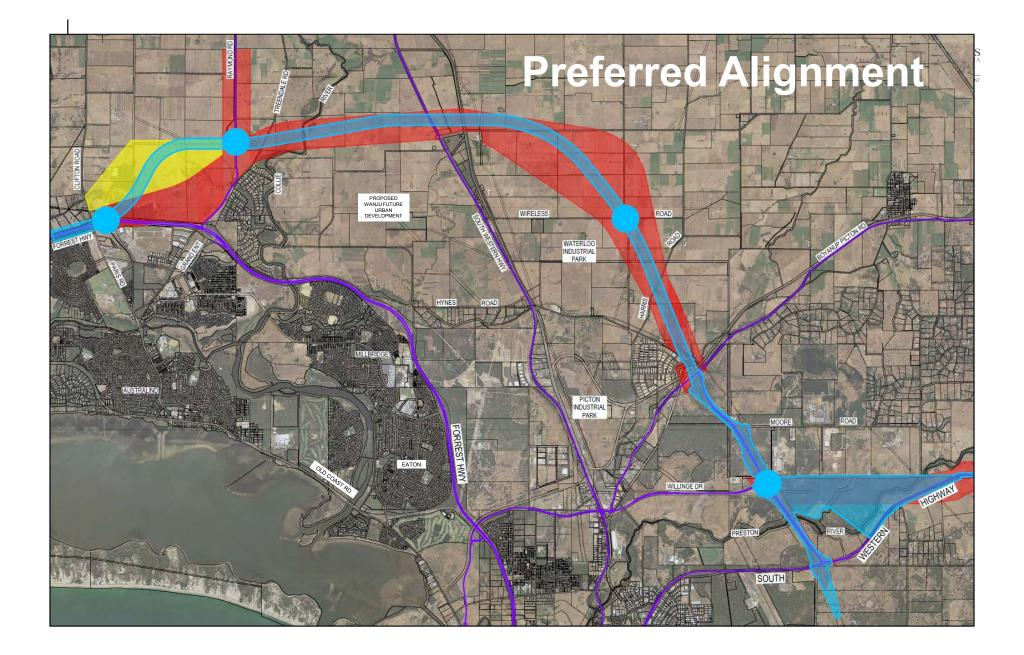
<u>Section 2</u>: Collie River Crossing to Rail Crossing (south of South Western Hwy) <u>Section 3</u>: Rail Crossing (south of South Western Hwy) to BORR Central





Selection Criteria

Environmental & Ecology	Community & Social	Local Economy	Network Efficiency & Safety	Engineering/ Project Cost
Native vegetation (area and	Land Acquisition (area)	Property access/	Road length (vehicle operating	Water Infrastructure (irrigation
fragmentation)		connectivity	costs and vehicle travel times)	and drainage)
Rare Flora Sites	Property severance	Resource Use (mining	Road capacity & LOS	Utilities
	(fragmentation)	tenements)		
Fauna habitat and TECs	Noise and Visual Amenity	Facilities development	Road Safety (construction and	Constructability (incl.
			operation)	connectivity to other sections)
Rare Fauna	Aboriginal Heritage			Whole of Life Cost
Wetlands (area)	Non-indigenous Heritage			
Waterways (crossing impact)				



Interchange Options Assessment Process

	IDENTIFY OPTIONS
Stage 1	SHORTLIST OPTIONS Review the options against fatal flaw criteria, including: Project objectives Engineering, environmental, social and economic constraints Options that do not meet the fatal flaw criteria are eliminated, leaving a shortlist of viable options
	DEVELOP ASSESSMENT CRITERIA The criteria cover the range of relevant issues, including technical, environmental, social and economic factors.
	WEIGHT ASSESSMENT CRITERIA Criteria are weighted by the project team in consultation with the Main Roads Project Advisors. The weightings at the overall criteria level are equal across all criteria.
Stage 2	ANALYSE OPTIONS Analyse each option against the assessment criteria, using data and information provided by the appropriate specialist members of the project team The analysis for some criteria is based on quantitative assessments, whilst others require a qualitative assessment undertaken through a workshop with the appropriate team members.
	MULTI-CRITERIA ANALYSIS The criteria weightings are overlaid over the analysis of the options using a multi-criteria analysis approach
Stage 3	RECOMMEND PREFERRED OPTION The Project Steering Committee reviews the outcomes and decides whether to endorse the preferred option for each interchange



mainroads

Typical Interchange Options











BORR Northern Interchange

- Key Objectives
 - Free flow access to Bunbury
 - Paris Road to be connected to Clifton Road
 - Not preclude the future Perth to Bunbury Fast Rail

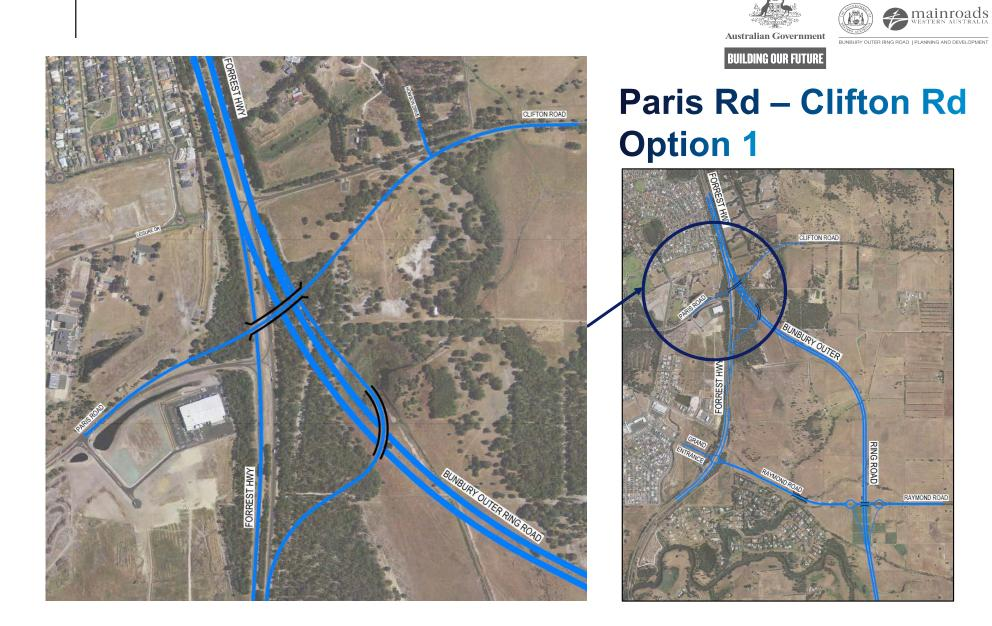
The interchange is treated as a split interchange between Paris Road/Clifton Road and Raymond Road





Some Considered Options









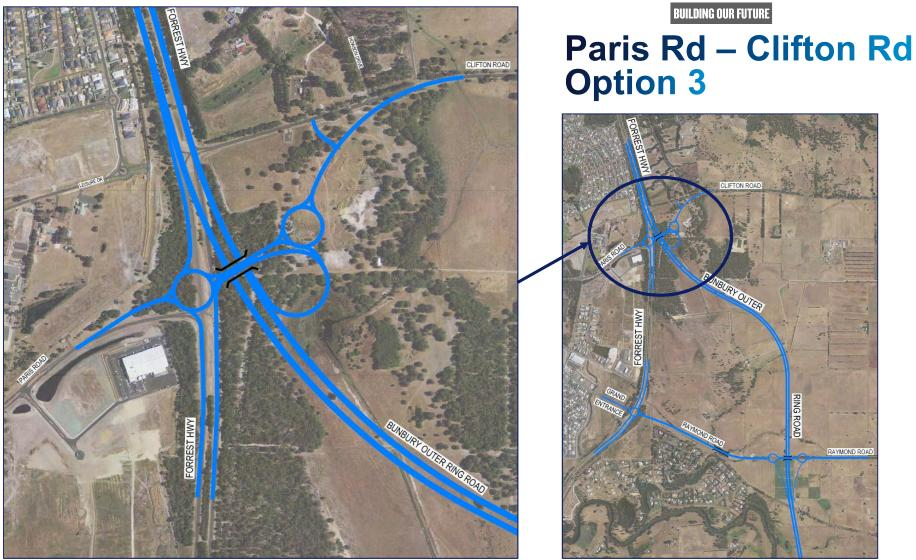


Paris Rd – Clifton Rd Option 2





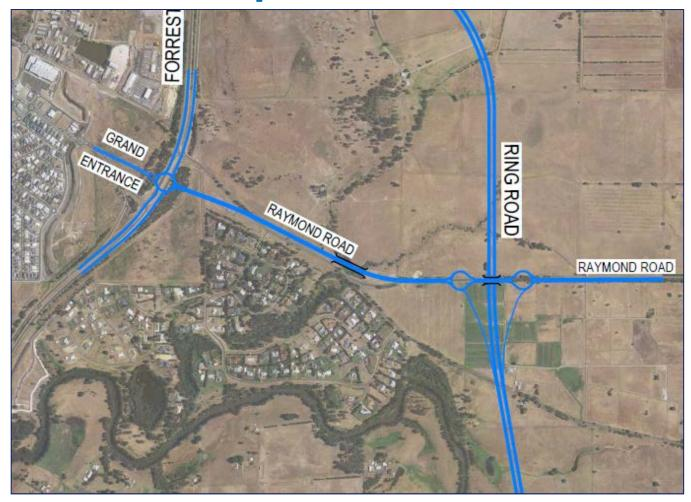




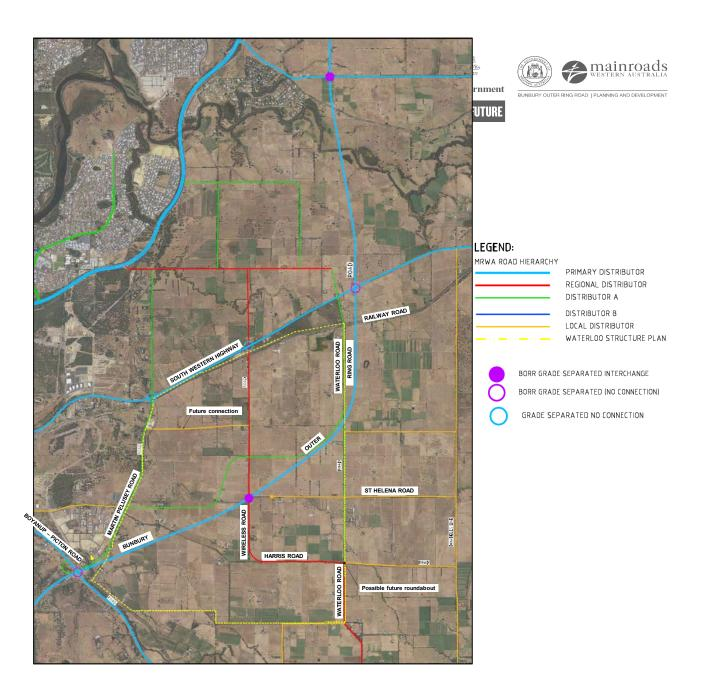




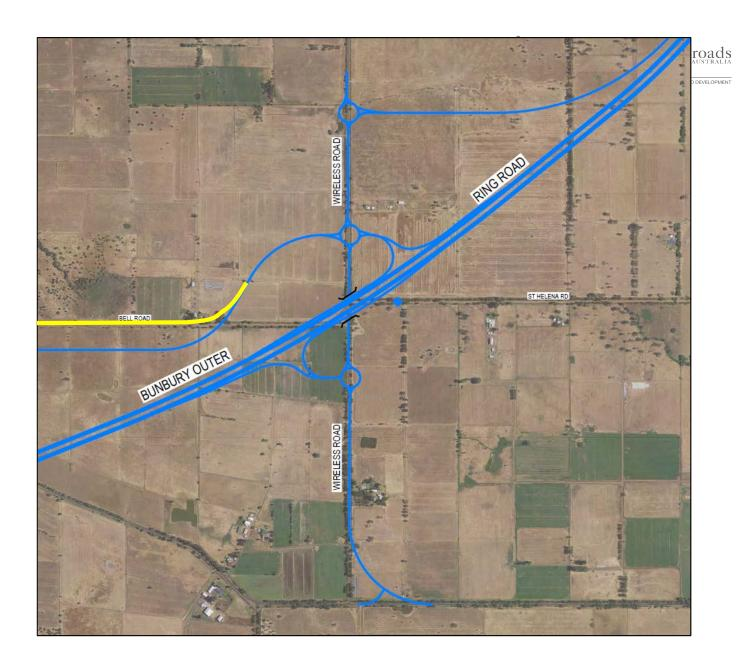
Raymond Road Option



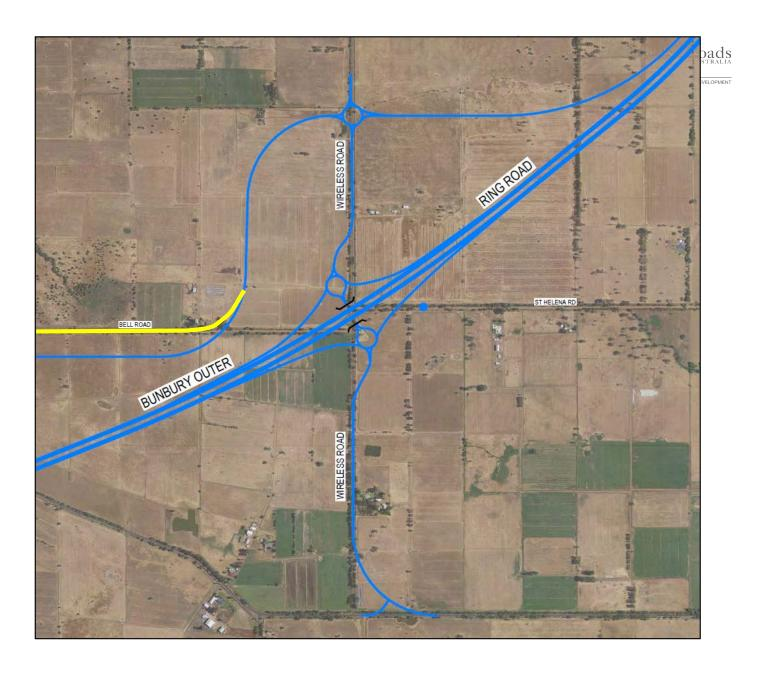
Waterloo Industrial Ultimate Network Connectivity



Waterloo Interchange Option 1



Waterloo Interchange Option 2



Waterloo Interchange Option 3







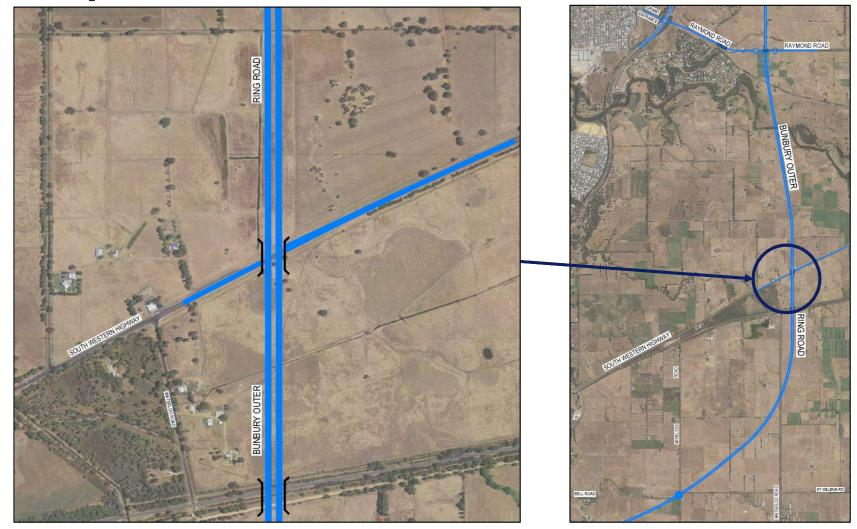
BUILDING OUR FUTURE

CONNECTIVITY – South Western Hwy (North)





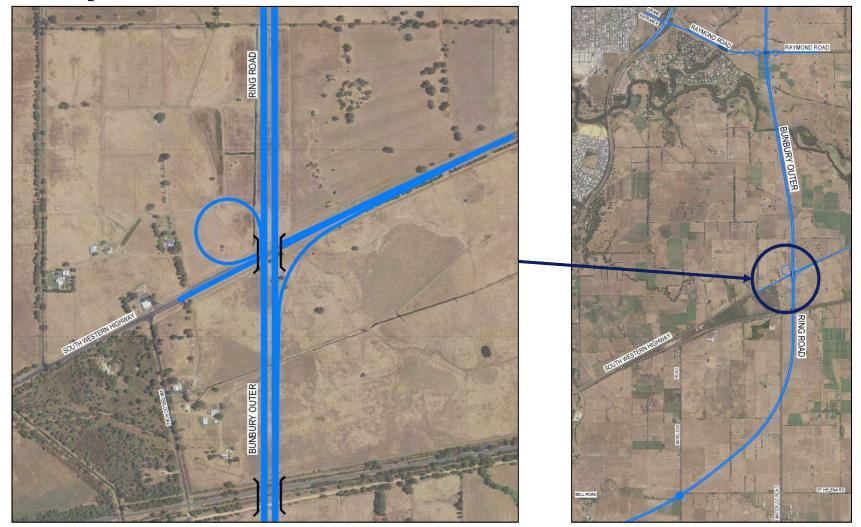
Option 1 – no connection







Option 2 – with connection







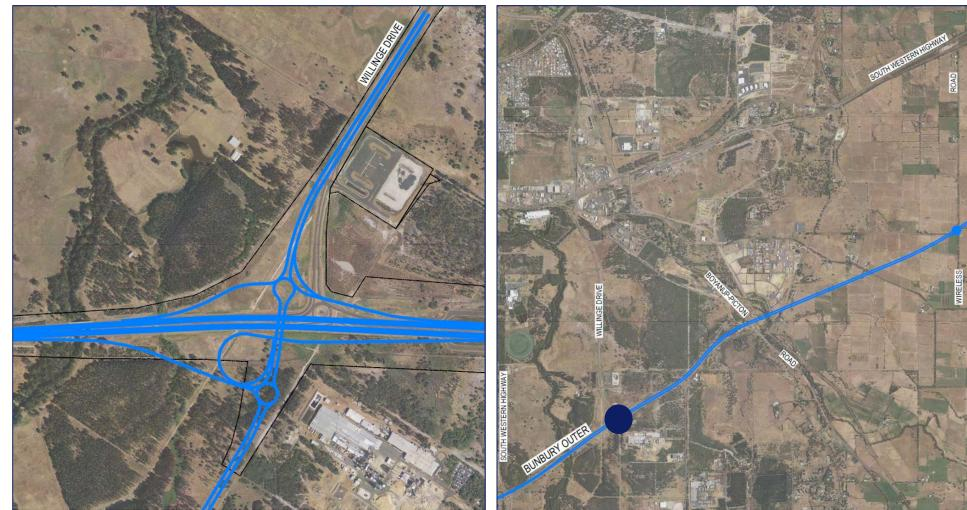
BUILDING OUR FUTURE

CONNECTIVITY – Willinge Drive Interchange





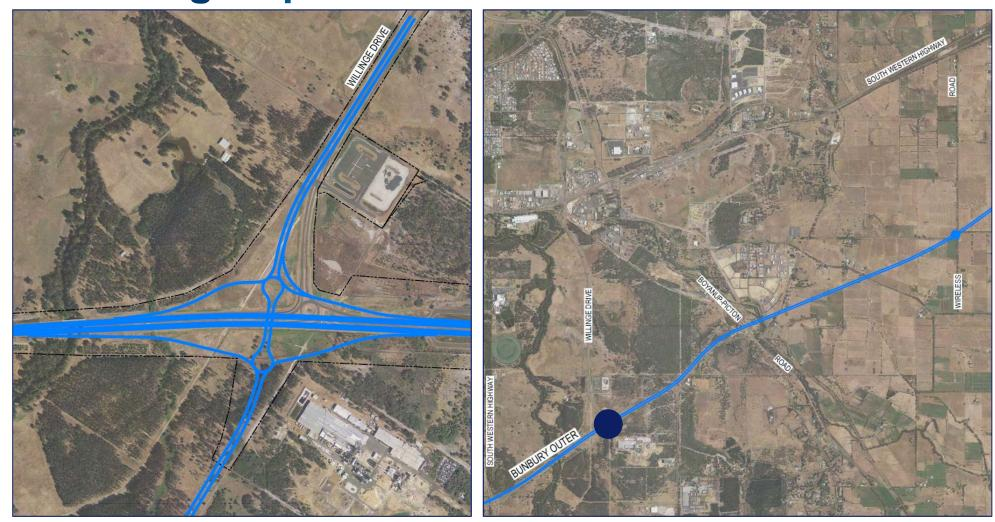
Willinge Option 1







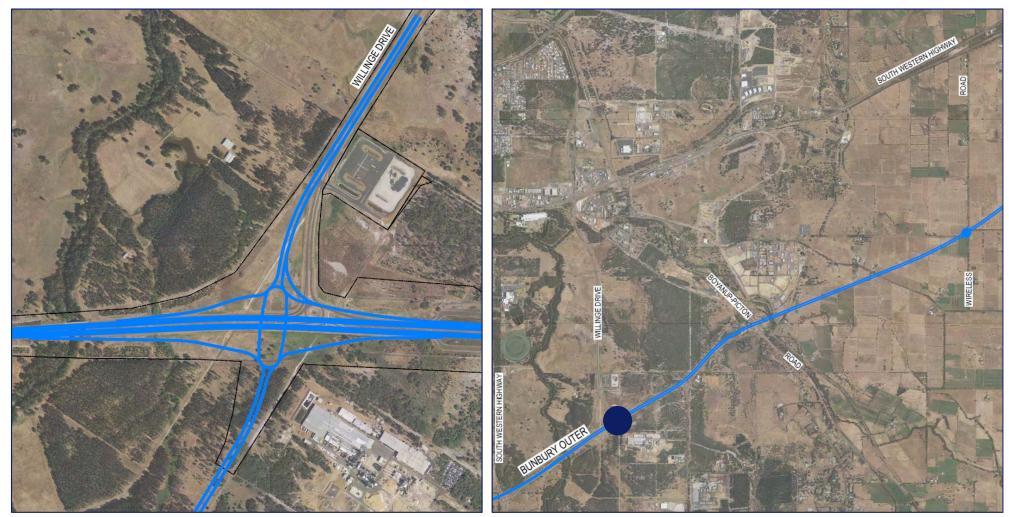
Willinge Option 2







Willinge Option 3







Willinge Drive Extension Options







BUNBURY OUTER RING ROAD | PLANNING AND DEVELOPMENT

BUILDING OUR FUTURE

CONNECTIVITY – South Western Hwy (South)





Option 2





CONNECTIVITY – Gelorup, Dalyellup, South Bunbury

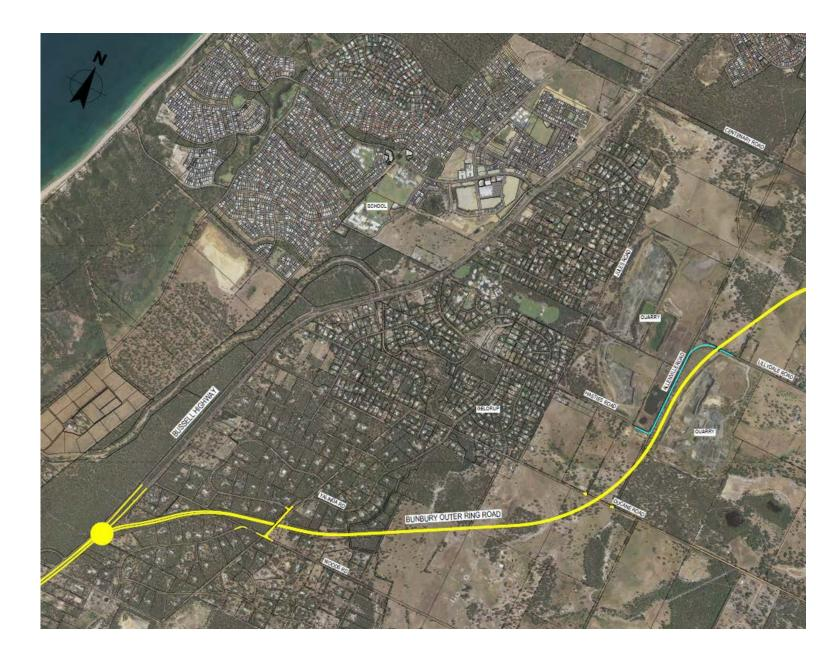
Hasties Road Option



Centenary Road Option



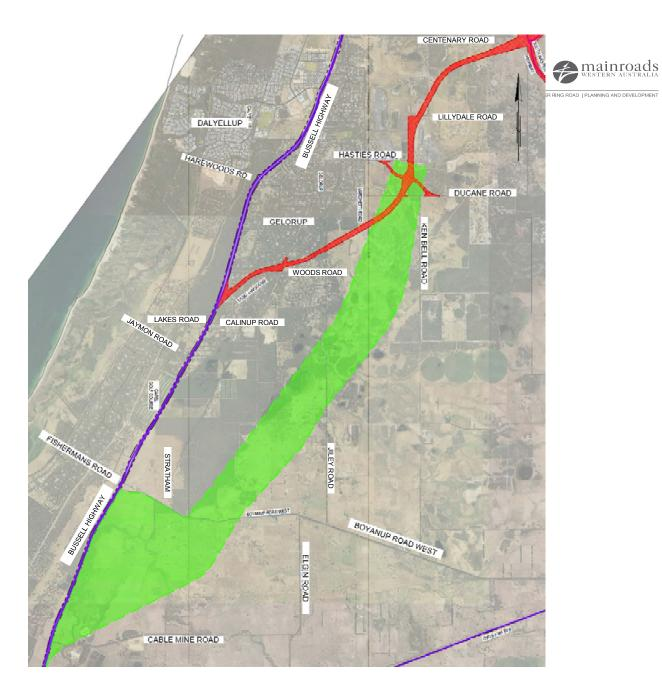
BORR & Bussell Highway Option





ALIGNMENT – BORR Southern Alternative Investigation Corridor

BORR South Existing and Alternative Corridors







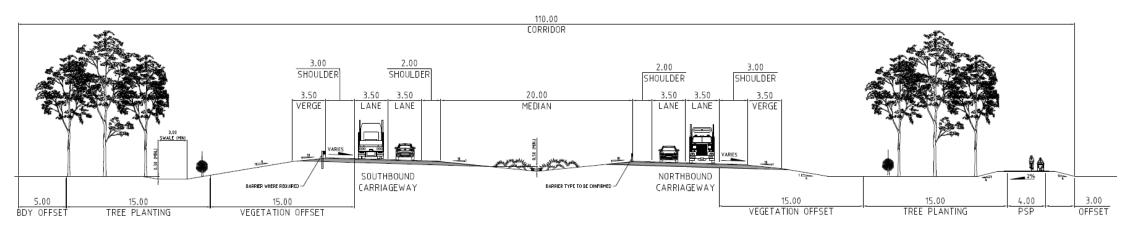
BUNBURY OUTER RING ROAD | PLANNING AND DEVELOPMENT

BUILDING OUR FUTURE

TYPICAL CROSS SECTION



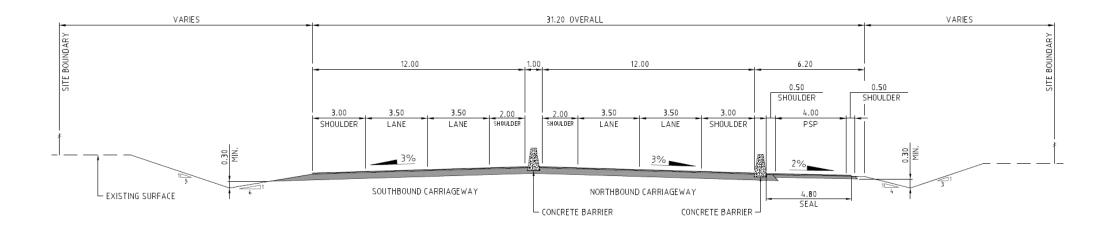
Typical Cross-Section







Typical Section - Constrained







BUNBURY OUTER RING ROAD | PLANNING AND DEVELOPMENT

BUILDING OUR FUTURE

QUESTIONS AND ANSWERS





Consultation – Recent Activity

- Initial contact for access for investigations.
- Initial landowner contact for southern alternative corridor assessment.
- Website updates.
- Reference Groups established:
 - Drainage Reference Group 1 August 2018
 - Community Reference Group (2 No.) 9 July 2018 & 10 July 2018
 - Meadow Landing Working Group 13 August 2018
 - Freight and Road User Group 22 August 2018
- Commenced initial discussions with:
 - South West Development Commission
 - Port of Bunbury
- Increased community interest and enquiries
- Briefings of local MP's
- Project Enabling Group Meeting 16 August 2018
- Local Govt Advisory Group meeting 16 August 2018
- Steering Committee meeting 23 August 2018



Consultation – Upcoming Activities

- Next round of established group meetings
- Project Newsletter October 2018
- Community Drop In Sessions October 2018
- Complete landowners contact for site investigations.



Media Clippings

Alternative southern route

Bunbury Mail, Bunbury WA by Emily Sharp General News - Page 3 - 382 words - ID 992296030 - Photo: No - Type 08 Aug 2018 News Item - Size: 238.00cm²

BUNBURY OUTER RING ROAD

MAIN Roads has confirmed it is investigating alternative alignments for the southern section of the Bunbury Outer Ring Road as part of the environmental approval process.

Main Roads spokesman Dean Roberts said the southern section corridor was established many years ago and had been in planning for a long time

"The Southern section through Gelorup runs through native habitat for the Western Ringtail Possum, Black Cockatoos and includes Banksia WA Premier Mark McGowan says the Federal Opposition said

"As of May 2018, the status of the Western Ringtail Possum was will pledge \$ 'vulnerable' to 'critically endangered' - the highest classification 31 Aug 2018 7:30AM • ABC Great Southern, Albany (07:30 News) before a species is declared extinct." Mr Roberts said as a result classification and other matters of environmental significance the hosted by Newsreader affects, Main Roads was expected to undertake additional invest the environmental referral process. WA Premier Mark McGowan says the Federal Opposition will pledge \$500m

"Any environmental referral must demonstrate that there are no towards Main Roads' Bunbury Outer Ring Road project. Gelorup resident alternatives with lesser environmental impact," he said.

"During 2018 and 2019 we will work with all key stakeholders to Brief: Main Roads - Radio & TV • ASR: AUD 84 • Duration: 0 mins 41 secs • issues and minimise potential impacts, including environmental, Indigenous and European, social and economic impacts." Shire Market: WA • Country: Australia • Item ID: X00075902134 Michael Southwell shared details of a confidential meeting betw

and the council about the potential alternative route via his Fact Interviewees: Jeff McDougall, Gelorup resident week

"I think the Main Roads team have handled this poorly and are treating the community, particularly the people in the Capel Shire with contempt," he said.

"They are deliberately turning a deaf ear to any calls for reconsideration of the Southern section route and are determined to build it through Gelorup.

"Consideration of the alternative on environmental grounds must be genuine and thorough, not 'designed to fail' as I fear it has been so far.

"I think the Capel Council, as a significant stakeholder, should take a position on the issue of the southern section route." Details of the potential alternative will be released following Main Roads' consultation with potentially directly affected landowners, which Mr Roberts described as a matter of priority.

Following that, the information will be released to the Community Reference Groups, established as part of the Bunbury Outer Ring Road project, and the wider community. The next round of Community Reference Group meetings are scheduled for September.

For more information visit mainroads.wa.gov.au.

Provided for client's internal research purposes only. May not be further copied, distributed, sold or published in any form without the prior consent of the copyright owner.

outh Western Times **Residents' voice will shape bypass** Roberts said. "As part of early pro-ject planning, Main Roads will review potential alternatives to

Gswtimes.com.au

and

Ø

000

South Western Times that residents hoped Planning Minister Rita Saf-floti and Main Roads WA would see SELORUP residents have was under way and "common sense". "A bypass should be a bypass, not pushed through suburbs," Mr ns over the highly-antici ated Bunbury Outer Ring Road "All the fee About 250 re ents attended a week's commu the various fort briefings which over the next li About 250 residents attended a meeting last week following grow-ing concerns the bypass road would go straight through subur-ban streets, resulting in an increase in traffic, noise and safety McDougall said. "We're hoping the Minister will we re-optimize the average of the set optimized with the set optimiz

Jeff McDougall is hopeful the proposed route can still be changed.

NEWS > SOUTH WESTERN TIMES

Kate Fielding | South Western Time

in Re

0

0

0

CBD Planning Forum

Bypass 'will help' improve Bunbury CBD

Bunbury

RIGHT LANE

Concerns over the long-awaited Bunbury Outer Ring Road were again voiced during last week's

With the focus now on attracting people into the CBD, several people raised questions about how

the planned road would help as opposed to directing more visitors away from Bunbury.

Centre

The Mest Anstralian

NEWS

IOME LATEST NEWS SPORT BUSINESS POLITICS OPINION LIFESTYLE ENTERTAINMENT

NEWS > SOUTH WESTERN TIMES

residents raise concerns over ring road









BUNBURY OUTER RING ROAD | PLANNING AND DEVELOPMENT

BUILDING OUR FUTURE

Alternative southern alignment for Bunbury Outer Ring Road investigated



Local News

Emity Sharp



Coopers **Tap Takeover** Welcome to Evedon Park Veddings - Restaurant Find out More

Bunbury resident is concerned the community doesn't understand the mplications of the proposed Bunbury Outer Ring Road project.

According to Main Roads, the Bunbury Outer Ring Road consists of three ections - the northern section between Forrest Highway and Boyanup cton Road, the central section (which was completed in May 2013 and











BUILDING OUR FUTURE



- Liaison personalised meetings
- Community Reference Groups
- Community information sessions
- Newsletters and electronic updates
- Project webpage
- Project information 138 138
- Surveys

https://Project.mainroads.wa.gov.au/home/regional/south/pages/bunbury.aspx





CRG member comment





Next Steps

Tammy Mitchell

58 Community Reference Group Process





BUNBURY OUTER BING BOAD I PLANNING AND DEVELOPMENT

Jul 2018 Aug 2018 Sep 2018 Oct 2018 Nov 2018 Dec 2018 Jan 2019 Feb 2019 Mar 2019 Apr 2019 May 2019 Jun 2019 Jul 2019 Aug 2019 Sep 2019 Oct 2019

