



**BUILDING OUR FUTURE** 

#### BUNBURY OUTER RING ROAD | PLANNING AND DEVELOPMENT

#### Bunbury Outer Ring Road Northern & Central Community Reference Group

#### 4 February 2019





BUNBURY OUTER RING ROAD | PLANNING AND DEVELOPMENT

**BUILDING OUR FUTURE** 

4:45	Arrival – light refreshments available from 4:45pm	
5.00	Welcome – meeting purpose and process	Linton Pike
	Previous Workshop Summary and actions arising	Linton Pike
	Project Update	Dominic Boyle
	Raymond Road	Chris Mitchell
	Land Use & Population	Hannah Ruprecht / Chris Mitchell
	Environmental Referral Update	Padraic Murphy / Neil McCarthy / Chris Mitchell
	Community and Stakeholder Engagement Update	Tammy Mitchell
	CRG member round table discussion	CRG members
	Next Steps	Dominic Boyle
8.00	Close	Linton Pike

Agenda



## Previous Workshop Summary and Actions Arising





**BUILDING OUR FUTURE** 



# **Project Update**

Dominic Boyle



#### UILDING OUR FUTURE

## **Project Update**

- Ultimate Design for BORR North and Central Complete
- Drainage Strategy Endorsed
- IA Submission
- Socio-Economic Assessment commenced
- Shire of Harvey Briefing





Australian Government BUNBURY OUTER RING ROAD | PLANNING AND DEVELOPMENT

**BUILDING OUR FUTURE** 

## **Project Programme**

	2018				2019				2020				2021				2022				2023			
	Q1	Q2	Q3	Q4	Q1	Q2	Q3	Q4	Q1	Q2	Q3	Q4	Q1	Q2	Q3	Q4	Q1	Q2	Q3	Q4	Q1	Q2	Q3	Q4
Community & Stakeholder Engagement																								
Northern & Central Section																								
Alignment Selection																						<u> </u>	<u> </u>	
Alignment Definition																						$\perp$		
Environmental Referral and Assessment							I	 														<u> </u>		
Land Acquisition																						1		
Section 18 Aboriginal Heritage Consent																					<b> </b>	<u> </u>	<u> </u>	<u> </u>
Southern Section																						+	+	<u> </u>
Alignment Selection																						<u> </u>		
Alignment Definition																						<u> </u>		
Environmental Referral and Assessment								1	-													<u> </u>		
Land Acquisition																						1		
Section 18 Aboriginal Heritage Consent																						<u> </u>		
Project Definition																					$\vdash$	+	<u> </u>	<u> </u>
Project Definition																								
Business Case																						1		
Delivery Procurement of Delivery Contract(s)																								
Detailed Design & Construction																	I							



# **Raymond Road**

Chris Mitchell



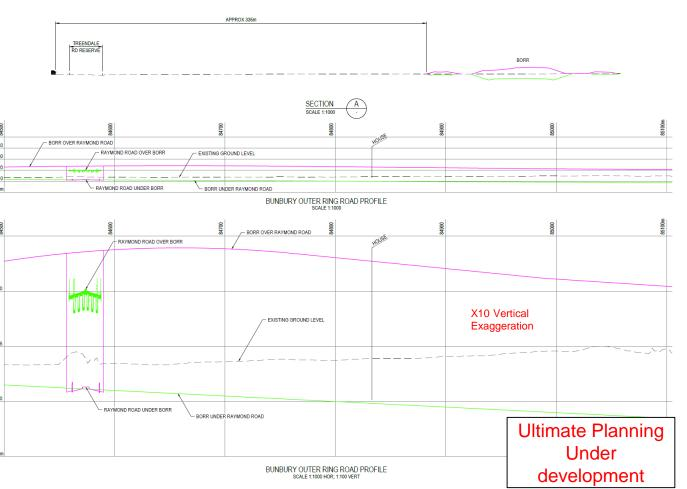


BUNBURY OUTER RING ROAD | PLANNING AND DEVELOPMENT

#### **BUILDING OUR FUTURE**

### Raymond Road/ BORR Interchange – BORR Profile









\_ \_ \_ \_ \_ \_ \_

BORR UNDER RAYMOND ROAD

Australian Government

RAYMOND

BUILDING OUR FUTURE

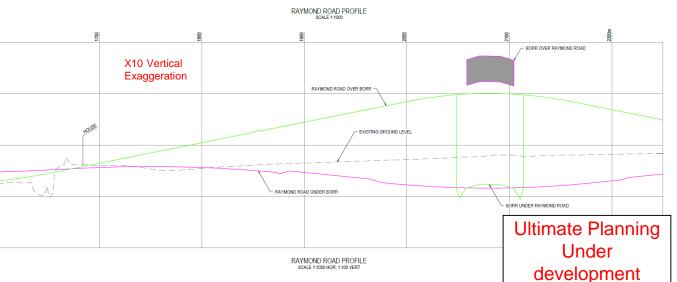
### Raymond Road/ BORR Interchange – Raymond Profile



RAYMOND ROAD UNDER BORR

APPROX 285m





Raymond Road – proposed access and daily turning volumes







**BUILDING OUR FUTURE** 

### Raymond Road design concept

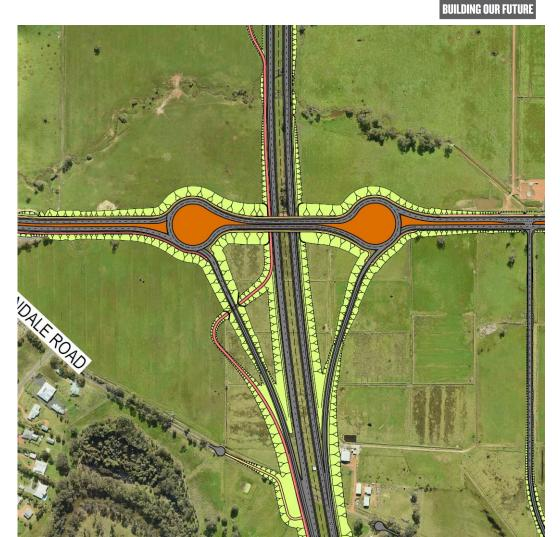






Australian Government BUNBURY OUTER RING ROAD | PLANNING AND DEVELOPMENT

Raymond Road – Dumbell Interchange







BUNBURY OUTER RING ROAD | PLANNING AND DEVELOPMENT

**BUILDING OUR FUTURE** 

Raymond Road – Treendale **Road East** 









**BUILDING OUR FUTURE** 

Raymond Road – Treendale Road West







BUNBURY OUTER RING ROAD | PLANNING AND DEVELOPMENT

**BUILDING OUR FUTURE** 

Raymond Road – Meadow Landing Accesses







BUNBURY OUTER BING ROAD | PLANNING AND DEVELOPMENT

**BUILDING OUR FUTURE** 



