



Map Projection: Transverse Mercator Horizontal Datum: GDA 1994 Grid: GDA 1994 Perth Coastal Grid 1994





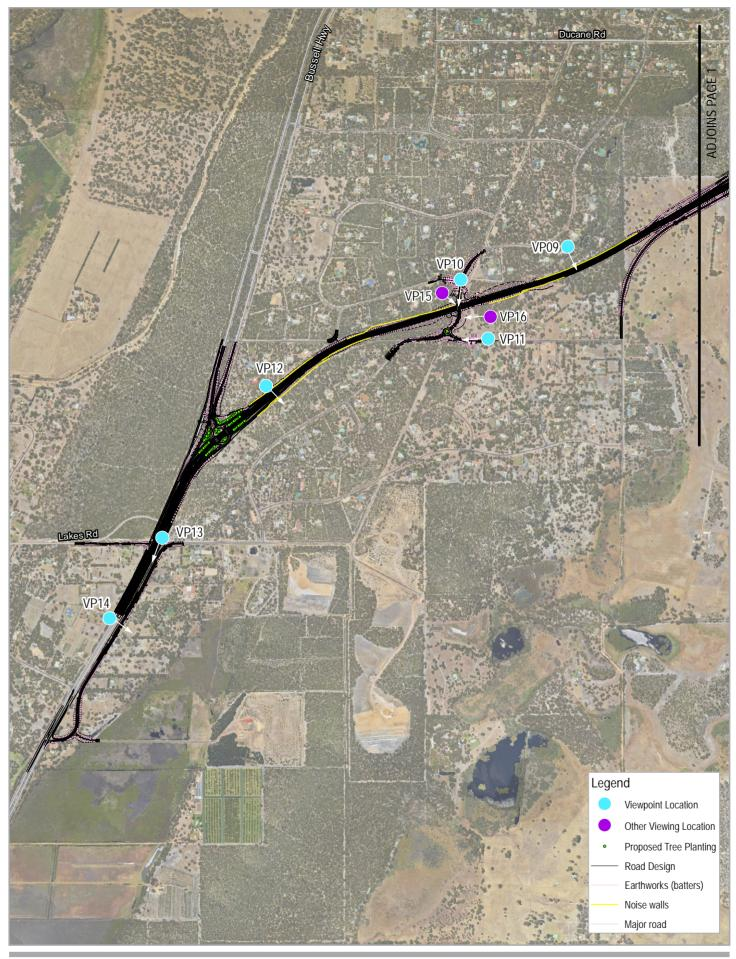


Main Roads Western Australia Bunbury Outer Ring Road

Viewpoint Locations

Project No. 61-37041 Revision No. 0 Date 06 Apr 2020

Page 1 of 2
APPENDIX A FIGURE 6





Map Projection: Transverse Mercator Horizontal Datum: GDA 1994 Grid: GDA 1994 Perth Coastal Grid 1994





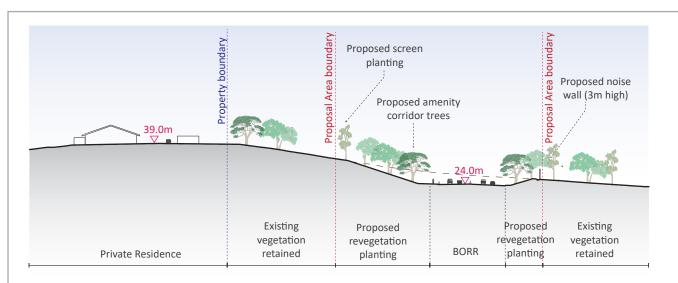


Main Roads Western Australia Bunbury Outer Ring Road

Viewpoint Locations

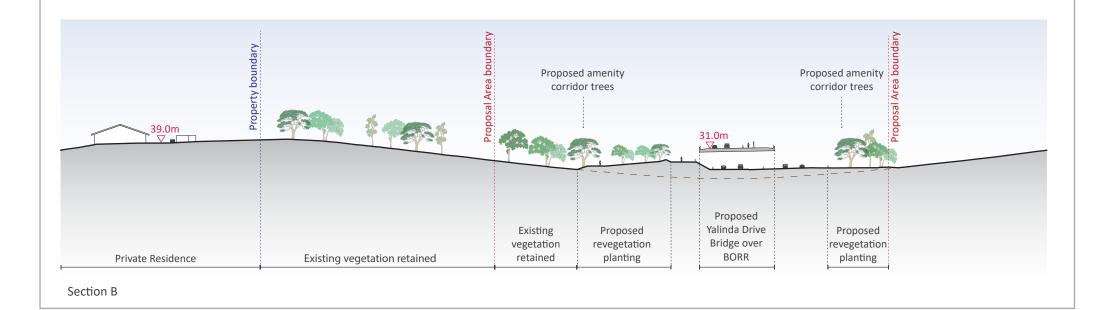
Project No. Revision No. 61-37041 n No. 0 Date 06 Apr 2020

Page 2 of 2
APPENDIX A FIGURE 6



Key Plan BUNBURY OFAUNAT BRIDGE No.1858

Section A











Main Roads Western Australia **Bunbury Outer Ring Road**

Date 06 April 2020



Photomontages





PROPOSED VIEW, YEAR 0









View Direction: 64.35°
Horizontal Field Of View: 80°
Camera Height: 1.6 m

Camera Type: Cannon EOS 6D Lens Type: 50 mm

Photograph Time & Date: 1:54 pm, Date o

Viewpoint Elevation: 32.0 m

Date of Photomontage: 9th March 2020

Issue: v01

Bussell Highway Gelorup

374291.270,13695072.139 (GDA 1994 MGA Zone 50)

Location:

Coordinates:

Bunbury Outer Ring Road, Southern Section Main Roads











View Direction: 64.35°
Horizontal Field Of View: 80°
Camera Height: 1.6 m
Camera Type: Camera For

Camera Height: 1.6 m

Camera Type: Cannon EOS 6D

Lens Type: 50 mm

Photograph Time & Date: 1:54 pm, Date o
30th January 2020 Issue:

Coordinates: 374291.270,13695072.139

Location:

(GDA 1994 MGA Zone 50)

Viewpoint Elevation: 32.0 m

Date of Photomontage: 9th March 2020

v01

Bussell Highway Gelorup

Bunbury Outer Ring Road, Southern Section Main Roads





PROPOSED VIEW, YEAR 0









179.83° View Direction: Horizontal Field Of View: 80° Camera Height: 1.6 m Camera Type:

Cannon EOS 6D Lens Type: 50 mm Photograph Time & Date: 2:53 pm,

30th January 2020 Issue:

Location: Lillydale Road North Boyanup

376216.252, 1369508.407 Coordinates:

v01

Bunbury Outer Ring Road, Southern Section Main Roads (GDA 1994 MGA Zone 50)

Viewpoint Elevation: 22.6 m Date of Photomontage: 9th March 2020











View Direction:179.83°Horizontal Field Of View:80°Camera Height:1.6 mCamera Type:Cannon EOS 6D

Camera Type: Cannon E Lens Type: 50 mm

Photograph Time & Date: 2:53 pm, Date o 30th January 2020 Issue:

Location: Lillydale Road North Boyanup

Coordinates: 376216.252, 1369508.407

v01

376216.252, 1369508.407 (GDA 1994 MGA Zone 50)

Viewpoint Elevation: 22.6 m View Date of Photomontage: 9th March 2020

Bunbury Outer Ring Road, Southern Section Main Roads





PROPOSED VIEW, YEAR 0









View Direction:264.19°Horizontal Field Of View:80°Camera Height:1.6 mCamera Type:Cannon EOS 6D

Lens Type: 50 mm

Photograph Time & Date: 9:15 am,

& Date: 9:15 am, Date o 29th January 2020 Issue:

Location: Woods Road Gelorup

Coordinates: 372896.888, 13699854.999

(GDA 1994 MGA Zone 50)

Viewpoint Elevation: 11.7 m

Date of Photomontage: 9th March 2020

Issue: v01

Bunbury Outer Ring Road, Southern Section Main Roads











264.19° View Direction: Horizontal Field Of View: 80° Camera Height: 1.6 m Camera Type:

Cannon EOS 6D 50 mm Lens Type:

Photograph Time & Date: 9:15 am, 29th January 2020 Issue:

Location: Woods Road Gelorup

Coordinates: 372896.888, 13699854.999

(GDA 1994 MGA Zone 50)

Viewpoint Elevation: 11.7 m Date of Photomontage: 9th March 2020 v01

Bunbury Outer Ring Road, Southern Section Main Roads





PROPOSED VIEW, YEAR 0









View Direction: 122.67°
Horizontal Field Of View: 80°
Camera Height: 1.6 m

Camera Type: Cannon EOS 6D
Lens Type: 50 mm

Lens Type: 50 mm
Photograph Time & Date: 12:56 pm,

50 mm Viewpoint Elevation: 24.9 m
12:56 pm, Date of Photomontage: 9th March 2020
29th January 2020 Issue: v01

Woods Road Gelorup

371728.980, 13700115.947 (GDA 1994 MGA Zone 50)

Location:

Coordinates:

Bunbury Outer Ring Road, Southern Section Main Roads











122.670 View Direction: Horizontal Field Of View: 80° Camera Height: 1.6 m Camera Type:

Cannon EOS 6D Lens Type: 50 mm Photograph Time & Date: 12:56 pm,

29th January 2020 Issue:

Location:

371728.980, 13700115.947 Coordinates:

(GDA 1994 MGA Zone 50)

Woods Road Gelorup

Viewpoint Elevation: 24.9 m Date of Photomontage: 9th March 2020

v01

Bunbury Outer Ring Road, Southern Section Main Roads

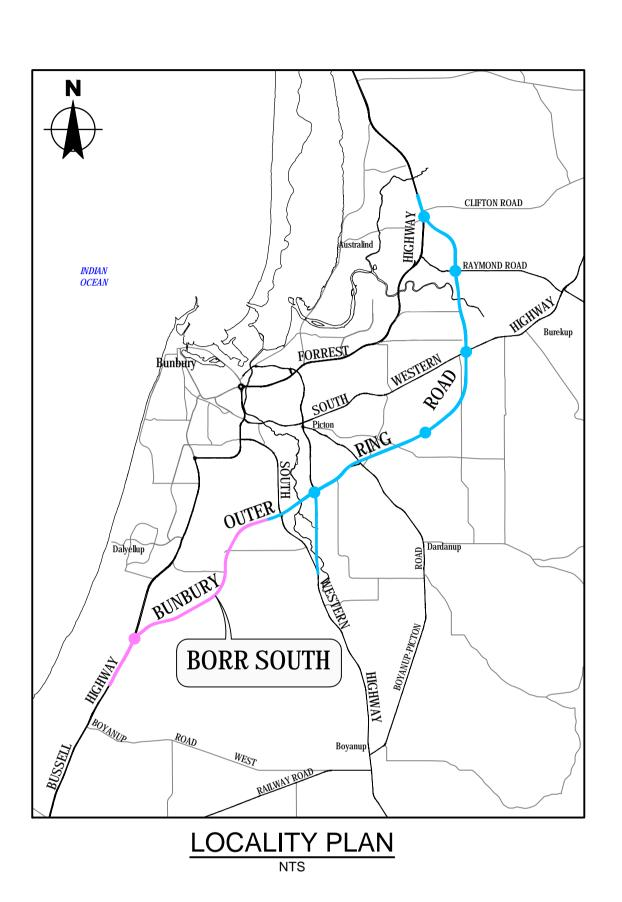


Landscape Concept Design Drawings

BUNBURY OUTER RING ROAD (H058)

CENTENARY ROAD TO BOYANUP ROAD WEST BORR SOUTH LANDSCAPE CONCEPT DESIGN

CITY OF BUNBURY AND SHIRE OF CAPEL



GENERAL

MRWA DRG No. DRAWING TITLE BORR-02-DG-LA-0001 LOCALITY PLAN & DRAWING INDEX - SHEET 1

LANDSCAPE PLANS

BORR-02-DG-LA-0100 LANDSCAPE - KEY PLAN BORR-02-DG-LA-0101 LANDSCAPE - SHEET 1 BORR-02-DG-LA-0102 LANDSCAPE - SHEET 2 BORR-02-DG-LA-0103 LANDSCAPE - SHEET 3 BORR-02-DG-LA-0104 LANDSCAPE - SHEET 4 LANDSCAPE - SHEET 5 BORR-02-DG-LA-0105 BORR-02-DG-LA-0106 LANDSCAPE - SHEET 6 BORR-02-DG-LA-0107 LANDSCAPE - SHEET 7 BORR-02-DG-LA-0108 LANDSCAPE - SHEET 8 BORR-02-DG-LA-0109 LANDSCAPE - SHEET 9 BORR-02-DG-LA-0121 LANDSCAPE - SHEET 21 BORR-02-DG-LA-0122 LANDSCAPE - SHEET 22

INTERCHANGE PLANS

LANDSCAPE - INTERCHANGE - BORR / CENTENARY RD BORR-02-DG-LA-0201 BORR-02-DG-LA-0202 LANDSCAPE - INTERCHANGE - BORR / BUSSELL HWY

CROSS SECTIONS

BORR-02-DG-LA-0301 LANDSCAPE - CROSS SECTION - SHEET 1 BORR-02-DG-LA-0302 LANDSCAPE - CROSS SECTION - SHEET 2 BORR-02-DG-LA-0303 LANDSCAPE - CROSS SECTION - SHEET 3 BORR-02-DG-LA-0304 LANDSCAPE - CROSS SECTION - SHEET 4

| AMENDMENTS | | | |
|------------|-------------------|-----------------|--|
| No. | DESCRIPTION | APPROVED & DATE | |
| Α | ISSUED FOR REVIEW | P.M. 19-12-19 | |
| В | ISSUED FOR REVIEW | C.M. 21-02-20 | |
| С | ISSUED FOR USE | C.M. 12-03-20 | |
| | | | |
| | | | |
| | | | |
| | | | |
| | | | |

NOTES

METADATA

GROUND SURVEY STANDARD: 67-08-043 **VARIOUS** DATE OF CAPTURE: MAPPING SURVEY STANDARD: 67-08-044 DATE OF CAPTURE: **VARIOUS** MAIN ROADS PROJECT ZONE: PCG94 HEIGHT DATUM:



DRAWING NUMBER BORR-02-DG-LA-0001 REV C DESIGNED / DRAWN M.D / J.T





PLANNING AND TECHNICAL SERVICES DIRECTORATE ROAD AND TRAFFIC ENGINEERING BRANCH WATERLOO CRESCENT East Perth 6004 Fax (08) 9323 4430

Telephone (08) 9323 4111

MRWA FILE NUMBER

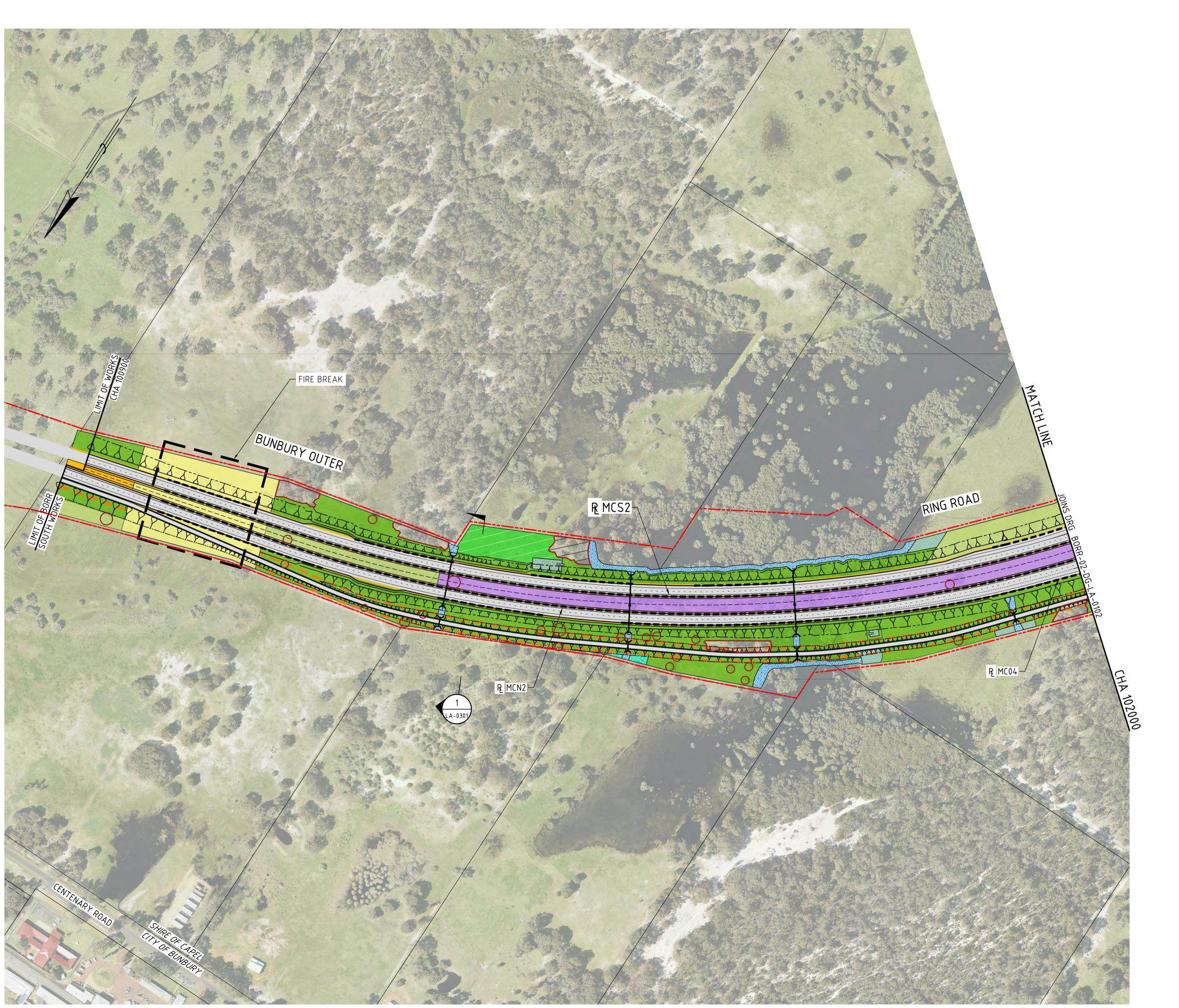
APPROVED (MRWA)

BORR SOUTH PROJECT CASE BUNBURY OUTER RING ROAD (H058) SOUTH WEST HWY (SOUTH) TO JAYMON ROAD LOCALITY PLAN & DRAWING INDEX

LOCAL AUTHORITY CITY OF BUNBURY, SHIRE OF CAPEL

BORR-02-DG-LA-0001





| AMENDMENTS | | |
|------------|-------------------|-----------------|
| No. | DESCRIPTION | APPROVED & DATE |
| Α | ISSUED FOR REVIEW | P.M. 19-12-19 |
| В | ISSUED FOR REVIEW | C.M. 21-02-20 |
| С | ISSUED FOR USE | C.M. 12-03-20 |
| | | |
| | | |
| | | |
| | | |

NOTES

DRAWING TO BE READ IN CONJUNCTION TO URBAN AND LANDSCAPE DESIGN FRAMEWORK.

ALL DIMENSIONS AND LEVELS ARE IN METRES UNLESS NOTED OTHERWISE.

— - - — SITE BOUNDARY CADASTRAL BOUNDARY NOISE WALL

> BARRIER (REFER TO CIVIL DRAWINGS FOR TYPES) INDICATIVE FAUNA CROSSING

LEGEND

EXISTING VEGETATION TO BE RETAINED GRAVEL

HARDSCAPE FEATURE HARDSCAPE

PROPOSED TREES AMENITY CORRIDOR - TREES

SCREENING PLANTING DRY GRASS

FEATURE PLANTING MEDIAN / AMENITY PLANTING

PARKLAND PLANTING DENSE PARKLAND PLANTING

PARKLAND - RIPARIAN REVEGETATION PLANTING REVEGETATION - RIPARIAN

RIPARIAN PLANTING DRAINAGE/ SWALE PLANTING

> RIP & REHAB PLANTING LEGACY PLANTING - REVEGE EXISTING VEGETATION TO

BE RETAINED & INFILLED

METADATA

GROUND SURVEY STANDARD: 67-08-043 **VARIOUS** DATE OF CAPTURE: MAPPING SURVEY STANDARD: 67-08-044 DATE OF CAPTURE: **VARIOUS** MAIN ROADS PROJECT ZONE: PCG94

HEIGHT DATUM:



DRAWING NUMBER BORR-02-DG-LA-0101 REV C DESIGNED / DRAWN M.D / J.T





ROAD AND TRAFFIC ENGINEERING BRANCH WATERLOO CRESCENT Telephone (08) 9323 4111 East Perth 6004 Fax (08) 9323 4430

MRWA FILE NUMBER

APPROVED (MRWA)

BORR SOUTH PROJECT CASE BUNBURY OUTER RING ROAD (H058)

SOUTH WEST HWY (SOUTH) TO JAYMON ROAD LANDSCAPE

SHEET 1

LOCAL AUTHORITY SHIRE OF CAPEL DRAWING NUMBER

BORR-02-DG-LA-0101