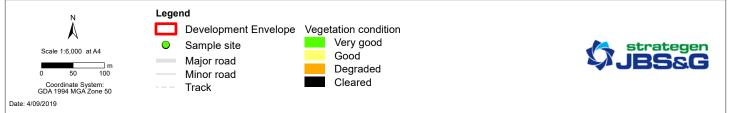


Figure 7: Vegetation condition

Page 1 of 4



W:\Strategen\GIS\Consult\2019\MRO\MRO19058\01_GIS_documents\ArcMap_documents\MRO19058_G008_RevA.mxd

W:StrategeniclistConsult2U19MRC019U58U1_cits_occuments\(\text{MRO19U58U6}\)_cocuments\(\text{Mrox}\) accomments\(\text{Mrox}\) accomments\(\text{Mrox}\) accomments\(\text{Mrox}\) accomments\(\text{Mrox}\) accomments\(\text{Mrox}\) accomments\(\text{Mrox}\) and cannot accept liability accuracy, reliability of any kind (whether in contract, tort or otherwise) for any expenses, losses, damages and/or costs (including indirect or consequential damage) which are or may be incurred by any party as a result of the map being inaccurate, incomplete or unsuitable in any way and for any reason.

Service Layer Credits:\(\text{Nearmap Imagery flown 05/2019}\). Client: Main Roads. Site data 4/2019. Created by: cthatcher

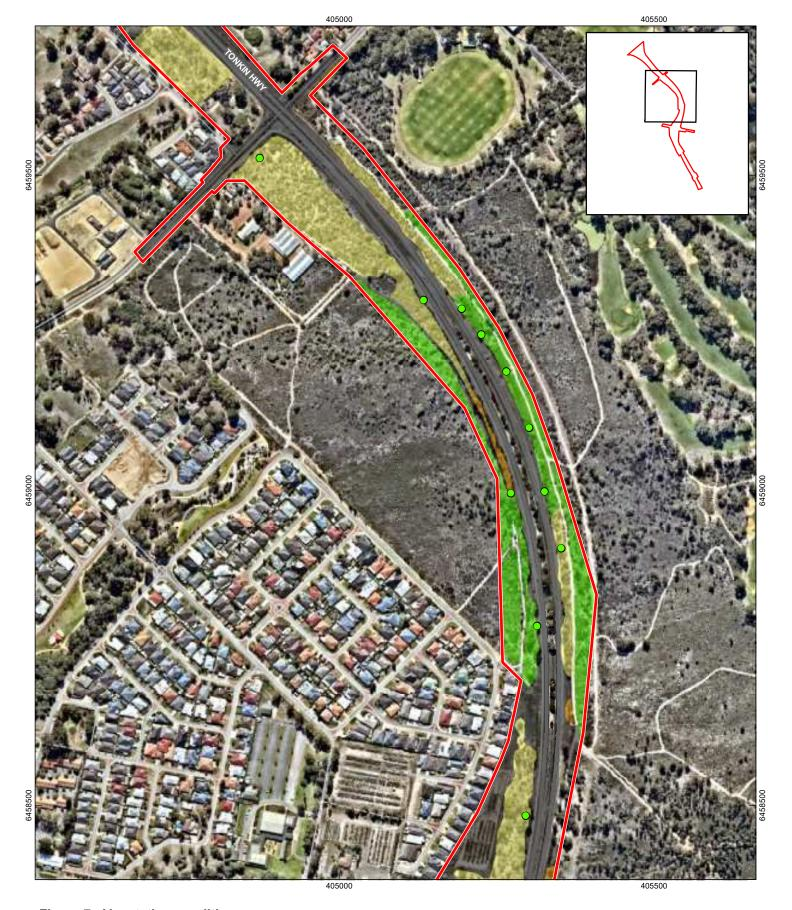



Figure 7: Vegetation condition

Page 2 of 4



W:\Strategen\GIS\Consult\2019\MRO\MRO\19058\01_GIS_documents\ArcMap_documents\MRO\19058_G008_RevA.mxd

@2019. Whilst every care has been taken to prepare this map, Strategen JBS&G & Main Roads makes no representations or warranties about its accuracy, reliability, completeness or suitability for any particular purpose and cannot accept liability and responsibility of any kind (whether in contract, tort or otherwise) for any expenses, losses, damages and/or costs (including indirect or consequential damage) which are or may be incurred by any party as a result of the map being inaccurate, incomplete or unsuitable in any way and for any reason.

Service Layer Credits:\text{Nearmap Imagery flown 05/2019}. Client: Main Roads. Site data 4/2019. Created by: cthatcher

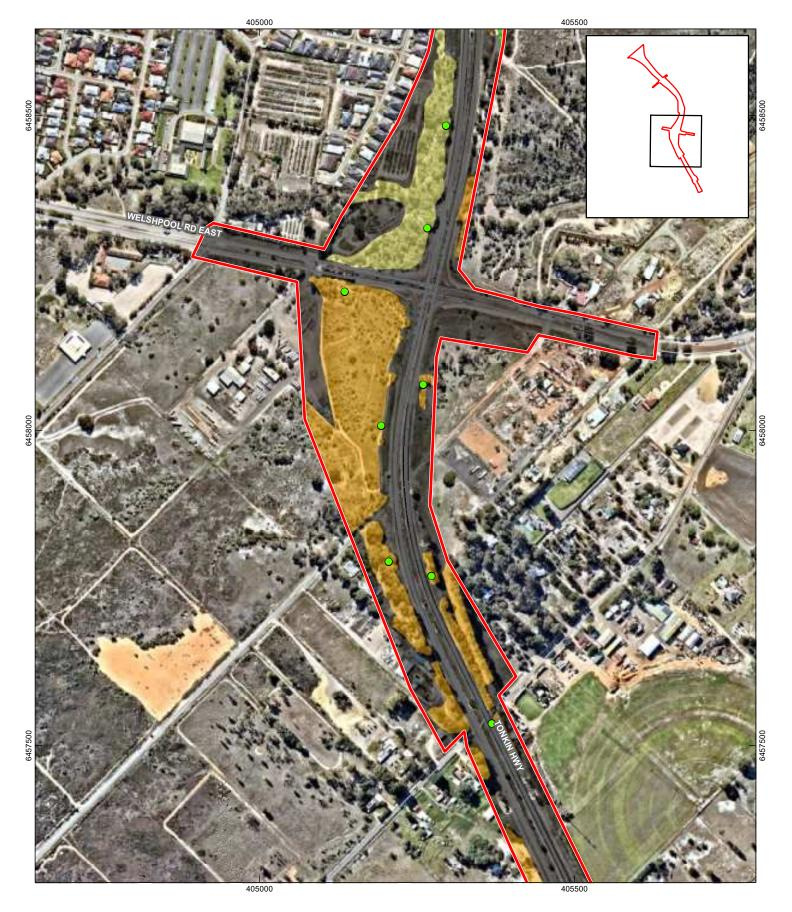
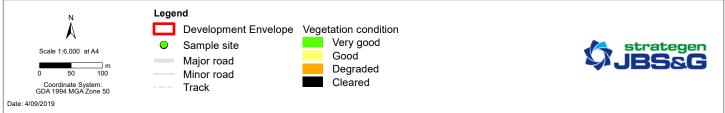


Figure 7: Vegetation condition

Page 3 of 4



W:\Strategen\GIS\Consult\2019\MRO\MRO19058\01_GIS_documents\ArcMap_documents\MRO19058_G008_RevA.mxd

W:StrategeniclistConsult2U19MRC019U58U1_cits_occuments\(\text{MRO19U58U6}\)_cocuments\(\text{Mrox}\) accomments\(\text{Mrox}\) accomments\(\text{Mrox}\) accomments\(\text{Mrox}\) accomments\(\text{Mrox}\) accomments\(\text{Mrox}\) accomments\(\text{Mrox}\) and cannot accept liability accuracy, reliability of any kind (whether in contract, tort or otherwise) for any expenses, losses, damages and/or costs (including indirect or consequential damage) which are or may be incurred by any party as a result of the map being inaccurate, incomplete or unsuitable in any way and for any reason.

Service Layer Credits:\(\text{Nearmap Imagery flown 05/2019}\). Client: Main Roads. Site data 4/2019. Created by: cthatcher

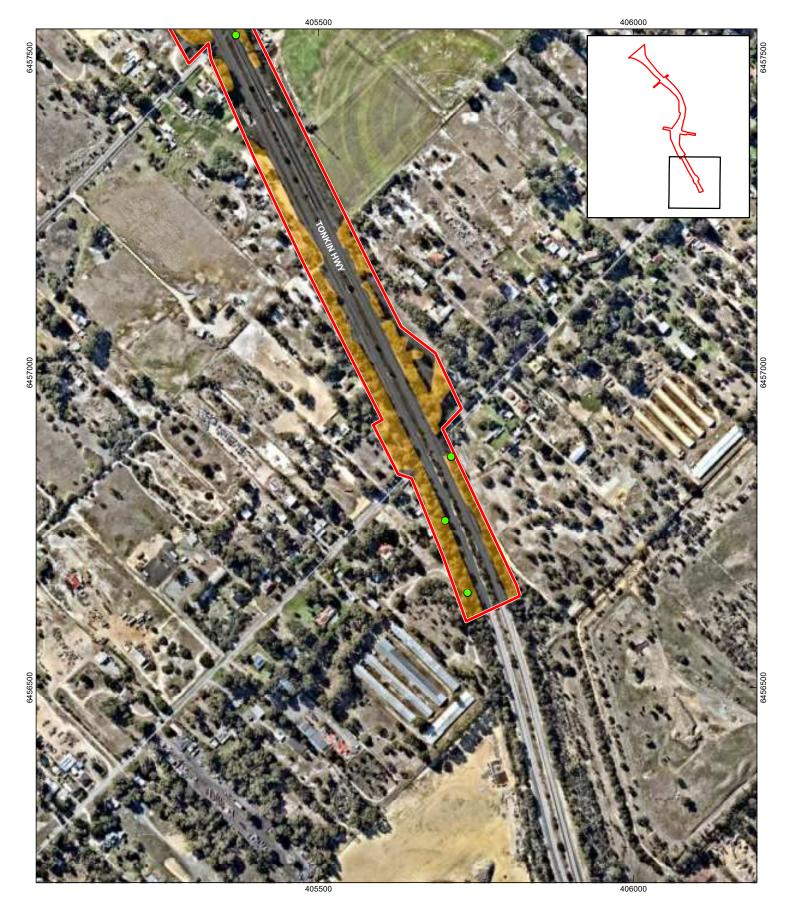


Figure 7: Vegetation condition

Page 4 of 4



W:\Strategen\GIS\Consult\2019\MRO\MRO\19058\01_GIS_documents\ArcMap_documents\MRO\19058_G008_RevA.mxd

@2019. Whilst every care has been taken to prepare this map, Strategen JBS&G & Main Roads makes no representations or warranties about its accuracy, reliability, completeness or suitability for any particular purpose and cannot accept liability and responsibility of any kind (whether in contract, tort or otherwise) for any expenses, losses, damages and/or costs (including indirect or consequential damage) which are or may be incurred by any party as a result of the map being inaccurate, incomplete or unsuitable in any way and for any reason.

Service Layer Credits:\text{Nearmap Imagery flown 05/2019}. Client: Main Roads. Site data 4/2019. Created by: cthatcher