

Figure 2: Threatened and priority ecological communities and flora

Page 1 of 4



L
W:\Strategen\GIS\Consult\2019\MRO\MRO19058\01_GIS_documents\ArcMap_documents\MRO19058_G023_RevA.mxd

© 2019. Whilst every care has been taken to prepare this map, Strategen JBS&G & Main Roads makes no representations or warranties about its accuracy, reliability, completeness or suitability for any particular purpose and cannot accept liability and responsibility of any kind (whether in contract, tort or otherwise) for any expenses, losses, damages and/or costs (including indirect or consequential damage) which are or may be incurred by any party as a result of the map being inaccurate, incomplete or unsuitable in any way and for any reason.

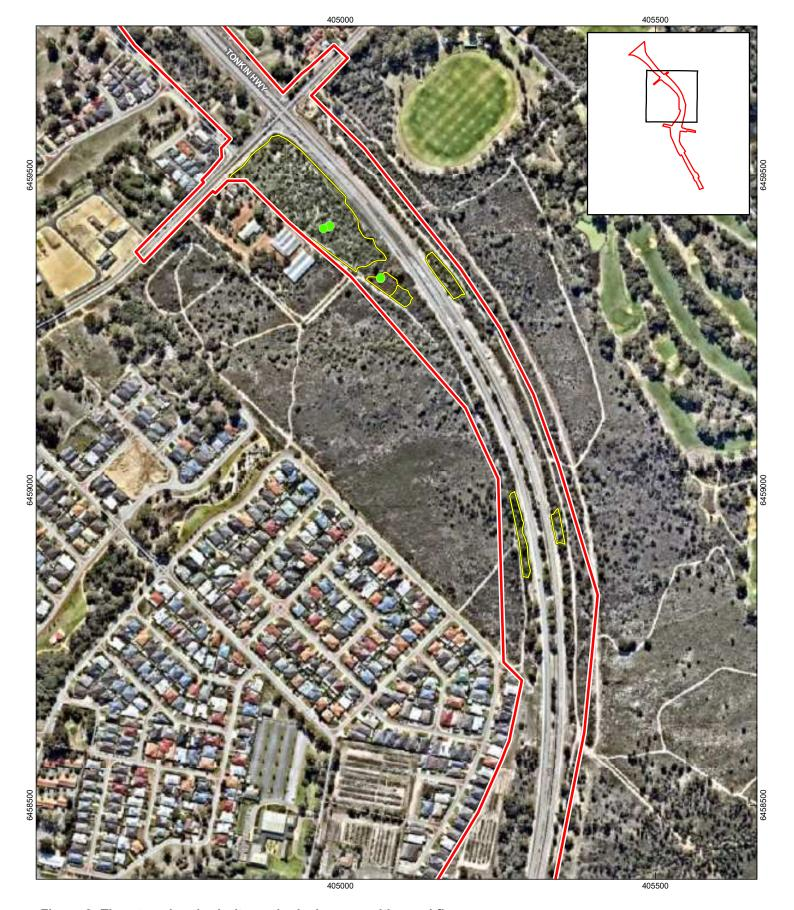


Figure 2: Threatened and priority ecological communities and flora

Page 2 of 4



© 2019. Whilst every care has been taken to prepare this map, Strategen JBS&G & Main Kodos mal Banksiae Banksia

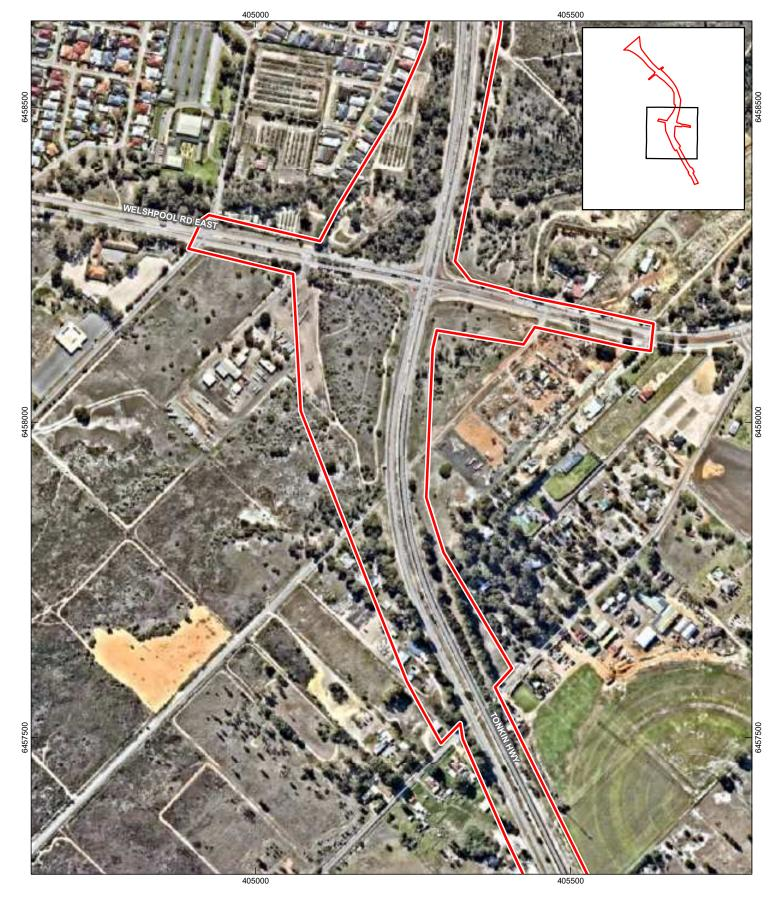


Figure 2: Threatened and priority ecological communities and flora

Page 3 of 4



L
W:\Strategen\GIS\Consult\2019\MRO\MRO19058\01_GIS_documents\ArcMap_documents\MRO19058_G023_RevA.mxd

© 2019. Whilst every care has been taken to prepare this map, Strategen JBS&G & Main Roads makes no representations or warranties about its accuracy, reliability, completeness or suitability for any particular purpose and cannot accept liability and responsibility of any kind (whether in contract, tort or otherwise) for any expenses, losses, damages and/or costs (including indirect or consequential damage) which are or may be incurred by any party as a result of the map being inaccurate, incomplete or unsuitable in any way and for any reason.

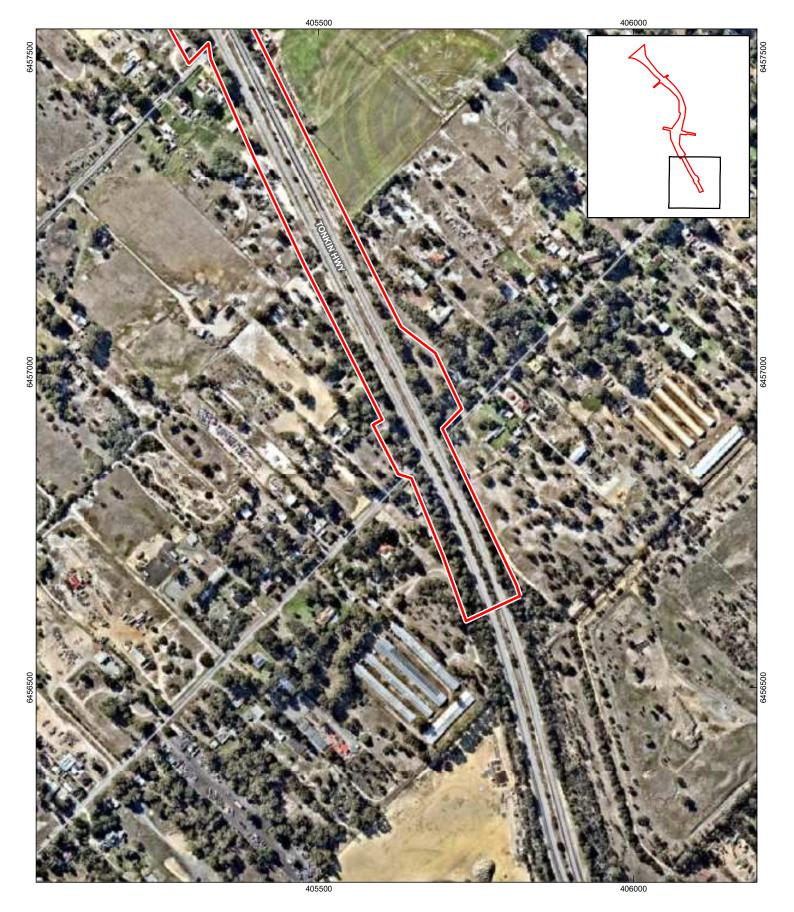


Figure 2: Threatened and priority ecological communities and flora

Page 4 of 4



L
W:\Strategen\GIS\Consult\2019\MRO\MRO19058\01_GIS_documents\ArcMap_documents\MRO19058_G023_RevA.mxd

© 2019. Whilst every care has been taken to prepare this map, Strategen JBS&G & Main Roads makes no representations or warranties about its accuracy, reliability, completeness or suitability for any particular purpose and cannot accept liability and responsibility of any kind (whether in contract, tort or otherwise) for any expenses, losses, damages and/or costs (including indirect or consequential damage) which are or may be incurred by any party as a result of the map being inaccurate, incomplete or unsuitable in any way and for any reason.