# Appendix E: Biological Survey Report, Cowalla





**BIOLOGICAL SURVEY** 

LOTS 5324 AND 8037 DURINGEN ROAD, COWALLA

MAIN ROADS WESTERN AUSTRALIA

FEBRUARY 2022



This document and the information contained herein has been prepared by Focused Vision Consulting Pty Ltd under the terms and conditions of its contract with the client identified on the cover page and to the requirements of that client, and no representation is made to any third party. This report may not be distributed to any third party without the specific written permission of Focused Vision Consulting Pty Ltd. The information presented in this report is relevant at the time of production and its applicability is limited to the context of the scope of work to which it pertains. This report and its information may be cited for the purposes of scientific research or other fair use but except as permitted under the *Copyright Act 1968* (Cth), no part of or the whole of this document is permitted to be used, exploited, duplicated, reproduced, or copied by any process, electronic or otherwise, without the specific written permission of Focused Vision Consulting Pty Ltd.

Focused Vision Consulting Pty Ltd ABN 25 605 804 500

Please direct all enquiries to: Focused Vision Consulting Pty Ltd 8/83 Mell Road, SPEARWOOD WA 6163 Ph: 08 6179 4111

E: admin@focusedvision.com.au

# **Document History**

Rev.	Author	Reviewed	Approved	Date
А	Megan Gray Graduate Ecologist/Botanist Yasmyn Skinner Graduate Ecologist Natalia Huang Principal Zoologist	Kellie Bauer-Simpson Principal Ecologist		09/02/2022
В	Megan Gray Graduate Ecologist/Botanist Yasmyn Skinner Graduate Ecologist Natalia Huang Principal Zoologist	Kristen Bleby Senior Ecologist	Kellie Bauer-Simpson Principal Ecologist	18/02/2022



## **Table of Contents**

1	Introd	luction	3
1	.1 B	ACKGROUND	3
1	.2 Lo	OCATION	3
1	.3 So	COPE OF WORK	3
2	Legisla	ative Context	5
	•	HREATENED AND PRIORITY FLORA	
		HREATENED AND PRIORITY ECOLOGICAL COMMUNITIES	
		EGETATION OF SIGNIFICANCE	
		EGETATION CLEARING, EXTENT AND STATUS	_
		nvironmentally Sensitive Areas	
		NTRODUCED FLORA	
	2.6.1	Weeds of National Significance	9
	2.6.2	Declared Pest Plants	
	2.6.3	Environmental Weeds	10
2	2.7 C	onservation Significant Fauna	10
3	Eviction	ng Environment	12
		LIMATE	
		BRA REGION	
_		andforms, Geology and Soils	
		EGETATION	
		YDROLOGY AND WETLANDS	
3	3.6 R	eserves, Conservation Areas and Environmentally Sensitive Areas	21
4	Metho	odology	24
4	.1 D	ESKTOP ASSESSMENT	24
4	.2 FI	ield Assessment	25
	4.2.1	Flora and Vegetation	25
	4.2.2	Fauna Assessment	29
	4.2.3	Locally Rare Species	29
	4.2.4	Black-Cockatoo Habitat Assessment	30
4		ata Processing/Analysis and Reporting	
4	4.4 St	urvey Limitations	34
5	Result	ts	36
5	5.1 D	ESKTOP ASSESSMENT	36
	5.1.1	Threatened and Priority Flora	36
	5.1.2	Threatened and Priority Ecological Communities	
	<i>5.1.3</i>	Expected Fauna Assemblage	
	5.1.4	Conservation-Significant Fauna	
		Black-Cockatoo Habitats	
5		ield Assessment	
_		Flora	
	5.2.1	Introduced Flora	
	5.2.2	Significant Flora	
	5.2.3	Vegetation	



	5.2.4	Vegetation Condition	
	5.2.5	Floristic Community Types	69
		Banksia Woodlands TEC	
	5.2.7	SCP22 – Banksia ilicifolia woodlands	75
		SCP23b - Northern Banksia attenuata – Banksia menziesii woodlands	
	5.2.9	Clay Pans of the Swan Coastal Plain	75
	5.2.10	Tuart (Eucalyptus gomphocephala) Woodlands and Forests of the Swan Coastal Plain	75
	5.2.11	Fauna	75
	5.2.12	Fauna Habitats	78
	5.2.13	Black-Cockatoo Habitat Assessment	81
6	Discus	sion	87
	6.1 FL	ORA	87
	6.2 VI	GETATION	87
	6.2.1	Vegetation Units	87
	6.2.2	Vegetation Condition	88
	6.3 TH	REATENED AND PRIORITY ECOLOGICAL COMMUNITIES	88
	6.4 Vi	GETATION OF SIGNIFICANCE	89
	6.4.1	Nationally Significant Vegetation	89
		State Significant Vegetation	
	6.4.3	Regionally Significant Vegetation	
	6.4.4	Locally Significant Vegetation	
		Summary of Vegetation Significance	
		UNA	
	6.5.1	Fauna Assemblage	94
	6.5.2	Significant Fauna	94
	6.5.3	Fauna Habitats	97
	6.6 Bı	ack-Cockatoos Habitat	98
	6.6.1	Foraging Habitat	98
	6.6.2	Breeding Habitat	98
	6.6.3	Roosting Habitat	99
7	Conclu	sions	100
8	List of	Participants	101
9	Refere	nces	102
ΑI	PPENDIX	A - DBCA NATURE MAP SEARCH REPORT	A1
ΑI	PPENDIX	B - EPBC PROTECTED MATTERS SEARCH REPORT	B1
ΑI	PPENDIX	C – DBCA DESKTOP (PRE-SURVEY) SIGNIFICANT FLORA	C1
		D – DBCA DESKTOP (PRE-SURVEY) SIGNIFICANT FAUNA	
		E - FLORA SPECIES BY VEGETATION UNIT	
ΑI	PPENDIX	F – QUADRAT DATA	F1
		G – RECORDED SIGNIFICANT FLORA LOCATIONS	
ΑI	PPENDIX	H – RECORDED FAUNA SPECIES	H1
ΑI	PPENDIX	I – EXPECTED FAUNA ASSEMBLAGE	I1
ΔΙ	DDEVIDIA	I - POTENTIAL BLACK-COCKATOO REFEDING TREES	11



# **FIGURES**

Figure 1 – Study Area and Survey Area	4
Figure 2 - Climate Data for Gingin Aero Weather Station 009178 (BoM 2021)	12
Figure 3 –Soils	14
FIGURE 4 - PRE-EUROPEAN VEGETATION	18
FIGURE 5 - VEGETATION COMPLEXES	19
Figure 6 – Hydrology and Geomorphic Wetlands	22
Figure 7 – Reserves, Conservation Areas and ESAs	23
Figure 8 – Quadrat Locations	27
Figure 9 – Survey Effort	28
Figure 10 – Conservation Significant Flora	43
Figure 11 – Threatened and Priority Ecological Communities	49
Figure 12 – Conservation Significant Fauna	54
FIGURE 13 – BLACK-COCKATOO HABITAT	56
FIGURE 14 – SPECIES ACCUMULATION CURVE	57
Figure 15 – Vegetation Units and Significant Flora	67
Figure 16 – Vegetation Condition	68
Figure 17 – Dendrogram Comparing Quadrats Against Keighery <i>et al.</i> (2012)	70
FIGURE 18 – BANKSIA WOODLAND TEC EXTENT	72
Figure 19 – Banksia Woodland Patch	74
FIGURE 20 - FAUNA VSAs	80
FIGURE 21 – BLACK-COCKATOO FORAGING HABITAT	83
FIGURE 22 – BLACK-COCKATOO POTENTIAL BREEDING HABITAT	86
TABLES	
Table 1 - Definitions of Threatened and Priority Flora Species	6
Table 2 - Categories of EPBC Act Threatened Species	7
Table 3 – Categories of Fauna Scheduled Under the WA BC Act	10
Table 4 - DBCA Priority Fauna Categories	11
Table 5 - Soil Systems and Associated Geology within the Survey Area	13
Table 6 - Pre-European Vegetation Associations of the Survey Area (Beard 1990, DBCA 2019a)	16
Table 7 - Vegetation Complexes within the Survey Area (Heddle <i>et al.</i> 1980)	17
Table 8 – Geomorphic Wetlands within the Survey Area	21
Table 9 – Conservation-Significant Species and Communities Likelihood of Occurrence Criteria	24
Table 10 – Black Cockatoo Habitats Surveyed	30
Table 11 - Scoring System for the Assessment of Foraging Value of Vegetation for Black-Cockatoos	31
Table 12 – Key to Black-Cockatoo Site Context Score for Foraging Habitat Quality	32
Table 13 – Potential Black-Cockatoo Breeding Tree Categories	33
Table 14 – Potential Survey Limitations and Constraints	34
Table 15 – Threatened and Priority Flora Potentially Occurring within the Survey Area	37
Table 16 – Threatened and Priority Ecological Communities Potentially Occurring within the Survey Area.	44



Table 17 – Summary of FCTs Associated with TECs	48
Table 18 – Conservation Significant Fauna Potentially Occurring within the Survey Area	52
Table 19 – Recorded Conservation Significant Flora in the Survey Area	58
Table 20 – Post-Field Survey Threatened and Priority Flora Likelihood of Occurrence for Assessn	MENT RESULTS FOR
THE SURVEY AREA	59
Table 21 – Summary of Recorded Vegetation Units in the Survey Area	65
Table 22 – Summary of Recorded Vegetation Condition in the Survey Area	66
Table 23 - Banksia Woodlands TEC Characterisation of the Recorded Vegetation Units	71
Table 24 – Vegetation Condition of the Banksia Woodland within the Survey Area	73
Table 25 – Post-Field Survey Results of Conservation Significant Fauna Likelihood of Occurrence	ASSESSMENT76
Table 26 - Summary of Vegetation and Substrate Associations (VSAs)	78
Table 28 - Summary of Black-Cockatoo Foraging Habitat Quality within the Survey Area	
Table 27 - Summary of Potential and Future Potential Breeding Trees for Black-Cockatoos	85
Table 29 - Summary of Vegetation Units of Potential Significance	92
Table 30 - Summary of Level of Potential Significance	93
Table 31 – Project Team	101



## **EXECUTIVE SUMMARY**

Main Roads Western Australia (Main Roads) commissioned Focused Vision Consulting Pty Ltd (FVC) to undertake and report on a biological assessment, including a desktop assessment and field assessment for the potential offset site at Lots 5324 and 8037 Duringen Road, Cowalla (survey area). The purpose of the biological assessment was to define key flora, vegetation, fauna, and Black-Cockatoo values. The biological assessment required an assessment of the State and Commonwealth listed *Banksia Woodlands of the Swan Coastal Plain* Threatened Ecological Community (TEC), Black-Cockatoo habitat, and potential breeding trees.

FVC undertook a comprehensive biological assessment of the survey area during spring 2021, which comprised of a desktop assessment for flora, vegetation, ecological communities, fauna and significant fauna habitat, plus field assessments including a two-phase flora and vegetation assessment, targeted survey for flora species and ecological communities of conservation significance, a basic fauna assessment and a targeted Black-Cockatoo habitat survey. All assessments and reporting have been conducted in accordance with relevant technical guidance and conservation advice.

The key findings and conclusions arising from the flora, vegetation, fauna and habitat assessment within the survey area are as follows:

- The timing of the field surveys (October and November) was considered optimal for the identification of biological values, especially flowering flora and annual and ephemeral species especially since a two-phase floristic survey was conducted within Banksia woodland quadrats.
- No Threatened flora under the *Biodiversity Conservation Act 2016* (BC Act) or under the *Environment Protection and Biodiversity and Conservation Act 1999* (EPBC Act) were recorded.
- Four Priority flora listed by the Department of Biodiversity, Conservation and Attractions (DBCA), *Banksia dallanneyi* subsp. *pollosta* (P3), *Dillwynia dillwynioides* (P3), *Dodonaea hackettiana* (P4) and *Verticordia lindleyi* subsp. *lindleyi* (P4) were recorded across five of the six mapped vegetation units.
- No Declared Pests (DP) plants or Weeds of National Significance (WoNS) listed under the *Biosecurity and Agriculture Management Act 2007* (BAM Act) were recorded within the survey area.
- Remnant vegetation of the survey area supports six vegetation units broadly characterised as Banksia woodlands (BaBmEt, BaBmMp and MpBaBm), Melaleuca woodlands (MpCp and MrKgMt) and a vegetation unit (Xp), that has been subject to significant modification, likely including clearing.
- The majority of the survey area (976.65 ha, 70.6%) supports vegetation with a condition of 'Very Good' to 'Excellent', with more than half of the Banksia woodland vegetation units in 'Excellent' condition, occupying 51.78% (716.34 ha) of the survey area.
- The Commonwealth-listed Threatened Ecological Community (TEC) and State-listed Priority Ecological Community (PEC) 'Banksia woodlands of the Swan Coastal Plain IBRA Region' (Banksia woodlands TEC) was confirmed to occur throughout the survey area. The three vegetation units (BaBmEt, BaBmMp and MpBaBm) described and mapped within the survey area were determined to be characteristic of the Banksia woodlands TEC which occupies 64.82% (869.59 ha) of the survey area, and is part of a regional patch that spans approximately 19,064.75 ha.
- Two State-listed Priority 3 ecological communities occur within the survey area, Floristic Community Type (FCT) 22 'Banksia ilicifolia woodlands' and FCT 23b 'Northern Banksia attenuata Banksia menziesii woodlands'. Floristic analysis and consideration of species composition determined that vegetation units BaBmMp and MpBaBm are likely representative of FCT 22. While vegetation unit BaBmEt is considered representative of FCT 23b.



- No fauna species of conservation significance were recorded within the survey area; however, the Commonwealth-listed Carnaby's Black-Cockatoo is considered likely to regularly utilise the survey area for foraging and was observed adjacent to the survey area during the field assessment.
- Six fauna habitats, referred to as Vegetation and Substrate Associations (VSAs), were recorded, described and mapped within the survey area, and the Banksia woodland VSAs (VSA1 and VSA6) and Melaleuca woodland VSAs (VSA4 and VSA5) provide higher value of habitat for native fauna, with the most dominant habitat, 'VSA1 Banksia woodland' (60.62% of the survey area) is considered of greatest significance with regards to fauna, also providing the best quality foraging habitat for Threatened Black-Cockatoos.
- Carnaby's Black-Cockatoos are considered regular visitors, Forest Red-tailed Black-Cockatoo irregular visitors and Baudin's Black-Cockatoo vagrant to the survey area.
- Banksia woodlands make up 61.4% (846.53 ha) of the survey area provide high quality foraging habitat for Carnaby's Black-Cockatoo; however, all VSAs within the survey area are considered to be of low to negligible foraging value for Forest Red-tailed Black-Cockatoos.
- A total of 21 potential breeding trees were identified within the survey area, one of which contains a hollow potentially suitable to support Black-Cockatoo breeding.
- No trees suitable for Black-Cockatoo roosting are present in the survey area.



## 1 INTRODUCTION

## 1.1 BACKGROUND

Main Roads Western Australia (Main Roads) required a biological assessment, including a desktop assessment and field assessment for the potential offset site at Lots 5324 and 8037 Duringen Road, Cowalla (survey area). The desktop study area (study area) encompasses the survey area plus a 15 km radial buffer (**Figure 1**). The purpose of the biological assessment was to define key flora, vegetation, fauna, and Black-Cockatoo values. The biological assessment required an assessment of the State and Commonwealth listed *Banksia Woodlands of the Swan Coastal Plain* Threatened Ecological Community (TEC), and Black-Cockatoo foraging and roosting habitat and potential breeding trees.

## 1.2 LOCATION

The survey area is located within the locality of Cowalla, approximately 96 km north of Perth and 24 km southeast of Lancelin within the shire of Gingin. Bordered by Cowalla Road to the west and Moore River National Park to the east, the proposed offset site is located at Lots 5324 and 8037 on Duringen Road. The survey area covers an area of approximately 1,383.30 ha (**Figure 1**).

#### 1.3 SCOPE OF WORK

Main Roads required a biological survey to delineate key flora, vegetation, fauna, and Black-Cockatoo values for the survey area. A two-phase (two field survey visits) flora and vegetation survey and basic fauna survey was carried out in accordance with the *Technical Guide Flora and Vegetation Surveys for Environment Impact Assessment* (EPA 2016a) and *Technical Guidance Terrestrial Vertebrate Fauna Surveys for Environmental Impact Assessment* (EPA 2020).

The scope of work required to be fulfilled was as follows:

- Complete a desktop assessment to evaluate the study area prior to undertaking field work.
- Conduct field assessments as per the latest EPA Guidance to verify / ground truth the desktop assessment findings through a detailed and targeted flora survey, basic fauna survey and targeted Black-Cockatoo survey.
- Report on the findings of the desktop and field assessments, with a particular focus on the presence or absence of Black-Cockatoo habitat and Threatened and Priority Ecological Communities (TEC/PEC) with a particular focus on floristic community types (FCTs) that make up the *Banksia Woodlands of the Swan Coastal Plain* TEC.





## 2 LEGISLATIVE CONTEXT

The biological assessments were conducted in accordance with the following legislation:

- Commonwealth Environment Protection and Biodiversity Conservation Act 1999 (EPBC Act)
- Western Australian Environmental Protection Act 1986 (EP Act)
- Western Australian Biodiversity Conservation Act 2016 (BC Act).

The assessments complied with requirements for environmental survey and reporting in Western Australia, as outlined in:

- EPA (2008) Guidance Statement No. 33: Environmental Guidance for Planning and Development
- EPA (2016a) Technical Guidance Flora and Vegetation Surveys for Environmental Impact Assessment
- EPA (2016b) Environmental Factor Guideline Flora and Vegetation
- EPA (2020) Technical Guidance Terrestrial Vertebrate Fauna Surveys for Environmental Impact Assessment
- Threatened Species Scientific Committee (TSSC) (2016) Environment Protection and Biodiversity Conservation Act 1999 (EPBC Act) (s 266B) Approved Conservation Advice (incorporating listing advice) for the Banksia Woodlands of the Swan Coastal Plain ecological community
- Department of Sustainability, Environment, Water, Population and Communities (DSEWPaC) (2012) EPBC
   Act referral guidelines for three threatened black cockatoo species: Carnaby's cockatoo (endangered)
   Calyptorhynchus latirostris, Baudin's cockatoo (vulnerable) Calyptorhynchus baudinii, Forest red-tailed
   black cockatoo (vulnerable) Calyptorhynchus banksii naso.

Components of survey methodology guidance was also taken from:

- Commonwealth of Australia (2013) Survey Guidelines for Australia's threatened orchids
- Department of the Environment and Energy (DEE) (2017a) Revised draft referral guideline for three threatened black cockatoo species: Carnaby's Cockatoo (Endangered) Calyptorhynchus latirostris, Baudin's Cockatoo (Vulnerable) Calyptorhynchus baudinii, and the Forest Red-tailed Black Cockatoo (Vulnerable) Calyptorhynchus banksia naso
- Main Roads Western Australia (MRWA) (2017) *Threatened Ecological Community Banksia Woodlands of the Swan Coastal Plain Ecological Community Factsheet.*

## 2.1 THREATENED AND PRIORITY FLORA

The Department of Biodiversity, Conservation and Attractions (DBCA) assigns conservation status to endemic plant species that are geographically restricted to a few known populations or threatened by local processes. Allocating conservation status to plant species assists in protecting populations and conserving species from potential threats (DBCA 2018).

The BC Act provides a statutory basis for the listing of threatened species, specially protected species, threatened ecological communities (TECs), critical habitat and key threatening processes (DBCA 2021a). Whilst not awarded any statutory protection, DBCA also maintains the Priority flora list, for species of conservation concern. Therefore, both Threatened and Priority flora are important focuses of surveys conducted to inform the EIA process, and their definitions are presented in **Table 1**.



**Table 1 - Definitions of Threatened and Priority Flora Species** 

Conservation Code	Category
Т	Threatened Species Listed by order of the Minister as Threatened in the category of critically endangered, endangered or vulnerable under section 19(1), or is a rediscovered species to be regarded as threatened species under section 26(2) of the <i>Biodiversity Conservation Act 2016</i> (BC Act).  Threatened flora is that subset of 'Rare Flora' listed under schedules 1 to 3 of the Wildlife Conservation (Rare Flora) Notice for Threatened Flora.
P1	Priority 1 – Poorly Known Species  Species that are known from one or a few locations (generally five or less) which are potentially at risk. All occurrences are either: very small; or on lands not managed for conservation, e.g. agricultural or pastoral lands, urban areas, road and rail reserves, gravel reserves and active mineral leases; or otherwise under threat of habitat destruction or degradation. Species may be included if they are comparatively well known from one or more locations but do not meet adequacy of survey requirements and appear to be under immediate threat from known threatening processes. Such species are in urgent need of further survey.
P2	Priority 2 – Poorly Known Species  Species that are known from one or a few locations (generally five or less), some of which are on lands managed primarily for nature conservation, e.g. national parks, conservation parks, nature reserves and other lands with secure tenure being managed for conservation. Species may be included if they are comparatively well known from one or more locations but do not meet adequacy of survey requirements and appear to be under threat from known threatening processes. Such species are in urgent need of further survey.
Р3	Priority 3 – Poorly Known Species  Species that are known from several locations, and the species does not appear to be under imminent threat, or from few but widespread locations with either large population size or significant remaining areas of apparently suitable habitat, much of it not under imminent threat. Species may be included if they are comparatively well known from several locations but do not meet adequacy of survey requirements and known threatening processes exist that could affect them. Such species are in need of further survey.
P4	Priority 4 – Rare, Near Threatened and other species in need of monitoring  (a) Rare. Species that are considered to have been adequately surveyed, or for which sufficient knowledge is available, and that are considered not currently threatened or in need of special protection but could be if present circumstances change. These species are usually represented on conservation lands.  (b) Near Threatened. Species that are considered to have been adequately surveyed and that are close to qualifying for Vulnerable but are not listed as Conservation Dependent.  (c) Species that have been removed from the list of threatened species during the past five years for reasons other than taxonomy.

Species at risk of extinction are recognised as Threatened at a Commonwealth level and are categorised according to the EPBC Act as summarised in **Table 2**.



Table 2 - Categories of EPBC Act Threatened Species

Conservation Code	Category			
Ex	Extinct			
	Taxa not definitely located in the wild during the past 50 years			
ExW	Extinct in the Wild			
	Taxa known to survive only in captivity			
CR	Critically Endangered			
	Taxa facing an extremely high risk of extinction in the wild in the immediate future			
EN	Endangered			
	Taxa facing a very high risk of extinction in the wild in the near future			
VU	Vulnerable			
Taxa facing a high risk of extinction in the wild in the medium-term future				
CD	Conservation Dependent			
	Taxa whose survival depends upon ongoing conservation measures. Without these measures, a			
	conservation dependent taxon would be classified as Vulnerable or more severely threatened			
Data Deficient	Data Deficient			
(Insufficiently	Taxa suspected of being Rare, Vulnerable or Endangered, but whose true status cannot be determined			
Known)	without more information			
Least Concern	Taxa that are not Threatened			

Any species listed in State and Commonwealth legislation as being of conservation significance is said to be a significant species. This incorporates species that are endangered, vulnerable and rare, or covered by international conventions. Significance is not limited to species covered by State and Commonwealth legislation and also includes species of local significance and species showing significant range extensions or at the edge of their known range.

#### 2.2 THREATENED AND PRIORITY ECOLOGICAL COMMUNITIES

Threatened Ecological Communities (TECs) are naturally occurring biological assemblages that occur in a particular type of habitat, which are subject to processes that threaten to destroy or significantly modify the assemblage across its range (DEC 2007).

The Minister may list an ecological community as a TEC in one of the following categories: Presumed Totally Destroyed (PD), Critically Endangered (CR), Endangered (EN) or Vulnerable (VU). A publicly available database, listing TECs within Western Australia is maintained by DBCA.

TECs in WA are protected under the State BC Act and some are also protected under the Commonwealth EPBC Act. The TECs on the Commonwealth register are also listed on the Department of Agriculture, Water and the Environment (DAWE) website, and in the Protected Matters Database.

Additional to TECs, ecological communities that are considered potentially of conservation significance (and potentially TECs) that do not currently meet survey criteria or that are not adequately defined, are rare but not



threatened, have been recently removed from the TEC list or require regular monitoring, are Priority Ecological Communities (PECs) (DEC 2013) and are required to be taken into consideration during environmental impact assessments.

## 2.3 VEGETATION OF SIGNIFICANCE

Alongside and in addition to significance according to statutory listings, vegetation may be considered significant at a National, State, regional or local level.

## **Nationally Significant Vegetation**

Vegetation communities may be considered to be of National significance where they support the following Commonwealth listed Matters of National Environmental Significance (MNES):

- populations of Threatened (EPBC listed) species
- TECs listed as nationally (EPBC) significant
- RAMSAR Wetlands of International Importance (DAWE 2021a).

## **State Significant Vegetation**

Vegetation communities may be considered to be of State significance where they:

- support State-listed Threatened flora, fauna and TECs afforded protection under the BC Act (EPA 2008, WALGA 2004)
- occur within the State-managed conservation estate (areas protected under the *Conservation and Land Management Act 1984*) or areas that have been formally recommended by the DBCA for inclusion in the State conservation estate (EPA 2008).

## **Regionally Significant Vegetation**

Vegetation communities may be considered to be of regional significance where they:

- support populations of Priority Flora or ecological communities (EPA 2016b, Government of Western Australia 2000)
- are formally protected or recognised as Environmentally Sensitive Areas (ESAs), or under planning schemes for conservation, such as Bush Forever (EPA 2008, WALGA 2004)
- support conservation category wetlands including associated vegetation (Government of Western Australia 2000)
- maintain important ecological processes (EPA 2016b)
- support high diversity of flora, fauna, communities, or community structure (Government of Western Australia 2000)
- contain undescribed flora species and species exhibiting range extensions (EPA 2016b)
- have a restricted regional distribution (EPA 2016b)
- are represented by less than 30% of their pre-European extent (Commonwealth of Australia 2001).

## **Locally Significant Vegetation**

Vegetation communities may be considered to be locally significant where they:

- occur as small, isolated communities (Government of Western Australia 2000, WALGA 2004)
- have a restricted local extent (proportion) (EPA 2016b) and/or are locally restricted to only one or a few locations (WALGA 2004).



## 2.4 VEGETATION CLEARING, EXTENT AND STATUS

Clearing of native vegetation is regulated in WA under the EP Act and the *Environmental Protection (Clearing of Native Vegetation) Regulations 2004.* Any clearing of native vegetation is an offence, unless carried out under a clearing permit or if the clearing is for an exempt purpose (Department of Water and Environmental Regulation (DWER 2018). A clearing permit may be required under Part V of the EP Act, whereby permit applications to clear native vegetation must be assessed against the '10 Clearing Principles' as outlined in the regulations (DER 2014).

Where clearing of native vegetation is proposed to occur, there are several key criteria applied to the assessment of clearing permit applications, in the interests of biodiversity conservation (DER 2014).

The objective of the EPA in relation to flora and vegetation is 'to protect flora and vegetation so that biological diversity and ecological integrity are maintained' (EPA 2016a). This objective is documented in the EPA Factor Guideline - Flora and Vegetation (EPA 2016a). The EPA considers it is important that ecological communities are maintained above the threshold level of 30% of the original pre-clearing extent of the community in unconstrained areas and 10% within 'constrained' areas (EPA 2008).

#### 2.5 ENVIRONMENTALLY SENSITIVE AREAS

Environmentally Sensitive Areas (ESAs) are areas that require special protection due to aspects such as landscape, fauna or historical value and are generally considered to be areas of high conservation value. ESAs are declared in the *Environmental Protection (Environmentally Sensitive Areas) Notice 2005*, which was gazetted on 8 April 2005 (Government of Western Australia 2005).

There are several types of ESAs relating to flora and vegetation, declared under Part V of the EP Act, which include:

- a defined wetland and the area within 50 m of that wetland
- the area covered by vegetation within 50 m of rare (Threatened) flora, to the extent where the vegetation is continuous with the vegetation in which the rare (Threatened) flora is located
- the area covered by a TEC
- Bush Forever sites (Government of Western Australia 2000).

## 2.6 INTRODUCED FLORA

To date, over 1,200 introduced (weed) species have been recognised to occur within Western Australia (EPA 2007). Weeds are non-indigenous plants that have been introduced either directly or indirectly through human activity. Establishing in foreign natural ecosystems, these species adversely modify natural processes, degrading the conservation values of the community and impacting on native fauna habitat. Weeds threaten the survival of numerous flora species as a result of their rapid growth and ability to out-compete native plants for available nutrients, water, space and sunlight.

## 2.6.1 Weeds of National Significance

Under the National Weed Strategy, there are currently 32 weed species listed as Weeds of National Significance (WoNS) (DAWE 2021b). Each weed was considered for inclusion based on the following criteria: invasive tendencies, impacts, potential for spread and socioeconomic and environmental values.

#### 2.6.2 Declared Pest Plants

The Western Australian Organism List (WAOL) details organisms listed as Declared Pests (DPs), including pest plants, under the *Biosecurity and Agriculture Management Act 2007* (BAM Act) (DPIRD 2021).



Under the BAM Act, DPs may be listed under one of the following categories:

- C1 (exclusion), that applies to pests not established in Western Australia; control measures are to be taken to prevent their entry and establishment
- C2 (eradication), that applies to pests that are present in Western Australia but in low numbers or in limited areas where eradication is still a possibility
- C3 (management), that applies to established pests where it is not feasible or desirable to manage them in order to limit their damage.

#### 2.6.3 Environmental Weeds

Introduced species have also been ranked by several attributes, including invasiveness, distribution and environmental impacts in the various regions in *An Environmental Weed Strategy* (CALM 1999). Those species meeting certain criteria are classified as environmental weeds. To advance the above categorisation, the Invasive Plant Prioritisation Process was developed in 2008 (DPaW 2013).

#### 2.7 CONSERVATION SIGNIFICANT FAUNA

Fauna species of conservation significance (CS) are recognised under three classes: those listed under legislation (CS1) (as listed in **Table 2** above and **Table 3** below), those listed as Priority by DBCA (CS2) (**Table 4**), and those that can be considered of local or other significance, but which have no formal listing (CS3).

Fauna species can be assigned one of three conservation significance categories:

- Conservation Significance 1 (CS1): Species listed as Threatened under legislation, the Commonwealth Environment Protection and Biodiversity Conservation Act 1999 (EPBC Act) and State Biodiversity Conservation Act 2016 (BC Act).
- Conservation Significance 2 (CS2): Species listed as Priority by the DBCA.
- **Conservation Significance 3 (CS3)**: Species listed as locally significant because of local threats and declines as defined by the Government of Western Australia (2000) as part of the Bush Forever plan.

Further to the Commonwealth-level classifications applied to Threatened fauna, as summarised in **Table 2**, fauna species of State-level conservation concern are scheduled under the BC Act in accordance with the schedules listed in **Table 3**.

Table 3 - Categories of Fauna Scheduled Under the WA BC Act

Schedule	Category Description		
Schedule 1 (S1)	Critically Endangered fauna		
Schedule 2 (S2)	Endangered fauna		
Schedule 3 (S3)	Inerable Migratory species listed under international treaties		
Schedule 4 (S4)	Presumed extinct fauna		
Schedule 5 (S5)	Migratory birds under international agreement		
Schedule 6 (S6)	(S6) Conservation dependent fauna		
Schedule 7 (S7)	Other specially protected fauna		



Fauna species not listed under the BC Act, but for which there is some concern, are listed by DBCA as Priority species, in accordance with the categories listed in **Table 4**.

**Table 4 - DBCA Priority Fauna Categories** 

Conservation Code	Category Description		
Priority 1 (P1)	Taxa with few, poorly known populations on threatened lands		
Priority 2 (P2)  Taxa with few, poorly known populations on conservation lands; or taxa with several, poorly populations not on conservation lands			
Priority 3 (P3)	Taxa with several, poorly known populations, some on conservation lands		
Priority 4 (P4)	Taxa in need of monitoring		
Priority 5 (P5)	Taxa which are considered to have been adequately surveyed, or for which sufficient knowledge is available, and which are considered not currently threatened or in need of special protection, but could be if present circumstances change		



## 3 EXISTING ENVIRONMENT

### 3.1 CLIMATE

The study area has a Mediterranean climate which is characterised by hot dry summers and mild wet winters (Mitchell *et al.* 2002). Gingin Aero (site number 009178) is one of the Bureau of Meteorology's (BoM) meteorological recording stations located approximately 50 km from the study area, operating since 1968. The site has recorded an average annual rainfall of 646.6 mm and annual mean maximum temperatures ranging from 18.4°C in winter to 33.1°C in summer (BoM 2021) (**Figure 2**). In the months leading up to (May, June and July) and during the field assessments (October and November) the total monthly rainfall was greater than the average. In July, a total of 245.4 mm of rainfall was recorded, an additional 116.3 mm than the monthly average (129.1 mm). Another surge of rainfall (50.7 mm more than the average) occurred in October (Phase 1). Surplus rainfall in the winter and spring months provided optimal conditions, increasing the likelihood of annuals being present.

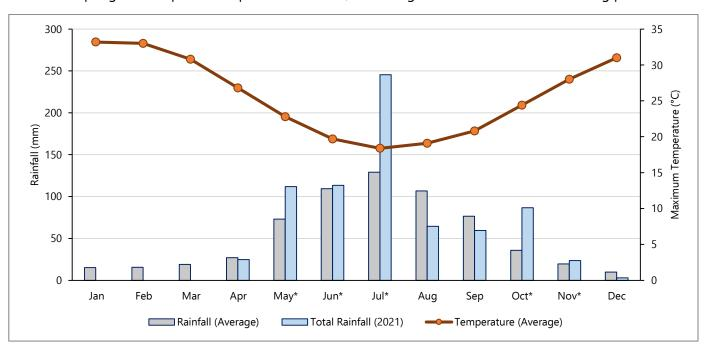


Figure 2 - Climate Data for Gingin Aero Weather Station 009178 (BoM 2021)

#### 3.2 IBRA REGION

There are 89 recognised Interim Biogeographic Regionalisation for Australia (IBRA) regions across Australia that have been defined based on climate, geology, landforms, and characteristic vegetation and fauna (DAWE 2021c). The study area lies within the Swan Coastal Plain (SWA) IBRA region and, at a finer scale, within the Perth subregion (Mitchell *et al.* 2002).

The Swan Coastal Plain bioregion is a low lying coastal plain, mainly covered with Banksia and Tuart (*Eucalyptus gomphocephala*) woodlands on sandy soils. Swampy area is dominated by paperbark, and outwash plains by *Casuarina obesa*. Melaleuca shrublands and *C. obesa* - Marri (*Corymbia calophylla*) woodlands are located extensively in the south, while Jarrah (*Eucalyptus marginata*) woodland dominates duricrusted Mesozoic sediments to the east (Mitchell *et al.* 2002).

The Perth subregion is comprised of colluvial and aeolian sands, alluvial river flats, coastal limestone and heath and/or tuart woodlands on limestone, Banksia and Jarrah - Banksia woodlands on Quaternary marine dunes of varying ages, Marri on colluvial and alluvial, and seasonal wetlands (Mitchell *et al.* 2002).



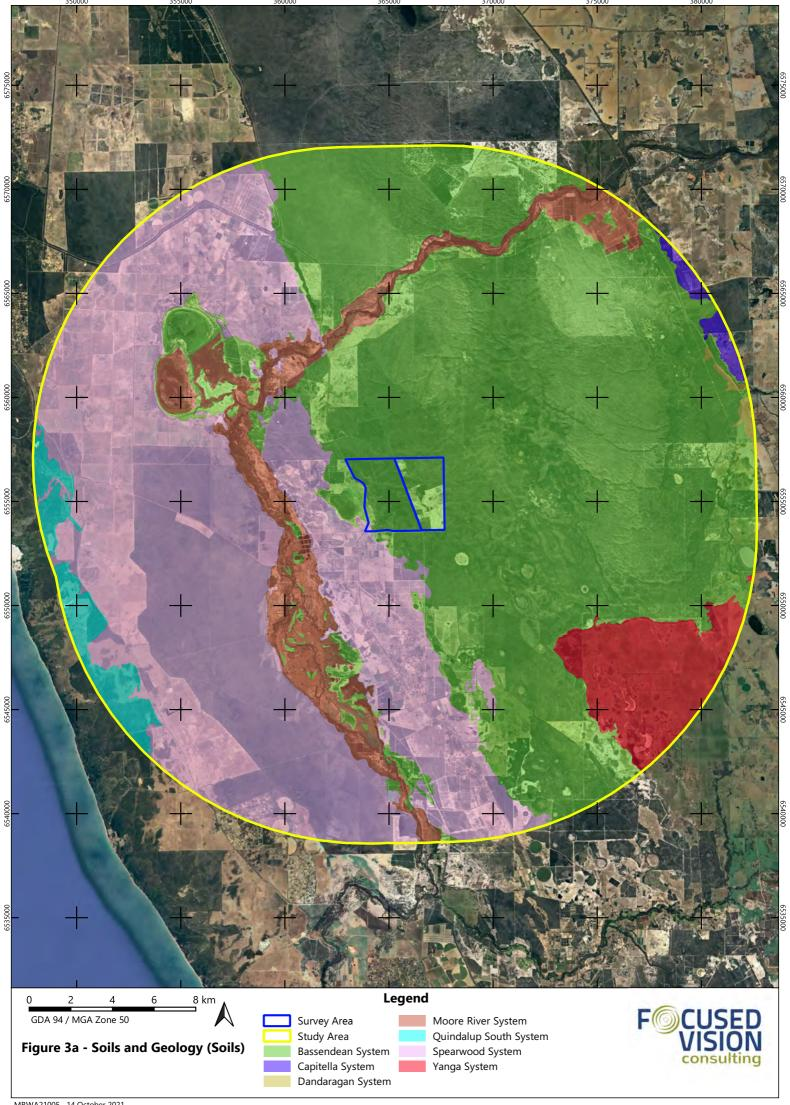
## 3.3 LANDFORMS, GEOLOGY AND SOILS

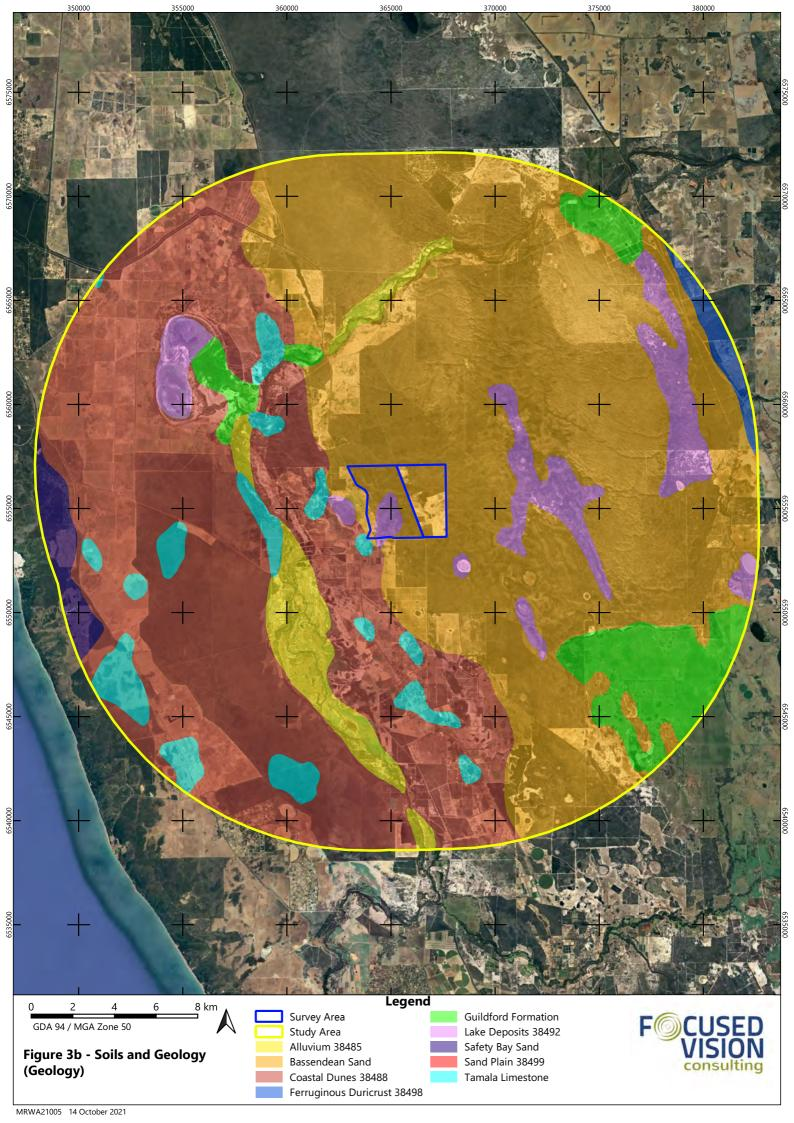
The Swan Coastal Plain supports five major geomorphological systems (landforms) that lie parallel to the coast. From west to east these are; Quindalup Dunes, Spearwood Dunes, Bassendean Dunes, Pinjarra Plain and Ridge Hill Shelf (Churchward and McArthur 1980; Gibson *et al.* 1994). The survey area is situated almost entirely on the Bassendean System with a small portion found within the Spearwood System, the spatial extent of each system is presented in **Figure 3a**. The Bassendean System extends across the Swan Coastal Plain from Busselton to Jurien, with pale deep sand, semi-wet and wet soils making up sand dunes and sandplains. These soils support mixed health and Banksia-paperbark woodlands. The Spearwood System similarly makes up sand dunes, sandplains with soils consisting of deep yellow sands, pale-deep sands and yellow/brown shallow sands.

The portion of the survey area consisting of the Bassendean System contains two varying geologies, Bassendean Sand and Lake Deposits (38492) (**Table 5**). Where the Bassendean System transitions into the Spearwood System, Bassendean sand is present, with the most south-eastern corner of the survey area being Tamala Limestone (**Figure 3b**).

Table 5 - Soil Systems and Associated Geology within the Survey Area

Cail Contain	Geology		Description	
Soil System	Code	Unit	Description	
212Bs	Qdcb	Bassendean Sand	Basal conglomerate overlain by dune quartz sand with heavy mineral s concentrations.	
Bassendean System	Qt	Lake deposits 38492	Lacustrine or residual mud, clay, silt and sand, commonly gypsiferous and/or saline; playa, claypan, and swamp deposits; peat; peaty sand and clay; halitic and gypsiferous and evaporites.	
211Sp	Qdcb	Bassendean Sand	Basal conglomerate overlain by dune quartz sand with heavy mineral s concentrations.	
Spearwood System	Qdct	Tamala Limestone	Unconsolidated to strongly lithified calcarenite with calcrete/kankar soils; aeolian. Locally quartzoze, feldpathic, or heavy mineral -bearing.	







### 3.4 VEGETATION

Vegetation of the Swan Coastal Plain has been broadly characterised by Beard (1990), and later re-assessed by Shepherd *et al.* (2002) into vegetation associations. Mapping depicted the native vegetation as it was presumed to be at the time of European settlement and is referred to as pre-European vegetation mapping. Two vegetation associations are present within the survey area as presented in **Figure 4**: Shrublands; teatree thicket (37) and Low woodland; banksia (949) (Beard 1990) (**Table 6**).

Table 6 - Pre-European Vegetation Associations of the Survey Area (Beard 1990, DBCA 2019a)

Veg. Association No.	Vegetation Description	Pre-European Extent (ha)	Current Extent (ha)	Pre-European Extent Remaining (%)	Current Extent in DBCA Managed Lands (%)		
Western Australia	Western Australia						
37	Shrublands; teatree thicket	39,296.52	24,727.17	62.92	13.16		
949	Low woodland; banksia	218,193.94	123,104.02	56.42	31.52		
Swan Coastal Pla	in IBRA Region						
37	Shrublands; teatree thicket	15,617.85	5,404.74	34.61	14.18		
949	949 Low woodland; banksia		120,287.93	57.28	32.31		
Perth IBRA Subre	egion						
37	Shrublands; teatree thicket	14,018.45	4,784.19	34.13	15.31		
949	Low woodland; banksia	184,475.82	104,128.96	56.45	33.30		
Shire of Gingin							
37	Shrublands; teatree thicket	9,484.90	4,012.25	42.30	20.80		
949	Low woodland; banksia	138,102.77	81,731.46	59.18	36.49		

Vegetation complexes within the survey area have also been defined by Heddle *et al.* (1980) and are based on vegetation in association with landforms and underlying geology. Two vegetation complexes occur within the survey area, Bassendean Complex – North and the Karrakatta Complex – North (**Table 7**). The majority of the survey area supports the Bassendean Complex – North (99.999%), with a small portion in the south-west corner supporting the Karrakatta Complex – North (0.001%) (**Figure 5**). Both complexes are similar in that they support low open *Banksia* spp. and *Eucalyptus todtiana* (Pricklybark) forest/woodlands, while the Karrakatta Complex – North occasionally also supports an open forest of *E. gomphocephala* (Tuart) amongst the Banksia and Pricklybark (Heddle *et al.* 1980). The Bassendean Complex – North, in its moister areas exhibits low woodlands of Melaleuca spp. over sedgelands (Heddle *et al.* 1980).



Table 7 - Vegetation Complexes within the Survey Area (Heddle et al. 1980)

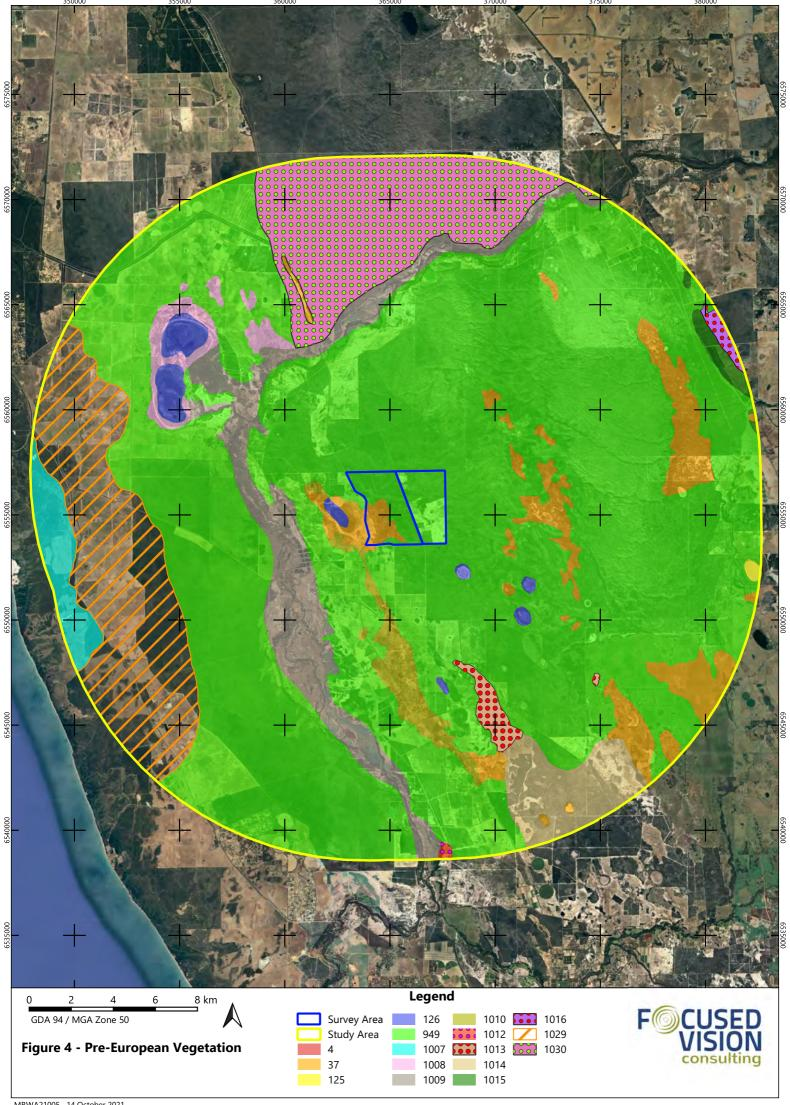
Code	Vegetation Complex	Pre–European Extent (ha)	Current Extent (ha)	Pre-European Extent Remaining (%)			
Weste	Vestern Australia						
43	Bassendean Complex – North  Banksia spp. and Eucalyptus todtiana and/or  Melaleuca spp. and sedgelands	79,057.35	56,659.67	71.67			
47	Karrakatta Complex – North  Banksia spp. and Eucalyptus todtiana +/- Eucalyptus gomphocephala	44,272.94	19,976.32	28.24			
Shire o	of Gingin						
43	Bassendean Complex – North Banksia spp. and Eucalyptus todtiana and/or Melaleuca spp. and sedgelands	49,711.91	38,979.76	78.41			
47	Karrakatta Complex – North  Banksia spp. and Eucalyptus todtiana +/- Eucalyptus gomphocephala	39,119.68	18,974.26	48.50			

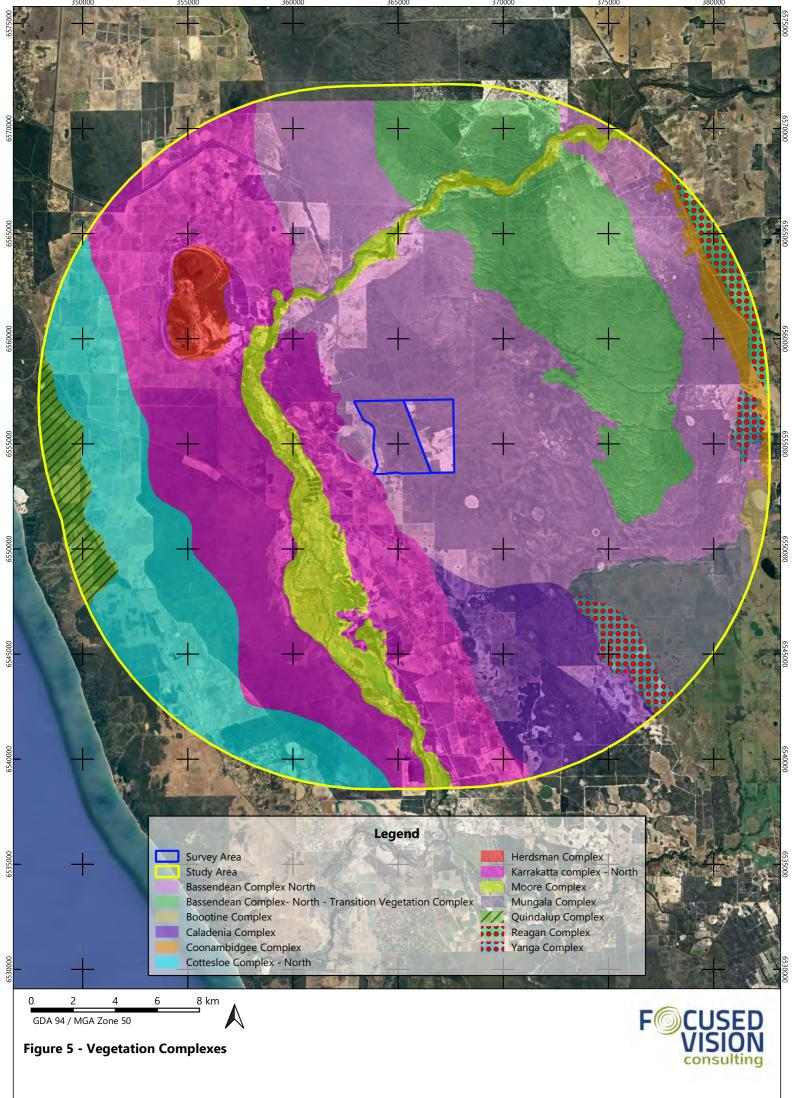
The objective of the Environmental Protection Authority (EPA) in relation to flora and vegetation is: *To protect flora and vegetation so that biological diversity and ecological integrity are maintained* (EPA 2016b). The EPA considers it is important that vegetation associations are maintained above a threshold level of 30% of unconstrained areas and 10% for constrained areas, of the original pre-clearing extent of each association (EPA 2008). A level of 30% pre-clearing extent is considered to be the level below which species loss appears to accelerate exponentially at the ecosystem level (EPA 2008).

The following key criteria are applied to vegetation clearing from a biodiversity perspective, which justifies the retention targets (EPA 2000):

- the 'threshold level' below which species loss appears to accelerate exponentially within an ecosystem level, is regarded as being at a level of 30% (of the pre-European, i.e. pre-1750 extent of the vegetation type)
- a level of 10% of the original extent of a vegetation community is regarded as being a level representing
   Endangered
- clearing which would increase the threat level to a vegetation community should be avoided.

The remaining extents of the Beard vegetation associations (**Table 6**) and Heddle vegetation complexes (**Table 7**) do not fall below 30% of pre-European extent remaining, besides the Karrakatta Complex – North, which within Western Australia, is represented by 28.24% of its pre-European extent.







#### 3.5 HYDROLOGY AND WETLANDS

The survey area occurs within the lower parts of the Moore River Catchment area, extending from Latham (approximately 192 km north-west of the survey area) to the Moore River Estuary in Guilderton approximately 24 km south-west of the survey area. Falling within the Lower Moore sub-catchment, the survey area is located approximately 4 km east of the Moore River and approximately 8 km south-east of Karakin Lakes. There are no Ramsar wetlands located within the study area, with the closest known Ramsar wetland, "Forrestdale and Thomson Lakes", located approximately 115 km south of the survey area in the Perth region (DAWE 2021a).

The Geomorphic Wetlands of the Swan Coastal Plain dataset displays the location, boundary, geomorphic classification (wetland type) and management category of wetlands on the Swan Coastal Plain. Wetland management categories are based on their ecological, hydrological and geomorphological significance, and the degree of disturbance that has occurred. The three Wetland Management Categories on the Swan Coastal Plain can be summarised as follows:

- Conservation Category (CC) wetlands that support a high level of ecological attributes and functions (generally having intact vegetation and natural hydrological processes), or that have a reasonable level of functionality and are representative of wetland types that are rare or poorly protected.
- Resource Enhancement (RE) wetlands that have been modified (degraded) but still support substantial
  ecological attributes (wetland dependant vegetation covering more than 10%) and functions
  (hydrological properties that support wetland dependent vegetation and associated fauna) and have
  some potential to be restored to CC quality. Typically, such wetlands still support some elements of the
  original native vegetation, and hydrological function.
- Multiple Use (MU) wetlands that are assessed as possessing few remaining ecological attributes and functions. While such wetlands can still play an important role in regional or landscape ecosystem management, including water management, they are considered to have low intrinsic ecological value. Typically, they have very little or no native vegetation remaining (less than 10%).

According to the Geomorphic Wetlands Swan Coastal Plain dataset, 13 wetlands are located within the survey area of which nine are conservation category, three are resource enhancement and one is multiple use (**Table 8**). The largest conservation wetland found within the survey area covers an area of 179.44 ha, located at the southern end of Lot 5328, it is almost entirely found within the survey area with the exception of 0.88 ha (**Figure 6**). The 13 wetlands that fall within the survey area are part of a network of conservation category wetlands that continue south-east eventually draining into the ephemeral Ellen Brook, a tributary of the Swan River.

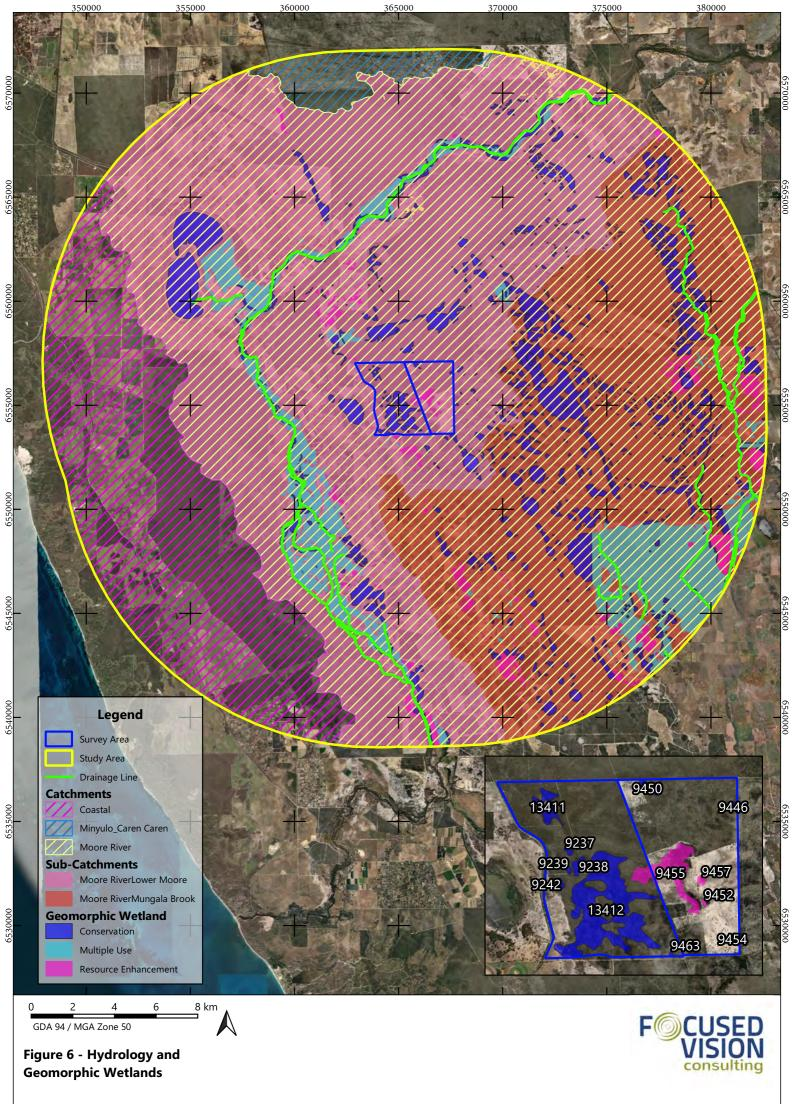


Table 8 - Geomorphic Wetlands within the Survey Area

UFI	Wetland Name	Wetland Classification	Wetland Evaluation	Total Area (ha)	Portion within Survey Area (%)
9237	Unknown	Basin - Dampland	Conservation	1.68	100.00
9238	Unknown	Basin - Sumpland	Conservation	6.41	100.00
9239	Unknown	Basin - Dampland	Conservation	1.48	100.00
9242	Unknown	Basin - Dampland	Conservation	1.83	100.00
9446	Unknown	Basin - Dampland	Conservation	2.70	93.26
9450	Unknown	Basin - Dampland	Conservation	5.31	100.00
9463	Unknown	Basin - Dampland	Conservation	0.69	82.39
13411	Unknown	Basin - Dampland	Conservation	16.95	100.00
13412	Unknown	Basin - Dampland	Conservation	179.44	99.51
9452	Unknown	Basin - Sumpland	Resource Enhancement	0.96	100.00
9455	Unknown	Basin - Sumpland	Resource Enhancement	55.55	100.00
9457	Unknown	Basin - Sumpland	Resource Enhancement	2.87	100.00
9454	Unknown	Basin - Dampland	Multiple Use	1.39	100.00

## 3.6 RESERVES, CONSERVATION AREAS AND ENVIRONMENTALLY SENSITIVE AREAS

Throughout the study area are numerous environmentally sensitive areas (ESA), making up areas such as conservation category wetlands, national parks or areas of conservation. A large portion of intact remnant vegetation within the study area is the Moore River National Park, which is located adjacent to the eastern boundary of the survey area. Connected to the south of Moore River National Park is the Moore River Nature Reserve (**Figure 7**). The Gnangara-Moore River state forest is situated to the west of the survey area with its vegetation extending north and south.







# 4 METHODOLOGY

### 4.1 DESKTOP ASSESSMENT

The desktop assessment for significant fauna, flora and ecological communities consisted of database searches based on a central point within the survey area (GDA94, zone 50: 115° 35' 29" E, 31° 07' 40" S) with a 15 km buffer, referred to as the study area. Database searches included:

- NatureMap (DBCA 2021b) (Appendix A)
- the Commonwealth Department of Agriculture, Water and the Environment (DAWE) Protected Matters Search Tool (PMST) (DAWE 2021d) for Matters of National Environmental Significance (MNES) (Appendix B)
- DBCA database search records (DBCA 2021c) for Threatened and Priority flora
- DBCA database search records (DBCA 2021d) for Threatened and Priority ecological communities
- DBCA database search records (DBCA 2021e) for conservation-significant fauna
- Bamford Consulting Ecologists (BCE) internal database
- Atlas of Living Australia (ALA) (ALA 2021).

The results from the database searches were compiled into a table concluding the likelihood of occurrence (flora and communities) or nature of occurrence (fauna) of each significant species based on factors such as habitat preference, the proximity of known recorded locations for each species and the currency (age) or previous records (**Table 9**). Habitat preferences for all target species were determined during the desktop assessment and study planning tasks, to enable targeted searching during the field assessments.

The desktop assessment formed the foundation of the field assessments and ensured that the assessments were targeted to the areas potentially supporting conservation significant values.

Table 9 - Conservation-Significant Species and Communities Likelihood of Occurrence Criteria

Section	Occurrence Category	Description	
	Likely to occur	Species or ecological communities with a previously known (from within the last 10 years in well-surveyed regions or within the last 50 years in remote or sparsely surveyed regions) population to be present within and/or up to 15 km from the survey area. Suitable habitat is or is expected to be present.	
Flora and Communities	May Occur	Species or ecological communities provided with potentially suitable habitat or with the potential to occur, with no known occurrences within the survey area, but occurrences known within 20 km.	
	Unlikely to Occur	Species or ecological communities not known to occur within 5 km of the survey area and suitable habitat is not expected to occur.	
	Resident	Species with a population permanently present in the survey area.	
	Regular migrant or visitor	Species that occur within the survey area regularly in at least moderate numbers, such as part of an annual cycle.	
Fauna	Irregular Visitor	Species that occur within the survey area irregularly such as nomadic and irruptive species. The length of time between visitations could be decades but when the species is present, it uses the survey area in at least moderate numbers and for some time.	
	Vagrant	Species that occur within the survey area unpredictably, in small numbers and/or for very brief periods. Therefore, the survey area is unlikely to be of importance for the species.	
	Locally extinct	Species that would have been present but have not been recently recorded in the local area and therefore are almost certainly no longer present in the survey area.	



## 4.2 FIELD ASSESSMENT

## 4.2.1 Flora and Vegetation

A two-phase, detailed flora and vegetation assessment was carried out by experienced FVC botanists as presented in **Section 5**. Two phases of survey were conducted to meet the recommendations of EPA (2016a\_ and the Conservation Advice (TSCC 2016) relevant to the Banksia woodlands Threatened Ecological Community (TEC). The Phase 1 field survey was conducted between 4 to 8 October and Phase 2 conducted between 23 to 25 November 2021. The Phase 1 field assessment undertook the full methodology described below, whilst Phase 2 addressed rescoring of quadrats supporting Banksia woodlands.

Flora and vegetation data were collected in the field at sampling points where vegetation was noted to be of differing floristic composition, by either pegged quadrats where native vegetation was found to be in 'Good' or better condition, in accordance with the requirements for flora and vegetation assessments as documented in EPA (2016a), or from detailed data collection points (relevés), where vegetation is not in 'Good' or better condition.

To meet the EPA requirement, at least three quadrats per vegetation unit were established where vegetation was deemed to be of 'Good' or better condition where possible. Quadrats were established throughout the geographic range of each defined vegetation unit.

A total of 42 quadrats were assessed during phase one, with the locations of these presented in **Figure 8**. Each sampled quadrat from Phase 1 supporting key Banksia species attributed to the Banksia Woodlands TEC was rescored as part of the second phase survey (a total of 28 quadrats).

Sampled quadrats were demarcated with a peg (galvanised fence-dropper) at the north-west corner where coordinates were recorded using GPS. During sampling, quadrats were marked by measuring tapes. Within each defined vegetation units, quadrat dimensions were 10 m x 10 m in accordance with the Guidance (EPA 2016a) and were used to characterise all of the intact native vegetation communities (in 'Good' or better condition).

The following information was collected at each quadrat:

- observer
- date
- GPS location (MGA94)
- representative photograph
- soil type and colour
- topography
- vegetation condition/degradation/disturbances (e.g. grazing, weed invasion, fire)
- flora species observed, including average height and projected foliage cover of dominant species within each stratum
- vegetation community, described in accordance with Level 5 of the National Vegetation Information System (NVIS)
- vegetation condition, assessed against the currently accepted scale; an adaptation of the Keighery (1994) condition scale.

Observations and opportunistic data collection were also carried out continuously within and throughout the survey area and track logs of all personnel were captured at all times, to demonstrate survey effort and site coverage.

The Phase 1 field assessment also included targeted searches for Threatened and Priority flora potentially supported by the survey area, which were targeted during traverses. Selective targeted searching was also



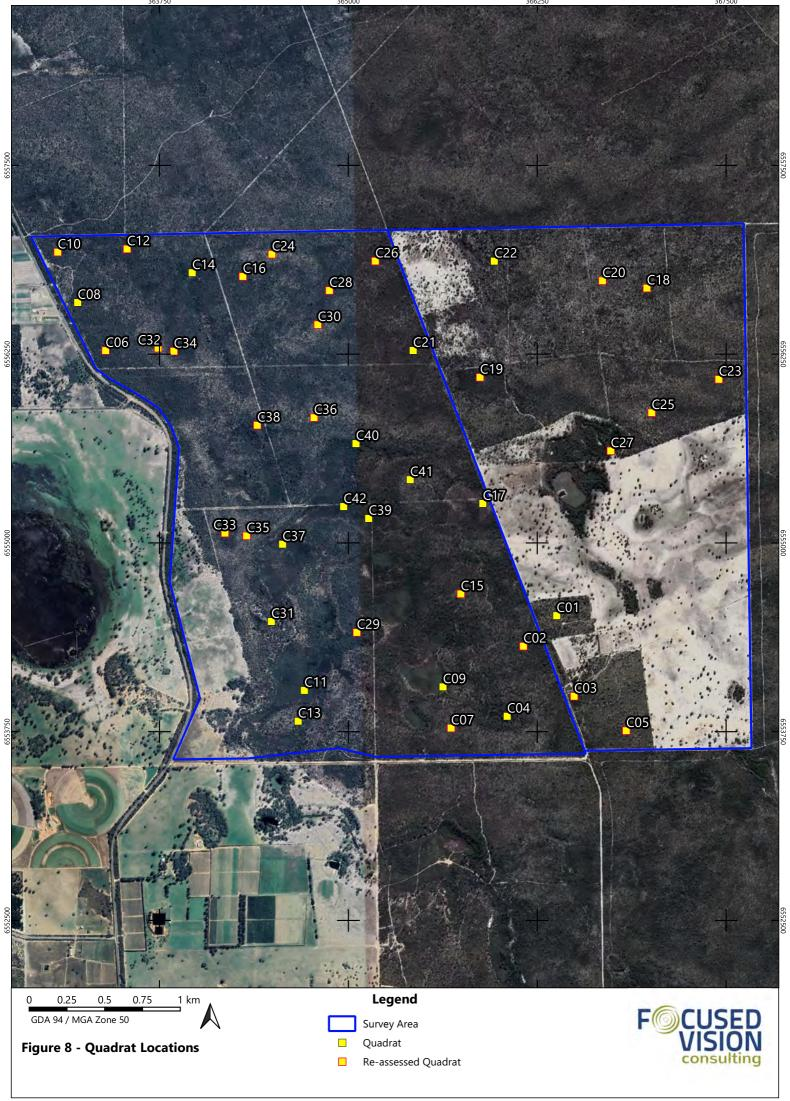
carried out during the Phase 2 survey, traversing between quadrats that were rescored and in limited additional areas as appropriate, depending on flowering times and preferred habitats of target species. Habitat preferences for all target species were determined during the desktop assessment and study planning tasks, to enable targeted searching in the field. Any observed flora suspected to be Threatened or Priority was marked using GPS-enabled devices to enable inclusion in the report maps and spatial data layers.

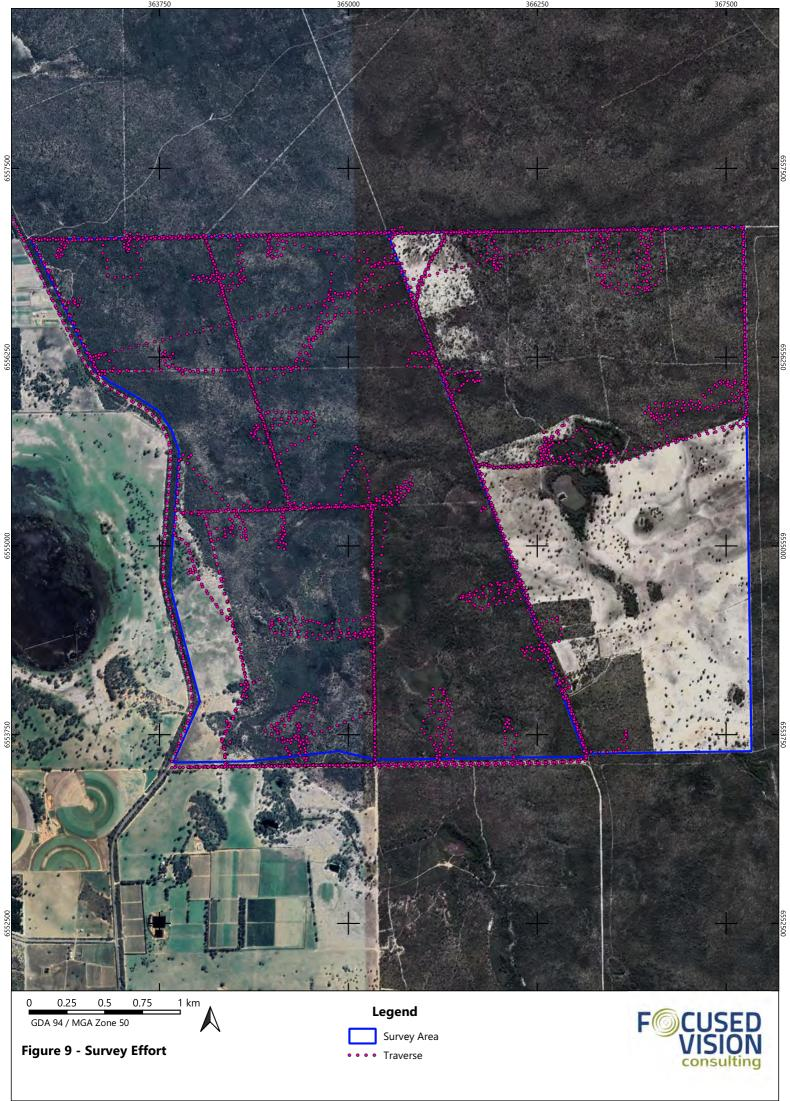
All traverses of all field personnel were logged using GPS-enabled devices, to demonstrate survey effort and these combined track logs are presented in **Figure 9**.

Multiple sampling events within the optimal flowering period (spring) during October and November enabled the capturing of species that may not have been present during the initial phase, particularly annuals and other late spring flowering species considered likely to be present during Phase 2.

The flora and vegetation data recorded during both field assessment phases from the combination of quadrats and continuous opportunistic observations contributed to the flora inventory for the survey area. The vegetation units of the survey area have been defined by data collected within quadrats and opportunistically between, and how they relate to other environmental features such as soil type and landform. A map of the vegetation units was then developed using GIS and is presented in this report.

Vegetation condition was assessed using the current bushland condition scale which is an adaptation of Keighery (1994) scale, as described in EPA (2016a). The spatial extent of the varying vegetation condition was mapped using GIS and is presented in this report.







### 4.2.2 Fauna Assessment

A basic fauna assessment was conducted by staff from Bamford Consulting Ecologists (BCE), Dr Jamie Wadey (Zoologist/Ecologist) and Jake Bamford (Technician) on 25 October 2021. The field fauna assessment focused on habitat mapping, opportunistic fauna observations and a targeted survey for relevant fauna species of conservation significance and their habitats, in particular, Black-Cockatoo habitats (foraging, breeding and roosting). Fauna species and direct evidence (signs) of fauna activity, such as scats, tracks, diggings, skeletons or calls were continuously searched for and recorded whilst on site.

The fauna and fauna habitat assessments were recorded and reported in accordance with:

- Environmental Protection Authority (EPA) (2020) *Technical Guidance Terrestrial Fauna Surveys for Environmental Impact Assessment*
- Department of Sustainability, Environment, Water, Population and Communities (DSEWPaC) (2012) EPBC
   Act referral guidelines for three threatened black cockatoo species: Carnaby's cockatoo (endangered)
   Calyptorhynchus latirostris, Baudin's cockatoo (vulnerable) Calyptorhynchus baudinii, Forest red-tailed
   black cockatoo (vulnerable) Calyptorhynchus banksii naso
- Department of the Environment and Energy (DEE) (2017a) Revised draft referral guideline for three threatened black cockatoo species: Carnaby's Cockatoo, Baudin's Cockatoo and the Forest Red-tailed Black Cockatoo. Department of the Environment and Energy
- Species nomenclature and conservation status were consistent with the current (November 2021) WAM version of Checklist of the vertebrates of Western Australia (WAM 2021).

The fauna habitat assessment was determined through identifying vegetation and substrate associations (VSAs) within the survey area through combining vegetation types, landform and soils/substrate present. Several VSA sites were sampled, where the following information was recorded:

- GPS Location (GDA94, zone 50)
- Dominant species and projected percent foliage cover in three strata; ground layer, mid layer and upper layer
- Weed percentage cover if present
- Leaf litter percent cover
- Bare ground percent cover
- Soil substrate
- Vegetation condition based on Keighery (1994) condition scale
- Representative photograph
- Fauna refuges (i.e. prominent fallen logs, rock piles, dense understorey etc.)
- Tree deaths (approximate number/hectare).

Targeted searches for the Black-striped Snake were conducted at every VSA sample site. This involved personnel raking leaf litter of a 2 m x 2 m area to search for the species.

## 4.2.3 Locally Rare Species

Particular attention was given to birds known to be declining on the Swan Coastal Plain. Many species of Passerine birds (perching birds) have declined on the Swan Coastal Plain since European settlement, particularly insectivorous and nectivorous species. Some of these species, such as robins, whistlers, thornbills, fairy-wrens, rufous treecreeper, grey shrike-thrush and some honeyeaters are now largely absent from their previous range (Government of Western Australian 2000).



#### 4.2.4 Black-Cockatoo Habitat Assessment

The survey area was traversed on foot and surveyed in detail, to observe and record all suitable foraging, roosting and breeding habitat for the Carnaby's Black-Cockatoo and the Forest Red-tailed Black-Cockatoo (collectively referred to as Black-Cockatoos hereafter) as summarised in **Table 10**. As the survey site is located outside the distribution for Baudin's Black-Cockatoo, a habitat assessment was not conducted for this species.

Table 10 - Black Cockatoo Habitats Surveyed

Habitat	Examples
Foraging habitat	Food source plants for Black-Cockatoos include jarrah, marri, Proteaceous species such as <i>Banksia, Hakea</i> and <i>Grevillea</i> , and other native species such as <i>Allocasuarina, Anigozanthos.</i> Introduced species are also included, such as Pines ( <i>Pinus</i> spp.) and Cape Lilac ( <i>Melia azedarach</i> ), <i>Erodium</i> spp. and various species grown for fruit, nuts and seeds which grow in native shrubland, heathland, woodland or forest and agricultural areas.
Night roosting habitat	These habitats include suitable trees ( <i>Eucalyptus</i> or <i>Corymbia</i> ) within or near riparian environments or natural or artificial water sources.
Breeding/nesting habitat	Any patch of woodland or forest that contains <i>Eucalyptus</i> or <i>Corymbia</i> trees with either a diameter at breast height of greater than 500 mm or with suitable nest hollows. More specifically, all individual trees observed to support suitable hollows within the survey area.

Active searches for evidence of Black-Cockatoo activity (e.g. chewed eucalypt or marri nuts) and therefore habitat, were undertaken throughout the survey area. Where observed, the following information was recorded:

- GPS Location (GDA94, zone 50)
- Black-Cockatoo species if possible
- Species of tree nut
- Estimate of age since activity.

# 4.2.4.1 Black-Cockatoo Foraging Habitat

Foraging habitat for Black-Cockatoos is given a score out of ten to indicate quality. The scoring system used was developed by BCE, in consultation with DAWE. Details of the scoring system are summarised here, comprising of:

- a score out of six for vegetation composition, condition and structure in accordance with Table 11
- a score out of three for site context, in accordance with Table 12
- a score out of one for stocking rate (Black-Cockatoo species density)
- moderation of the scores for context and stocking rate as appropriate.

The resulting total score reflects the quality of Black-Cockatoo foraging habitat and allows application of the Commonwealth biodiversity offsets calculator (DSEWPaC 2012).

The vegetation composition score is based on the presence, density/abundance, condition and proportions of food source plants for the relevant species of Black-Cockatoo. A selection of key examples applicable to each of the scores for the two Black-Cockatoo species assessed is presented in **Table 11**.



Table 11 - Scoring System for the Assessment of Foraging Value of Vegetation for Black-Cockatoos

Canno	Description of	Vegetation
Score	Carnaby's Black-Cockatoo	Forest Red-tailed Black-Cockatoo
0	No foraging value. No po Examples would be salt lakes, grass,	
1	<ul> <li>Negligible to low foraging value. Examples:</li> <li>Scattered specimens of known food plants but projected foliage cover of these is &lt;2%. This could include urban areas with scattered foraging trees.</li> <li>Paddocks that are lightly vegetated with melons or other known food-source weeds (e.g. <i>Erodium</i> spp.) that represent a short-term and/or seasonal food source.</li> <li>Blue gum plantations (foraging by Carnaby's Black-Cockatoos has been reported but appears to be unusual).</li> </ul>	Negligible to low foraging value. Scattered specimens of known food plants but projected foliage cover of these <1%. Could include urban areas with scattered foraging trees.
2	<ul> <li>Low foraging value. Examples:</li> <li>Shrubland in which species of foraging value, such as shrubby banksias, with &lt;10% projected foliage cover.</li> <li>Open eucalypt woodland/mallee of small-fruited species.</li> <li>Paddocks densely vegetated with melons or other known food-source weeds (e.g. <i>Erodium</i> spp.) that represent a short-term and/or seasonal food source.</li> </ul>	<ul> <li>Low foraging value. Examples:</li> <li>Woodland with scattered specimens of known food plants (e.g. marri, jarrah or sheoak) 1-5% projected foliage cover.</li> <li>Urban areas with scattered food plants such as Cape Lilac, <i>Eucalyptus caesia</i> and <i>E. erythrocorys</i>.</li> </ul>
3	<ul> <li>Low to Moderate foraging value. Examples:</li> <li>Shrubland in which species of foraging value, such as shrubby banksias, have 10-20% projected foliage cover.</li> <li>Woodland with tree banksias 5-20% projected foliage cover.</li> <li>Eucalypt Woodland/Mallee of small-fruited species.</li> <li>Eucalypt Woodland with marri &lt;10% projected foliage cover.</li> </ul>	<ul> <li>Low to Moderate foraging value. Examples:</li> <li>Eucalypt Woodland with known food plants (especially marri and jarrah) 5-20% projected foliage cover.</li> <li>Parkland-cleared, Eucalypt Woodland/Forest with known food plants 10-40% projected foliage cover (poor long-term viability without management).</li> <li>Younger areas of (managed) revegetation with known food plants 10-40% projected foliage cover (establishing food sources with good long-term viability).</li> </ul>
4	<ul> <li>Moderate foraging value. Examples:</li> <li>Woodland/low forest with tree banksias (of key species <i>B. attenuata</i> and <i>B. menziesii</i>) 20-40% projected foliage cover.</li> <li>Kwongaan/ Shrubland in which species of foraging value, such as shrubby banksias, have 20-40% projected foliage cover.</li> <li>Eucalypt Woodland/Forest with marri 20-40% projected foliage cover.</li> </ul>	<ul> <li>Moderate foraging value. Examples:</li> <li>Marri-jarrah Woodland/Forest with 20-40% projected foliage cover.</li> <li>Marri-jarrah Forest with 40-60% projected foliage cover but vegetation condition reduced due to weed invasion and/or some tree deaths.</li> <li>Sheoak Forest with 40-60% projected foliage cover.</li> </ul>
5	<ul> <li>Moderate to High foraging value. Examples:</li> <li>Banksia Low Forest (of key species <i>B. attenuata</i> and <i>B. menziesii</i>) with 40-60% projected foliage cover.</li> <li>Banksia Low Forest (of key species <i>B. attenuata</i> and <i>B. menziesii</i>) with &gt;60% projected foliage cover but vegetation condition reduced due to weed invasion and/or some tree deaths.</li> <li>Pine plantations with trees more than 10 years old.</li> </ul>	<ul> <li>Moderate to High foraging value. Examples:</li> <li>Marri-jarrah Forest with 40-60% projected foliage cover.</li> <li>Marri-jarrah Forest with &gt;60% projected foliage cover but vegetation condition reduced due to weed invasion and/or some tree deaths.</li> <li>Sheoak Forest with &gt;60% projected foliage cover.</li> </ul>



Score	Description of Vegetation								
Score	Carnaby's Black-Cockatoo	Forest Red-tailed Black-Cockatoo							
6	<ul> <li>High foraging value. Example:</li> <li>Banksia Low Forest (of key species <i>B. attenuata</i> and <i>B. menziesii</i>) with &gt;60% projected foliage cover and vegetation condition good with low weed invasion and/or low tree deaths (indicating it is robust and unlikely to decline in the medium term).</li> </ul>	High foraging value. Example:  Marri-jarrah Forest with >60% projected foliage cover and vegetation condition good with low weed invasion and/or low tree deaths (indicating it is robust and unlikely to decline in the medium term).							

Vegetation characteristic scores of  $\leq 2$  are not further analysed for context and species presence (stocking rate), as such habitat is considered to be of negligible foraging value.

The site context score is species-specific as it depends upon factors such as the vegetation type and extent, and the presence of breeding birds. Scores for site context are guided by **Table 12**, noting that 'local area' is defined as within a 15 km radius of the centre point of the survey area. To assign a score for site context, a maximum score of three is applied where foraging habitat is known or found to support breeding birds, or it can also be applied in fragmented landscapes where there is little foraging habitat remaining and thus what is left has a high contextual value.

Table 12 - Key to Black-Cockatoo Site Context Score for Foraging Habitat Quality

Site Context Score	Existing Native Vegetation within the 'Local Area' that the Survey Area Represents (%)				
	'Local' Breeding Known/Likely	'Local' Breeding Unlikely			
3	> 5	> 10			
2	1 - 5	5 - 10			
1	0.1 - 1	0.1 - 5			
0	< 0.1	< 0.1			

The score for stocking rate/species density (0 or 1), is based upon the relevant Black-Cockatoo species being either abundant or low and is species-specific. A score of 1 is applied where the species is seen or known to occur/reported regularly and/or there is abundant foraging evidence. 'Regularly' is considered to be when the species is seen at intervals of every few days or weeks for at least several months of the year. A score of 0 is applied when the species is recorded or reported very infrequently and there is little or no foraging evidence.

# 4.2.4.2 Black-Cockatoo Potential Breeding Habitat

The existing referral guidelines list certain tree species as typical and preferred breeding habitat for each of the three species of Black-Cockatoo (DSEWPaC 2012); however, some evidence suggests that Black-Cockatoos breed and nest in any trees that are sufficiently large and provide suitable hollows (Mike Bamford, pers. comm.). Therefore, all large eucalypts within the survey area were inspected and recorded for breeding habitat suitability and the presence of hollows. Nesting or potential nesting trees were assigned a rank as per **Table 13**.



#### Table 13 - Potential Black-Cockatoo Breeding Tree Categories

Rank	Description of Tree and Hollows/ Activity
0	Tree of DBH ≥ 500 mm but not tall and no hollows or potential for hollows.
1	Active nest observed; bird seen entering or emerging from hollow.
2	Hollow of suitable size and angle (i.e. near-vertical) visible with chew marks around entrance.
3	Potentially suitable hollow visible but no chew marks present; or potentially suitable hollow present (as suggested by structure of tree, such as large, vertical trunk broken off at a height of >10 m).
4	Tree with large hollows or broken branches that might contain large hollows, but hollows or potential hollows are unsuitable (not vertical or near-vertical as preferred by Black-Cockatoos).
5	Tree of DBH $\geq$ 500 mm (300 mm for salmon gum and wandoo) but lacking large hollows or broken branches that might have large hollows; a tree with more or less intact branches and a spreading crown.
Х	Tree with potentially suitable hollow but has been colonised by feral honeybees ( <i>Apis mellifera</i> ), and therefore rendered unusable, the nest-tree rank is preceded by 'x' (e.g. x2, x3, x4).

Where nesting or potential nesting trees were identified the following information was recorded:

- GPS Location (GDA94, zone 50)
- Species
- DBH
- Status (alive or dead)
- Rank.

#### 4.2.4.3 Black-Cockatoo Roosting Habitat

Roosting habitat was assessed and mapped based on tree species and their proximity to water sources, combined with knowledge or literature review regarding known roost sites. Roosting habitat was considered to be tall trees within approximately 2 km of water sources. A review of DBCA databases regarding known and suspected Black-Cockatoo habitat was also undertaken to assist in identifying if the survey area is known to support, or may support, roosting habitat (DBCA 2021f).

#### 4.3 DATA PROCESSING/ANALYSIS AND REPORTING

Following completion of the desktop and field assessments, all information and collected field data were collated, ready for analysis and reporting.

Flora identifications were undertaken by several of FVC's botanical taxonomists, listed in **Section 8**. Flora taxonomy and nomenclature followed current protocols of the WA Herbarium (1998-).

As per the recommendations of the EPA (2008), the nomenclature and taxonomic order presented in this report for fauna are based on the Western Australian Museum's (WAM) current (November 2021) version of *Checklist of the vertebrates of Western Australia* (WAM 2021).

Floristic data analysis was carried out for all flora quadrat data utilising PATN™ multivariate cluster analysis of species presence/absence to determine similarities between each quadrat. An association matrix of the Bray-Curtis coefficient was generated from the presence and absence site by species matrix using the software. The



resultant dendrogram identified clusters of the quadrats which were then grouped into vegetation units and described at NVIS Level V.

The qualitative vegetation unit descriptions and species composition were able to be considered as potentially representative of the significant ecological communities resulting from the desktop assessment. Diagnosis of potential TEC vegetation within the survey area was also carried out in direct reference to the relevant Conservation Advice and other available information.

Floristic Community Types (FCTs) classify vegetation based on a combination of species composition, structure and the landform on which they occur. The FCTs of the Swan Coastal Plain have been defined as part of a range of studies, with the main references for these being Gibson *et al.* (1994) and Keighery *et al.* (2012). Floristic analysis of recorded quadrat data was assessed against the complete Gibson *et al.* (1994) and Keighery *et al.* (2012) datasets for Floristic Community Types (FCTs). Species presence/absence analysis and multivariate cluster analysis using PATN™ was conducted in an attempt to infer and assign FCTs. Nomenclature for all species within the Gibson *et al.* (1994) and Keighery *et al.* (2012) datasets were updated to correlate with current nomenclature of recorded flora species within the survey area. An inferred FCT was assigned to each vegetation unit based on the clusters in the resulting dendrogram.

Draft vegetation mapping was also used as a basis for habitat mapping, which was then able to consider the presence of habitat for conservation-significant fauna species.

All relevant data and results from the desktop and field assessments were collated or digitised in GIS, to enable the preparation of the suite of figures presented in this report.

All spatial data has been prepared as ESRI shapefiles that meet the protocols of the Index of Biodiversity Surveys for Assessment (IBSA) initiative.

This report has been prepared by suitably qualified and experienced professionals, including those who led the field studies, in accordance with relevant guidelines.

#### 4.4 SURVEY LIMITATIONS

The current assessment was assessed against limitations imposed by many variables as outlined in the Technical Guidance – Flora and Vegetation Surveys for Environmental Impact Assessment (EPA 2016a) and *Technical Guidance – Terrestrial Fauna Surveys for Environmental Impact Assessment* (EPA 2020) (**Table 1414**).

**Table 14 – Potential Survey Limitations and Constraints** 

Aspect	Constraint?	Commentary
Availability of regional data, previously available information	No	A wealth of data, literature and other information is available for sites within the Perth metropolitan area and its outskirts, such as the study area DBCA database search results are evidence of the high volume of records that exist for the study area and surrounds.
Scope (detail)	No	A two phase, detailed flora and vegetation assessment was carried out in accordance with EPA (2016a). A total of 42 quadrats were sampled across the survey area, with 28 quadrats with appropriate <i>Banksia</i> spp Resampled in phase 2. This level of survey detail was more than adequate for the assessment of floristic values.  Appropriately, the fauna assessment scope focused on identifying fauna habitat and targeted survey for Black-Cockatoo habitats, since it is a key species of relevant to the region.



Aspect	Constraint?	Commentary
Competency/ Experience of personnel	No	All of the personnel undertaking the field assessment, flora identifications, data analysis, vegetation mapping and reporting are experienced botanists, with specialist skills in their respective fields. All botanists have a minimum of three (and up to 40) years' experience. Senior Botanist, Jeni Alford, who undertook phase one of the field flora and vegetation survey has more than 40 years' experience in undertaking botanical surveys.  The basic fauna survey and targeted Black-Cockatoo habitat assessment was led out by a Zoologist, Dr Jamie Wadey, who meets the Commonwealth DEE's requirements for such surveys.
Survey effort/detail/ intensity	No	Similarly, as per the 'scope (detail)' aspect above, the detailed flora and vegetation assessment was more than adequate for the assessment of floristic values in the survey area which is potentially in a threatened ecological community. With a large area of good quality remnant vegetation sampling a minimum of three quadrats per vegetation units was applied. The fauna assessment a basic fauna and targeted survey for Black-Cockatoo habitats was at an appropriate level of detail.
Seasonal timing and climatic conditions	Somewhat	The field assessment were conducted during the months of October and November (spring), which is the optimal season for biological surveys on the Swan coastal Plain. A two-phase floristic survey allows the recording of flora that would otherwise absent during only a single phase assessment.  Certain timing is necessary to confirm Black-Cockatoo use of habitats, e.g. at dusk during March to April to observed flocks coming in to roost and during December to January to observe chicks in nests and confirm breeding trees. However, initial surveys as per the scope are not seasonally constrained, with Black-Cockatoo activity noted outside the survey area. No such follow-up surveys (seasonally constrained) have been determined to be required. Weather during the fauna survey was sub-optimal, due to rainfall at the time. However, all relevant fauna values are considered to have been recorded.
Access	No	The majority of the survey area is easily accessible, with several quality artery tracks running through the survey area. Where private property exists, some areas were not accessible; however, imagery clearly presents these areas as degraded paddocks.
Mapping reliability	No	The mapping has been prepared at a scale based on ground-truthed areas, with limited extrapolation given the good accessibility for most of the survey area. Therefore, mapping reliability based on scale is considered high.
Disturbances	No	Only a small proportion of the survey area is completely degraded with the majority existing on Lot 8037 where paddocks, livestock and infrastructure are present. This degradation does not impede the quality of remnant vegetation in rest of the survey area, with only adjacent vegetation showing signs of historical disturbance and weed presence.
Survey completeness	No	The survey was completed to a high level of detail. Most areas were accessible and data and other information for the region is abundant.
Proportion of fauna identified, recorded and/or collected	Somewhat	A high proportion of the 20 fauna species identified were birds, with two mammals (invasive) and no reptiles observed. The proportion of fauna recorded and determined as likely to occur (199 species), based on the expected assemblage is considered adequate. As the fauna survey was basic and animals are transient, it is unexpected to record a high diversity of species. However, additional survey effort during different seasons would likely to increase recorded diversity within the survey area.



# 5 RESULTS

#### 5.1 DESKTOP ASSESSMENT

## 5.1.1 Threatened and Priority Flora

A review of the NatureMap Species Report (DBCA 2021b) (**Appendix A**), the PMST Report (DAWE 2021d) (**Appendix B**) and DBCA database search (DBCA 2021c) identifying a total of 67 Threatened and/or Priority flora species previously recorded in the survey area (**Appendix C**). By considering species previous known locations (**Figure 10**) and likely habitat present within the survey area, a pre-survey assessment determined that 15 species were unlikely to occur (**Appendix C**), 45 may occur and seven are considered likely to occur (**Table 15**). The seven species likely to occur include:

- Eucalyptus argutifolia (T)
- Goodenia xanthotricha (P2)
- Hakea oligoneura (P2)
- Leucopogon squarrosus subsp. trigynus (P2)
- *Isopogon autumnalis* (P3)
- Leucopogon sp. Yanchep (M. Hislop 19896) (P3)
- Dodonaea hackettiana (P4).



Table 15 – Threatened and Priority Flora Potentially Occurring within the Survey Area

	Cons.	Status				_
Species	ЕРВС	WA	Description	Preferred Habitat	Likelihood of Occurrence	Source
Chorizema varium	EN	Т	Low, erect to spreading shrub growing to 0.3 m high with long, hairy branches. Produces flowers with yellow, orange and red parts in erect, dense clusters from September to October (possibly June).	Sandy soil. Coastal heath with limestone, hills and outcrops.	May occur – Suitable habitat. Previous specimen located approximately 17 km from survey area.	1, 2, 3
Drakaea elastica	EN	Т	Tuberous, perennial herb growing to 0.1-0.3 m high with a single bright green, glossy, prostrate heart-shaped leaf. Produces distinctive flower with red and green-yellow parts from October to November.	Bare patches of white or grey sandy soils. Low-lying situations adjoining winter-wet swamps.	May occur – Suitable habitat. Previous specimen located approximately 7 km from survey area.	1, 2, 3
Lepidosperma rostratum	EN	Т	Rhizomatous, tufted perennial grass-like sedge growing to 0.5 m high. Produces brown flowers in narrow, spike-like inflorescence and fruits in June to August.	Peaty sand, sand, clayey soils. Winter wet swamps.	<b>May occur</b> – Suitable habitat. Previous specimen located approximately 8 km from survey area.	1, 2, 3
Paracaleana dixonii	EN	Т	Tuberous perennial herb growing to 0.2 m high with single, linear leaf. Produces 1-2 distinct flower with green, brown and yellow parts from October to January.	Grey sand, sometimes with gravel. Flats and slopes.	<b>May occur</b> – Suitable habitat. Previous specimen located approximately 14 km from survey area.	1, 2, 3
Anigozanthos viridis subsp. terraspectans	VU	Т	Small, rhizomatous perennial herb growing to 0.2 m high. Produces paw like yellow-green flowers from August to December on 0.1-0.15 m stems. Distinguished from A. v. ssp. Virdis by having shorter flowering stems and smaller, narrower flowers.	Grey-yellow sand, clay loam soils. Winter wet depressions and drainage lines.	<b>May occu</b> r – Suitable habitat. Previous specimen located approximately 15 km from survey area.	1, 2, 3
Eucalyptus argutifolia	VU	Т	Mallee with smooth grey to pale coppery bark growing to 2-4 m high. Produces white flowers from March to April.	Grey sand soil. Limestone outcrops, ridges and breakaways.	<b>Likely to occur</b> - Suitable habitat. Previous specimen located approximately 12 km from survey area.	1, 2, 3
Banksia mimica		Т	Prostrate, lignotuberous shrub growing to 0.15-0.4 m high with leaves growing up to 0.4 m long. Produces yellowbrown flowers from December to February.	White or grey sand, sandy loam soils over laterite. Slopes and flats.	<b>May occur</b> – Suitable habitat. Previous specimen located approximately 16 km from survey area.	1, 2
Macarthuria keigheryi		Т	Small, erect shrub growing to 0.4 m high with bright yellow to green stems. Leaves mainly at the base of stems and on young growth. Produces flowers with white and green parts from September to December and February to March.	Open patches of white or grey sandy soil. Winter wet depressions, jarrah and banksia woodlands.	May occur – Suitable habitat. Previous specimen located approximately 13 km from survey area.	1, 2
Marianthus paralius		Т	Prostrate, scrambling to climbing, woody shrub with twining stems. Produces red flowers from September to November.	White sandy soil over limestone. Limestone ridges, coastal cliffs and limestone outcropping.	<b>May occur</b> – Suitable habitat. Previous specimen located approximately 19 km from survey area.	1



	Cons.	Status				
Species	ЕРВС	WA	Description	Preferred Habitat	Likelihood of Occurrence	Source
Baeckea sp. Limestone (N. Gibson & M.N. Lyons 1425)		P1	Compact shrub growing to 1.2 m high. Produces pink or pale pink to white flowers from September to December.	Grey, yellow sandy soil with limestone. Hills and outcrops.	<b>May occur</b> – Suitable habitat. Previous specimen located approximately 19 km from survey area.	1
Grevillea evanescens		P1	Erect, robust shrub growing to 3-4 m high. Produces red flowers from July to November.	Brown clayey loam, sandy loam soils. Winter wet depressions and drainage lines, swamps.	<b>May occur</b> – Suitable habitat. Previous specimen located approximately 5 km from survey area.	1, 2
Dampiera tephrea		P2	Erect perennial herb or shrub growing to 0.6 m high. Produces blue/purple flowers from August to October.	Sand, gravelly loam soils often over limestone. Flats, sloping breakaways, riverbanks.	<b>May occur</b> – Suitable habitat. Previous specimen located approximately 17 km from survey area.	1, 2
Eryngium pinnatifidum subsp. umbraphilum (G.J. Keighery 13967)		P2	Tuberous, perennial herb growing to 0.5 m high. Produces blue or white flowers from October to November.	Sandy clay soil. Wetlands, winter wet flats.	<b>May occur</b> – Suitable habitat. Previous specimen located approximately 17 km from survey area.	1, 2
Goodenia xanthotricha		P2	Erect shrub growing to 0.9 m high. Produces blue flowers from November to March.	Sandy clay, sand. Hilltops, slopes and flats, sometimes with laterite rocks.	<b>Likely to occur</b> – Suitable habitat. Previous specimen located approximately 11 km from survey area.	1, 2
Hakea oligoneura		P2	Densly branched shrub growing to 1.5-2 m high. Produces white flowers from August to September.	Grey-brown sandy soil with limestone. Ridges, limestone outcrops, slopes.	<b>Likely to occur</b> – Suitable habitat. Previous specimen located approximately 15 km from survey area.	1, 2
Haloragis aculeolata		P2	Slender erect perennial herb growing to 0.4 m high. Produces green flowers from September to December.	Sand, loam or clay soils, sometimes over limestone. Winter-wet areas, flats and slopes.	May occur – Suitable habitat. Previous specimen located approximately 18 km from survey area.	1
Hypocalymma sp. Cataby (G.J. Keighery 5151)		P2	Erect, spreading shrub, 0.5-1 m high, to 1 m wide. Produces white flowers in August.	Grey sand.	<b>May occur</b> – Suitable habitat. Previous specimen located approximately 9 km from survey area.	1, 2
Lepyrodia curvescens		P2	Dioecious, shortly creeping, tufted rhizomatous herb growing to 0.24-0.4 m high. Produces dark red-purple flowers from September to November.	Grey sandy loam, sand, clayey sand soils with laterite. Seasonally inundated swampland, low rises and slopes.	<b>May occur</b> – Suitable habitat. Previous specimen located approximately 18 km from survey area.	1
Leucopogon squarrosus subsp. trigynus		P2	Erect shrub growing to 0.7 m high. Produces white flowers from June to October.	Sandy soil. Low-lying flats and slopes.	<b>Likely to occur</b> – Suitable habitat. Previous specimen located approximately 9 km from survey area.	1, 2



	Cons.	Status				
Species	ЕРВС	WA	Description	Preferred Habitat	Likelihood of Occurrence	Source
Schoenus Ioliaceus		P2	Small, annual sedge growing to 0.06 m high.	Sandy soils. Winter-wet depressions.	<b>May occur</b> – Suitable habitat. Previous specimen located approximately 18 km from survey area.	1
Arnocrinum drummondii		P3	Rhizomatous, perennial, herb, 0.15-0.5 m high. Produces purple flowers, Sep to Dec.	White or yellow sand.	<b>May occur</b> – Suitable habitat. Previous specimen located approximately 19 km from survey area.	1
Babingtonia urbana		Р3	Erect to sprawling shrub growing to 0.5 m high. Produces pink flowers from October to March.	Brown clay loam, sandy soils. Flats and winter wet depressions.	<b>May occur</b> – Suitable habitat. Previous specimen located approximately 16 km from survey area.	1, 2
<i>Banksia dallanneyi</i> subsp. <i>pollosta</i>		P3	Prostrate, sprawling, lignotuberous shrub growing to 0.3 m high. Produces flowers with brown, yellow and orange parts from August to September.	Grey, yellow sandy soil. Hilltops, slopes and flats.	<b>May occur</b> – Suitable habitat. Previous specimen located approximately 8 km from survey area.	1, 2
Conostylis bracteata		P3	Tufted, rhizomatous perennial grass like herb growing to 0.2-0.4 m high. Produces yellow flowers from August to November.	Sandy soil. Dunes, sometimes with limestone outcropping.	<b>May occur</b> – Suitable habitat. Previous specimen located approximately 13 km from survey area.	1, 2
Desmocladus biformis		P3	Rhizomatous, densely tufted perennial, herb (sedge-like) growing 0.1 to 0.2 m high. Produces flowers from September to October.	Sand, sandy clay, lateritic soils. Dry sites.	<b>May occur</b> – Suitable habitat. Previous specimen located approximately 16 km from survey area.	1, 2
Dillwynia dillwynioides		P3	Decumbent or erect shrub growing between 0.3-1.2 m high. Produces flowers with red, orange and yellow parts from August to December.	Sand, loam, clay soils. Seasonally wet depressions, wetlands.	<b>May occur</b> – Suitable habitat. Previous specimen located approximately 10 km from survey area.	1, 2
Haemodorum loratum		Р3	Bulbaceous, erect perennial herb growing between 0.45-1.2(-2) m high. Produces black-dark green flowers from October to November.	Sand. Slopes and flats.	<b>May occur</b> – Suitable habitat. Previous specimen located approximately 12 km from survey area.	1, 2
Hensmania stoniella		P3	Tufted, stilt-rooted perennial, herb, 0.1-0.2 m high. Produces yellow-cream-white flowers, Sep to Nov.	White, grey or lateritic sand, often winter-wet.	<b>May occur</b> – Suitable habitat. Previous specimen located approximately 14 km from survey area.	1, 2
Hibbertia leptotheca		Р3	Small shrub growing to 0.3-0.5 m high. Produces yellow flowers from August to October.	Sand with limestone. Limestone ridges, outcrops, slopes and dunes.	<b>May occur</b> – Suitable habitat. Previous specimen located approximately 20 km from survey area.	1
Isopogon autumnalis		Р3	Erect multi stemmed shrub growing to 0.5 - 1 m high. Produces yellow flowers from February to June.	White, grey, yellow sandy soil with laterite gravel. Flats and slopes, rocky.	<b>Likely to occur</b> - Suitable habitat. Previous specimen located approximately 12 km from survey area.	1



	Cons.	Status				
Species	EPBC	WA	Description	Preferred Habitat	Likelihood of Occurrence	Source
<i>Isotropis cuneifolia</i> subsp. <i>glabra</i>		P3	Rhizomatous perennial herb or shrub growing to 0.2 m high. Produces flowers with yellow, red and orange parts, with distinct venation on the back of the flower, from Aug to Oct.	Sand, brown/black clay loam soils. Winter-wet flats, swamps and low rises.	May occur – Suitable habitat. Previous specimen located approximately 15 km from survey area.	1, 2
<i>Leucopogon</i> sp. Yanchep (M. Hislop 1986)		P3	Erect shrub, 0.15-1 m high, to 0.6 m wide. Produces white/pink flowers, Apr to Jun or Sep.	Light grey-yellow sand, brown loam, limestone, laterite, granite. Coastal plain, breakaways, valley slopes, low hills.	<b>Likely to occur</b> – Suitable habitat. Previous specimen located approximately 4 km from survey area.	1, 2
Persoonia rudis		P3	Erect, often spreading shrub growing to 1 m high. Produces yellow flowers from September to December.	Sandy soil. Hills, slopes and flats, often associated with laterite.	May occur – Suitable habitat. Previous specimen located approximately 15 km from survey area.	1, 2
Petrophile biternata		P3	Stout, rigid, non-lignotuberous shrub, 0.8-1.5 m high. Produces yellow/cream-yellow flowers, Aug to Oct.	Yellow/grey sand & gravel, laterite, quartzite soils. Lateritic ridges, plains.	May occur – Suitable habitat. Previous specimen located approximately 15 km from survey area.	1, 2
<i>Phlebocarya pilosissima</i> subsp. <i>pilosissima</i>		P3	Compactly tufted, rhizomatous perennial grass-like shrub growing to 0.15-0.4 m high. Produces cream-white flowers from August to October.	White or grey sandy soil, sometimes with lateritic gravel. Slopes.	May occur – Suitable habitat. Previous specimen located approximately 13 km from survey area.	1, 2
Pimelea calcicola		P3	Erect to spreading shrub growing to 0.2 to 1 m high. Produces white flowers with some pink from September to November.	Brown sandy loam, white-grey sandy soil associated with limestone. Coastal limestone ridges.	May occur – Suitable habitat. Previous specimen located approximately 13 km from survey area.	1, 2
Platysace ramosissima		P3	Perennial, clumping, multi-stemmed herb growing to 0.3 m high. Produces cream-white flowers from December to January.	Sand, sandy clay soils. Seasonally wet flats, slopes.	May occur – Suitable habitat. Previous specimen located approximately 19 km from survey area.	1
Sarcozona bicarinata		P3	Herbaceous succulent shrubs to 0.1 m high. Produces white flowers in August.	White or grey sand over limestone.	May occur – Suitable habitat. Previous specimen located approximately 20 km from survey area.	1
Stylidium maritimum		P3	Caespitose perennial, herb, 0.3-0.7 m high, Leaves tufted, linear to narrowly oblanceolate, 10-40 cm long, 1-5.5 mm wide, apex acute to mucronate, margin involute, glabrous. Membraneous scale leaves present at base of mature leaves. Scape glandular throughout. Inflorescence paniculate. Produces white/purple flowers, Sep to Nov.	Sand over limestone. Dune slopes and flats. Coastal heath and shrubland, open Banksia woodland.	May occur – Suitable habitat. Previous specimen located approximately 20 km from survey area.	1

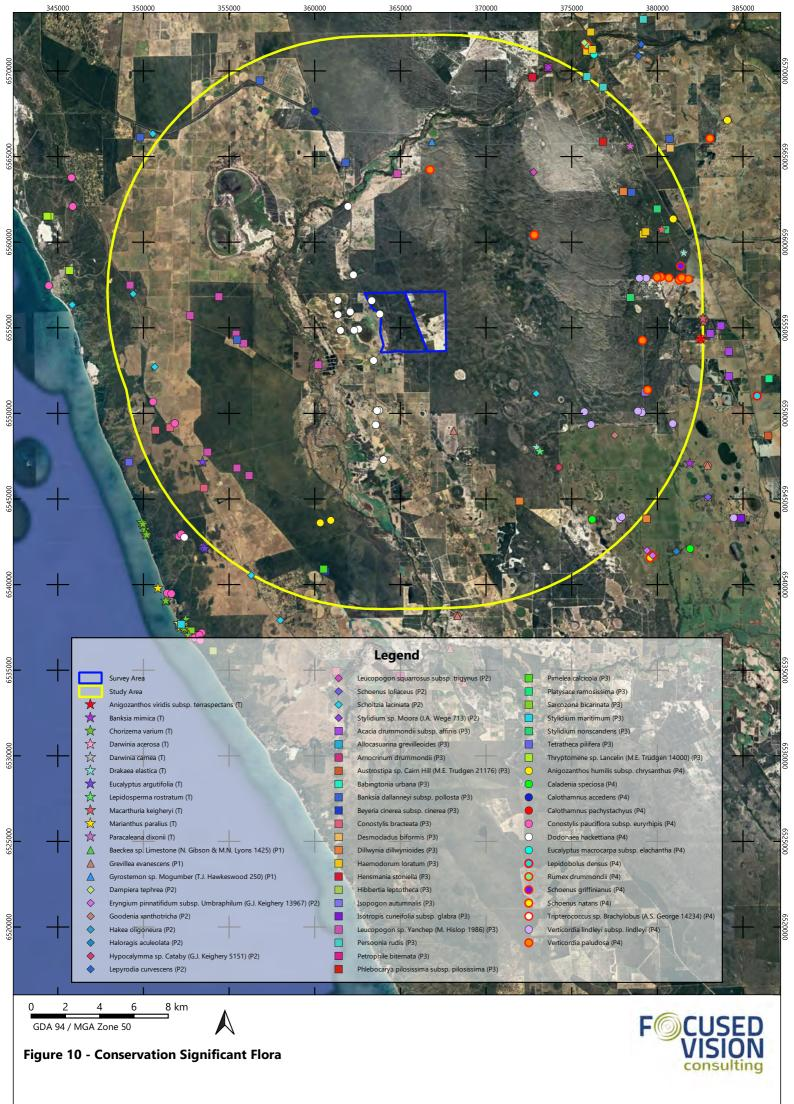


	Cons. Status					
Species	ЕРВС	WA	Description	Preferred Habitat	Likelihood of Occurrence	Source
Stylidium nonscandens		P3	Erect perennial, herb, 0.18-0.46 m high, Leaves in whorls, linear, 0.2-4.2 cm long, 0.4-1.2 mm wide, apex subacute to acute, margin entire, glabrous. Scape glabrous. Inflorescence racemose. Produces pink flowers, Sep to Nov.	Sand over laterite. Hillslopes and crests. Banksia woodland, heath, mallee shrubland.	May occur – Suitable habitat. Previous specimen located approximately 11 km from survey area.	1, 2
<i>Thryptomene</i> sp. Lancelin (M.E. Trudgen 14000)		Р3	Shrub growing to 0.5 m high. Produces pink flowers in September.	Calcareous sand.	<b>May occur</b> – Suitable habitat. Previous specimen located approximately 17 km from survey area.	1
Anigozanthos humilis subsp. chrysanthus		P4	Rhizomatous perennial herb growing to 0.4 (0.8) m high. Produces yellow paw like flowers from July to October.	Grey, yellow sandy soil. Flats and undulating plains.	<b>May occur</b> – Suitable habitat. Previous specimen located approximately 10 km from survey area.	1, 2
Caladenia speciosa		P4	Tuberous perennial herb growing to 0.2 m high with single, hairy, erect leaf 15-25 cm long. Produces up to 3 white flowers with red tinges from September to October.	Sand and loamy soils. Slopes and flats, swampy areas.	May occur – Suitable habitat. Previous specimen located approximately 13 km from survey area.	1, 2
Conostylis pauciflora subsp. euryrhipis		P4	Dense, rhizomatous perennial grass like herb growing to 0.2 m high with sinuous leaves. Produces yellow flowers from August to October.	Sandy soil. Limestone ridges, dunes, slopes and flats.	<b>May occur</b> - Suitable habitat. Previous specimen located approximately 13 km from survey area.	1, 2
Dodonaea hackettiana		P4	Erect shrub or tree growing to 1-5 m high. Produces yellow flowers with green and red parts mainly between July to October.	Sandy soils, associated with limestone outcropping. Limestone ridges, slopes and dunes.	<b>Likely to occur</b> – Suitable habitat. Previous specimen located within survey area.	1, 2
Eucalyptus macrocarpa subsp. Elachantha		P4	(Spreading or sprawling mallee), 0.8-4 m high, bark smooth, grey over salmon pink. Produces red-pink flowers, Aug to Sep or Nov to Dec.	White or grey sand over laterite. Hillslopes, ridges, sandplains.	May occur – Suitable habitat. Previous specimen located approximately 16 km from survey area.	1, 2
Lepidobolus densus		P4	Rhizomatous, caespitose perennial sedge growing to 0.4 m high.	Sand, occasionally with lateritic gravel. Flats, slopes and sandplains.	<b>May occur</b> – Suitable habitat. Previous specimen located approximately 19 km from survey area.	1
Rumex drummondii		P4	Erect perennial herb growing to 0.9 m high. Produces cream flowers turning reddish from August to November.	Sandy clay, peaty soils. Winterwet areas, creeklines and disturbed areas.	<b>May occur</b> – Suitable habitat. Previous specimen located approximately 17 km from survey area.	1, 2
Schoenus griffinianus		P4	Small, tufted perennial grass-like herb growing to 0.1 m high. Produces brown flowers from September to October.	White/grey sandy soil. Undulating plains, depressions.	May occur – Suitable habitat. Previous specimen located approximately 14 km from survey area.	1, 2



Cuarian	Cons. Status		Description	Preferred Habitat	Likelihood of Occurrence	Source
Species	ЕРВС	WA	Description	Preferred Habitat	Likelinood of Occurrence	Source
<i>Tripterococcus</i> sp. Brachylobus (A.S. George 14234)		P4	Slender, erect, multi-stemmed perennial herb to 0.6 m high. Produces orange-yellow flowers from October to February.	Grey-white sand, peaty sand over clay soils. Winter wet flats, shallow depressions, dry flats and slopes.	May occur – Suitable habitat. Previous specimen located approximately 15 km from survey area.	1, 2
Verticordia lindleyi subsp. lindleyi		P4	Erect shrub growing to 0.2 to 0.75 m high. Produces pink flowers with white fringes from November to January (also known from May).	Sand, sandy clay soils. Winterwet depressions.	<b>May occur</b> – Suitable habitat. Previous specimen located approximately 6 km from survey area.	1, 2
Verticordia paludosa		P4	Erect shrub growing to 0.9 m high. Produces pink-white flowers from January to May.	Sand, peaty sand and gravelly clayey sandy soils. Flats, slopes and winter-wet low-lying areas.	<b>May occur</b> – Suitable habitat. Previous specimen located approximately 6 km from survey area.	1, 2

Sources of information: 1 (DBCA, DBCA 2021c), 2 (NatureMap, DBCA 2021b), 3 (PMST, DAWE 2021d)





# **5.1.2** Threatened and Priority Ecological Communities

A review of DBCA's Threatened and Priority Ecological Communities (TEC and PEC) database (DBCA 2021c) and the PMST report (DAWE 2021d) identified seven conservation significant Ecological Communities found within 15 km of survey area (**Figure 11**). Likelihood of occurrence is determined through assessment of various factors such as FCTs present nearby, land system, soils, geology and distribution. Three TECs are considered likely to occur, three may occur and one considered unlikely to occur (**Table 16**). Known extent of the State-listed TECs and PECs returned from database search is presented in **Figure 11**.

Table 16 – Threatened and Priority Ecological Communities Potentially Occurring within the Survey Area

Abbreviated	Community Name	Cons.	Status	Likelihood of Occurrence		
Identifier	Community Name	EPBC WA		Likelillood of Occurrence		
Banksia WL SCP	Banksia dominated Woodlands of the Swan Coastal Plain IBRA Region	EN	P3	Known to Occur 817 known occurrences are mapped within the study area, with 28 occurring throughout the survey area.		
SCP22	Banksia ilicifolia woodlands	EN	Р3	Known to Occur  Two known occurrences within the study area, one on the eastern boundary of the survey area.		
SCP23b	Northern <i>Banksia attenuata</i> – <i>Banksia menziesii</i> woodlands	EN	P3	Likely to Occur  17 known occurrences within the study area, with the closest located ~750 m north-east of the survey area.		
Clay Pans	Clay Pans of the Swan Coastal Plain	CR		May Occur  Two known communities occur ~7 and ~12 km south-east of the survey area. Associated soils are present within the survey area, could potentially support this TEC.		
SCP09	Dense shrublands on clay flats (floristic community type 9 as originally described in Gibson <i>et al.</i> (1994))	CR	VU	May Occur  One known community occurs ~7 km south-east of the survey area. Soil type, 'Humic dark grey swamp soils' present within the survey area could potentially support this TEC.		
SCP07	Herb rich saline shrublands in clay pans (floristic community type 7 as originally described in Gibson <i>et al.</i> (1994))	CR	VU	May Occur  One known community occurs ~12 km SE of the survey area on Bassendean, Phase 6+7 soils. This soil type is present within the survey area, which could potentially support this TEC ( <b>Table 5</b> ).		
Muchea Limestone	Shrublands and Woodlands on Muchea Limestone of Swan Coastal Plain	EN		Unlikely to Occur  One known community occurs ~13 km SE of the study area. No limestone soils are present within the survey area ( <b>Table 5</b> ).		
Tuart Woodlands	Tuart ( <i>Eucalyptus gomphocephala</i> ) Woodlands and Forests of the Swan Coastal Plain	CR	P3	May Occur  145 known occurrences with the study area, with the closest occurring <100 m from the south-west corner of the survey area. Majority of the survey area is 'Bassendean Complex – North' unlikely to support <i>E. gomphocephala</i> woodlands (see Section 3.4).		



## 5.1.2.1 Banksia WL SCP - Banksia dominated Woodlands of the Swan Coastal Plain IBRA Region

The *Banksia Woodlands of the Swan Coastal Plain IBRA region ecological community* (Banksia woodlands TEC) was approved for inclusion as an Endangered TEC under the EPBC Act on 16 September 2016 (TSSC 2016). This ecological community is known to be present throughout the study and survey area, the extent of which this community is present within the survey area is unconfirmed (**Figure 11a**).

The Banksia woodlands TEC is largely restricted to the Swan Coastal Plain IBRA bioregion, within the Perth (SWA02) and Dandaragan (SWA01) sub-regions. It extends into the adjacent Jarrah Forrest IBRA region (JA01 and JA02 sub-regions) and areas of the Whicher and Darling escarpments where pockets of Banksia woodland may occur. Associated with deep Bassendean sands, Spearwood sands and occasionally Quindalup sands (on the Eastern side) this community occurs as a woodland supporting a prominent tree layer of Banksia with scattered Eucalypts and other tree species among or emerging above the canopy, with a rich understory comprised of sclerophyllous shrubs, graminoids and forbs (TSSC 2016).

Twenty-one Floristic Community Types (FCTs) described by Gibson *et al.* (1994), in Bush Forever (Government of Western Australia 2000), Keighery *et al.* (2012) and Urban Bushland Council (2011) best correspond to the Banksia woodlands TEC (TSSC 2016), these are summarised in **Table 17**. The public datasets available indicated that only the Keighery *et al.* (2012) study established quadrats within the study area (**Figure 11b**); therefore, floristic analysis excluded comparison against Gibson *et al.* (1994) data. The FCTs associated with the Banksia woodlands TEC documented to occur within the study area are; FCT 22, FCT 23b and FCT 23c and S09 (Keighery *et al.* 2012).

## 5.1.2.2 SCP22 - Banksia ilicifolia woodlands (FCT 22)

The SCP 22 community forms part of the Commonwealth-listed Endangered Banksia woodlands TEC and is characterised by a woodland of *Banksia ilicifolia* and *Banksia attenuata* woodlands with the presence of *Melaleuca preissiana* woodlands and scrubs. Occurring north of Rockingham in the central Swan Coastal Plain on Bassendean and Spearwood systems, this community are likely to be seasonally waterlogged with a typical open understory (DBCA 2017). This community type is present within the study area, with two known occurrences located approximately 13 m east and 9 km south of the survey area (**Figure 11a**).

This community type is defined by the FCT 22. Of the Keighery *et al.* (2012) quadrats, two associated with FCT 22 are found within the study area located approximated 20 m east and 9.7 km south of the survey area (**Figure 11b**). This community is likely to occur within the survey area.

# 5.1.2.3 SCP23b – Swan Coastal Plain Banksia attenuata – Banksia menziesii woodlands (FCT 23b)

The SCP 23b community forms part of the Commonwealth-listed Endangered Banksia woodlands TEC and is characterised by a woodland of *Banksia attenuata* with *Banksia menziesii* and occurs on the Bassendean soils system (DBCA 2017). This community type is present within the study area, with 15 known occurrences located on the eastern side of the survey area where the Bassendean System is present (**Figure 3** and **Figure 11a**).

This community type is defined by the FCT 23b. Within the study area 14 quadrats were established by Keighery *et al.* (2012) that correspond to the FCT 23b. This community is likely to occur within the survey area (**Figure 11b**).

## 5.1.2.4 Clay Pans of the Swan Coastal Plain

The *Clay Pans of the Swan Coastal Plain* ecological community (Clay Pans TEC) was listed under the EPBC Act as Critically Endangered in 2012. This ecological community has two known occurrences within the study area located approximately 7 and 12 km south of the survey area (**Figure 11a**).

The Clay Pans is considered unlikely to be connected to groundwater, relying on rainfall or local surface drainage it occurs where clay substrate is low in the landscape forming an impermeable layer close to the surface.



Containing a number of endemic perennial and annual flora, these clay pans are considered the most diverse of the Swan Coastal Plain wetlands.

This ecological community is synonymous with four TECs and one PEC, summarised in **Table 17** (DBCA 2019b). The four TEC subcommunities are defined the FCTs 7, 8, 9 and 10a, of which two occurrences of FCT 7 occur approximately 8.7 km and 12.4 km south east of the survey area (**Figure 11b**).

## 5.1.2.5 SCP07 – Herb Rich Saline Shrublands in Clay Pans (FCT 7)

This vegetation community type forms part of the Commonwealth Critically Endangered Clay Pans TEC and is listed as Vulnerable under the BC Act. One known occurrence of this community is present approximately 12.4 km south east of the survey area (**Figure 11a**).

Occurring on heavy clay soils generally inundated from winter to mid-summer, many sites of this community still retain approximately 30 cm deep of free water in early spring. Aquatic species are common in this vegetation community early in the growing season. *Cotula coronopifolia* (water buttons) can form yellow floating mats in some pools while others are dominated by *Ornduffia submersa*. As the wetland dries, a succession of species such as *Centrolepis* spp. And annual *Stylidium* spp. (trigger plants) successively germinate, grow and flower, resulting in an extended flowering period of over three months (DBCA 2019b).

Structurally, this vegetation community type is quite variable, ranging from woodlands to herblands, the most common overstorey taxa being *Melaleuca viminea*, *Melaleuca uncinata* (broom bush), *Melaleuca cuticularis* (saltwater paperbark) or *Casuarina obesa* (swamp sheoak). The species saltwater paperbark and swamp sheoak may indicate some saline influence for at least some part of the year (DBCA 2019b).

Typical species in the understorey include the common herbs, *Brachyscome bellidioides*, *Centrolepis polygyna* (wiry centrolepis), *Pogonolepis stricta* and water buttons (*Cotula* spp.). In addition, species such as *Angianthus* aff. *drummondii*, *Eryngium pinnatifidum* subsp. *palustre* and *Blennospora drummondii* occur in low frequency and are absent from the constituent vegetation community types SCP08 and SCP10 (DBCA 2019b).

This community type is defined by the FCT 7, of which two established quadrats by Keighery *et al.* (2012) that correspond to the FCT 7, occur approximately 8.7 km and 12.4 km south east of the survey area. This community may occur within the survey area (**Figure 11b**).

## 5.1.2.6 SCP09 – Dense Shrublands on Clay Flats (FCT 9)

The 'Dense Shrublands on Clay Flats' community forms part of the Commonwealth-listed Critically Endangered Clay Pans TEC and is listed as Vulnerable under the BC Act. One known occurrence of this community is present approximately 7 km east of the survey area (**Figure 11a**).

This community type consists of shrublands or low open woodlands on clay flats that are inundated for long periods because it usually occurs very low in the landscape. Sedges are more apparent in this ecological community and include *Chorizandra enodis* (black bristlerush), *Cyathochaeta avenacea*, *Lepidosperma longitudinale* (pithy sword-sedge) and *Meeboldina coangustata*. Shrubs include *Hakea varia* (variable-leaved hakea) and *Melaleuca viminea* and occasionally *Xanthorrhoea preissii*, *Xanthorrhoea drummondii* (grass trees) and *Kingia australis*. This vegetation community type has a lower species richness and weed frequency than in the other clay pan community types, presumably because of the longer inundation times (DBCA 2019b).

This community type is defined by the FCT 9, of which no established quadrats by Gibson *et al.* (1994) or Keighery *et al.* (2012) occur within the study area. This community may occur within the survey area (**Figure 11b**).



#### 5.1.2.7 Muchea Limestone - Shrublands and Woodlands on Muchea Limestone of Swan Coastal Plain

The 'Shrublands and Woodlands of Muchea Limestone of the Swan Coastal Plain' community was listed under EPBC Act as Endangered in 2000. One known occurrence of this community is found within the study area and is located approximately 12.5 km south-east of the survey area (**Figure 11a**).

This community type found further inland, is considered unique as its vegetation assemblage consists of species generally associated with the Tamala limestone soils on the coast (DEE 2017b). With a combination of limestone, clay and sand soils being the foundation of this community, key flora species that are characteristic to this TEC include *Casuarina obesa, Eucalyptus decipiens, Eucalyptus foecunda* and *Melaleuca huegelii* (DEE 2017b).

The known community occurs on the Yanagara system on soils consisting of a combination of sand, clay and limestone. The survey area is located on the Bassendean system of which no limestone soils occur within the study area. Soils within the survey area consist predominantly of sand with presence of swamp soils and gleyed clay at depth. As the Bassendean system and the survey area do not indicate the presence of all three founding soils that support this community type, it can be assumed that this TEC is unlikely to occur within the survey area.

# 5.1.2.8 Tuart Woodlands – Tuart (Eucalyptus gomphocephala) Woodlands and Forests of the Swan Coastal Plain

The *Tuart* (Eucalyptus gomphocephala) *Woodlands and Forests of the Swan Coastal Plain* Ecological Community (Tuart woodlands and forests TEC) was approved for inclusion as an Endangered TEC under the EPBC Act on 4 July 2019. This community occurs in the Swan Coastal Plain IBRA region within the Perth subregion, from Jurien, 200 km north of Perth, to Sabina River near Busselton, 225 km south of Perth (TSSC 2019). Numerous occurrences of this community are present within the study area, restricted to the Spearwood soil system; however, no known occurrences of this community are present within the survey area (**Figure 11a**).

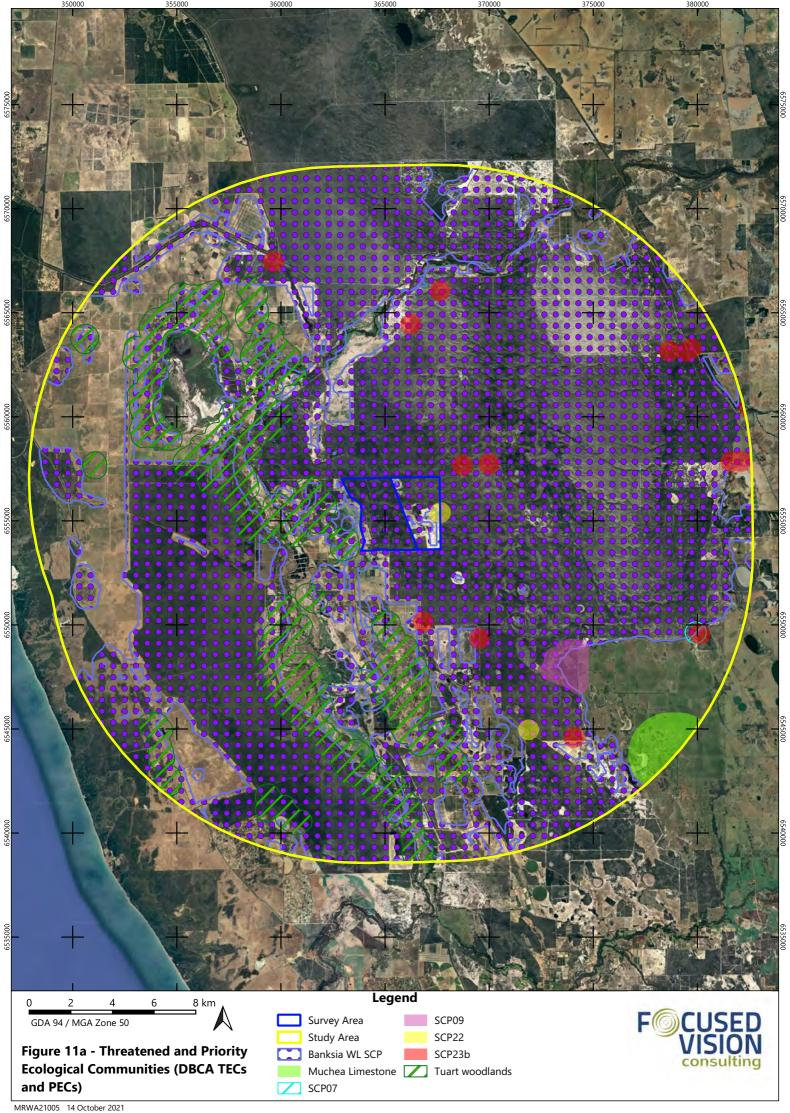
This ecological community occurs as woodland, forest or other structural forms associated with soils of the Swan Coastal Plain with a prominent tree layer of *Eucalyptus gomphocephala* (Tuart) as the defining feature (DEE 2019). The distribution of the ecological community is limited by the distribution of Tuart, although Tuart trees do also occur as a component of other vegetation communities, including the nationally listed *Banksia* woodlands TEC (DEE 2019).

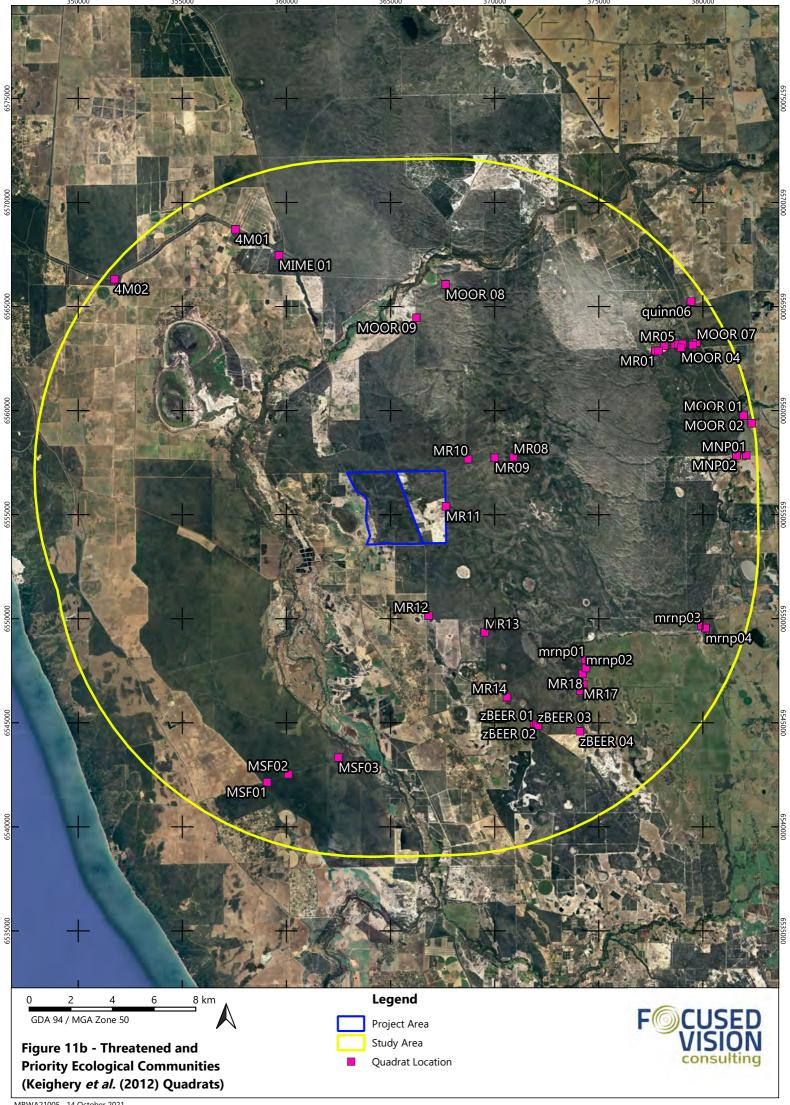
Twelve FCTs described by Gibson *et al.* (1994) contain Tuart trees as a component of the TEC; however, no corresponding quadrats are located within the study area (**Figure 11b**). The twelve correlating FCTs are summarised in **Table 17**. This community type may occur within the survey area.



Table 17 – Summary of FCTs Associated with TECs

TEC	FCT	FCT Name	EPBC	WA
			TEC	TEC/PEC
	Supergroup 3	- Uplands centered on Bassendean Dunes and Dandaragan Plateau		EN
	20a 20b	Banksia attenuata woodlands over species rich dense shrublands		
		Eastern Banksia attenuata and/or Eucalyptus marginata woodlands	FNI	EN
	20c	Eastern shrublands and woodlands	EN	CR
	21a	Central <i>Banksia attenuata – Eucalyptus marginata</i> woodlands		DO
	21b	Southern <i>Banksia attenuata</i> woodlands		P3
	21c	Low lying <i>Banksia attenuata</i> woodlands or shrublands		P3
	22	Banksia ilicifolia woodlands		P3
( )	23a	Central <i>Banksia attenuata – Banksia menziesii</i> woodlands		D2
TEC	23b	Northern Banksia attenuata – Banksia menziesii woodlands		P3
nds	23c	Northern Banksia attenuata – Banksia menziesii woodlands		
Banksia woodlands TEC	S09	North-eastern Banksia attenuata – Banksia menziesii woodlands		
WO W		- Uplands centered on Spearwood and Quindalup Dunes		DO
Sia	24	Northern Spearwood shrublands and woodlands		P3
ank	25	Southern <i>Eucalyptus gomphocephala – Agonis flexuosa</i> woodlands		P3
Ω	28	Spearwood <i>Banksia attenuata</i> or <i>Banksia attenuata – Eucalyptus</i> woodlands		
		FCTs (Keighery et al. 2008)		D4
	A1	Central Whicher Scarp Mountain Marri Woodland WHSFCT_A1		P1
	A2	North Whicher Scarp Jarrah and Woody Pear woodland WHSFCT_A2		
	A3	North Whicher Scarp <i>Banksia</i> and Woody Pear woodland WHSFCT_A3		
	A4	Whicher Scarp <i>Banksia grandis</i> , Jarrah and Marri woodland WHSFCT_A4		
	B1	Swan Coastal Plain/North Whicher Scarp Banksia attenuata woodland		
		WHSFCT_B1		
	B2	West Whicher Scarp Banksia attenuata woodland WHSFCT_B2		
	C2	Whicher Scarp Jarrah woodland on deep coloured sands WHSFCT_C2		
EC	7	Herb Rich Saline Shrublands in Clay Pans	CR	VU
Pans TEC	8	Herb Rich Shrublands in Clay Pans	CR	VU
Par	9	Dense Shrublands on Clay Flats	CR	VU
Clay	10a	Shrublands on Dry Clay Flats	CR	EN
	-	Claypans with mid dense shrublands of <i>Melaleuca lateritia</i> over herbs	CR	P1
		- Seasonal Wetlands		
	16	Highly saline seasonal wetlands		
	17	Melaleuca rhaphiophylla – Gahnia trifida seasonal wetlands		
	19b	Woodlands over sedgelands in Holocene dune swales		
		- Uplands centered on Bassendean Dunes		
TEC	21a	Central Banksia attenuata – Eucalyptus marginata woodlands		
spu	Supergroup 4	- Uplands centered on Spearwood and Quindalup Dunes		
dlar	24	Northern Spearwood shrublands and woodlands		P3
000	25	Southern <i>Eucalyptus gomphocephala – Agonis flexuosa</i> woodlands		P3
Tuart woodlands TEC	26b	Woodlands and mallees on Limestone		
Τά	28	Spearwood Banksia attenuata or Banksia attenuata – Eucalyptus woodlands		
	29a	Coastal shrublands on shallow sands		P3
	30b	Quindalup Eucalyptus gomphocephala and/or Agonis flexuosa woodlands		P3
	30c2	Woodlands and shrublands on Holocene dunes (re-allocated from 30c and		
	3002	30a as per Gibson <i>et al.</i> 1994)		
	S11	Northern <i>Acacia rostellifera</i> – <i>Melaleuca systena</i> shrublands		







# 5.1.3 Expected Fauna Assemblage

The NatureMap Species Report (DBCA 2021b) (**Appendix A**), PMST Report (DAWE, 2021d) (**Appendix B**), DBCA database search (DBCA 2021c) and the BCE internal database identified 296 vertebrate species for the study area, of which 47 are conservation significant. Of the species identified, 199 are considered potentially occurring within the survey area, comprising of ten frogs, 49 reptiles, 116 birds, 16 native and six introduced mammals. It was found that 97 vertebrate species were unlikely to occur as no suitable habitat is provided and/or the species are considered locally extant. In addition to vertebrates, the survey area is expected to support a vast number of invertebrates which are largely undocumented in databases. Better-documented and of interest are conservation significant invertebrates, of which there are eight species with the potential to occur in the survey area (**Table 18**). A complete species list of expected fauna species is listed in **Appendix I**.

## 5.1.4 Conservation-Significant Fauna

Of the 47 significant vertebrate species that were considered to potentially occur within the study area, 24 vertebrate and an additional eight invertebrate conservation significant species are expected within the survey area (**Table 18**). Those species that are not expected to occur within the survey area are considered to either have no suitable habitat provided (14 species), be locally extinct (two species) or are out of range (six species) (**Figure 12**). Of the potentially occurring species within the survey area, seven are CS1, which includes:

- Carnaby's Black-Cockatoo (regular visitor)
- Baudin's Black-Cockatoo (vagrant)
- Forest Red-tailed Black-Cockatoo (irregular visitor)
- Fork-tailed Swift (irregular visitor)
- Pelegrine Falcon (resident)
- Chuditch (vagrant)
- Short-tongue bee (resident).

Of the three Black-Cockatoo species, only two are considered likely to occur within the survey area regularly, Carnaby's Black-Cockatoo (regular visitor) and the Forest Red-tailed Black-Cockatoo (irregular visitor); Baudin's Black-Cockatoo is considered a vagrant.



Table 18 – Conservation Significant Fauna Potentially Occurring within the Survey Area

Species	Conservation Significance	Preferred Habitat	Pre-Survey Expected Occurrence	Source
REPTILES				
Ctenotus gemmule (Jewelled Sand- plain Skink	CS2 (P3)	Sandplains supporting heath with banksia or mallee woodlands	resident	4
<i>Neelaps calonotos</i> (Black-striped Snake)	CS2 (P3)	Sandy soils supporting heath and banksia/eucalypt woodland	resident	1
Lerista christinae (Bold-striped Slider)	CS3	Heath and Banksia woodlands	resident	4
<i>Morelia spilota imbricata</i> (Carpet Python (south-west population))	CS3	Diverse, often associated with rocks and/or fallen timber	resident	2
BIRDS				<u> </u>
Apus pacificus (Fork-tailed Swift)	CS1 (M, S5)	Aerial	irregular visitor	1,3
Calyptorhynchus banksii naso (Forest Red-tailed Black-Cockatoo)	CS1 (VU, S3[v])	Eucalypt forests and woodlands	irregular visitor	1,2,3
Calyptorhynchus latirostris (Carnaby's Black-Cockatoo)	CS1 (EN, S2[e])	Sandplain banksia/eucalypt woodlands	regular visitor	1,2,3
Calyptorhynchus baudinii (Baudin's Black-Cockatoo)	CS1 (VU, S2[e])	Karri and Marri forests	vagrant	1
Falco peregrinus (Peregrine Falcon)	CS1 (S7)	Diverse, nesting often on cliffs or in large trees	resident	1
Ninox connivens (Barking Owl)	CS2 (P2, WR)	Eucalypt forests and woodlands	vagrant	4
Tyto novaehollandiae (Masked Owl)	CS2 (P2, WR)	Eucalypt forests and woodlands	vagrant	4
Lophoictinia isura (Square-tailed Kite)	CS3 (WR)	Open forests, heathlands, scrub	regular visitor	1
Platycercus icterotis (Western Rosella)	CS3 (WR)	Open eucalypt forests and woodlands	irregular visitor	1,2
Stipiturus malachurus (Southern Emuwren)	CS3 (HS)	Low, dense heath	regular visitor	1
Myiagra inquieta (Restless Flycatcher)	CS3 (HS)	Open forests, woodlands	irregular visitor	1,2
MAMMALS				'
Dasyurus geoffroii (Chuditch)	CS1 (V, S3[v])	Forest, woodlands, often associated with rocky areas	vagrant	2,3
Cercartetus concinnus (Western Pygmy-possum)	CS3 (LS)	Eucalypt forests, woodlands and mallee	resident	4
<i>Hydromys chrysogaster</i> (Rakali, Water- Rat)	CS2 (P4)	Natural or man-made freshwater bodies	irregular visitor	2
Notamacropus irma (Brush Wallaby)	CS2 (P4)	Banksia woodland and eucalypt forests to woodlands with dense understorey	resident	1,2
<i>Isoodon fusciventer</i> (Quenda)	CS2 (P5)	Dense heaths and understorey around wetlands or banksia/jarrah woodlands	vagrant	4
<i>Mormopterus kitcheneri</i> (Western Freetail-Bat)	CS3 (LS)	Dry sclerophyll forest or heath, mallee woodland	resident	4



Species	Conservation Significance	Preferred Habitat	Pre-Survey Expected Occurrence	Source
<i>Pseudomys albocinereus</i> (Noodji, Ash- grey Mouse)	CS3 (LS)	Banksia woodlands and heaths on sand	resident	1,2
Sminthopsis 'dolichura' (Little Dunnart)	CS3 (LS)	Banksia woodlands with well-developed understorey	resident	4
Sminthopsis fuliginosus (Grey-bellied Dunnart)	CS3 (LS)	Banksia woodlands with well-developed understorey	resident	4
Tarsipes rostratus (Honey Possum)	CS3 (LS)	Species-rich proteaceous woodlands and heaths		4
INVERTEBRATES				
Hesperocolletes douglasi (short- tongued bee)	CS1 (S3[Ex])	Banksia woodland	resident	1
<i>Hylaeus globuliferus</i> (Woollybush Bee)	CS2 (P3)	Banksia woodland	resident	2
Glossurocolletes bilobatus (short- tongued bee)	CS2 (P2)	Banksia woodland	resident	1
Leioproctus contrarius (short-tongued bee)	CS2 (P3)	Banksia woodland	resident	1,2
Synemon gratiosa (Graceful Sun-Moth)	CS2 (P4)	Banksia woodland and coastal heath; dependent on few food-plant species ( <i>Lomandra</i> spp.)	irregular visitor	2
Antichiropus UBS2 (millipede)	CS3 (SRE)	Banksia woodland	resident	4
Aname mellosa group (spider)	CS3 (SRE)	Banksia woodland	resident	4
Kwonkan sp. (spider)	CS3 (SRE)	Banksia woodland	resident	4

Sources: 1 (Atlas of Living Australia, ALA 2021), 2 (NatureMap, DBCA 2021b), 3 (PMST, DAWE 2021d), 4 (BCE database)

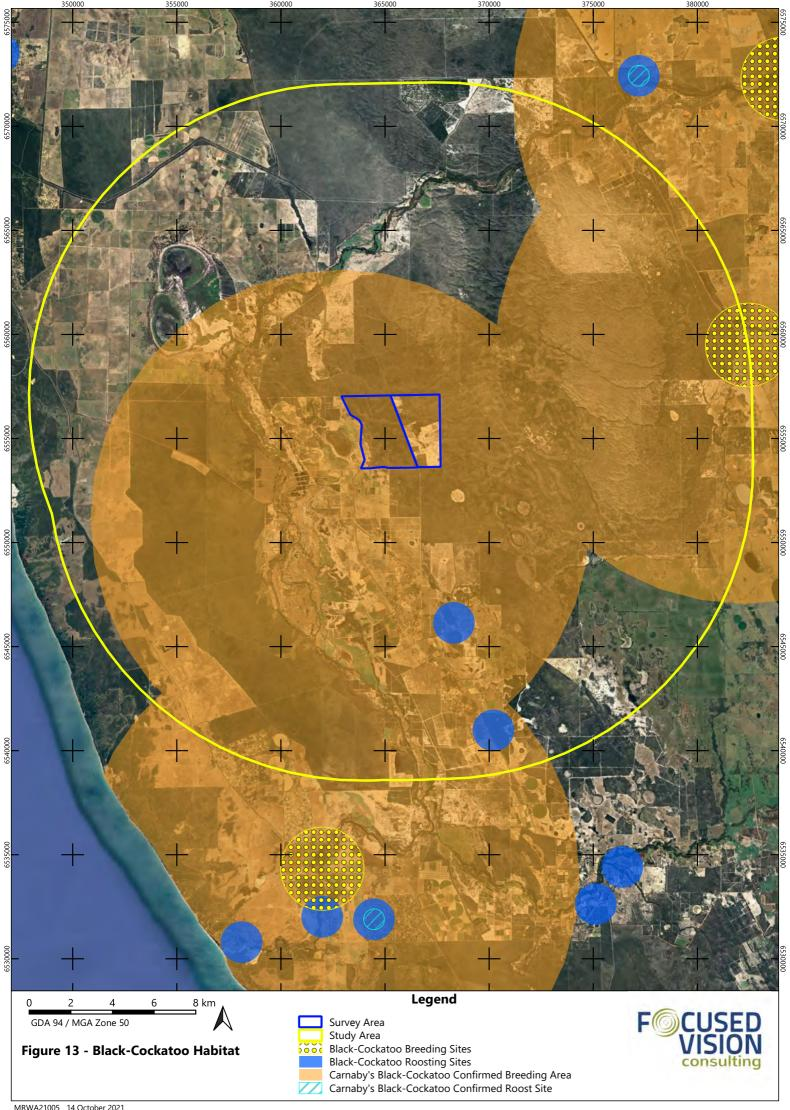




#### 5.1.5 Black-Cockatoo Habitats

The desktop assessment identified no known Black-Cockatoo breeding or roosting sites that occur within the survey area. However, the survey area occurs within the buffer of a confirmed Carnaby's Black-Cockatoo breeding area, with others adjacent and a known Black-Cockatoo breeding site located approximately 15 km each of the survey area. Two known Black-Cockatoo roosting sites are located approximately 7 km and 13 km south of the survey area (**Figure 13**).

Both the Carnaby's and Forest Red-tailed Black-Cockatoos are known to roost communally, and often use the same sites over long time periods (Peck *et al.* 2017). The majority of known confirmed roosts are of Carnaby's further south, with two known confirmed roosts within 20 km (north and south) of the survey area, suggesting the survey area is within their active range. The desktop assessment revealed that no confirmed or unconfirmed Black-Cockatoo breeding/roosting sites occur within the survey area. However, as the survey area is within the buffer of confirmed Carnaby's Black-Cockatoo breeding areas, it could potentially support breeding habitat.





#### 5.2 FIELD ASSESSMENT

#### 5.2.1 Flora

A total 352 flora species, from 150 genera and 50 families were recorded. The dominant families were found to be Myrtaceae (Mrytle family – 48 taxa species), Fabaceae (Pea family – 33 taxa) and Proteaceae (Protea family – 26 taxa). The total includes 324 (92.05%) native species and 28 (7.95%) introduced (weed) species. The full list of vascular flora species recorded is presented by vegetation unit in **Appendix E**, with individual quadrat data is presented in **Appendix F**.

The average number of species within Banksia woodland vegetation types was 38.4 species (n=32), where Melaleuca vegetation types recorded an average of 22.3 species (n=10). The species accumulation curve demonstrates the adequacy of quadrat sampling, represented in **Figure 14**. A total of 353 flora species were identified after 42 quadrats and based on the logarithmic trendline equation if 100 quadrats were to be sampled a total of 402 species would be recorded. Therefore, an additional 48 quadrats would only potentially record an additional 49 species.

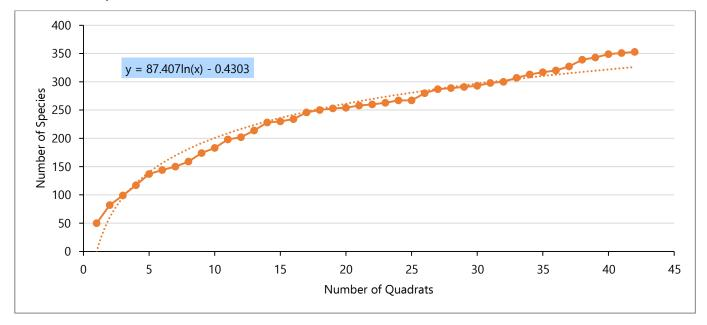


Figure 14 – Species Accumulation Curve

#### 5.2.1 Introduced Flora

A total of 28 introduced (weed) species were recorded within the survey area, none of which are considered WoNS or DP plants under BAM Act (DAWE 2021b, DPIRD 2021). Of the 27 species, 11 are considered high impact, two are medium impact, three are low impact and 11 are unknown/unrated (DPaW 2013). None of the recorded flora are exhibiting an extension beyond their currently documented range, in accordance with records of the Western Australian Herbarium (WAH 1998-).

Weed species diversity across quadrats of Banksia woodlands vegetation types was lower than that of Melaleuca woodlands quadrats, identifying a total of 10 and 26 species, respectively. The most widespread weed species were *Ursinia anthemoides* (18 quadrats) and *Hypochaeris glabra* (15 quadrats), present within all vegetation types.

## 5.2.2 Significant Flora

No species listed as Threatened flora under the WC Act or under the EPBC Act were recorded in the field assessment. A total of four Priority flora species were recorded, three of which were only recorded once, these being *Banksia dallanneyi* subsp. *pollosta* (Priority 3), *Dillwynia dillwynioides* (P3) and *Verticordia lindleyi* subsp. *lindleyi* (P4). The Priority 4 species, *Dodonaea hackettiana* was recorded in three locations, with one of these



locations recording 20 individuals (**Table 19**). The locations of significant species are presented in **Figure 15** and **Appendix G**. Re-assessment of likelihood of occurrence for significant flora was carried out to further refine their likelihood based on field observations and vegetation assessment (**Table 20**). It was determined that six Threatened flora species have suitable habitat provided within the survey area and may occur.

No range extending flora were recorded within the survey area; however one taxa considered likely to (denoted by the '?' in the determination) represent an undescribed species, *Scholtzia*?sp. Wongonderrah (M.E. & M.R. Trudgen 12000) was recorded within the vegetation type BaBmEt.

Table 19 - Recorded Conservation Significant Flora in the Survey Area

Species	Vegetation Unit	No. Individuals Recorded in Survey Area	Minimum No. Individuals Present Within 15 km (DBCA 2021d)
Banksia dallanneyi subsp. pollosta (P3)	MrKgMt	1	7
Dillwynia dillwynioides (P3)	МрСр	1	5
Deduced by the (DA)	BaBmMp	21	22
Dodonaea hackettiana (P4)	BaBmEt	6	22
Verticordia lindleyi subsp. lindleyi (P4)	MpBaBm	1	13



Table 20 – Post-Field Survey Threatened and Priority Flora Likelihood of Occurrence for Assessment Results for the Survey Area

0	Cons.	Status	Book at the	Bu Good Hebby	111-1111	<b>.</b>
Species	EPBC	WA	Description	Preferred Habitat	Likelihood of Occurrence	Source
Chorizema varium	EN	Т	Low, erect to spreading shrub growing to 0.3 m high with long, hairy branches. Produces flowers with yellow, orange and red parts in erect, dense clusters from September to October (possibly June).	Sandy soil. Coastal heath with limestone, hills and outcrops.	<b>Unlikely</b> – Suitable habitat is not present within the survey area.	1, 2, 3
Drakaea elastica	EN	Т	Tuberous, perennial herb growing to 0.1-0.3 m high with a single bright green, glossy, prostrate heart-shaped leaf. Produces distinctive flower with red and green-yellow parts from October to November.	Bare patches of white or grey sandy soils. Low-lying situations adjoining winter-wet swamps.	May occur – Suitable habitat in vegetation types MpCp and MrKgMt is present in survey area.	1, 2, 3
Lepidosperma rostratum	EN	Т	Rhizomatous, tufted perennial grass-like sedge growing to 0.5 m high. Produces brown flowers in narrow, spike-like inflorescence and fruits in June to August.	Peaty sand, sand, clayey soils. Winter wet swamps.	May occur – Suitable habitat in vegetation types MpCp and MrKgMt is present in survey area.	1, 2, 3
Paracaleana dixonii	EN	Т	Tuberous perennial herb growing to 0.2 m high with single, linear leaf. Produces 1-2 distinct flower with green, brown and yellow parts from October to January.	Grey sand, sometimes with gravel. Flats and slopes.	May occur – Suitable habitat in vegetation type BaBmEt, BaBmMp and MpBaBm vegetation types.	1, 2, 3
Anigozanthos viridis subsp. Terraspectans	VU	Т	Small, rhizomatous perennial herb growing to 0.2 m high. Produces paw like yellow-green flowers from August to December on 0.1-0.15 m stems. Distinguished from <i>A. v.</i> ssp. <i>Virdis</i> by having shorter flowering stems and smaller, narrower flowers.	Grey-yellow sand, clay loam soils. Winter wet depressions and drainage lines.	May occur – Suitable habitat in vegetation types MpBaBm, MpCp and MrKgMt.	1, 2, 3
Banksia mimica		Т	Prostrate, lignotuberous shrub growing to 0.15-0.4 m high with leaves growing up to 0.4 m long. Produces yellow-brown flowers from December to February.	White or grey sand, sandy loam soils over laterite. Slopes and flats.	May occur – Suitable habitat present in vegetation type BaBmEt, BaBmMp and MpBaBm.	1, 2
Macarthuria keigheryi		Т	Small, erect shrub growing to 0.4 m high with bright yellow to green stems. Leaves mainly at the base of stems and on young growth. Produces flowers with white and green parts from September to December and February to March.	Open patches of white or grey sandy soil. Winter wet depressions, jarrah and banksia woodlands.	May occur – Suitable habitat in Banksia woodlands vegetation types; BaBmEt, BaBmMP and MpBaBm.	1, 2
Marianthus paralius		Т	Prostrate, scrambling to climbing, woody shrub with twining stems. Produces red flowers from September to November.	White sandy soil over limestone. Limestone ridges, coastal cliffs and limestone outcropping.	Unlikely – Suitable habitat/geology is not present within the survey area.	1



	Cons.	Status				
Species	ЕРВС	WA	Description	Preferred Habitat	Likelihood of Occurrence	Source
Baeckea sp. Limestone (N. Gibson & M.N. Lyons 1425)		P1	Compact shrub growing to 1.2 m high. Produces pink or pale pink to white flowers from September to December.	Grey, yellow sandy soil with limestone. Hills and outcrops.	Unlikely – Suitable habitat/geology is not present within the survey area.	1
Grevillea evanescens		P1	Erect, robust shrub growing to 3-4 m high. Produces red flowers from July to November.	Brown clayey loam, sandy loam soils. Winter wet depressions and drainage lines, swamps.	May occur – Suitable habitat present in survey area in swales, containing vegetation types MpBaBm, MpCp and MrKgMt	1, 2
Dampiera tephrea		P2	Erect perennial herb or shrub growing to 0.6 m high. Produces blue/purple flowers from August to October.	Sand, gravelly loam soils often over limestone. Flats, sloping breakaways, riverbanks.	Unlikely – Suitable habitat/geology is not present within the survey area.	1, 2
<i>Eryngium pinnatifidum</i> subsp. <i>Umbraphilum</i> (G.J. Keighery 13967)		P2	Tuberous, perennial herb growing to 0.5 m high. Produces blue or white flowers from October to November.	Sandy clay soil. Wetlands, winter wet flats.	May occur – Suitable habitat present in vegetation type MpCp and MrKgMv.	1, 2
Goodenia xanthotricha		P2	Erect shrub growing to 0.9 m high. Produces blue flowers from November to March.	Sandy clay, sand. Hilltops, slopes and flats, sometimes with laterite rocks.	May occur – Suitable habitat present throughout the survey area,	1, 2
Hakea oligoneura		P2	Densely branched shrub growing to 1.5-2 m high. Produces white flowers from August to September.	Grey-brown sandy soil with limestone. Ridges, limestone outcrops, slopes.	Unlikely – Suitable habitat/geology is not present within the survey area.	1, 2
Haloragis aculeolata		P2	Slender erect perennial herb growing to 0.4 m high. Produces green flowers from September to December.	Sand, loam or clay soils, sometimes over limestone. Winter-wet areas, flats and slopes.	May occur – Suitable habitat present in vegetation types MpCp and MrKgMt.	1
<i>Hypocalymma</i> sp. Cataby (G.J. Keighery 5151)		P2	Erect and spreading shrub growing to 1 m high and 1 m wide. Produces white flowers in August.	Grey sand.	May occur – Suitable habitat present within Banksia woodland vegetation types.	1, 2
Lepyrodia curvescens		P2	Dioecious, shortly creeping, tufted rhizomatous herb growing from 0.24 to 0.4 m high. Produces dark red-purple flowers from September to November.	Grey sandy loam, sand, clayey sand soils with laterite. Seasonally inundated swampland, low rises and slopes.	May occur – Suitable habitat present throughout the survey area.	1



	Cons.	Status		- 4		
Species	ЕРВС	WA	Description	Preferred Habitat	Likelihood of Occurrence	Source
<i>Leucopogon squarrosus</i> subsp. <i>trigynus</i>		P2	Erect shrub growing to 0.7 m high. Produces white flowers from June to October.	Sandy soil. Low-lying flats and slopes.	May occur – Suitable habitat present throughout the survey area.	1, 2
Schoenus Ioliaceus		P2	Small, annual sedge growing to 0.06 m high.	Sandy soils. Winter-wet depressions.	May occur – Suitable habitat present throughout the survey area.	1
Arnocrinum drummondii		Р3	Rhizomatous, perennial, herb, 0.15-0.5 m high. Produces purple flowers between September to December.	White or yellow sand.	May occur – Suitable habitat present within Banksia woodland vegetation types.	1
Babingtonia urbana		Р3	Erect to sprawling shrub growing to 0.5 m high. Produces pink flowers from October to March.	Brown clay loam, sandy soils. Flats and winter wet depressions.	May occur – Suitable habitat present in MpBaBm, MpCp and MrKgMt vegetation types.	1, 2
<i>Banksia dallanneyi</i> subsp. <i>pollosta</i>		P3	Prostrate, sprawling, lignotuberous shrub growing to 0.3 m high. Produces flowers with brown, yellow and orange parts from August to September.	Grey, yellow sandy soil. Hilltops, slopes and flats.	Present – recorded in vegetation type MrKgMt, suitable habitat presents throughout the survey area.	1, 2
Conostylis bracteata		Р3	Tufted, rhizomatous perennial grass like herb growing to 0.2-0.4 m high. Produces yellow flowers from August to November.	Sandy soil. Dunes, sometimes with limestone outcropping.	May occur – Suitable habitat present within vegetation type BaBmEt.	1, 2
Desmocladus biformis		Р3	Rhizomatous, densely tufted perennial, herb (sedge-like) growing from 0.1-0.2 m high. Flowers September to October.	Sand, sandy clay, lateritic soils. Dry sites.	May occur – Suitable habitat present within vegetation type BaBmEt.	1, 2
Dillwynia dillwynioides		P3	Decumbent or erect shrub growing between 0.3-1.2 m high. Produces flowers with red, orange and yellow parts from August to December.	Sand, loam, clay soils. Seasonally wet depressions, wetlands.	Present – recorded within vegetation type MpCp. Suitable habitat also present in vegetation type MrKgMt.	1, 2
Haemodorum loratum		Р3	Bulbaceous, erect perennial herb growing between 0.45-1.2(-2) m high. Produces black-dark green flowers from October to November.	Sand. Slopes and flats.	May occur – Suitable habitat present throughout survey area.	1, 2
Hensmania stoniella		P3	Tufted, stilt-rooted perennial, herb, 0.1-0.2 m high. Produces yellow-cream-white flowers, between September to November.	White, grey or lateritic sand, often winter-wet.	May occur – Suitable habitat present within vegetation types BaBmMp and MpBaBm.	1, 2



et	Cons.	Status	Book street	Bu Good Habita		C
Species	ЕРВС	WA	Description	Preferred Habitat	Likelihood of Occurrence	Source
Hibbertia leptotheca		Р3	Small shrub growing to 0.3-0.5 m high. Produces yellow flowers from August to October.	Sand with limestone. Limestone ridges, outcrops, slopes and dunes.	<b>Unlikely</b> – Suitable habitat is not present within the survey area.	1
<i>Isotropis cuneifolia</i> subsp. <i>glabra</i>		P3	Rhizomatous perennial herb or shrub growing to 0.2 m high. Produces flowers with yellow, red and orange parts, with distinct venation on the back of the flower, from August to October.	Sand, brown/black clay loam soils. Winter-wet flats, swamps and low rises.	May occur – Suitable habitat present in vegetation types MpCp and MrKgMt.	1, 2
<i>Leucopogon</i> sp. Yanchep (M. Hislop 1986)		P3	Erect shrub growing to 1 m high and 0.6 m wide. Produces white/pink flowers from April to June or September.	Light grey-yellow sand, brown loam, limestone, laterite, granite. Coastal plain, breakaways, valley slopes, low hills.	<b>Unlikely</b> – Suitable habitat/geology is not present within the survey area.	1, 2
Persoonia rudis		P3	Erect, often spreading shrub growing to 1 m high. Produces yellow flowers from September to December.	Sandy soil. Hills, slopes and flats, often associated with laterite.	<b>Unlikely</b> – Unsuitable geology within the survey area.	1, 2
Petrophile biternata		P3	Stout, rigid and non-lignotuberous shrub growing to 0.8 to 1.5 m high. Produces yellow/cream-yellow flowers between August to October.	Yellow/grey sand & gravel, laterite, quartzite soils. Lateritic ridges, plains.	<b>Unlikely</b> – Suitable geology is not present within the survey area.	1, 2
Phlebocarya pilosissima subsp. pilosissima		P3	Compactly tufted, rhizomatous perennial grass-like shrub growing from 0.15 to 0.4 m high. Produces cream-white flowers between August to October.	White or grey sandy soil, sometimes with lateritic gravel. Slopes.	May occur – Suitable habitat present in Banksia woodland vegetation types.	1, 2
Pimelea calcicola		P3	Erect to spreading shrub growing to 0.2 to 1 m high. Produces white flowers with some pink from September to November.	Brown sandy loam, white-grey sandy soil associated with limestone. Coastal limestone ridges.	<b>Unlikely</b> – Unsuitable geology within the survey area.	1, 2
Platysace ramosissima		P3	Perennial, clumping, multi-stemmed herb growing to 0.3 m high. Produces cream-white flowers from December to January.	Sand, sandy clay soils. Seasonally wet flats, slopes.	May occur – Suitable habitat present throughout survey area.	1
Sarcozona bicarinata		P3	Herbaceous succulent shrubs growing to 0.1 m high. Produces white flowers in August.	White or grey sand over limestone.	<b>Unlikely</b> – Unsuitable geology within the survey area.	1
Stylidium maritimum		P3	Caespitose perennial, herb growing to 0.7 m high. Leaves tufted, linear to narrowly oblanceolate, 10-40 cm long, 1-5.5 mm wide, apex acute to mucronate, margin involute, glabrous. Membraneous scale leaves present at base of mature leaves. Scape glandular throughout. Inflorescence paniculate. Produces white/purple flowers between September to November.	Sand over limestone. Dune slopes and flats. Coastal heath and shrubland, open Banksia woodland.	<b>Unlikely</b> – Unsuitable geology within the survey area.	1



Consider	Cons.	Status	Description	Preferred Habitat	Likelihood of Occurrence	C
Species	EPBC	WA	Description	Preferred Habitat	Likelinood of Occurrence	Source
Stylidium nonscandens		P3	Erect perennial, herb growing to 0.46 m high, Leaves in whorls, linear, 0.2-4.2 cm long, 0.4-1.2 mm wide, apex subacute to acute, margin entire, glabrous. Scape glabrous. Inflorescence racemose. Produces pink flowers, Sep to Nov.	Sand over laterite. Hillslopes and crests. Banksia woodland, heath, mallee shrubland.	May occur – Suitable habitat in the form of Banksia woodlands present.	1, 2
<i>Thryptomene</i> sp. Lancelin (M.E. Trudgen 14000)		P3	Shrub growing to 0.5 m high. Produces pink flowers in September.	Calcareous sand.	<b>Unlikely</b> – Suitable soils are not present within the survey area.	1
Anigozanthos humilis subsp. chrysanthus		P4	Rhizomatous perennial herb growing to 0.8 m high. Produces yellow paw like flowers from July to October.	Grey, yellow sandy soil. Flats and undulating plains.	May occur – Suitable habitat present in vegetation types BaBmEt, BaBmMp and MpBaBm.	1, 2
Caladenia speciosa		P4	Tuberous perennial herb growing to 0.2 m high with single, hairy, erect leaf 15-25 cm long. Produces up to 3 white flowers with red tinges from September to October.	Sand and loamy soils. Slopes and flats, swampy areas.	May occur – Suitable habitat present vegetation types MpCp and MrKgMt.	1, 2
Conostylis pauciflora subsp. euryrhipis		P4	Dense, rhizomatous perennial grass like herb growing to 0.2 m high with sinuous leaves. Produces yellow flowers from August to October.	Sandy soil. Limestone ridges, dunes, slopes and flats.	May occur – Suitable habitat present in vegetation types BaBmEt, BaBmMp and MpBaBm.	1, 2
Dodonaea hackettiana		P4	Erect shrub or tree growing 1 to 5 m high. Produces yellow flowers with green and red parts mainly between July to October.	Sandy soils, associated with limestone outcropping. Limestone ridges, slopes and dunes.	Present – recorded in vegetation units BaBmEt and BaBmMp.	1, 2
Eucalyptus macrocarpa subsp. elachantha		P4	Spreading or sprawling mallee with smooth grey over salmon bark growing from 0.8 to 4 m high. Produces red-pink flowers between August to September and November to December.	White or grey sand over laterite. Hillslopes, ridges, sandplains.	May occur – Suitable habitat present in vegetation types BaBmEt, BaBmMp and MpBaBm.	1, 2
Lepidobolus densus		P4	Rhizomatous, caespitose perennial sedge growing to 0.4 m high.	Sand, sometimes with lateritic gravel. Flats, slopes and sandplains.	May occur – Suitable habitat present in vegetation types BaBmEt, BaBmMp and MpBaBm.	1
Rumex drummondii		P4	Erect perennial herb growing to 0.9 m high. Produces cream flowers turning reddish from August to November.	Sandy clay, peaty soils. Winterwet areas, creeklines and disturbed areas.	May occur – Suitable habitat present vegetation types MpCp and MrKgMt.	1, 2



Species	Cons.	Status	Description.	Duefe was dillabited	Libelih and of Oncome	C
	ЕРВС	WA	Description	Preferred Habitat	Likelihood of Occurrence	Source
Schoenus griffinianus		P4	Small, tufted perennial grass-like herb growing to 0.1 m high. Produces brown flowers from September to October.	White/grey sandy soil. Undulating plains, depressions.	May occur – Suitable habitat present throughout the survey area.	1, 2
<i>Tripterococcus</i> sp. Brachylobus (A.S. George 14234)		P4	Slender, erect, multi-stemmed perennial herb to 0.6 m high. Produces orange-yellow flowers from October to February.	Grey-white sand, peaty sand over clay soils. Winter wet flats, shallow depressions, dry flats and slopes.	May occur – Suitable habitat present in vegetation type MpBaBm, MpCp and MrKgMt.	1, 2
<i>Verticordia lindleyi</i> subsp. <i>lindleyi</i>		P4	Erect shrub growing from 0.2 to 0.75 m high. Produces pink flowers with white fringes from November to January (also known from May).	Sand, sandy clay soils. Winterwet depressions.	Present – recorded within vegetation type MpBaBm. Suitable habitat also present in MrKgMt.	1, 2
Verticordia paludosa		P4	Erect shrub growing to 0.9 m high. Produces pink-white flowers from January to May.	Sand, peaty sand and gravelly clayey sandy soils. Flats, slopes and winter-wet low-lying areas.	May occur – Suitable habitat present in vegetation type MpBaBm, MpCp and MrKgMt.	1, 2



## 5.2.3 Vegetation

A total of six vegetation units and two 'other' mapped areas were recorded and mapped within the survey area as described in **Table 21** and presented spatially in **Figure 15**. Together, the Banksia woodland vegetation units (BaBmEt, BaBmMp and MpBaBm) make up more than half of the survey area, accounting for 64.37% (890.42 ha) of the total area. Although these vegetation units differ, they all support *Banksia attenuata* and *B. menziesii* as dominant trees with the upper slopes generally also dominated by occurring such as *Eucalyptus todtiana*, *Eremaea pauciflora* subsp. *pauciflora* and *Mesomelaena pseudostygia*. The vegetation units on lower slopes (BaBmMp and MpBaBm) support wetter species such as *Melaleuca preissiana* and *Xanthorrhoea preissii*.

Cleared areas make up 19.35% (267.70 ha) of the survey area. These areas have been subject to historical clearing and grazing practices with vegetation consisting predominantly of fields of *Podotheca gnaphalioides* or invasive *Ehrharta calycina*. Vegetation unit Xp exhibits little vegetation structure due to historic disturbances; with remnant vegetation generally consisting of scattered trees (*Melaleuca preissii, Eucalyptus todtiana* and *Nuytsia* floribunda) and/or a mid-storey of scattered *Xanthorrhoea preissii*.

Table 21 - Summary of Recorded Vegetation Units in the Survey Area

Code	Vegetation Unit and Description	Quadrat No.	Area (ha)	Area (%)
BaBmEt	Banksia Woodlands (upper slopes) Low woodland of Banksia menziesii, Banksia attenuata and Eucalyptus todtiana over open shrubland of Xanthorrhoea preissii, Eremaea spp. And Calytrix fraseri over Hibbertia hypericoides, Melaleuca clavifolia and Mesomelaena pseudostygia.	C01*, C03*, C05*, C07*, C10*, C15*, C21*, C23*, C24*, C25*, C30*, C32*, C35*, C36* and C41*	400.84	28.98
ВаВтМр	Banksia Woodlands (lower slopes) Banksia attenuata, Banksia menziesii and Melaleuca preissiana woodland over shrublands of Calytrix fraseri, Pericalymma ellipticum subsp. ellipticum and Xanthorrhoea preissii over Lomandra spp. And Lechenaultia stenosepala.	C02*, C06*, C16*, C18*, C19*, C20*, C26*, C27*, C28*, C29*, C33* and C38*	437.70	31.64
MpBaBm	Melaleuca and Banksia Shrubland (floodplain) Low open woodland of Melaleuca preissiana, Banksia menziesii and Banksia attenuata over shrublands of Banksia incana, Calytrix fraseri and Adenanthos cygnorum subsp. cygnorum over mixed low sparse herb/sedgeland.	C12*, C13, C14, C22 and C34*	51.88	3.75
МрСр	Melaleuca and Callitris Shrubland (floodplain) Low open forest of <i>Melaleuca preissiana</i> with scattered <i>Banksia littoralis</i> and areas of <i>Callitris pyramidalis</i> over mixed shrublands of <i>Hypocalymma angustifolium</i> , <i>Xanthorrhoea preissii</i> and <i>Kunzea micrantha</i> subsp. <i>micrantha</i> and <i>Banksia telmatiaea</i> over mixed dense herb/sedgeland.	C04, C08, C09, C40 and C42	100.11	7.24
MrKgMt	<b>Melaleuca Shrubland (floodplain)</b> Low open woodland of <i>Melaleuca rhaphiophylla</i> over shrubland of <i>Kunzea glabrescens, Melaleuca viminea</i> subsp. <i>viminea</i> and <i>Melaleuca teretifolia</i> over mixed low Cyperaceae sedgelands and * <i>Hypochaeris glabra</i> .	C11, C17, C31, C37 and C39	81.62	5.90
Хр	Scattered Xanthorrhoea (degraded) Open paddocks with scattered trees of <i>Melaleuca preissiana, Nuytsia floribunda</i> and <i>Eucalyptus todtiana</i> over scattered <i>Xanthorrhoea preissii</i> over <i>Ehrharta calycina</i> and <i>Podotheca gnaphalioides.</i>	NA	43.24	3.13
ow	<b>OW</b> Open water associated with altered water bodies for agricultural use.	NA	0.24	0.02
CD	Cleared Cleared areas comprising sandy area and/or paddocks.	NA	267.70	19.35
TOTAL			1,383.34	100

<sup>\*</sup>indicates quadrats that were re-assessed in Phase 2.



# 5.2.4 Vegetation Condition

The condition of the vegetation within the survey area was found to range from 'Excellent' to 'Completely Degraded'. More than half of the vegetation was observed to be in 'Excellent' condition, making up 56.85% (786.42 ha) of the survey area, with 23.54% (325.81 ha) considered to be in 'Degraded' or poorer condition (**Table 22**). Areas that have been subject to disturbance such as historical clearing and pastoral activities are considered 'Completely Degraded' or 'Degraded', or a rating between the two (**Figure 16**). A greater portion of Lot 8037 is in 'Degraded to Completely Degraded' condition, a result of past clearing.

Open water makes up 0.02% (0.24 ha) of the total survey area with six water bodies located within pastoral area of Lot 8037. Vegetation in 'Very Good' or poorer condition are generally located in areas adjacent to areas of disturbance and areas of inundation where threats such as weeds, human disturbance can impact the quality of vegetation (**Figure 16**).

Table 22 - Summary of Recorded Vegetation Condition in the Survey Area

C. Aller	Total		
Condition	Area (ha)	Area (%)	
Excellent	786.42	56.85	
Excellent to Very Good	88.80	6.42	
Very Good	101.43	7.33	
Very Good to Good	0.00	0.00	
Good	46.89	3.39	
Good to Degraded	33.75	2.44	
Degraded	14.86	1.07	
Degraded to Completely Degraded	272.99	19.73	
Completely Degraded (Cleared)	37.96	2.74	
Open Water	0.24	0.02	
TOTAL	1,383.34	100	

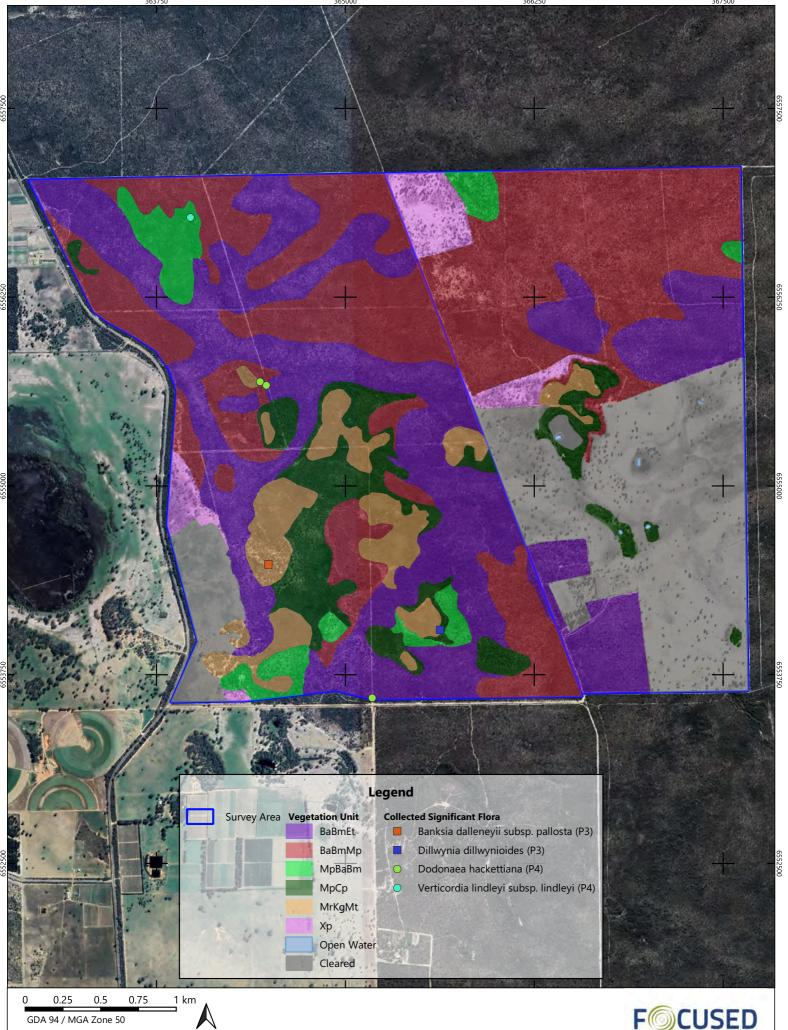
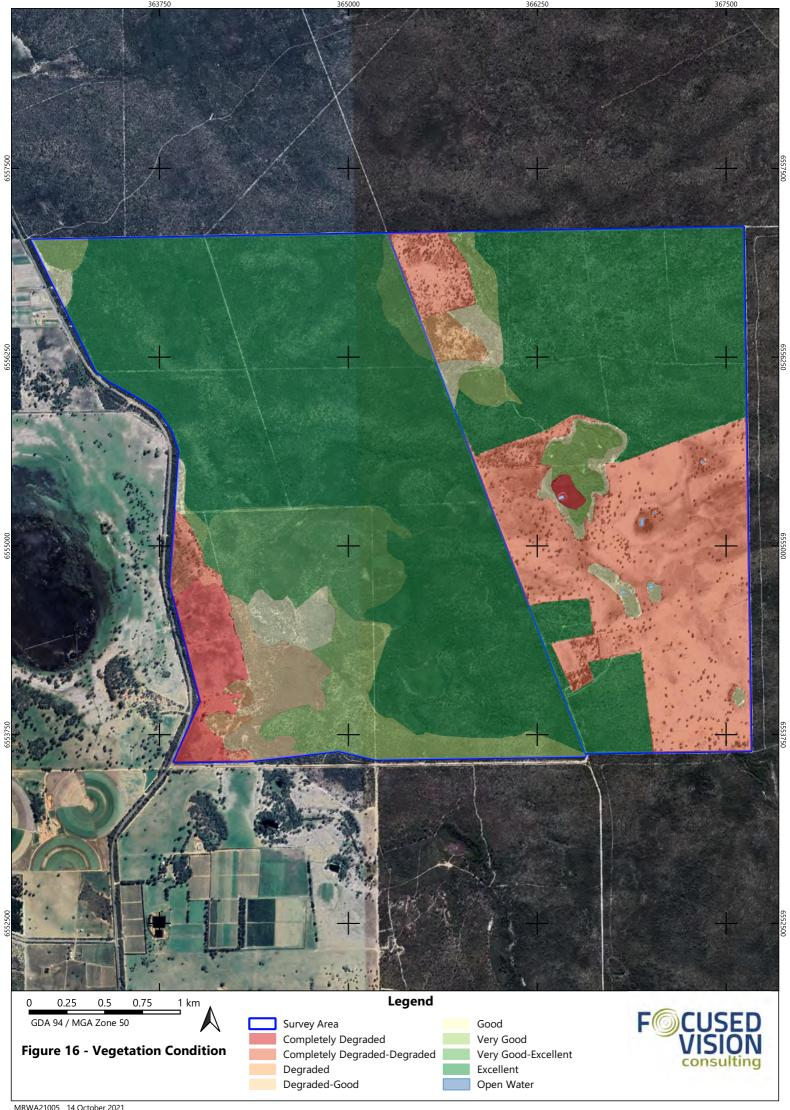


Figure 15 - Vegetation Units and Signficant Flora







### **5.2.5** Floristic Community Types

Floristic Community Types (FCTs) classify vegetation based on a combination of species composition, structure and the landform on which they occur. The FCTs of the Swan Coastal Plain have been defined as part of a range of studies, with the main references for these being Gibson *et al.* (1994) and Keighery *et al.* (2012). Floristic data was analysed in comparison to the Keighery *et al.* (2012) data set (excluding the Gibson *et al.* (1994) as no sites for that study occur in the study area) using PATN software and multivariate analysis to determine the FCTs considered to be present within the survey area.

The results of the floristic analysis split the 42 survey quadrats into four pronounced groupings, which are presented in **Figure 17**. The first cluster (17a), grouped 16 survey quadrats with Keighery *et al.* (2012) quadrats, associated with two State-listed Priority 3 FCTs; 21c (Low lying *Banksia attenuata* woodlands or shrublands) and 22 (*Banksia ilicifolia* woodlands) (**Figure 17a**). The 16 survey quadrats comprised of three vegetation types being BaBmMp (10 quadrats), MpBaBm (five quadrats) and MpCp (one quadrat). Two Keighery *et al.* (2012) quadrats associated with FCT 22 are found within the study area, with one located less than 20 m from the eastern boundary. The species composition of both FCT 22 and FCT 21c is similar to the quadrats in cluster 17a, associated with vegetation units BaBmMp and MpBaBm. Due to the distribution of sites from the Keighery *et al.* (2012) study, the quadrats in cluster 17a and at least parts of vegetation units BaBmMp and MpBaBm, are considered to be representative of FCT 22.

The second cluster (17b) (15 quadrats) were found to align with Keighery *et al.* (2012) quadrats associated with FCT S09 (*Banksia attenuata* woodlands over dense low shrublands) and FCT 23c (North-eastern *Banksia attenuata* – *Banksia menziesii* woodlands) (**Figure 17b**). The 15 survey quadrats within cluster 17b comprised of two vegetation units, BaBmEt (13 quadrats) and BaBmMp (two quadrats). Ten Keighery *et al.* 2012 quadrats associated with FCT S09 (six quadrats) and FCT 23c (four quadrats) occur within the study area. As the brief description and distribution of these two FCTs are similar, direct comparison of species composition was made to determine the more likely FCT. Dominant flora species for FCTs 23c and S09 and dominant flora in the cluster 17b quadrats (*Banksia attenuata, B. menziesii, Eremaea pauciflora, Hibbertia hypericoides and Mesomelaena pseudostygia*) are aligned. FCT 23c recorded 22 species also recorded in the survey quadrats, generally consisting of various understorey species. S09 quadrats recorded only six species that align with survey quadrats. The survey quadrats grouped in **Figure 17b** are therefore determined to most likely be representative of FCT23c.

The third cluster (17c) (**Figure 17c**) consisting of two quadrats (C10 and C15) were found to be most similar to Keighery *et al.* (2012) quadrats associated with to the State-listed Priority 3 FCT 23b (Northern *Banksia attenuata - Banksia menziesii* woodlands). Within the study area, a total of 14 established quadrats are associated with FCT 23c (Keighery *et al.* 2012). Species composition of the cluster 17c quadrats and those of the FCT 23b Keighery *et al.* (2012) quadrats is consistent, with the presence of key species such as *Banksia attenuata, B. menziesii, Eucalyptus todtiana* and a rich understorey. Quadrats C10 and C15 (within BaBmEt) are therefore determined to most likely be representative of FCT 23b.

The fourth cluster of quadrats (17d) (**Figure 17d**) were found to group with five FCTs; FCT 5 (Mixed shrub damplands), FCT 22 (*Banksia ilicifolia* woodlands), FCT S04 (*Regelia ciliata* Dandaragan Plateau wetlands), FCT S10 (*Calothamnus sanguineus* dense low shrublands on sandy laterites) and FCT S20 (Northern shrublands on sandy clays). Eight survey quadrats within cluster 17d are comprised of vegetation types MpCp (four quadrats) and MrKgMt (four quadrats). With the dominant species composition of vegetation units MpCp and MrKgMt not comparable to FCTs S04, 10 or 22, representation of these FCTs within the survey area is considered unlikely. Four Keighery *et al.* (2012) quadrats associated with FCT S20 occur within the study area. Species composition of FCTs S20 and 5 was found to align that that of the quadrats in cluster 17b, particularly key species including *Melaleuca preissiana, Melaleuca rhaphiophylla, Callitris pyramidalis* and *Melaleuca teretifolia*, however, *Melaleuca* 



*viminea,* dominant within vegetation unit MrKgMt, is not present within FCT 5. The survey quadrats of cluster 17d have therefore been determined to most likely be representative of FCT S20.

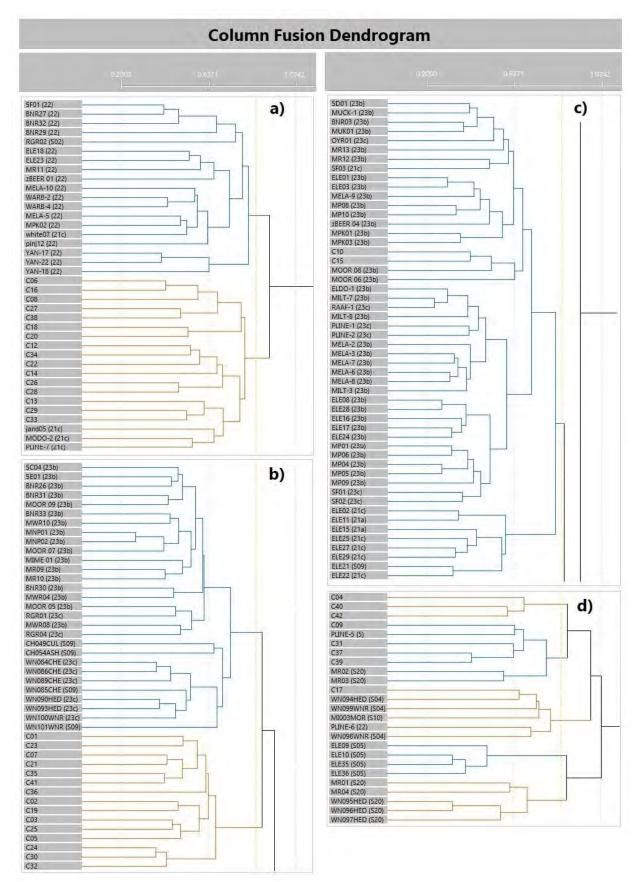


Figure 17 - Dendrogram Comparing Quadrats Against Keighery et al. (2012)



#### 5.2.6 Banksia Woodlands TEC

The desktop assessment identified the Banksia woodlands TEC to be present throughout the study area. The field assessment allowed for the confirmation of the extent and condition of Banksia woodland and the FCTs present within the survey area. The vegetation units BaBmEt, BaBmMp and MpBaBm were found to be similar to FCTs associated with the Banksia woodlands TEC and a more detailed diagnosis is provided below.

#### 5.2.6.1 Banksia Woodland TEC Characterisation

The six vegetation units recorded during the field assessment were assessed against the key diagnostic characters, as stipulated in the Conservation Advice (TSSC 2016), to confirm representation of the Banksia woodlands TEC. Results determined that three of the six recorded vegetation units; BaBmEt, BaBmMp and MpBaBm, dominated by *Banksia* species in the overstorey, are representative of the Banksia woodlands TEC (**Table 23**).

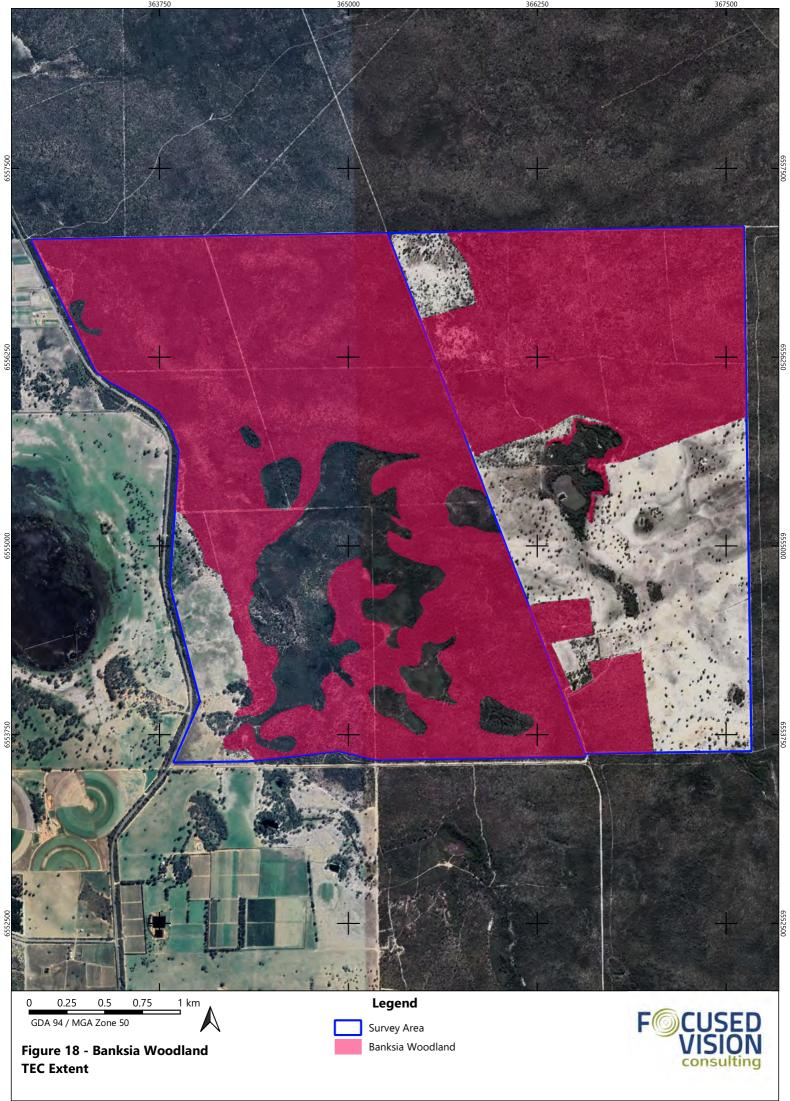
Based on the outcomes of the Banksia woodlands TEC diagnosis, the extent of this TEC within the survey area has been mapped and is presented in **Figure 18**. This area of Banksia woodlands occupies 890.43 ha (64.37%) of the 1,383.30 ha survey area.

Table 23 - Banksia Woodlands TEC Characterisation of the Recorded Vegetation Units

Key Character	Vegetation Unit					
(see key)	BaBmEt	BaBmMp	MpBaBm	МрСр	MrKgMt	Хр
a).	+	+	+	+	+	+
b).	+	+	+	+	+	+
c).	+	+	+	-	-	-
d).	-	+	-	-	-	-
e).	+	+	+	+	-	+
f).	+	+	+	+	+	-
g).	+	+	+	+	+	-
Diagnosis as BWL TEC	Confirmed	Confirmed	Confirmed			

#### Key:

- a) Swan Coastal Plain or Jarrah Forest location
- Soils and landform either deep Bassendean, Spearwood or occasionally Quindalup sands, sandy colluvium, Aeolian sands of the Ridge Hill Shelf or Whicher/Dandaragan Scarp
- c) Distinctive upper sclerophyllous layer dominated by Banksia attenuata, Banksia menziesii, Banksia ilicifolia or Banksia prionotes
- d) With (<u>although can be without</u>) an emergent tree layer of *Corymbia calophylla, Eucalyptus marginata* or *Eucalyptus gomphocephala*
- e) With (<u>although can be without</u>) other trees including *Eucalyptus todtiana, Nuytsia floribunda, Allocasuarina fraseriana, Callitris arenaria, Callitris pyramidalis* or *Xylomelum occidentale*
- f) Understorey/mid-ground sclerophyllous shrub layer including mostly Asteraceae, Dilleniaceae, Droseraceae, Ericaceae, Fabaceae, Haemodoraceae, Iridaceae, Myrtaceae, Orchidaceae, Proteaceae, Restionaceae
- g) Herbaceous ground layer including mostly Apiaceae, Asteraceae, Cyperaceae, Haemodoraceae, Poaceae, Restionaceae, Stylidiaceae





#### 5.2.6.2 Banksia Woodland Condition

The condition of the Banksia woodland vegetation within the survey area ranges from 'Degraded' to 'Excellent'. Just over half (51.78%) of the survey area is made up of Banksia woodland that is considered to be in 'Excellent' condition, with a total of 64.37% of the survey area supporting Banksia woodland. Throughout the survey area, Banksia woodland of condition poorer than 'Good' makes up less than 2% of the entire survey area (**Table 24**). Areas of Banksia woodland in poorer condition are located mostly in the southern section of Lot 5324 and the north-west section of Lot 8037.

Table 24 - Vegetation Condition of the Banksia Woodland within the Survey Area

Condition Category	Area within Survey Area (ha)	Percentage of the Survey Area (%)
Excellent	716.34	51.78
Very Good to Excellent	44.42	3.21
Very Good	82.30	5.95
Good to Very Good	0.00	0.00
Good	20.67	1.49
Degraded to Good	17.25	1.25
Degraded	9.45	0.68
TOTAL	890.43	64.37

#### 5.2.6.3 Banksia Woodland Patch

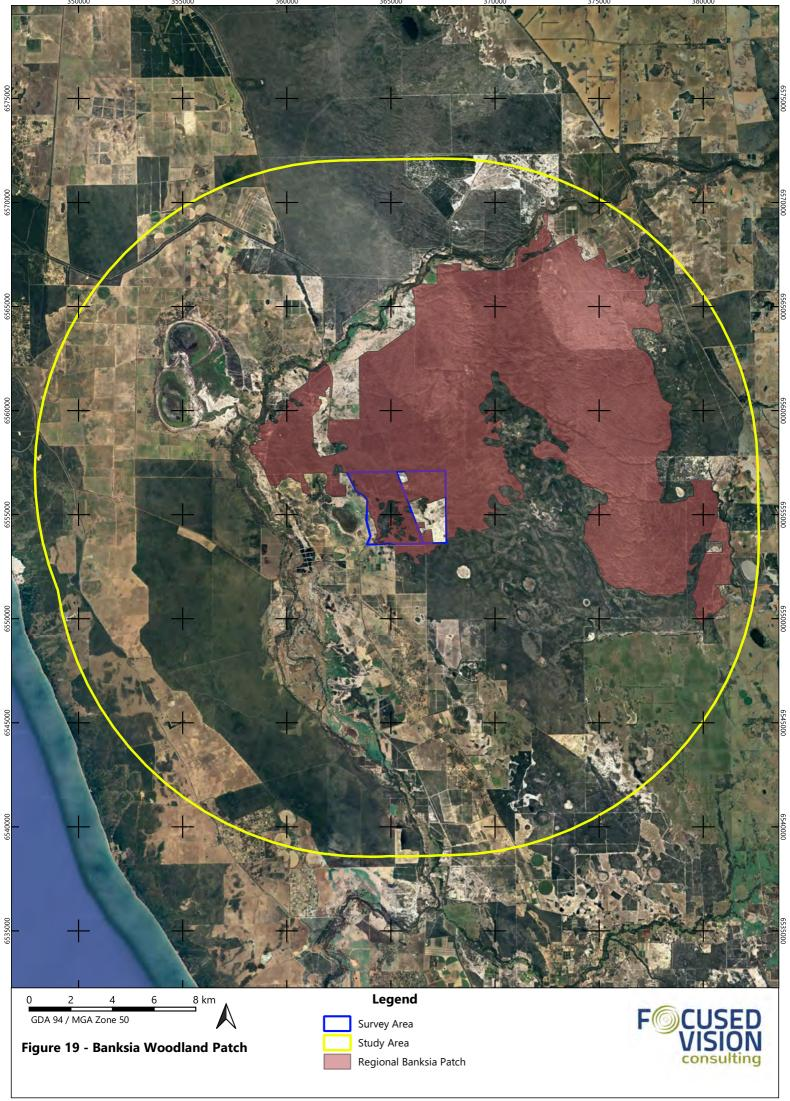
The Banksia woodlands TEC within the survey area is connected to a larger patch of Banksia woodland that spans much of the surrounding region. Including the Banksia woodland vegetation units identified within the survey area, this broader patch was found to be approximately 19,064.75 ha in size. The spatial extent of the regional Banksia woodland patch is presented in **Figure 19**.

The Banksia woodland patch, of which the Banksia woodland of the survey area is a part of, is situated in a region of historical disturbance, primarily for agriculture. The patch is relatively intact with large areas of remnant vegetation existing in conservation areas, such as the Moore River National Park and Moore River Nature Reserve. The overall, conservative average condition of the regional Banksia woodland patch that is connected to the Banksia woodland within the survey area is considered to be 'Good' or better, and in most cases would likely be in 'Excellent' condition.

The Conservation Advice (TSSC 2016) specifies minimum patch sizes based on vegetation condition as follows:

- Pristine no minimum patch size
- Excellent 0.5 ha
- Very Good 1 ha
- Good 2 ha.

To be considered a Matter of National Environmental Significance (MNES) protectable under the EPBC Act, a Banksia woodland patch must meet at least the 'Good' condition category as outlined in the Conservation Advice (TSSC 2016), based on the conservative average condition across the patch and the size of the regional patch (19,064.75 ha), the Banksia woodlands within the survey area are considered eligible for inclusion in the Banksia woodlands TEC.





#### 5.2.7 SCP22 – Banksia ilicifolia woodlands

Floristic analysis of the survey data against the Keighery *et al.* (2012) dataset identified 16 quadrats within the vegetation units BaBmMp (ten quadrats) and MpBaBm (five quadrats) and MpCp (one quadrat) that are most similar to FCT 21c (Low lying *Banksia attenuata* woodlands) and to a lesser degree, FCT 22 (*Banksia ilicifolia* woodlands). Both of these are State-listed Priority 3 ecological communities.

The species composition of the abovementioned vegetation units aligns with both FCT 21c and FCT 22, however two Keighery *et al.* (2012) sampled quadrats for FCT 22 are present within the study area, suggesting a greater likelihood that FCT 22 is represented in the survey area. The known distribution of FCT 21c is between Bunbury and Yallingup, approximately 158 km south of the survey area (Gibson *et al.* 1994), which suggests that FCT 21c is less likely to be represented within the survey area.

#### 5.2.8 SCP23b - Northern Banksia attenuata - Banksia menziesii woodlands

Floristic analysis of the survey data against the Keighery *et al.* (2012) dataset identified two that most closely align with the State-listed Priority 3 FCT 23b (Northern *Banksia – Banksia attenuata* woodlands). It is considered likely that pockets of this FCT occur within the vegetation unit BaBmEt.

# 5.2.9 Clay Pans of the Swan Coastal Plain

Floristic analysis of the survey data against the Keighery *et al.* (2012) dataset indicated that the 10 quadrats associated with the Melaleuca woodlands were most similar to FCT 5 (Mixed shrub damplands). These quadrats were not found to align with FCTs of the Clay Pans TEC, specifically FCT 7 or FCT 9. Furthermore, species characteristic of the suite of ecological communities that make up the Clay Pans TEC were not recorded within the survey area; therefore, it can be determined that the Clay Pans TEC and its synonymous communities are not present within the survey area.

# 5.2.10 Tuart (Eucalyptus gomphocephala) Woodlands and Forests of the Swan Coastal Plain

Floristic analysis of the survey data against the Keighery *et al.* (2012) dataset identified no similarity of recorded quadrats to the FCTs associated with the Tuart woodlands TEC. Furthermore, no *Eucalyptus gomphocephala* trees were recorded within the survey area and therefore, it can be confirmed that the Tuart woodlands and forests TEC is not supported by the survey area.

### 5.2.11 Fauna

A total of 21 vertebrate fauna species were recorded in the field assessment, either from direct sightings, or evidence such as calls, scats, tracks, digging, foraging evidence, feathers or bones. Of the 21 species, three are introduced and 18 are birds (**Appendix H**). The introduced species included the Pig, Rabbit and Laughing Kookaburra; common pests in the Perth area.

### 5.2.11.1 Significant Fauna

One fauna species of conservation significance, Carnaby's Black-Cockatoo (*Calyptohynchus latirostris*), was observed during the field assessment. This species is listed as Endangered under the EPBC Act and as Schedule 2 under the WC Act. Although this species was observed outside the survey area, it is likely this species utilise the survey area as assessed in **Section 5.2.13**.

The Black-striped Snake (*Neelaps calonotos*) was not recorded from targeted searches during the field assessment, which may have been due to rainfall at the time, however, the species' presence can confidently be predicted to be 'resident' within the survey area, based on the presence of suitable habitat and previous nearby records.



The post-field survey assessment of the likelihood of occurrence of conservation fauna within the survey area is presented in **Table 25**.

Table 25 – Post-Field Survey Results of Conservation Significant Fauna Likelihood of Occurrence Assessment

Species	Conservation Significance	Preferred Habitat	Post-Survey Expected Occurrence	Source
REPTILES				
Ctenotus gemmule (Jewelled Sand- plain Skink	CS2 (P3)	Sandplains supporting heath with banksia or mallee woodlands	resident	4
Neelaps calonotos (Black-striped Snake)	CS2 (P3)	Sandy soils supporting heath and banksia/eucalypt woodland	resident	1
Lerista christinae (Bold-striped Slider)	CS3	Heath and Banksia woodlands	resident	4
Morelia spilota imbricata (Carpet Python (south-west population))	CS3	Diverse, often associated with rocks and/or fallen timber	resident	2
BIRDS				
Apus pacificus (Fork-tailed Swift)	CS1 (M, S5)	Aerial	irregular visitor	1,3
Calyptorhynchus banksii naso (Forest Red-tailed Black-Cockatoo)	CS1 (VU, S3[v])	Eucalypt forests and woodlands	irregular visitor	1,2,3
Calyptorhynchus latirostris (Carnaby's Black-Cockatoo)	CS1 (EN, S2[e])	Sandplain banksia/eucalypt woodlands	regular visitor	1,2,3
Calyptorhynchus baudinii (Baudin's Black-Cockatoo)	CS1 (VU, S2[e])	Karri and Marri forests	vagrant	1
Falco peregrinus (Peregrine Falcon)	CS1 (S7)	Diverse, nesting often on cliffs or in large trees	resident	1
Ninox connivens (Barking Owl)	CS2 (P2, WR)	Eucalypt forests and woodlands	vagrant	4
Tyto novaehollandiae (Masked Owl)	CS2 (P2, WR)	Eucalypt forests and woodlands	vagrant	4
Lophoictinia isura (Square-tailed Kite)	CS3 (WR)	Open forests, heathlands, scrub	regular visitor	1
Platycercus icterotis (Western Rosella)	CS3 (WR)	Open eucalypt forests and woodlands	irregular visitor	1,2
Stipiturus malachurus (Southern Emuwren)	CS3 (HS)	Low, dense heath	regular visitor	1
Myiagra inquieta (Restless Flycatcher)	CS3 (HS)	Open forests, woodlands	irregular visitor	1,2
MAMMALS				
Dasyurus geoffroii (Chuditch)	CS1 (V, S3[v])	Forest, woodlands, often associated with rocky areas	vagrant	2,3
Cercartetus concinnus (Western Pygmy-possum)	CS3 (LS)	Eucalypt forests, woodlands and mallee	resident	4
<i>Hydromys chrysogaster</i> (Rakali, Water- Rat)	CS2 (P4)	Natural or man-made freshwater bodies	irregular visitor	2
Notamacropus irma (Brush Wallaby)	CS2 (P4)	Banksia woodland and eucalypt forests to woodlands with dense understorey	resident	1,2
Isoodon fusciventer (Quenda)	CS2 (P5)	Dense heaths and understorey around wetlands or banksia/jarrah woodlands	vagrant	4



Species	Conservation Significance	Preferred Habitat	Post-Survey Expected Occurrence	Source
<i>Mormopterus kitcheneri</i> (Western Freetail-Bat)	CS3 (LS)	Dry sclerophyll forest or heath, mallee woodland	resident	4
<i>Pseudomys albocinereus</i> (Noodji, Ash- grey Mouse)	CS3 (LS)	Banksia woodlands and heaths on sand	resident	1,2
Sminthopsis 'dolichura' (Little Dunnart)	CS3 (LS)	Banksia woodlands with well- developed understorey	resident	4
Sminthopsis fuliginosus (Grey-bellied Dunnart)	CS3 (LS)	Banksia woodlands with well- developed understorey	resident	4
Tarsipes rostratus (Honey Possum)	CS3 (LS)	Species-rich proteaceous woodlands and heaths	resident	4
INVERTEBRATES				
Hesperocolletes douglasi (short- tongued bee)	CS1 (S3[Ex])	Banksia woodland	resident	1
Hylaeus globuliferus (Woollybush Bee)	CS2 (P3)	Banksia woodland	resident	2
Glossurocolletes bilobatus (short-tongued bee)	CS2 (P2)	Banksia woodland	resident	1
Leioproctus contrarius (short-tongued	CS2 (P3)	Banksia woodland	resident	1,2
Synemon gratiosa (Graceful Sun-Moth)	CS2 (P4)	Banksia woodland and coastal heath; dependent on few food-plant species ( <i>Lomandra</i> spp.)	irregular visitor	2
Antichiropus UBS2 (millipede)	CS3 (SRE)	Banksia woodland	resident	4
Aname mellosa group (spider)	CS3 (SRE)	Banksia woodland	resident	4
Kwonkan sp. (spider)	CS3 (SRE)	Banksia woodland	resident	4

Source: 1 (Atlas of Living Australia, ALA 2021), 2 (NatureMap, DBCA 2021b), 3 (PMST, DAWE 2021d), 4 (BCE database)



# 5.2.12 Fauna Habitats

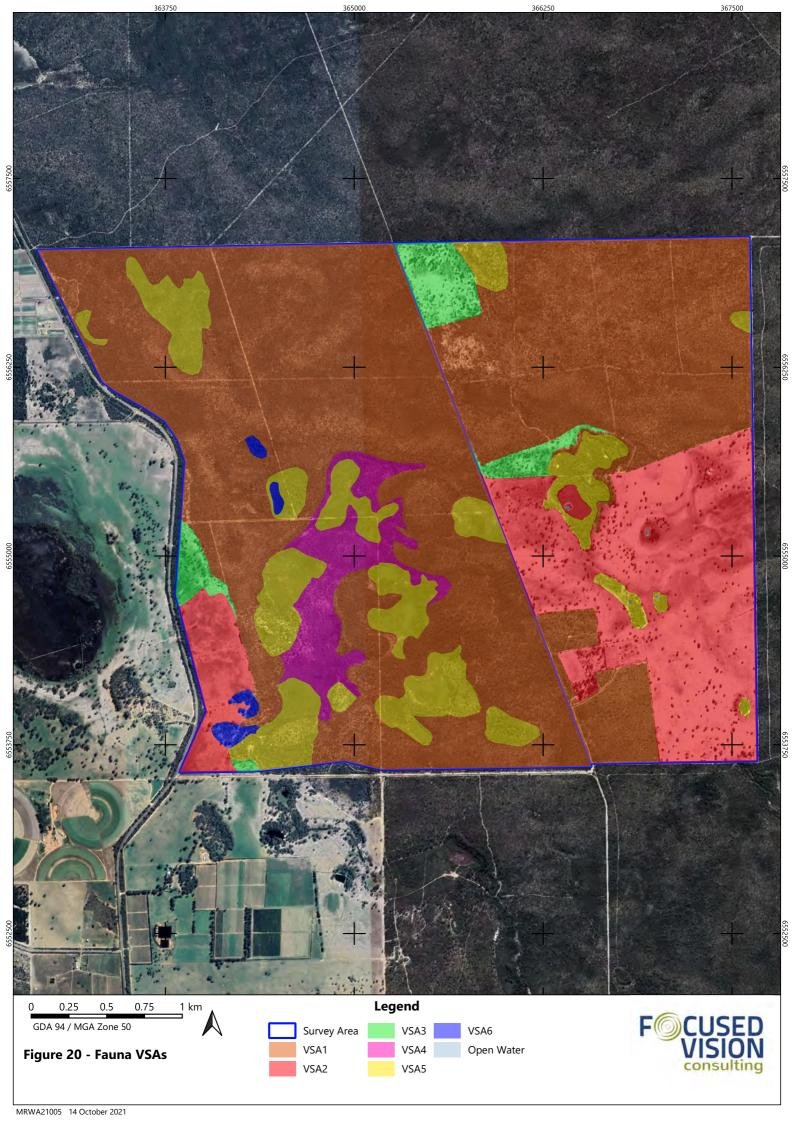
The survey area was found to support six VSAs, as summarised in **Table 26**. The spatial extent of the various fauna habitats (VSAs) within the survey area is presented in **Figure 20**.

Table 26 - Summary of Vegetation and Substrate Associations (VSAs)

VSA Description	Photograph	Area (ha)	Area (%)
VSA1 - Banksia Woodland Woodland comprised of trees of <i>Banksia</i> attenuata and <i>Banksia menziesii</i> to 6 m, with isolated <i>Banksia ilicifolia</i> to 4 m and scattered <i>Eucalyptus todtiana</i> and <i>Corymbia calophylla</i> to 6 m over a complex understorey of mixed myrtaceous, proteaceous shrubs, which is often dense. Substrate is deep, pale grey sand. Excellent condition.		838.54	60.62
VSA2 - Pasture  Cleared with no mid or upper storey providing a tree layer, refuge or cover.  Ehrharta calycina present in areas.  Substrate is deep, pale grey sand.  Completely Degraded condition.		267.70	19.35
VSA3 - Open Grasstree Scrubland Bare ground with scattered Nuytsia floribunda, Melaleuca preissiana and Eucalyptus todtiana over stands of Xanthorrhoea preissii and bare ground with Podotheca gnaphalioides. Substrate is deep, white sand. Degraded condition.		43.24	3.13



VSA Description	Photograph	Area (ha)	Area (%)
VSA4 - Pine Scrubland Scrubland of Sandplain Pine ( <i>Callitris</i> sp.) to 3 m with over a dense Myrtaceous understorey dominated by <i>Kunzea micrantha</i> . Substrate is rocky, brown sand. Good condition.		55.96	4.05
VSA5 - Melaleuca Scrubland Banksia scrubland with scattered <i>Melaleuca</i> preissiana trees to 12 m over <i>Kunzea</i> micrantha subsp. micrantha in flower. Substrate is rocky brown sand and pale grey to white sand. Good condition.		169.65	12.26
VSA6 - Banksia – Flooded Gum Woodland Trees of Banksia attenuata and Banksia grandis to 6 m, with Eucalyptus rudis to 16 m over a complex understorey of mixed Myrtaceous, Proteaceous shrubs. Substrate is white sand and pale brown sandy loam. Good condition.		7.99	0.58
Open Water	Security Control of the Control of t	0.24	0.02
	TOTAL	1,383.34	100





#### 5.2.13 Black-Cockatoo Habitat Assessment

#### 5.2.13.1 Observed Black-Cockatoos

Two flocks of Carnaby's Black-Cockatoo were recorded during the field assessment. One flock with an estimated minimum of 50 individuals was recorded 13 km south of the survey area within a stand of *Corymbia calophylla* and planted *Corymbia maculata* trees, adjacent to dam water sources (369415 mE, 6542177 mN), see **Section 5.2.13.4**. Given the early time they were recorded here (0740 hours), and the unfavourable foraging weather conditions (raining and mild), it is possible the stand of trees was the flock's night roost. A targeted roost survey would be required to confirm this.

The second flock of Carnaby's Black-Cockatoos was observed 200 m from the survey area (363669 mE, 6553361 mN; see **Section 5.2.13.4**), with an estimated minimum of 100 individuals. This flock was recorded at 0830 hours when rain was easing. The flock was observed foraging on roadside *Banksia attenuata* and a pastoral crop of wild radish (*Raphanus raphanistrum*).

### 5.2.13.2 Foraging Habitat

The majority of the survey area supports Banksia woodlands (VSA1 and VSA6) which is optimal foraging habitat for Black-Cockatoo's, particularly Carnaby's Black-Cockatoo. The areas of bare ground, or mostly bare ground (VSA2 and VSA3) provide little to no foraging habitat. The extensive Banksia woodlands (VSA1 and VSA6) making up majority of the survey area, are in excellent condition and mostly support dense stands of Banksia trees. Application of the foraging habitat scoring methodology resulted in foraging habitat quality as summarised in **Table 27**.

Table 27 - Summary of Black-Cockatoo Foraging Habitat Quality within the Survey Area

		Habitat Quality Scores			
VSA	Habitat	Vegetation Characteristics	Site Context	Stocking Rate/ Species Density	Total Score
Carna	by's Black-Cockatoo				
1	Banksia Woodland	4	2	1	7
2	Pasture	1	NA	NA	1
3	Open Grasstree Scrubland	2	NA	NA	3
4	Pine Scrubland	2	NA	NA	4
5	Melaleuca Scrubland	3	2	1	6
6	Banksia – Flooded Gum Woodland	3	2	1	6
Forest	: Red-tailed Black-Cockatoo				
1	Banksia Woodland	2	NA	NA	2
2	Pasture	0	NA	NA	0
3	Open Grasstree Scrubland	1	NA	NA	1
4	Pine Scrubland	0	NA	NA	0
5	Melaleuca Scrubland	1	NA	NA	1
6	Banksia – Flooded Gum Woodland	2	NA	NA	2

Foraging Habitat Quality Scores:

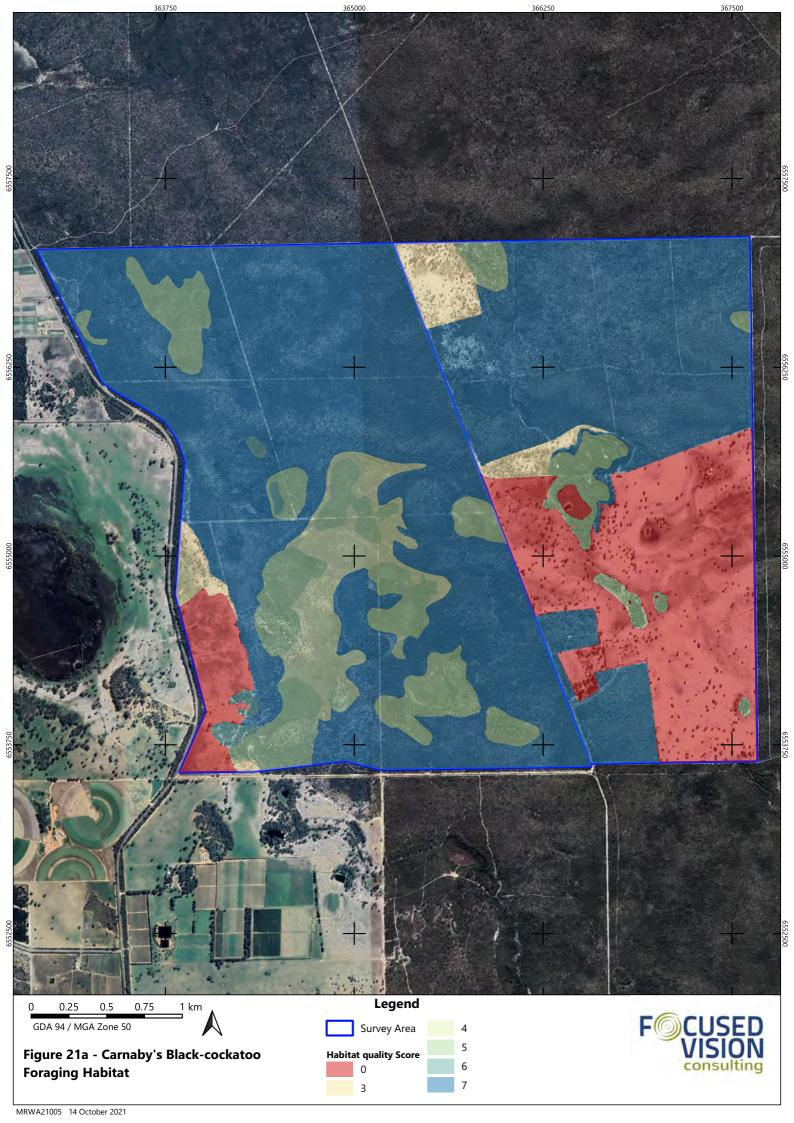
 $<sup>0 = \</sup>text{none/negligible}$ ; 1 = negligible to low; 2 = low; 3 = low to moderate; 4 = moderate; 5 = moderate to high; 6 = high; 7/7 + = very high Note: context and species density scores not added where vegetation characteristics scores are < 3

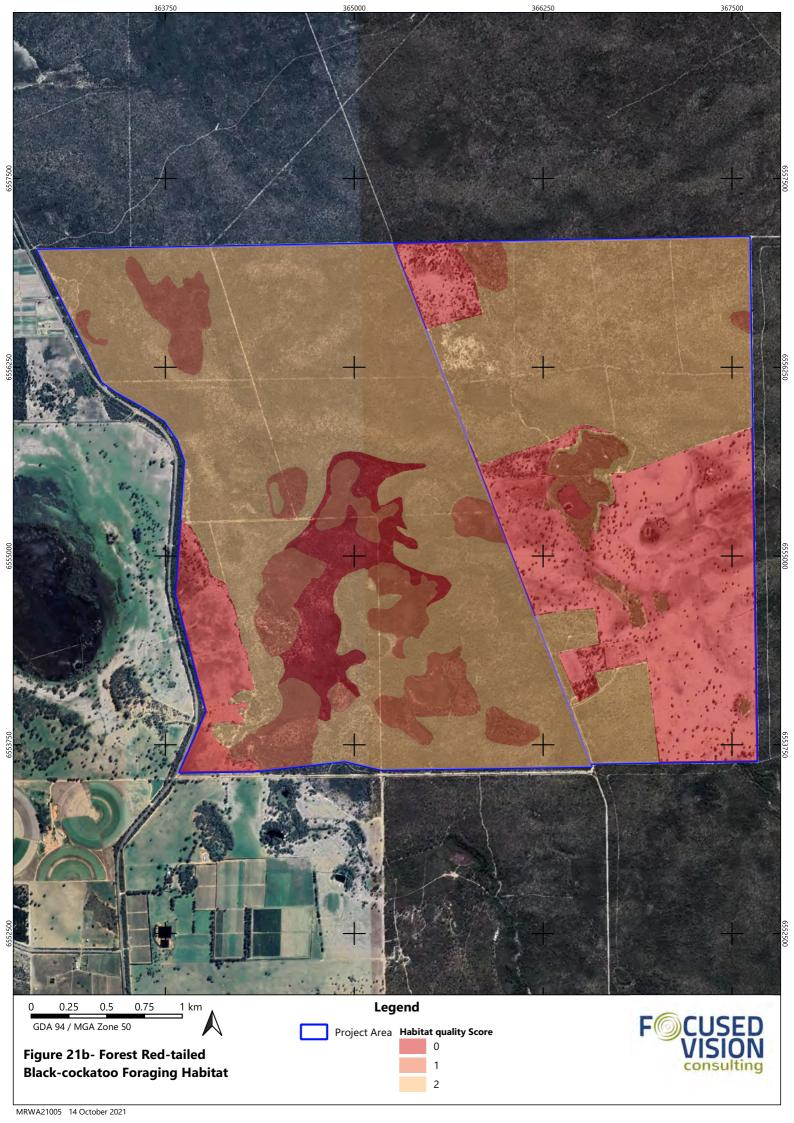


More than half of the survey area (61.19%) provides 'moderate' to 'high' foraging habitat for the Carnaby's Black-Cockatoo, predominantly a result of abundant native tree species (*Banksia attenuata* and *B. menziesii*) throughout the vegetation present. These tree species are known to be mainstays of the Carnaby's Black-Cockatoo diet and their density does not vary dramatically throughout the Banksia woodland habitats (VSA1 and VSA6) (Groom 2011).

With a relatively complex mix of melaleuca shrubs and occasional shrubs of *Banksia telmatiaea* and *Banksia incana*, further preferred food sources are also present including Marri, *B. ilicifolia* and *Hakea* spp. Although quality foraging habitat for Carnaby's Black-Cockatoo is present, no evidence of foraging (chewed Marri nuts or Banksia cones) was observed during the field assessment; however, vegetation within the survey area is likely to have been used previously and may be used in the future for foraging given that suitable habitat exists.

Limited foraging habitat for the Forest Red-tailed Black-Cockatoo was present within the survey area. Marri and Jarrah are the mainstays for the Forest Red-tailed Black-Cockatoo, comprising 90% of the diet (Johnstone and Kirkby 1999). No Jarrah trees and a low number of Marri trees (51) were recorded within the survey area. Few scattered *Eucalyptus todtiana* trees were present which are also a known foraging tree species (M. Bamford, pers. obs). As a result, the survey area provides foraging habitat for this species ranging from a quality score of 0 ('none/negligible') to 2 ('low').







### 5.2.13.3 Breeding Habitat

A total of 21 trees suitable for Black-Cockatoo nesting (DBH > 500 mm) were recorded within the survey area. All 21 trees are *Corymbia calophylla* with their rankings summarised in **Table 27** and further details in **Appendix J**. Of these, 13 are rank 5 (no suitable hollows for Black-Cockatoos) and seven are rank 4 (have unsuitable hollows). One tree was found to have a potentially suitable hollow, but with no evidence of use by Black-Cockatoos (rank 3). No trees were found to be rank 2 (sufficient DBH, suitable hollow/s and evidence of use) nor rank 1 (active nest). The locations of the recorded potential breeding trees are presented in **Figure 22**.

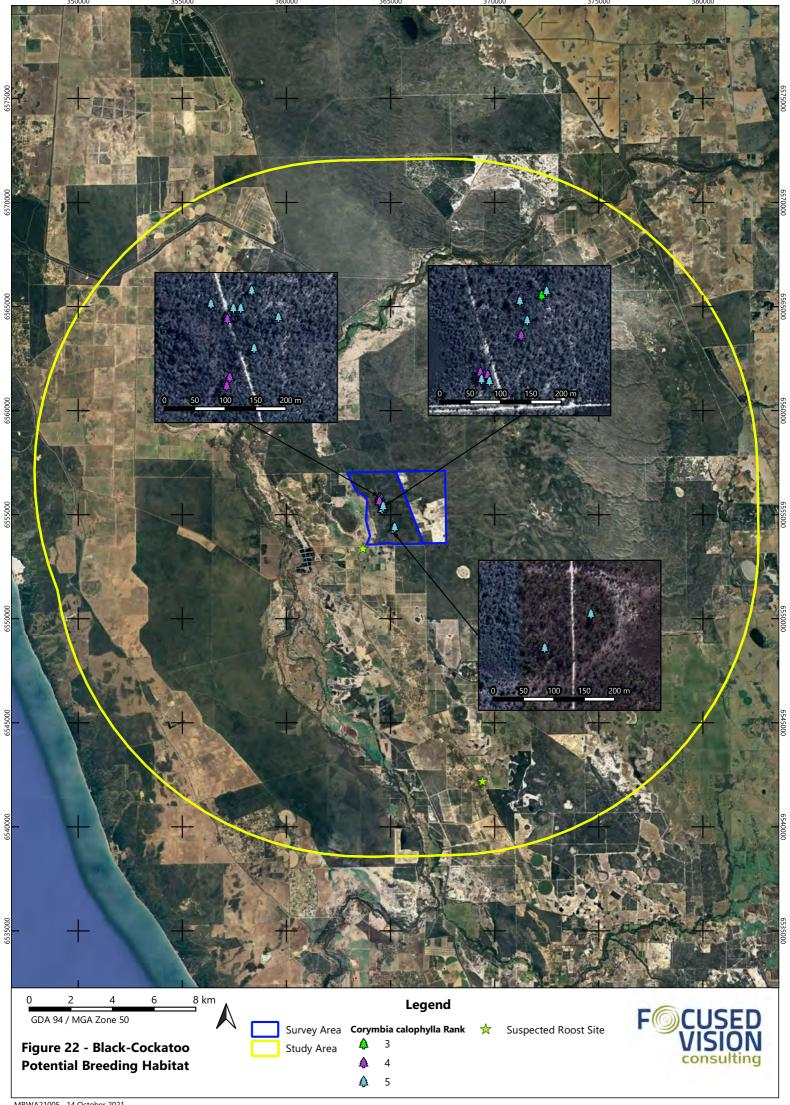
Table 28 - Summary of Potential and Future Potential Breeding Trees for Black-Cockatoos

Rank	Rank Description	No. of Potential Breeding Trees
5	Sufficient DBH, no hollows	13
4	Sufficient DBH and unsuitable hollow/s	7
3	Sufficient DBH, potential hollow/s, no evidence of BCs	1
2	Sufficient DBH, suitable hollow/s, evidence	0
1	Active nest	0
X	Sufficient DBH, potential hollow/s colonised by bees	0
	TOTAL	21

### 5.2.13.4 Roosting Habitat

The desktop identified two potential roosting sites 7 km and 13 km south of the survey area, with no known roosting sites within the study area. No existing night-roosts were positively identified during the field survey; however, there is the potential for roosting to occur amongst the taller trees (*Corymbia calophylla, Eucalyptus rudis* and tall *E. todtiana*) in Lot 5324, particularly within VSA6 (**Figure 20, Figure 22**). No large trees were found within Lot 8037.

Adjacent and nearby to the survey area are several patches of tall trees (Marri, Pine and Spotted Gum) along Cowalla Road, which may also provide roosting habitat for Black-Cockatoos. The first flock of Carnaby's Black-Cockatoo observed during the field assessment was located at the unconfirmed roost site identified from the desktop assessment, approximately 13 km south of the survey area (**Figure 22**).





### 6 DISCUSSION

#### 6.1 FLORA

A total of 353 flora species was recorded from the two phases of flora and vegetation field assessments, which includes 324 (92.05%) native species and 28 (7.95%) introduced (weed) species. The low proportion of weeds can be attributed to the relatively large areas of contiguous vegetation not subject to edge effects including weed invasion. Weed densities were observed to be higher in areas adjacent to current pastoral activity and historic clearing.

The native floral diversity (324 species) of the survey area is considered high, which is largely attributable to excellent vegetation condition, favourable seasonal conditions and a robust survey consisting of two phases of field assessment.

Of the flora specimens collected, with the exception of 53 specimens (15%), 85% (299 species) were able to be identified with certainty to species level, due to inadequate or sterile material for identification purposes.

No species listed as Threatened flora under the WC Act or under the EPBC Act were recorded. Four Priority flora species were recorded during the field assessment, which were identified during the pre-field desktop assessment as either to 'likely to occur' or 'may occur'. The survey area is considered potentially suitable habitat for a number of Priority flora, based on known distribution and the provision suitable habitat within the survey area.

The timing of the field surveys (October and November) is considered to have been optimal for the identification of flowering flora and annual and ephemeral species and therefore, it is likely that a large proportion of species supported by the survey area were recorded. Re-assessment of flora likelihood of occurrence did not suggest that Threatened flora is likely to occur within the survey area, based on observations and vegetation assessment within the field. Rather, the conclusions for Threatened flora were that they 'may' occur. Further targeted surveys to detect Threatened flora are considered unlikely to be necessary.

No DP plants or WoNS were recorded within the survey area; however, a total of 28 introduced species were recorded. Two of the introduced flora recorded, *Ursinia anthemoides* and *Hypochaeris glabra* are considered widespread, occurring in 15 and 18 quadrats across the survey area, respectively. *Ursinia anthemoides* is considered 'unrated' in its impact; and is known to spread rapidly through native vegetation (DPaW 2013). *Hypochaeris glabra* is considered a weed of 'high' impact generally in areas where water availability is greater (DPaW 2013). *Ehrharta calycina* was not recorded abundantly throughout intact vegetation; however, its presence in high density within and adjacent to cleared areas of Lot 5327 provides opportunity for this species to invade nearby vegetation. Establishment of this species could increase the risk of fire and diminish vegetation condition within the survey area.

#### 6.2 VEGETATION

### 6.2.1 Vegetation Units

Six vegetation units and two 'other' mapped areas were recorded across the survey area from 42 quadrats. The number of quadrats recorded is considered to have adequately sampled the various vegetation units, between five and 15 quadrats sampled within each vegetation unit. Vegetation unit 'Xp' was not defined from quadrats, due to only being reparented in poor condition ('Degraded to Completely Degraded') in the survey area.

Five of the vegetation units (all besides vegetation unit Xp) are broadly classified as either 'Banksia woodlands' on the upper and mid-slopes, or 'Melaleuca woodlands' on lower slopes, valley floors and in the wetlands areas. Vegetation type 'MpBaBm' supports species that are characteristic of both Banksia and Melaleuca Woodlands,



which typically occurs on the lower slopes and at the interface between lower wetland areas and mid- to upperslope Banksia woodlands.

Three of the vegetation units (BaBmEt, BaBmMp and 'MpBaBm) are considered to be representative of the 'Banksia woodlands TEC', based on species composition and habitat, see **Section 6.3**.

### 6.2.2 Vegetation Condition

The condition of the vegetation within the survey area ranges from 'Excellent' to 'Completely Degraded', with more than half of the survey area found to be in 'Excellent' condition. Areas in 'Excellent' condition are predominantly found within Banksia woodland vegetation units (BaBmEt, BaBmMp and MpBaBm). Vegetation unit Xp and cleared areas have been subject to disturbance and historic clearing and are in 'Degraded to Completely Degraded' or 'Completely Degraded' condition, void of native vegetation or generally presenting open spaces of with only sparse native upper storey species (*Melaleuca preissiana, Eucalyptus todtiana, Xanthorrhoea preissii* and *Nuytsia floribunda*) and little to no native understorey.

Areas where vegetation condition is poorer than 'Very Good' were observed to occur adjacent to areas of disturbance where opportunities for weed invasion are provided.

### 6.3 THREATENED AND PRIORITY ECOLOGICAL COMMUNITIES

Of the six potentially occurring conservation significant ecological communities identified in the desktop assessment, three were determined to be represented within the study area; the Commonwealth-listed Endangered Banksia woodlands TEC and the State-listed PECs, 'Banksia ilicifolia woodlands' and 'Banksia attenuata – Banksia menziesii woodlands' (both of which are components of the Commonwealth-listed Banksia woodlands TEC).

Vegetation representative of the Banksia woodlands TEC covers a total of 869.59 ha within the survey area, and forms part of a greater regional Banksia woodland patch that is 19,064.75 ha in size. Vegetation units BaBmEt, BaBmMp and MpBaBm are floristically similar to FCTs that comprise the Banksia woodlands TEC (FCTs 22, 23b, 23c and S20) and meet the key characteristics outlined by the Conservation Advice (TSSC 2016).

Floristic analysis of quadrat data determined that overall, FCTs 5, 21c, 22, 23b, 23c, SCP09 and S20 are or may be represented within the survey area. Of these, FCTs 22 and 23b are also of State conservation-significance (P3 PECs) and therefore, the relevant quadrats, those associated with BaBmEt, BaBmMp and MpBaBm, were further analysed in the context of species composition and known distribution of the FCTs. Due to the known distribution of FCT 21c being some distance from the survey area, it was inferred that vegetation units BaBmMp and MpBaBm, comprising 489.58 ha of the survey area, are most likely also representative of the Priority 3 *Banksia ilicifolia* woodlands (FCT 22). Floristic analysis and species composition also determined that vegetation unit BaBmEt is most likely representative of the Priority 3 *Banksia attenuata – Banksia menziesii* woodlands (FCT 23b).



#### 6.4 VEGETATION OF SIGNIFICANCE

### 6.4.1 Nationally Significant Vegetation

The National significance of the vegetation units was assessed based on presence of:

- populations of Threatened (EPBC listed) species
- TECs listed as nationally (EPBC) significant
- Ramsar Wetlands of International Importance (DAWE 2021a).

### 6.4.1.1 Threatened Flora

No EPBC listed Threatened flora were recorded in the field assessment therefore, none of the recorded vegetation units are of significance due to this factor.

# 6.4.1.2 Threatened Ecological Communities

Vegetation units BaBmEt, BaBmMp and MpBaBm are representative of the EPBC listed Banksia woodlands TEC and are therefore of significance due to this factor.

#### 6.4.1.3 Ramsar Wetlands

No Ramsar wetlands occur within the survey area and therefore, none of the recorded vegetation units are of significance due to this factor.

### 6.4.2 State Significant Vegetation

The State significance of the vegetation units was assessed based on presence of:

- State-listed Threatened flora or TECs
- land within (or areas recommended by DBCA for inclusion) the State-managed conservation estate.

#### 6.4.2.1 Threatened Flora

No State-listed Threatened flora were recorded within the survey area, nor are any likely to occur, and therefore, none of the recorded vegetation units are of significance due to this factor.

### 6.4.2.2 Threatened Ecological Communities

None of the vegetation units recorded in the survey area are representative of any TEC listed under the BC Act, therefore, none are of significance due to this factor.

### 6.4.2.3 Conservation Estate

There are no areas (or areas recommended by DBCA for inclusion) within the State-managed conservation estate and therefore, none of the recorded vegetation units are of significance due to this factor.

### 6.4.3 Regionally Significant Vegetation

The regional significance of the vegetation units was assessed based on:

- the presence of populations of Priority flora or ecological communities
- the presence of ESAs or areas relevant to a conservation scheme
- the presence of conservation category wetlands
- their role in maintaining important ecological processes
- the presence of high diversity of flora, fauna, communities, or community structure
- the presence of flora species exhibiting range extensions or undescribed species
- having a restricted regional distribution
- being represented by less than 30% of the pre-European extent.



### 6.4.3.1 Priority Flora

Four Priority flora were recorded during the field assessment (**Table 19**), comprising of two Priority 3 species and two Priority 4 species across five vegetation units. Therefore, the vegetation units within which these species occur, BaBmEt, BaBmMp, MpBaBm, MpCp and MrKgMt, may be considered regionally significant due to this factor. Collectively, these vegetation units account for 274.9 ha (83.75%) of the survey area.

### 6.4.3.2 Priority Ecological Communities

One State-listed PEC was identified to occur within the study area (*Banksia ilicifolia* woodlands). Two vegetation units, BaBmMp and MpBaBm are representative of the PEC and align with the defined species composition of Keighery *et al.* (2012) quadrats associated with FCT 22. Therefore, areas of vegetation units BaBmMp and MpBaBm are considered to be of regional significance due to this factor.

### 6.4.3.3 ESAs or Conservation Areas

There are no conservation areas found within the study area; however, several ESAs are present found where geomorphic wetlands are situated. The ESAs found fall within all six vegetation units and the Cleared / Open Water areas. Therefore, vegetation units BaBmMp, MpBaBm, MpCp and MrKgMt are considered to be of regional significance due to this factor.

# 6.4.3.4 Conservation Category Wetlands

There are seven conservation category wetlands within the survey area that their collective boundaries intersect all vegetation units within the survey area. The predominant vegetation units supporting floodplain and fringing vegetation are BaBmMp, MpBaBm, MpCp and MrKgMt. Therefore, these vegetation units are considered to be of regional significance due to this factor.

### 6.4.3.5 Maintaining Important Ecological Processes

The vegetations units BaBmMp, MpBaBm, MpCp and MrKgMt defined and mapped within the survey area are considered to play a role in maintaining ecological processes, being that they represent groundwater dependent ecosystems (GDEs), particularly where geomorphic wetlands are present. Classified at a level of 'High potential GDE (national assessment)' or 'Low potential GDE (national assessment)' (BoM 2012). It is likely that these vegetation units support GDEs as they support vegetation and flora dependent on groundwater, including *Melaleuca preissiana* and *Banksia littoralis*. Therefore, vegetation units BaBmMp, MpBaBm, MpCp and MrKtMt are considered to be of regional significance due to this factor.

### 6.4.3.6 High Diversity

The Banksia woodlands are considered highly diverse and complex, identifying an average of 50 species per 100 m<sup>2</sup> (TSSC 2016). The Banksia woodland associated vegetation types BaBmEt, BaBmMp and MpBaBm recorded an average of 47.4, 34.2 and 21.8 species per 100 m<sup>2</sup>, respectively. A total of 26 Keighery *et al.* (2012) quadrats associated with Banksia woodlands FCTs are present within the study area, recording an average of 46.1 species per 100 m<sup>2</sup>, with individual quadrats recording between 13 and 81 species. This indicates that vegetation units BaBmMp and MpBaBm recorded less than the average species diversity of the local area, while BaBmEt recorded higher species diversity.

A total of 16 Keighery *et al.* (2012) quadrats associated with Melaleuca woodland FCTs (7, S02, S03, S06 and S20) are present within the study area, recording an average of 29.4 species per 100 m<sup>2</sup>, with individual quadrats recording between 7 and 60 species. Within the survey area, vegetation units MpCp and MrKgMt recorded an average of 24.0 and 20.6 species per 100 m<sup>2</sup>, respectively. This indicates that vegetation units MpCp and MrKgMt support species diversity slightly below the average of the local area.



In conclusion, vegetation unit BaBmEt was found to support high species diversity and is therefore considered to be of regional significance due to this factor.

# 6.4.3.7 Range Extending and Undescribed Flora

Of the recorded flora, none are considered to be exhibiting an extension beyond their currently documented range of occurrence, in accordance with records of the WAH (WAH 1998-). One undescribed and indetermined species *Scholtzia*?sp. Wongonderrah (M.E. & M.R. Trudgen 12000) was recorded within vegetation unit BaBmEt; therefore, this vegetation unit is considered to be of regional significance due to this factor.

## 6.4.3.8 Restricted Regional Representation and Distribution

The most important aspect in the consideration of regional significance of vegetation is the representation of that vegetation in the region. Vegetation units are considered significant if they are poorly represented regionally. Two vegetation associations defined by Shephard *et al.* (2002) are found within the survey area, these being, '37 – Shrublands; teatree-thicket' and '949 – Low woodland' Banksia'. In order to gain a wider context for assessing the regional representation (and remaining extent of the vegetation units of the current study, as discussed further in the following section), each vegetation unit was also aligned with the broad, regional vegetation associations described in Shepherd *et al.* (2002) within each IBRA region

Five of the six vegetation types recorded within the survey area align with these two vegetation associations. The three Banksia woodland vegetation units (BaBmEt, BaBmMp and MpBaBm) align with association 949 and the Melaleuca woodland vegetation units (MpCp and MrKgMt) align with association 37. Vegetation unit Xp is considered too degraded to align with a vegetation association.

Both the 'Shrubland; teatree-thickets' and 'Low woodland; Banksia' vegetation associations maintain a pre-European extent greater than 30% within the Swan Coastal Plain IBRA Region, supporting 34.61% and 57.28% of their original extents, respectively.

Two vegetation complexes occur within the survey area, Bassendean Complex – North (considered representative of all recorded vegetation units) and the Karrakatta Complex – North (not considered to be representative of any of the recorded vegetation units). The latter, the Karrakatta Complex – North, is represented by 28.24% of its pre-European extent across Western Australia, which falls below the 30% retention target. Therefore, none of the vegetation units are considered to be regionally significant due to this factor.

### 6.4.3.9 Extent Remaining

The EPA's current objective to protect flora and vegetation so that biological diversity and ecological integrity are maintained (EPA 2016b) was identified in EPA Guidance Statement 33, as achievable by ensuring that ecological communities are maintained above certain threshold levels. These levels are considered to be 30% of the original extent in unconstrained areas and 10% in constrained areas, such as urban zones. This philosophy is also in accordance with the principles of Bush Forever (Government of Western Australia 2000). In the absence of quantified thresholds in the current guidance (EPA 2016b), these philosophies and the threshold levels are still considered applicable in determining vegetation significance in relation to extent remaining.

The survey area is considered to be an unconstrained area and as such, the minimum retention target of 30% of the original pre-European vegetation extent applies. The vegetation associations (Beard 1990) and the vegetation complexes (Heddle *et al.* 1980) relevant to the survey area all exceed the 30% retention threshold in State, regional and local contexts; besides the vegetation complex Karrakatta Complex - North described by Heddle *et al.* (1998). This complex is currently represented by 28.24% of its pre-European extent across the State, which falls below the retention threshold considered necessary to meet the EPA objective of retention for the purpose of biodiversity conservation. None of the vegetation units are considered representative of this complex (as vegetation has been cleared) are considered significant due to this factor.



# 6.4.4 Locally Significant Vegetation

The local significance of the vegetation units was assessed based on:

- the presence small, isolated communities
- their local extent (proportion) and distribution.

### 6.4.4.1 Small, Isolated Communities

None of the recorded intact vegetation units are considered small or isolated, therefore, none are considered locally significant due to this factor.

#### 6.4.4.2 Limited Extent and Distribution

As discussed above in Section **6.4.3.8**, the intact vegetation units all align with the two vegetation associations defined by Beard (1990) and Shephard *et* al. (2002), both of which are widespread across the local and regional areas. Therefore, none of the vegetation types are considered locally significant due to this factor.

# 6.4.5 Summary of Vegetation Significance

The significant vegetation units of the survey area, along with the aspects determining their significance, are summarised in **Table 29**. The level of significance for each vegetation unit is broadly summarised in **Table 30**.

**Table 29 - Summary of Vegetation Units of Potential Significance** 

Significance Aspect	Vegetation Units
Populations of Threatened (EPBC listed) species	-
Presence of EPBC listed TECs	BaBmEt, BaBmMp, MpBaBm
Presence of Ramsar wetlands	-
Presence of State-listed Threatened flora	-
Presence of State-listed TECs	-
Land within in the Conservation Estate	-
Presence of Priority flora	BaBmEt, BaBmMp, MpBaBm, MpCp, MrKgMt
Presence of PECs	BaBmEt, BaBmMp, MpBaBm
Presence of ESAs or areas relevant to a conservation scheme	BaBmMp, MpBaBm, MpCp, MrKgMt
Presence of conservation category wetlands	BaBmMp, MpBaBm, MpCp, MrKgMt
Role in maintaining important ecological process	MpCp, MrKgMt
High diversity of flora, fauna, communities, or community structure	BaBmEt
Presence of flora species exhibiting a range extension	-
Presence of undescribed flora	BaBmEt
Having a restricted regional representation and distribution	-
Represented by less than 30% of the pre-European extent	-
Small, isolated communities	-
Having a limited local extent	-
Having a limited distribution	-
	Presence of EPBC listed TECs  Presence of Ramsar wetlands  Presence of State-listed Threatened flora  Presence of State-listed TECs  Land within in the Conservation Estate  Presence of Priority flora  Presence of PECs  Presence of ESAs or areas relevant to a conservation scheme  Presence of conservation category wetlands  Role in maintaining important ecological process  High diversity of flora, fauna, communities, or community structure  Presence of flora species exhibiting a range extension  Presence of undescribed flora  Having a restricted regional representation and distribution  Represented by less than 30% of the pre-European extent  Small, isolated communities  Having a limited local extent



**Table 30 - Summary of Level of Potential Significance** 

Vegetation Unit	Overall Significance – Factor of Significance	Area (ha)	Survey Area (%)
BaBmEt	National significance - presence of EPBC listed TECs  Regional significance – presence of Priority flora  Regional significance – presence of a PEC (FCT 23b)  Regional significance - high diversity of flora, fauna, communities, or community structure  Regional significance – presence of undescribed flora	400.84	28.98
ВаВтМр	National significance - presence of EPBC listed TECs Regional significance – presence of Priority flora Regional significance – presence of a PEC (FCT 22) Regional significance – presence of ESAs or areas relevant to a conservation scheme Regional significance – presence of conservation category wetlands	437.70	31.64
MpBaBm	National significance - presence of EPBC listed TECs Regional significance – presence of Priority flora Regional significance – presence of a PEC (FCT 22) Regional significance – presence of ESAs or areas relevant to a conservation scheme Regional significance – presence of conservation category wetlands	51.88	3.75
МрСр	Regional significance – presence of Priority flora Regional significance – presence of ESAs or areas relevant to a conservation scheme Regional significance – presence of conservation category wetlands Regional significance – Role maintaining important ecological process	100.11	7.24
MrKgKt	Regional significance – presence of Priority flora Regional significance – presence of ESAs or areas relevant to a conservation scheme Regional significance – presence of conservation category wetlands Regional significance – Role maintaining important ecological process	81.62	5.90
	TOTAL	1072.15	77.50



#### 6.5 FAUNA

### 6.5.1 Fauna Assemblage

The desktop assessment determined that a total of 296 vertebrate fauna species have been previously recorded in the vicinity of the study area, with 199 species having the potential to occur within or utilise sections of the survey area. The list of 199 potential fauna species assumes that each species is not locally extinct, and that suitable habitat exists for each species. Therefore, such lists are often an overestimation of the fauna assemblage realistically applicable to a survey area.

The expected fauna assemblage compiled as part of the desktop assessment is typical of Banksia woodlands of the Swan Coastal Plain with this assemblage expected in similar habitats across the plain nearby. However, the high degree of connectivity and intact condition of the bushland within the survey area means that it is likely to support a number of woodland birds, reptiles and several small mammal species that are less prevalent in remnant bushland areas in the region, particularly closer to Perth. This area represents both the southern and northern extent of the range of some reptiles and mammals. The assemblage is likely to be intact in terms of frogs, reptiles and birds due to the extent and intact condition of the environment, but incomplete in terms of mammals due to the loss of some mammal species as a result of habitat loss and feral predation (Mike Bamford, pers. comm.).

A total of 20 terrestrial vertebrate fauna species were observed or positively identified from field evidence within the survey area during the October 2022 field survey. This included the introduced species, Pig, Rabbit and Laughing Kookaburra. The presence of invasive mammals such as the Pig and Rabbit contributes to have negative impacts on the native environment, including competition with native fauna for resources (shelter, food), disease transmission, damage to native vegetation and impacts to substrates (compaction, digging).

One species of conservation significance, Carnaby's Black-Cockatoo (Endangered under the EPBC Act; Schedule 2 under the WC Act) was observed adjacent to the survey area and is considered a regular visitor due to the species' proximity and the availability of quality resources within the survey area. This species is further discussed in **Section 6.5.2**.

The relatively low abundance and diversity of fauna recorded during the field assessment can be attributed to unfavourable weather conditions and the low intensity nature of the assessment (basic assessment in accordance with EPA (2020)). However, achievement of the understanding of conservation-significant fauna species and their habitats associated with the survey area is considered adequately complete, due to a thorough desktop assessment having been completed, coupled with targeted field survey for relevant conservation significant species, including Black-Cockatoos.

### 6.5.2 Significant Fauna

The desktop assessment identified 24 vertebrate and eight invertebrate species of conservation significance considered likely to occur within the survey area. The field assessment did not record and conservation significant species, however, Carnaby's Black-Cockatoo (Endangered under the EPBC Act; Schedule 2 under the WC Act) was observed within 200 m of the survey area.

Based on the habitats present and current documented distributions, it is considered possible that the 31 additional conservation significant species may use the study area (at least as irregular visitors) for some purpose at times. No evidence of these species was found within the survey area and as a result, their status within therein remains uncertain.



The additional conservation significant species that may occur in the survey area are:

- Apus pacificus Fork-tailed Swift CS1 (M, S5) irregular visitor
   This is a non-breeding migrant from Asia but is a largely aerial species of unpredictable occurrence in southern Western Australia. It does not rely closely on small areas of native vegetation.
- Calyptorhynchus banksii naso Forest Red-tailed Black-Cockatoo CS1 (EN, S2) irregular visitor Although the species occurs in the general region limited food resources are present in the survey area which would only support short visits and a small number of birds.
- Calyptorhynchus baudinii Baudin's Black-Cockatoo CS1 (VU, S2) vagrant
  This species is expected to be a vagrant visitor to the survey area. Species distribution occurs as far north as Gidgegannup (approximately 67 km south of the survey area) (TSSC 2018).
- Dasyurus geoffroii Chuditch CS1 (VU, S3) vagrant
  The Chuditch may occur in the general region and is considered vagrant to the survey area. It is highly mobile and the survey area has continuous bushland connectivity to the north and east through which the species can move.
- Falco peregrinus Peregrine Falcon CS1 (S7) resident
  This species is found in a wide variety of habitats, with its distribution often linked to the abundance of prey. Blakers et al. (1984) consider that Australia is one of the strongholds of the species since it has declined in many other parts of the world.
- Ctenotus gemmula Jewelled Sand-plain Skink CS1 (P3) resident
  This species is expected resident as it has a limited distribution on the coastal plain and has been recorded on the northern Swan Coastal Plain within Banksia woodlands on sandy soil in a VSA comparable to VSA 1 (Mike Bamford, pers. obs.).
- Hydromya chrysogaster Rakali CS2 (P4) irregular visitor
   The Rakali is known to occur in drainage systems across the south-west. It is expected to be an irregular visitor to the survey area when it may visit seasonally-inundated low-lying areas from the wetland to the west or nearby dams.
- Isoodon fusciventer Quenda CS2 (P5) –vagrant
  This species is usually easily detected as it leaves distinctive foraging holes. No signs of foraging were found during the field assessment, and the nearest known records are just north of Muchea, some 20 km to the south (Mike Bamford, pers. obs.). It therefore could be locally extinct, but with suitable habitat (dense, low vegetation, including around damplands) and nearby records, it may occur as vagrant within the survey area.
- Neelaps calonotos Black-striped Snake CS2 (P3) resident
   This species has a limited distribution on the coastal plain and has been recorded on the northern Swan Coastal Plain within Banksia woodlands on sandy soil in a VSA comparable to VSA 1 (M. Bamford, pers. obs.). No Black-striped Snakes were recorded in targeted searches during the field assessment; however, they can confidently be predicted to be resident within the survey area based on habitat and previous nearby records.
- Ninox connivens Barking Owl CS2 (P2, WR) vagrant
   This species occupies dry forest or woodland, often along watercourses, and nests in tree hollows. It is considered common in northern Australia but rare and declining in the south-west. The decline is mainly due to habitat loss and degradation and competition from Honeybees for tree hollows (Johnstone and Storr 1998). This species may occur as a vagrant within the survey area.



- Macropus irma Brush Wallaby CS2 (P4) resident
   This species is known to occur within the northern Swan Coastal in damp low-lying areas; it is expected to be resident in the survey area and likely to utilise the denser areas such as the Melaleuca shrublands (VSA 5).
- Tyto novaehollandiae Masked Owl CS2 (P2, WR) –vagrant
   This species inhabits a variety of forests and woodlands but is more common through the deep southwest where it nests in hollows of large old trees. The survey area is at the edge of its range and it may occur as a vagrant.
- Lerista cristinae Bold-striped Slider CS3 resident
   The Bold-striped Slider is found on sandplains with or without Banksia and as such may occur throughout the survey area. Close to the southern end of their range (the most southerly mainland record is Ellenbrook approximately 80 km to the south). It is considered to be resident in the survey area and locally significant due to its small and poorly-documented distribution within the bioregion.
- CS3 birds resident/irregular visitors
   There are four bird species considered to be CS3, including the Lophoictina isura (Square-tailed Kite) regular visitor, Platyercus icterotis (Western Rosella) irregular visitor, Stipiturus malachurus (Southern Emu-wren) resident and Myiagra inquieta (Restless Flycatcher) irregular visitor. The Square-tailed Kite and Western Rosella are of local significance as they are wide-ranging species with reduced populations on the Swan Coastal Plain. The Southern Emu-wren and Restless Flycatcher are habitat specialists with reduced distributions on the coastal plain.
- CS3 Mammals resident
   There are six mammal species considered to be CS3 and they have all declined on the Swan Coastal Plain, including *Certartetus concinnus* (Western Pygmy Possum), *Mormopterus kitcheneri* (Western Freetail Bat), *Pseudomys albocinereus* (Noodji/Ash-grey Mouse), *Sminthopsis 'dolichura'* (Little Dunnart

and Sminthopsis fuliginosus (Grey-bellied Dunnart).

All are expected to be residents within the survey area but they may be declining even in large reserves such as Melaleuca Park and Yeal Nature Reserve. The survey area represents the edge of the current range for many species, including the Noodji and the Little Dunnart. The Little and Grey-bellied Dunnarts are likely to be extinct in Perth, with the survey area located near the southern end of their range.

• Invertebrates – irregular visitor/resident
Information on the invertebrate assemblage of the survey area is limited, but eight invertebrate species
of conservation significance were returned from databases and may be present. There is too little
information available on their biology to predict their status on the site, but all bar one (*Synemon gratiosa*Graceful Sunmoth (CS3 / P4) - irregular visitor) could be resident. They include a native bee that was
presumed extinct under the WA Wildlife Conservation Act (CS1) but which was recently rediscovered
nearby in Pinjar in March 2019, three native bees and one moth listed as Priority (CS2), and a millipede
and two spiders considered to be short range endemics (SRE; therefore CS3).

### 6.5.2.1 Carnaby's Black-Cockatoo

Carnaby's Black-Cockatoo is listed as Schedule 2 under the WC Act and as Endangered under the EPBC Act. The species is confined to the south-west of Western Australia, north to the lower Murchison River and east to Nabawa, Wilroy, Waddi Forest, Nugadong, Manmanning, Durokoppin, Noongar (Moorine Rock), Lake Cronin,



Ravensthorpe Range, head of Oldfield River, 20 km east south-east of Condingup and Cape Arid; also casual on Rottnest Island (Johnstone and Storr 1998).

The habitat of Carnaby's Black-Cockatoo includes forests, woodlands, heathlands, farms. The species feeds preferentially on Banksia, Hakeas and Marri, but also other Proteaceous species and fruits from introduced trees such as Pines and Cape Lilac.

Carnaby's Black-Cockatoo has specific nesting site requirements, with nests mostly in smoothed-barked eucalypts and in hollows ranging from 2.5 to 12 m above the ground, an entrance from 23 to 30 cm in diameter and a depth of 0.1 to 2.5 m (Johnstone and Storr 1998).

Breeding occurs in winter/spring mainly in eastern forest and wheatbelt where they can find mature hollow bearing trees to nest in (Morcombe 2004). Judging from records in the Storr-Johnstone Bird Data Bank, this species is currently expanding its breeding range westward and south into the Jarrah – Marri forest of the Darling Scarp and into the Tuart forests of the Swan Coastal Plain, including the region between Mandurah and Bunbury. Carnaby's Black-Cockatoo has been known to breed close to the town of Mandurah, as well as at Dawesville, Lake Clifton and Baldivis (Ron Johnstone, pers. comm.) and there are small resident populations on the southern Swan Coastal Plain near Mandurah, Lake Clifton and near Bunbury. At each of these sites the birds forage in remnant vegetation and adjacent pine plantations (Johnstone and Kirkby 2008).

Carnaby's Black-Cockatoo lays eggs from July or August to October or November, with most clutches being laid in August and September (Saunders 1986). Birds in inland regions may begin laying up to three weeks earlier than those in coastal areas (Saunders 1977). The female incubates the eggs over a period of 28 to 29 days. The young depart the nest 10 to 12 weeks after hatching (Saunders 1977; Smith and Saunders 1981).

No evidence of foraging activity was observed within the survey area during the field assessment; however, activity was noted just outside the boundary on Banksia cones and wild radish (*Raphanus raphanistrum*). A large portion of the survey area, which makes up the Banksia woodlands contains numerous flora species that are known to be a food source for Carnaby's Black-Cockatoos. As the species was observed in proximity to the survey area that the remnant vegetation represents a potential/likely foraging habitat.

No existing roosting trees (trees used at night by Black-Cockatoos to rest) were positively identified within the survey area during the field survey, one potential night roost tree was observed approximately 300 m SW of the study boundary. Given the presence of this species nearby, several potential habitat trees present within the survey area and quality foraging habitats, it likely Carnaby's Black-Cockatoos utilise vegetation present within the survey area.

#### 6.5.3 Fauna Habitats

Six fauna habitats, referred to as VSAs, were recorded, described and mapped within the survey area. Areas that are in poor condition as a result of historic disturbance were mapped into two VSAs (VSA2 and VSA3). In these areas, vegetation lacks structure, with little understorey to provide cover for small ground-dwelling fauna. The cleared or partly cleared areas primarily consist of a combination of grasslands, dominated the introduced Perennial Veldt Grass, *Ehrharta calycina* and herblands dominated by the naturalised daisy, *Podotheca gnaphalioides*. This poorer quality vegetation provides little value for native fauna and has a lower capacity to support most fauna species.

Banksia woodland VSAs (VSA1 and VSA6) and Melaleuca woodland VSAs (VSA4 and VSA5) provide higher value of habitat for native fauna. Being of 'Good' to 'Excellent' vegetation condition and containing numerous native flora species, these VSAs support high structural complexity. The most dominant habitat, 'VSA1 - Banksia woodland' was mapped to occupy 60.62% of the survey area and is considered of greatest significance with regards to fauna, also providing the best quality foraging habitat for Threatened Black-Cockatoos.



#### 6.6 BLACK-COCKATOOS HABITAT

Carnaby's Black-Cockatoo and Forest Red-tailed Black-Cockatoo are considered likely to utilise the survey area, with Baudin's Black-Cockatoo considered vagrant. Two flocks of Carnaby's Black-Cockatoo were recorded during the field assessment. Although both sightings were outside the survey area, they were close by, 13 km and just 200 m for the survey area boundary.

The presence and value of foraging, breeding and roosting habitat for Black-Cockatoos within the survey area was assessed as a desktop level and in the field, the key results of which are discussed further in the following sections.

### 6.6.1 Foraging Habitat

The survey area provides foraging habitat for Black-Cockatoos of variable quality, ranging from 'none/negligible' to 'very high'. At a species level, foraging habitat quality for Carnaby's Black-Cockatoo ranges from 'low to moderate' (3) to 'very high' (7), and for the Forest Red-tailed Black-Cockatoo, ranges from 'none/negligible' (0) to 'low' (2).

The Banksia woodland habitats (VSA1 and VSA6) provide the highest quality foraging habitat for both species ('very high' (7) for Carnbaby's Black-Cockatoo and 'low' (2) for Forest Red-tailed Black-Cockatoo), due to the presence of *Banksia* spp. and *Corymbia calophylla* trees, which collectively comprise a total 846.53 ha (61.20%) of the survey area.

Although mostly completely lacking in native vegetation, excluding remnant trees within VSA3, the Pasture and Open Grasstree scrubland habitats (VSA2 and VSA3, respectively) provide some foraging habitat ('low to moderate' and 'negligible to low' quality, score 3 and 1, respectively) for Carnaby's Black-Cockatoo, but no foraging quality for the Forest Red-tailed Black-Cockatoo. This is due to pasture and grass species that Carnaby's Black-Cockatoo will forage on, in the absence of other food sources, although these are not preferred food source species.

It was observed that opportunities for foraging by Carnaby's Black-Cockatoos are located outside of the survey area, such as scattered Pines, areas with an understorey of Proteaceous species that occur in road verges, fruit orchards and dams. Furthermore, in a local context, vast areas of Banksia woodland in similar condition to that which is provided in the survey areas is present in the surrounding region, including in areas connected to the survey area habitat, which provides further foraging opportunities for Black-Cockatoos.

### 6.6.2 Breeding Habitat

The desktop assessment did not identify any known or potential breeding sites for Black-Cockatoos within the study area; however, the entire survey area falls within the buffer of a known Carnaby's Black-Cockatoo breeding area.

Forest Red-tailed Black-Cockatoos nest in woodland/forested areas on the scarp and further south of the survey area, whilst Carnaby's Black-Cockatoos generally breed in the Wheatbelt (Johnstone *et. al.* 2013). Carnaby's Black-Cockatoos commonly occur in the general region of the study area, as the species is a regular (breeding) seasonal migrant, and falls well within the future breeding range modelled by DEE (2017). Therefore, breeding could be occurring within a few years, and is likely to occur in the future, especially if breeding habitat depletion within the current breeding range continues.

The field assessment did not observe any breeding activity within the survey area. Thirty-one trees were identified as potential future breeding trees, as defined by the referral guidelines (DSEWPaC 2012), with one of these identified to contain a hollow potentially suitable for Black-Cockatoo breeding, but with no signs of evidence of



this (Rank 3). The majority of the potential breeding trees identified in the survey area were ranked as either Rank 5 (13 trees of adequate DBH, but without hollows) or Rank 4 (seven trees with hollows that are unsuitable).

# 6.6.3 Roosting Habitat

The desktop assessment identified no confirmed or potential Black-Cockatoo roosting sites within the survey area, however, two flocks were identified in suspected roosting trees outside the survey area during the field assessment. As one of the flocks was recorded in close proximity to a potential roost site within the study area, as identified from the desktop assessment, a targeted roost survey would be required to confirm this.

No stands of suitable roosting trees were identified within the survey area; however, there is the potential for Carnaby's Black-Cockatoo roosting to occur amongst the taller trees (*Corymbia calophylla, Eucalyptus rudis* and *Eucalyptus todtiana*) in Lot 5324, in particular within VSA 6. No large trees were found within Lot 8037. There are several patches of large trees (Marri, Pine and Spotted Gum) along Cowalla Road which may also provide roosting habitat for Black-Cockatoos.



# 7 CONCLUSIONS

The key findings and conclusions arising from the flora, vegetation, fauna and habitat assessment within the survey area are as follows:

- The timing of the field surveys (October and November) was considered optimal for the identification of biological values, especially flowering flora and annual and ephemeral species especially since a two-phase floristic survey was conducted within Banksia woodland guadrats.
- No Threatened flora under the BC Act or under the EPBC Act were recorded.
- Four Priority flora listed by DBCA, *Banksia dallanneyi* subsp. *pollosta* (P3), *Dillwynia dillwynioides* (P3), *Dodonaea hackettiana* (P4) and *Verticordia lindleyi* subsp. *lindleyi* (P4) were recorded across five of the six mapped vegetation units.
- No Declared Pests (DP) plants or Weeds of National Significance (WoNS) listed under the BAM Act were recorded within the survey area.
- Remnant vegetation of the survey area supports six vegetation units broadly characterised as Banksia woodlands (BaBmEt, BaBmMp and MpBaBm), Melaleuca woodlands (MpCp and MrKgMt) and a vegetation unit (Xp), that has been subject to significant modification, likely including clearing.
- The majority of the survey area (976.65 ha, 70.6%) supports vegetation with a condition of 'Very Good' to 'Excellent', with more than half of the Banksia woodland vegetation units in 'Excellent' condition, occupying 51.78% (716.34 ha) of the survey area.
- The Commonwealth-listed TEC and State-listed PEC 'Banksia woodlands of the Swan Coastal Plain IBRA Region' was confirmed to occur throughout the survey area. The three vegetation units (BaBmEt, BaBmMp and MpBaBm) described and mapped within the survey area were determined to be characteristic of the Banksia woodlands TEC which occupies 64.82% (869.59 ha) of the survey area, and is part of a regional patch that spans approximately 19,064.75 ha.
- Two State-listed Priority 3 ecological communities occur within the survey area, FCT 22 'Banksia ilicifolia woodlands' and FCT 23b 'Northern Banksia attenuata Banksia menziesii woodlands'. Floristic analysis and consideration of species composition determined that vegetation units BaBmMp and MpBaBm are likely representative of FCT 22. While vegetation unit BaBmEt is considered representative of FCT 23b.
- No fauna species of conservation significance were recorded within the survey area; however, the Commonwealth-listed Carnaby's Black-Cockatoo is considered likely to regularly utilise the survey area for foraging and was observed adjacent to the survey area during the field assessment.
- Six fauna habitats, referred to as VSAs, were recorded, described and mapped within the survey area, and the Banksia woodland VSAs (VSA1 and VSA6) and Melaleuca woodland VSAs (VSA4 and VSA5) provide higher value of habitat for native fauna, with the most dominant habitat, 'VSA1 Banksia woodland' (60.62% of the survey area) is considered of greatest significance with regards to fauna, also providing the best quality foraging habitat for Threatened Black-Cockatoos.
- Carnaby's Black-Cockatoos are considered regular visitors, Forest Red-tailed Black-Cockatoo irregular visitors and Baudin's Black-Cockatoo vagrant to the survey area.
- Banksia woodlands make up 61.4% (846.53 ha) of the survey area provide high quality foraging habitat for Carnaby's Black-Cockatoo; however, all VSAs within the survey area are considered to be of low to negligible foraging value for Forest Red-tailed Black-Cockatoos.
- A total of 21 potential breeding trees were identified within the survey area, one of which contains a hollow potentially suitable to support Black-Cockatoo breeding.
- No trees suitable for Black-Cockatoo roosting are present in the survey area.



# **8** LIST OF PARTICIPANTS

The personnel who contributed to the project are summarised in **Table 31**.

Table 31 – Project Team

Name	Qualification	Years of Relevant Experience	Role	
Kellie Bauer–Simpson	BSc. (Biological Science)	23	Project manager, field assessment, GIS mapping, authorisation review	
Principal Ecologist  Dr Mike Bamford	BSc. (Hons.) (Biology)		dis mapping, additions dion review	
		40	Report inputs, technical review	
Supervising Zoologist	PhD. (Biology) Bsc. (Zoology)			
Natalia Huang	Hons. (Conservation Biology)	15	Report preparation	
Principal Zoologist		15	Report preparation	
Jeni Alford	MBA			
	BEnvSc. (Hons) (Applied Science)	40	Field assessment and flora identifications	
Senior Botanist/Taxonomist  Daniel Roberts	+		identifications	
	BSc (Environmental Biology)	8	Field assessment, report preparation	
Botanist/Ecologist Natalie Krawczyk				
•	BSc. (Hons) Conservation Biology and Management	7	Field assessment, technical support	
Botanist/Ecologist	and Management		Field assessment, GIS mapping,	
Megan Gray	BSc. Environmental Biology	3	PATN™ analysis, data management,	
Graduate Botanist/Ecologist			report preparation	
Kristen Bleby	B.Sc. (Hons) Natural Resource	10	Papert technical review	
Senior Ecologist	Management	10	Report technical review	
Margaret Collins Botanist/Taxonomist	PhD (Botany)  BSc. (Hons.) (Organic Chemistry)  BSc. (Microbiology)  Masters (Biotechnology and Molecular Biology)	30	Flora identifications	
Shibi Chandran	BSc. (Zoology)			
Botanist/Taxonomist	MSc. (Fisheries and Aquaculture)	11	Flora identifications	
Kathya Tippur	BSc. (Chemistry, Botany, Zoology)			
Botanist/Taxonomist	MSc. (Botany)	9	Flora identifications	
	BSc (Zoology)			
Dr Jamie Wadey	BSc. (Hons) (Ecology)	10	Field assessment, report	
Zoologist/Ecologist	PhD. (Ecology)		preparations	
Yasmyn Skinner				
•	BSc. (Zoology and Conservation Biology)	1	Report preparation	
Graduate Ecologist  Jake Bamford	351			
Technician	BA. (Script writing and game design)	2	Field assessment	
Will Bauer–Simpson			CIS manning anatist such air	
·	Cert IV (Health and Safety)	9	GIS mapping, spatial analysis, spatial data management	
Technician/Advisor  Megan Meadowcroft			Spatial data management	
_		5	Data entry, editorial support	
Administration				



#### 9 REFERENCES

Atlas of Living (ALA) (2021) *Atlas of Living Australia*. <a href="http://www.ala.org.au">http://www.ala.org.au</a>. Accessed 25 September 2021

Beard, J.S. (1990) *Plant Life of Western Australia*. Kangaroo Press, Kenthurst NSW.

Blakers, M., Davies, S. and Reilly, P. (1984) The Atlas of Australian Birds. Melbourne University Press, Melbourne

Bureau of Meteorology (BoM) (2021) *Climate statistics for Australian locations*. Monthly climate statistic. Gingin Aero (009178) <a href="http://www.bom.gov.au/climate/averages/tables/cw\_009178.shtml">http://www.bom.gov.au/climate/averages/tables/cw\_009178.shtml</a> Accessed 15 November 2021.

Bureau of Meteorology (BoM) (2012) Groundwater Dependent Ecosystems Atlas

Churchward, H. M. and McArthur, W. M. (1980) *Landforms and Soils of the Darling System*, In: Atlas of Natural Resources, Darling Systems, Western Australia. Department of Conservation and Environment, Western Australia.

Commonwealth of Australia (2001) *National Objectives and Targets for Biodiversity Conservation 2001-2005.* Canberra.

Commonwealth of Australia (2013) Draft Survey Guidelines for Australia's threatened orchids. Department of the Environment.

Department of Agriculture, Water and Environment (DAWE) (2021a) *Australian Ramsar Wetlands*. https://www.awe.gov.au/water/wetlands/australian-wetlands-database/australian-ramsar-wetlands.

Department of Agriculture, Water and the Environment (DAWE) (2021b) *Weeds of National Significance (WONS)*. Weeds Australia. Centre for Invasive Species Solutions. https://weeds.org.au/weeds-profiles/. Accessed 4 January 2021.

Department of Agriculture, Water and the Environment (DAWE) (2021c) *Australia's Bioregions (IBRA)* http://www.environment.gov.au/land/nrs/science/ibra Accessed 18 January 2022.

Department of Agriculture, Water and the Environment (DAWE) (2021d) *Protected Matters Search Tool.* Report created 20 September 2021. http://environment.gov.au/epbc/protected-matters-search-tool. Accessed 20 September 2021.

Department of Biodiversity, Conservation and Attractions (DBCA) (2017) *Priority Ecological Communities for Western Australia Version 27. 30 June 2017.* Publicly available list prepared by Department of Biodiversity, Conservation and Attractions.

Department of Biodiversity, Conservation and Attractions (DBCA) (2018) *Threatened and Priority Flora List. 5 December 2018.* Publicly available list prepared by Department of Biodiversity, Conservation and Attractions.

Department of Biodiversity, Conservation and Attractions (DBCA) (2019a) 2018 Statewide Vegetation Statistics formerly CAR Reserve Analysis): Full Report. Remote Sensing and Spatial Analysis Program. Current as of March 2019. WA Department of Biodiversity, Conservation and Attractions, Perth. Available online from: https://catalogue.data.wa.gov.au/dataset/dbca-statewide-vegetation-statistics. Accessed 18 January 2022.

Department of Biodiversity, Conservation and Attractions (DBCA) (2019b) *National Recovery Plan for the Clay pans of the Swan Coastal Plain Ecological Community.* Department of Biodiversity, Conservation and Attractions, Perth, Western Australia.

Department of Biodiversity, Conservation and Attractions (DBCA) (2021a) *Threatened species and communities*. https://www.dpaw.wa.gov.au/plants-and-animals/threatened-species-and-communities.

Department of Biodiversity, Conservation and Attractions (DBCA) (2021b) *NatureMap Species Report.* Created 20 September 2021.



Department of Biodiversity, Conservation and Attractions (DBCA) (2021c) *Threatened and Priority Ecological Communities database search request.* 

Department of Biodiversity, Conservation and Attractions (DBCA) (2021d) *Threatened and Priority flora database search request.* 

Department of Biodiversity, Conservation and Attractions (DBCA) (2021e) *Threatened and Priority fauna database search request.* 

Department of Biodiversity, Conservation and Attractions. (DBCA) (2020f) *Black Cockatoo Breeding and Roosting Sites*. Spatial data files (Carnabys Cockatoo Confirmed Roost Sites (DBCA-050), Carnabys Cockatoo Unconfirmed Roost Sites (DBCA-051), Carnabys Cockatoo Confirmed Roost Sites Buffered 6 km (DBCA-052), Carnabys Cockatoo Unconfirmed Roost Sites Buffered 6km (DBCA-053), Carnabys Cockatoo Confirmed Breeding Areas within the Swan Coastal Plain and Jarrah Forest IBRA Regions (DBCA-054), Black Cockatoo Breeding Sites - Buffered (DBCA-063), Black Cockatoo Roosting Sites - Buffered (DBCA-064).

Department of Conservation and Land Management (CALM) (1999) *Environmental Weed Strategy of Western Australia*. Environmental Protection Branch. Como, Western Australia.

Department of Environment and Conservation (DEC) (2007) *Conserving Threatened Ecological Communities.* Publicly available brochure prepared by the Department of Environment and Conservation in conjunction with National Heritage Trust.

Department of Environment and Conservation (DEC) (2013) *Definitions, Categories and Criteria for Threatened and Priority Ecological Communities.* Publicly available list prepared by the Department of Environment and Conservation, Western Australia. https://www.dpaw.wa.gov.au/images/plants-animals/threatened-species/definitions\_categories\_and\_criteria\_for\_threatened\_and\_priority\_ecological\_communities.pdf. Accessed 18 January 2022.

Department of Environment and Energy (DEE) (2017a) *Revised draft referral guideline for three threatened Black-Cockatoo species: Carnaby's Cockatoo* Calyptorhynchus latirostris, *Baudin's Cockatoo* Calyptorhynchus baudinii, *Forest Red-tailed Black Cockatoo* Calyptorhynchus banksii *naso.* Commonwealth of Australia, Canberra, Australian Capital Territory.

Department of Environment and Energy (DEE) (2017b). *Approved Conservation Advice for Shrublands and Woodlands on Muchea Limestone of the Swan Coastal Plain.* http://www.environment.gov.au/biodiversity/threatened/communities/pubs/21-conservation-advice.pdf.

Department of Environment and Energy (DEE) (2019) *Tuart Woodlands and Forests of the Swan Coastal Plain: A Nationally Significant Ecological Community.* Australian Government. <a href="https://www.awe.gov.au/environment/biodiversity/threatened/publications/tuart-woodlands-forests-swan-coastal-plain-guide.">https://www.awe.gov.au/environment/biodiversity/threatened/publications/tuart-woodlands-forests-swan-coastal-plain-guide.</a>

Department of Environment Regulation (DER) (2014) A Guide to the Exemptions and Regulations for Clearing Native Vegetation Under Part V of the Environmental Protection Act 1986. Government of Western Australia, April 2014.

Department of Parks and Wildlife (DPaW) (2013) Weed Prioritisation Process for DPaW (formerly DEC) – "An integrated approach to Weed Management on DPaW managed lands in WA".

Department of Primary Industries and Regional Development (DPIRD) (2021) Western Australian Organism List (WAOL) https://www.agric.wa.gov.au/organisms Accessed 4 January 2021.

Department of Sustainability, Environment, Water, Population and Communities (DSEWPaC) (2012) *EPBC Act referral guidelines for three threatened black cockatoo species: Carnaby's cockatoo (endangered*)



Calyptorhynchus latirostris, *Baudin's cockatoo (vulnerable)* Calyptorhynchus baudinii, *Forest red-tailed black cockatoo (vulnerable)* Calyptorhynchus banksii naso.

Department of Water and Environmental Regulation (DWER) (2018) *Clearing permits. Regulatory Services Factsheet.* https://www.der.wa.gov.au/our-work/clearing-permits Accessed 6 July 2021.

Environmental Protection Authority (EPA) (2000) Position Statement No. 2: *Environmental Protection of Native Vegetation in Western Australia: Clearing Native Vegetation with Particular Reference to Agricultural Areas.* 

Environmental Protection Authority (EPA) (2007) *State of the Environment Report: Western Australia 2007.* Environmental Protection Authority.

Environmental Protection Authority (EPA) (2008) *Guidance Statement No. 33: Environmental Guidance for Planning and Development.* Environmental Protection Authority. May 2008.

Environmental Protection Authority (EPA) (2016a) *Technical Guidance - Flora and Vegetation Surveys for Environmental Impact Assessment.* Environmental Protection Authority. December 2016.

Environmental Protection Authority (EPA) (2016b) *Environmental Factor Guideline – Flora and Vegetation*. Environmental Protection Authority. December 2016.

Environmental Protection Authority (EPA) (2020) *Technical Guidance – Terrestrial vertebrate fauna surveys for Environmental Impact Assessment.* June 2020.

Gibson, N., Keighery, B., Keighery, G., Burbidge, A. and Lyons, M. (1994) *A floristic survey of the Southern Swan Coastal Plain.* Unpublished report for the Australian Heritage Commission, prepared by the Department of Conservation and Land Management and the Conservation Council of Western Australia (Inc.).

Government of Western Australia (2000) *Bush Forever, Volume 2: Directory of Bush Forever sites.* Department of Environmental Protection, Perth, Western Australia.

Government of Western Australia (2005) *Environmental Protection (Environmentally Sensitive Areas) Notice 2005, Western Australia.* https://legislation.wa.gov.au Accessed 6 September 2021.

Groom, C. (2011). *Plants Used by Carnaby's Black Cockatoo*. Department of Environment and Conservation, Perth, Western Australia.

Heddle, E. M., Loneragan, O. W., and Havel, J. J. (1980) *Atlas of Natural Resources*. Western Australia Department of Conservation and Environment.

Johnstone, R. E. and Storr, G. M. (1998) Handbook of Western Australian birds. Volume 1: Non-passerines (Emu to Dollarbird). Western Australian Museum, Perth, Western Australia.

Johnstone, R. E. and Kirkby, T. (1999) Food in the Forest Red-tailed Black Cockatoo *Calyptorhynchus banksii naso* in south-west Western Australia. *Western Australian Naturalist*. 22(3):167-177.

Johnstone, R. E. and Kirkby, T. (2008) White-tailed Black Cockatoos on the Northern Swan Coastal Plain (Lancelin – Perth) Western Australia. Report June 2008 for DEWHA.

Johnstone, R. E., Kirkby, T. and Sarti, K. (2013) The breeding biology of the Forest Red-tailed Black Cockatoo Calyptorhynchus banksii naso Gould in south-western Australia. II. Breeding behavior and diet. *Pacific Conservation Biology* 19(2): 143-155

Keighery, B. (1994) *Bushland Plant Survey: A Guide to Plant Community Survey for the Community,* Nedlands, Wildflower Society of WA (Inc.).

Keighery, B., Keighery, G., Webb, A., Longman. V. and Griffin, E. (2008) *A floristic Survey of the Whicher Scarp.* Report prepared for the Department of Environment and Conservation



Keighery, B., Keighery, G., Longman, V. M., and Clarke, K. A. (2012) *Weed and native flora quadrat data compiled between 1990 – 1996 for the Swan Coastal Plain.* Data compiled for the Departments of Environmental Protection and Conservation and Land Management.

Mitchell, D., Williams, K. and Desmond, A. (2002) *Swan Coastal Plain 2 (SWA2 – Swan Coastal Plain subregion)* in A biodiversity audit of Western Australia's 53 Biogeographical Subregions in 2002, eds Department of Conservation and Land Management, Perth, pp. 606-623.

Main Roads Western Australia (MRWA) (2017) *Threatened Ecological Community Banksia Woodlands of the Swan Coastal Plain Ecological Community Factsheet.* D17#526749. August 2017.

Morcombe, M. (2004) Field Guide to Australian Birds. Steve Parish Publishing, Archerfield, Queensland

Peck, A., Barrett, G. and Williams, M. (2017) The 2016 Great Cocky Count: A community-based survey for Carnaby's Black-Cockatoo (Calyptorhynchus latirostris) and Forest Red-tailed Black Cockatoo (Calyptorhynchus banksii naso). BirdLife Australia and Department of Parks and Wildlife, Perth, Western Australia.

Saunders, D. A., and Smith, G. T. (1981) Egg dimensions and egg weight loss during incubation in five species of cockatoo, and the use of measurements to determine the stage of incubation of birds' eggs. *Aust. Wildl. Res.* 8, 411-19.

Saunders, D. A. (1977) Red-tailed Black Cockatoo breeding twice a year in the south-west of Western Australia. *Emu* 77: 107–110.

Saunders, D. A. (1986). Breeding season, nestling success and nestling growth in Carnaby's Black-Cockatoo, Calyptorhynchus funereus latirostris, over 16 years at Coomallo Creek, and a method for assessing the viability of populations in other areas. *Australian Wildlife Research* 13: 261-273.

Shepherd, D.P., Beeston, G.R. and Hopkins, A.J.M. (2002) *Native Vegetation in Western Australia Extent, Type and Status*. Department of Agriculture and Food, Government of Western Australia. Shire of Serpentine-Jarrahdale (2018) Weed and Pest Management Plan. OCM018.1

Threatened Species Scientific Committee (TSSC) (2016) *Environment Protection and Biodiversity Conservation Act* 1999 (EPBC Act) (s 266B) Approved Conservation Advice (incorporating listing advice) for the Banksia Woodlands of the Swan Coastal Plain ecological community. http://www.environment.gov.au/biodiversity/threatened/communities/pubs/131-conservation-advice.pdf.

Threatened Species Scientific Committee (TSSC) (2018) *Conservation Advice Calyptorhynchus baudinii Baudin's cockatoo.* https://www.environment.gov.au/biodiversity/threatened/species/pubs/769-conservation-advice-15022018.pdf.

Threatened Species Scientific Committee (TSSC) (2019) *Approved Conservation Advice (incorporating listing advice) for the Tuart (Eucalyptus gomphocephala) woodlands and forests of the Swan Coastal Plain Ecological Community.* http://www.environment.gov.au/biodiversity/threatened/communities/pubs/153-conservationadvice.pdf.

Urban Bushland Council (2011) *Perth's Banksia Woodlands, Precious and Under Threat.* Proceedings of a symposium on the ecology of these ancient woodlands and their need for protection from neglect and destruction, 25 March 2011.

Western Australian Herbarium (WAH) (1998-) *Florabase – the Western Australian Flora.* Department of Biodiversity, Conservation and Attractions (DBCA). http://florabase.dpaw.wa.gov.au. Accessed 18 January 2022.



Western Australian Local Government Association (WALGA) (2004) *Local Government Biodiversity Planning Guidelines for the Perth Metropolitan Region.* Western Australian Local Government Association, Perth, Western Australia.

Western Australian Museum (WAM) (2021) *Checklist of the Terrestrial Vertebrate Fauna of Western Australia* https://museum.wa.gov.au/research/departments/terrestrial-zoology/checklist-terrestrial-vertebrate-fauna-western-australia. Accessed 18 January 2022.



#### **APPENDIX A - DBCA NATURE MAP SEARCH REPORT**



### **Cowalla NatureMap Species Report**

#### Created By Guest user on 20/09/2021

Current Names Only Yes
Core Datasets Only Yes

Method 'By Circle'

Centre 115° 35' 29" E,31° 07' 40" S

Buffer 20km

Group By Species Group

Species Group	Species	Records
Alga	3	3
Amphibian	8	113
Bird	142	2561
Bryopsid (Moss)	4	5
Dicotyledon	556	1619
Fish	8	11
Fungus	6	9
Gymnosperm	2	3
Invertebrate	45	119
Mammal	12	44
Monocotyledon	197	399
Pteridophyte (Fern)	2	4
Reptile	27	57
Slime Mould	2	2
TOTAL	1014	4949

Name ID Species Name

Alga

1.	26712 Curdiea obesa
2.	26998 Laurencia brongniartii
3.	27318 Struvea plumosa
Amphibian	
4.	25399 Crinia glauerti (Clicking Frog)
5.	25400 Crinia insignifera (Squelching Froglet)
6.	25410 Heleioporus eyrei (Moaning Frog)
7.	25415 Limnodynastes dorsalis (Western Banjo Frog)
8.	25378 Litoria adelaidensis (Slender Tree Frog)
9.	25388 Litoria moorei (Motorbike Frog)
10.	25426 Neobatrachus pelobatoides (Humming Frog)
11.	25433 Pseudophryne guentheri (Crawling Toadlet)
Bird	
12.	24559 Acanthagenys rufogularis (Spiny-cheeked Honeyeater)
13.	24260 Acanthiza apicalis (Broad-tailed Thornbill, Inland Thornbill)
14.	24261 Acanthiza chrysorrhoa (Yellow-rumped Thornbill)
15.	24262 Acanthiza inornata (Western Thornbill)
16.	24560 Acanthorhynchus superciliosus (Western Spinebill)
17.	25535 Accipiter cirrocephalus (Collared Sparrowhawk)
18.	25536 Accipiter fasciatus (Brown Goshawk)
19.	25755 Acrocephalus australis (Australian Reed Warbler)
20.	24312 Anas gracilis (Grey Teal)
21.	Anas platyrhynchos subsp. domesticus
22.	24315 Anas rhynchotis (Australasian Shoveler)

NatureMap is a collaborative project of the Department of Biodiversity, Conservation and Attractions and the Western Australian Museum

24316 Anas superciliosa (Pacific Black Duck)
47414 Anhinga novaehollandiae (Australasian Darter)
24561 Anthochaera carunculata (Red Wattlebird)

24285 Aquila audax (Wedge-tailed Eagle)

25736 Arenaria interpres (Ruddy Turnstone)

41324 Ardea modesta (great egret, white egret)

24340 Ardea novaehollandiae (White-faced Heron)
24341 Ardea pacifica (White-necked Heron)

25566 Artamus cinereus (Black-faced Woodswallow)24353 Artamus cyanopterus (Dusky Woodswallow)

24562 Anthochaera lunulata (Western Little Wattlebird)





Conservation Code <sup>1</sup>Endemic To Query Area

Naturalised

23.

25.

27.

28.


29.

30. 31.

32.



	Name ID	Species Name	Naturalised	Conservation Code	<sup>1</sup> Endemic To Query Area
34.	24318	Aythya australis (Hardhead)			
35.		Barnardius zonarius			
36. 37.		Biziura lobata (Musk Duck) Cacatua pastinator (Western Long-billed Corella)			
38.		Cacatua sanguinea (Little Corella)			
39.		Cacomantis flabelliformis (Fan-tailed Cuckoo)			
40.	42307	Cacomantis pallidus (Pallid Cuckoo)			
41.	25717	Calyptorhynchus banksii (Red-tailed Black-Cockatoo)			
42.	24734	Calyptorhynchus latirostris (Carnaby's Cockatoo, White-tailed Short-billed Black Cockatoo)		Т	
43.		Calyptorhynchus sp. (white-tailed black cockatoo)		Т	
44. 45.		Certhionyx variegatus (Pied Honeyeater) Charadrius ruficapillus (Red-capped Plover)			
46.		Chenonetta jubata (Australian Wood Duck, Wood Duck)			
47.		Cheramoeca leucosterna (White-backed Swallow)			
48.		Chroicocephalus novaehollandiae			
49.	24288	Circus approximans (Swamp Harrier)			
50.	24289	Circus assimilis (Spotted Harrier)			
51.		Cladorhynchus leucocephalus (Banded Stilt)			
52.		Colluricincla harmonica (Grey Shrike-thrush)			
53. 54.		Coracina novaehollandiae (Black-faced Cuckoo-shrike)  Corvus bennetti (Little Crow)			
55.		Corvus coronoides (Australian Raven)			
56.		Cracticus nigrogularis (Pied Butcherbird)			
57.	25595	Cracticus tibicen (Australian Magpie)			
58.	24422	Cracticus tibicen subsp. dorsalis (White-backed Magpie)			
59.		Cracticus torquatus (Grey Butcherbird)			
60.		Cygnus atratus (Black Swan)	V		
61. 62.		Dacelo novaeguineae (Laughing Kookaburra) Daphoenositta chrysoptera (Varied Sittella)	Υ		
63.		Dicaeum hirundinaceum (Mistletoebird)			
64.		Dromaius novaehollandiae (Emu)			
65.		Egretta novaehollandiae			
66.		Elanus axillaris			
67.	47937	Elseyornis melanops (Black-fronted Dotterel)			
68. 69.	24652	Eolophus roseicapillus Eopsaltria georgiana (White-breasted Robin)			
70.		Epthianura albifrons (White-fronted Chat)			
71.		Erythrogonys cinctus (Red-kneed Dotterel)			
72.	25621	Falco berigora (Brown Falcon)			
73.	25622	Falco cenchroides (Australian Kestrel, Nankeen Kestrel)			
74.		Falco longipennis (Australian Hobby)			
75.		Fulica atra (Eurasian Coot)			
76. 77.		Fulica atra subsp. australis (Eurasian Coot)  Gallinula tenebrosa (Dusky Moorhen)			
78.		Gallinula tenebrosa (busky Moorhen)  Gallinula tenebrosa subsp. tenebrosa (busky Moorhen)			
79.		Gallirallus philippensis (Buff-banded Rail)			
80.	25530	Gerygone fusca (Western Gerygone)			
81.	47962	Glyciphila melanops (Tawny-crowned Honeyeater)			
82.		Grallina cyanoleuca (Magpie-lark)			
83.		Haematopus longirostris (Pied Oystercatcher)			
84. 85.		Haliastur sphenurus (Whistling Kite) Hieraaetus morphnoides (Little Eagle)			
86.		Himantopus himantopus (Black-winged Stilt)			
87.		Hirundo neoxena (Welcome Swallow)			
88.		Hydroprogne caspia (Caspian Tern)		IA	
89.	24511	Larus novaehollandiae subsp. novaehollandiae (Silver Gull)			
90.		Larus pacificus (Pacific Gull)			
91.		Leipoa ocellata (Malleefowl)		Т	
92. 93.		Lichmera indistincta (Brown Honeyeater)  Malacorhynchus membranaceus (Pink-eared Duck)			
93. 94.		Malacorhynchus membranaceus (Pink-eared Duck)  Malurus lamberti (Variegated Fairy-wren)			
95.		Malurus leucopterus (White-winged Fairy-wren)			
96.		Malurus splendens (Splendid Fairy-wren)			
97.		Manorina flavigula (Yellow-throated Miner)			
98.		Megalurus gramineus (Little Grassbird)			
99.		Melithreptus brevirostris (Brown-headed Honeyeater)			
100.	24598	Merops omatus (Rainbow Bee-eater) Microcarbo melanoleucos			
101. 102.	25693	Microcarbo meianoleucos Microeca fascinans (Jacky Winter)			
. 02.			Department	of Biodiversity,	MESTERN







Nan	ne ID	Species Name	Naturalised	Conservation Code	Endemic To C Area
		Myiagra inquieta (Restless Flycatcher)			
		Nycticorax caledonicus (Rufous Night Heron)			
		Ocyphaps Iophotes (Crested Pigeon)			
		Oreoica gutturalis subsp. gutturalis (Crested Bellbird (southern))			
		Oxyura australis (Blue-billed Duck)		P4	
		Pachycephala rufiventris (Rufous Whistler)			
		Pachycephala rufiventris subsp. rufiventris (Rufous Whistler)			
		Pandion cristatus (Osprey, Eastern Osprey)		IA	
		Pardalotus striatus (Striated Pardalote)			
		Pardalotus striatus subsp. westraliensis (Striated Pardalote)			
		Pelecanus conspicillatus (Australian Pelican)			
		Petrochelidon nigricans (Tree Martin)			
		Petroica boodang (Scarlet Robin)			
		Petroica goodenovii (Red-capped Robin)			
		Phalacrocorax carbo (Great Cormorant)			
		Phalacrocorax melanoleucos (Little Pied Cormorant)			
		Phalacrocorax sulcirostris (Little Black Cormorant)			
		Phalacrocorax varius (Pied Cormorant)			
		Phaps chalcoptera (Common Bronzewing)			
		Philomachus pugnax (Ruff, reeve)		IA	
		Phylidonyris niger (White-cheeked Honeyeater)			
		Phylidonyris novaehollandiae (New Holland Honeyeater)			
		Platalea flavipes (Yellow-billed Spoonbill)			
126. 2	5720	Platycercus icterotis (Western Rosella)			
		Plegadis falcinellus (Glossy Ibis)		IA	
128. 2	4383	Pluvialis squatarola (Grey Plover)		IA	
129. 2	5704	Podiceps cristatus (Great Crested Grebe)			
130. 2	4681	Poliocephalus poliocephalus (Hoary-headed Grebe)			
131. 2	5722	Polytelis anthopeplus (Regent Parrot)			
132. 2	5731	Porphyrio porphyrio (Purple Swamphen)			
133. 2	4767	Porphyrio porphyrio subsp. bellus (Purple Swamphen)			
134. 2	4771	Porzana tabuensis (Spotless Crake)			
135.		Purpureicephalus spurius			
136. 2	4776	Recurvirostra novaehollandiae (Red-necked Avocet)			
137. 4	8096	Rhipidura albiscapa (Grey Fantail)			
138. 2	5614	Rhipidura leucophrys (Willie Wagtail)			
139. 2	5534	Sericornis frontalis (White-browed Scrubwren)			
140. 3	0948	Smicrornis brevirostris (Weebill)			
141. 2	5597	Strepera versicolor (Grey Currawong)			
142. 2	5589	Streptopelia chinensis (Spotted Turtle-Dove)	Υ		
143. 2	5590	Streptopelia senegalensis (Laughing Turtle-Dove)	Υ		
144. 2	5705	Tachybaptus novaehollandiae (Australasian Grebe, Black-throated Grebe)			
145. 2	4682	Tachybaptus novaehollandiae subsp. novaehollandiae (Australasian Grebe, Black- throated Grebe)			
146. 2	4331	Tadorna tadornoides (Australian Shelduck, Mountain Duck)			
147. 4	8597	Thalasseus bergii (Crested Tern)		IA	
148. 4	8135	Thinornis rubricollis (Hooded Plover, Hooded Dotterel)		P4	
149. 2	4845	Threskiornis spinicollis (Straw-necked Ibis)			
		Todiramphus sanctus (Sacred Kingfisher)			
		Tribonyx ventralis (Black-tailed Native-hen)			
		Tringa nebularia (Common Greenshank, greenshank)		IA	
		Zosterops lateralis (Grey-breasted White-eye, Silvereye)			
opsid (Moss					
154. 3	2328	Bruchia brevipes			
155. 3	2353	Entosthodon apophysatus			
156. 3	2370	Funaria hygrometrica			
157. 3	2380	Gemmabryum pachythecum			
otyledon					
otyledon	5/60	Acacia annianata			
		Acacia applanata			
		Acacia auronitens			
		Acacia barbinervis subsp. borealis			
		Acacia brumalis			
		Acacia clydonophora			
		Acacia cupularis			
		Acacia daphnifolia			
		Acacia drummondii subsp. affinis		P3	
166.		Acacia huegelii			
		Acacia idiomorpha			
		Acacia lasiocarpa var. sedifolia			







	Name ID	Species Name	Naturalise	ed Conse	rvation Code	<sup>1</sup> Endemic To Qu Area
169.		Acacia microbotrya (Manna Wattle, Kalyang)				
170.		Acacia pulchella (Prickly Moses)				
171.		Acacia rostellifera (Summer-scented Wattle)				
172.		Acacia saligna subsp. lindleyi				
173.		Acacia scirpifolia				
174.		Acacia shuttleworthii				
175.		Acacia sphacelata subsp. sphacelata				
176.		Acacia sphacelata subsp. verticillata				
177.	3557	Acacia stenoptera (Narrow Winged Wattle)				
178.		Acacia willdenowiana (Grass Wattle)				
179.		Acaena echinata (Sheep's Burr)				
180.		Actinotus leucocephalus (Flannel Flower)				
181.	11837	Adenanthos cygnorum subsp. cygnorum (Common Woollybush)				
182.	1729	Allocasuarina grevilleoides			P3	
183.	1732	Allocasuarina humilis (Dwarf Sheoak)				
184.	13908	Allocasuarina lehmanniana subsp. lehmanniana				
185.	1734	Allocasuarina microstachya				
186.	1739	Allocasuarina thuyoides (Horned Sheoak)				
187.	4905	Alyogyne hakeifolia				
188.	13267	Amyema linophylla subsp. linophylla				
189.	6311	Andersonia heterophylla				
190.	6312	Andersonia involucrata				
191.	6314	Andersonia lehmanniana				
192.	41738	Andersonia sp. Mysosma (E.A. Griffin 2213)				
193.	7827	Angianthus cunninghamii (Coast Angianthus)				
194.		Angianthus preissianus				
195.		Angianthus tomentosus (Camel-grass)				
196.	6947	Anthocercis ilicifolia				
197.	11725	Anthocercis ilicifolia subsp. ilicifolia				
198.		Anthocercis littorea (Yellow Tailflower)				
199.		Apium annuum				
200.		Apium prostratum subsp. prostratum var. prostratum (Sea Celery)				
201.		Arctotheca calendula (Cape Weed, African Marigold)	Υ			
202.		Astartea scoparia (Common Astartea)				
203.		Astroloma glaucescens				
204.		Astroloma macrocalyx (Swan Berry)				
205.		Astroloma microcalyx (Native Cranberry)				
206.		Astroloma microdonta (Sandplain Cranberry)				
207.		Astroloma pallidum (Kick Bush)				
208.		Astroloma serratifolium (Kondrung)				
209.		Astroloma xerophyllum				
210.		Atriplex prostrata (Hastate Orache)	Υ			
211.		Babingtonia grandiflora (Large-flowered Babingtonia)	'			
211.		Babingtonia urbana (Coastal Plain Babingtonia)			Do	
					P3	
213.		Baeckea sp. Mingenew (M.E. Trudgen 12029)				
214.		Banksia attenuata (Slender Banksia, Piara)				
215.		Banksia burdettii (Burdett's Banksia)				
216.		Banksia candolleana (Propeller Banksia)				
217.		Banksia carlinoides (Pink Dryandra)				
218.		Banksia dallanneyi (Couch Honeypot)				
219.		Banksia dallanneyi subsp. dallanneyi var. dallanneyi				
220.		Banksia dallanneyi subsp. pollosta			P3	
	22556	Banksia echinata				
221.						
221. 222.	32518	Banksia hewardiana				
221. 222. 223.	32518 1822	Banksia ilicifolia (Holly-leaved Banksia)				
221. 222. 223. 224.	32518 1822 32215	Banksia ilicifolia (Holly-leaved Banksia) Banksia kippistiana var. kippistiana				
<ul><li>221.</li><li>222.</li><li>223.</li><li>224.</li><li>225.</li></ul>	32518 1822 32215 1826	Banksia ilicifolia (Holly-leaved Banksia) Banksia kippistiana var. kippistiana Banksia laricina (Rose Banksia)				
221. 222. 223. 224. 225. 226.	32518 1822 32215 1826 11386	Banksia ilicifolia (Holly-leaved Banksia) Banksia kippistiana var. kippistiana Banksia laricina (Rose Banksia) Banksia leptophylla var. melletica				
221. 222. 223. 224. 225. 226. 227.	32518 1822 32215 1826 11386 1834	Banksia ilicifolia (Holly-leaved Banksia) Banksia kippistiana var. kippistiana Banksia laricina (Rose Banksia) Banksia leptophylla var. melletica Banksia menziesii (Firewood Banksia)				
221. 222. 223. 224. 225. 226. 227. 228.	32518 1822 32215 1826 11386 1834 32211	Banksia ilicifolia (Holly-leaved Banksia) Banksia kippistiana var. kippistiana Banksia laricina (Rose Banksia) Banksia leptophylla var. melletica Banksia menziesii (Firewood Banksia) Banksia mimica (Summer Honeypot)			T	
221. 222. 223. 224. 225. 226. 227. 228. 229.	32518 1822 32215 1826 11386 1834 32211	Banksia ilicifolia (Holly-leaved Banksia) Banksia kippistiana var. kippistiana Banksia laricina (Rose Banksia) Banksia leptophylla var. melletica Banksia menziesii (Firewood Banksia)			т	
221. 222. 223. 224. 225. 226. 227. 228.	32518 1822 32215 1826 11386 1834 32211 32203	Banksia ilicifolia (Holly-leaved Banksia) Banksia kippistiana var. kippistiana Banksia laricina (Rose Banksia) Banksia leptophylla var. melletica Banksia menziesii (Firewood Banksia) Banksia mimica (Summer Honeypot)			Т	
221. 222. 223. 224. 225. 226. 227. 228. 229.	32518 1822 32215 1826 11386 1834 32211 32203 32200	Banksia ilicifolia (Holly-leaved Banksia) Banksia kippistiana var. kippistiana Banksia laricina (Rose Banksia) Banksia leptophylla var. melletica Banksia menziesii (Firewood Banksia) Banksia minica (Summer Honeypot) Banksia nivea subsp. nivea			Т	
221. 222. 223. 224. 225. 226. 227. 228. 229.	32518 1822 32215 1826 11386 1834 32211 32203 32200 1842	Banksia ilicifolia (Holly-leaved Banksia) Banksia kippistiana var. kippistiana Banksia laricina (Rose Banksia) Banksia leptophylla var. melletica Banksia menziesii (Firewood Banksia) Banksia mimica (Summer Honeypot) Banksia nivea subsp. nivea Banksia nobilis subsp. nobilis			Т	
221. 222. 223. 224. 225. 226. 227. 228. 229. 230. 231.	32518 1822 32215 1826 11386 1834 32211 32203 32200 1842 32077	Banksia ilicifolia (Holly-leaved Banksia) Banksia kippistiana var. kippistiana Banksia laricina (Rose Banksia) Banksia leptophylla var. melletica Banksia menziesii (Firewood Banksia) Banksia mimica (Summer Honeypot) Banksia nivea subsp. nivea Banksia nobilis subsp. nobilis Banksia prionotes (Acorn Banksia)			Т	
221. 222. 223. 224. 225. 226. 227. 228. 229. 230. 231. 232.	32518 1822 32215 1826 11386 1834 32211 32203 32200 1842 32077 32074	Banksia ilicifolia (Holly-leaved Banksia) Banksia kippistiana var. kippistiana Banksia laricina (Rose Banksia) Banksia leptophylla var. melletica Banksia menziesii (Firewood Banksia) Banksia mimica (Summer Honeypot) Banksia niivea subsp. nivea Banksia nobilis subsp. nobilis Banksia prionotes (Acorn Banksia) Banksia sessilis var. cygnorum			Т	
221. 222. 223. 224. 225. 226. 227. 228. 229. 230. 231. 232. 233.	32518 1822 32215 1826 11386 1834 32211 32203 32200 1842 32077 32074 1852	Banksia ilicifolia (Holly-leaved Banksia) Banksia kippistiana var. kippistiana Banksia laricina (Rose Banksia) Banksia leptophylla var. melletica Banksia menziesii (Firewood Banksia) Banksia mimica (Summer Honeypot) Banksia niivea subsp. nivea Banksia nobilis subsp. nobilis Banksia prionotes (Acorn Banksia) Banksia sessilis var. cygnorum Banksia shuttleworthiana (Bearded Dryandra)			Т	
221. 222. 223. 224. 225. 226. 227. 228. 229. 230. 231. 232. 233. 234.	32518 1822 32215 1826 11386 1834 32211 32203 32200 1842 32077 32074 1852 5382	Banksia ilicifolia (Holly-leaved Banksia) Banksia kippistiana var. kippistiana Banksia laricina (Rose Banksia) Banksia leptophylla var. melletica Banksia menziesii (Firewood Banksia) Banksia minica (Summer Honeypot) Banksia niivea subsp. nivea Banksia nobilis subsp. nobilis Banksia prionotes (Acorn Banksia) Banksia sessilis var. cygnorum Banksia shuttleworthiana (Bearded Dryandra) Banksia telmatiaea (Swamp Fox Banksia)			Т	
221. 222. 223. 224. 225. 226. 227. 228. 229. 230. 231. 232. 233. 234. 235.	32518 1822 32215 1826 11386 1834 32211 32203 32200 1842 32077 32074 1852 5382 46793	Banksia ilicifolia (Holly-leaved Banksia) Banksia kippistiana var. kippistiana Banksia laricina (Rose Banksia) Banksia leptophylla var. melletica Banksia menziesii (Firewood Banksia) Banksia mimica (Summer Honeypot) Banksia niivea subsp. nivea Banksia nobilis subsp. nobilis Banksia prionotes (Acorn Banksia) Banksia sessilis var. cygnorum Banksia shuttleworthiana (Bearded Dryandra) Banksia telmatiaea (Swamp Fox Banksia) Beaufortia elegans (Elegant Beaufortia)			Т	





	Name ID	Species Name	Naturalised	Conservation Code	<sup>1</sup> Endemic To Query Area
239.		Beyeria cinerea subsp. cinerea		P3	
240. 241.		Blennospora drummondii			
241.		Boronia ramosa subsp. anethifolia Boronia scabra subsp. scabra			
243.		Bossiaea eriocarpa (Common Brown Pea)			
244.	3719	Bossiaea spinescens			
245.		Brachyscome bellidioides			
246.		Brachyscome iberidifolia			
247. 248.		Brassica tournefortii (Mediterranean Turnip) Calothamnus accedens	Y	P4	
249.		Calothamnus hirsutus			
250.	5421	Calothamnus pachystachyus		P4	
251.		Calothamnus quadrifidus subsp. quadrifidus			
252.		Calothamnus sanguineus (Silky-leaved Blood flower, Pindak)			
253. 254.		Calytrix angulata (Yellow Starflower)  Calytrix cravenii			
255.		Calytrix traveriii Calytrix flavescens (Summer Starflower)			
256.		Calytrix fraseri (Pink Summer Calytrix)			
257.	5465	Calytrix leschenaultii			
258.		Calytrix sapphirina			
259.		Calytrix strigosa Calytrix pulsana			
260. 261.		Calytrix sylvana Carduus pycnocephalus (Slender Thistle)	Υ		
262.		Cassytha aurea	1		
263.		Cassytha aurea var. hirta			
264.	2952	Cassytha glabella (Tangled Dodder Laurel)			
265.		Cassytha glabella forma dispar			
266.		Centaurea melitensis (Maltese Cockspur, Malta Thistle)	Y		
267. 268.		Centaurium pulchellum Centella asiatica	Υ		
269.		Cerastium glomeratum (Mouse Ear Chickweed)	Υ		
270.		Chamelaucium uncinatum (Geraldton Wax)			
271.	13111	Chorizema aciculare subsp. laxum			
272.		Chorizema varium (Bush Flame Pea)		Т	
273. 274.		Cirsium vulgare (Spear Thistle, Scotch Thistle)  Comesperma calymega (Blue-spike Milkwort)	Υ		
275.		Comesperma calymega (Blue-Spike Wilkwort)  Comesperma ciliatum			
276.		Conospermum acerosum (Needle-leaved Smokebush)			
277.	15607	Conospermum acerosum subsp. acerosum			
278.		Conospermum canaliculatum			
279.		Conospermum canaliculatum subsp. canaliculatum			
280. 281.		Conospermum glumaceum (Hooded Smokebush)  Conospermum incurvum (Plume Smokebush)			
282.		Conospermum stoechadis (Common Smokebush)			
283.		Conospermum stoechadis subsp. sclerophyllum			
284.	15611	Conospermum stoechadis subsp. stoechadis (Common Smokebush)			
285.		Conospermum triplinervium (Tree Smokebush)			
286. 287.		Conostephium minus (Pink-tipped Pearl flower)  Conostephium pendulum (Pearl Flower)			
287. 288.		Conostephium pendulum (Pearl Flower)  Conostephium preissii			
289.		Cotula coronopifolia (Waterbuttons)	Υ		
290.		Crassula colorata var. acuminata			
291.		Crassula colorata var. colorata			
292.		Crepis foetida subsp. foetida (Stinking Hawksbeard)	Υ		
293. 294.		Croninia kingiana Cryptandra intermedia			
295.		Cryptandra pungens			
296.		Cryptandra scoparia			
297.		Dampiera lavandulacea			
298.		Dampiera linearis (Common Dampiera)			
299. 300.		Dampiera spicigera (Spiked Dampiera)  Dampiera tephrea		P2	
300.		Dampiera teprirea  Dampiera teres (Terete-leaved Dampiera)		FΖ	
302.		Darwinia acerosa (Fine-leaved Darwinia)		Т	
303.		Darwinia carnea (Mogumber Bell)		Т	
304.		Darwinia pinifolia			
305.		Daviesia angulata			
306. 307.		Daviesia decurrens subsp. decurrens Daviesia divaricata (Marno)			
307.		Daviesia divaricata (warno)  Daviesia divaricata subsp. divaricata			
	,	,	Department	of Biodiversity,	WESTERN








Name ID         Species Name         Naturalised         Conservation Code         *Endeminal Procession           309.         15505         Daviesia incrassata subsp. incrassata           310.         15506         Daviesia incrassata subsp. teres           311.         12329         Daviesia nudiflora subsp. nudiflora           312.         16585         Daviesia nudiflora subsp. nudiflora           313.         29279         Dicrastylis globiflora           314.         3863         Dillynynia dillivynioides         P3           315.         4453         Diplolaena angustifolia (Yanchep Rose)           316.         15275         Diplolaena apostifolia (Yanchep Rose)           317.         7054         Dischisma arenarium         Y           318.         4754         Dodonaea aptera (Coast Hop-bush)         P4           320.         13381         Drosera clirina         P4           321.         13203         Drosera closterostigma           322.         48761         Drosera dirina           323.         3097         Drosera pera gigiantea (Giant Sundew)           324.         3101         Drosera hiercophylla (Swamp Rainbow)           325.         48768         Drosera hiercophylla (Pale Rainbow)	
311.       12329       Daviesia nudiflora subsp. hirtella         312.       16585       Daviesia nudiflora subsp. nudiflora         313.       29279       Dicrastylis globiflora         314.       3863       Dillynynia dillwynioides       P3         315.       4453       Diplolaena angustifolia (Yanchep Rose)         316.       15275       Diplolaena obovata       Y         317.       7054       Dischisma arenarium       Y         318.       4754       Dodonaea aptera (Coast Hop-bush)       Y         319.       4763       Dodonaea aptera (Coast Hop-bush)       P4         320.       13381       Drosera citrina       P4         321.       13203       Drosera colseterostigma       P4         322.       48751       Drosera descentigma       P4         323.       3097       Drosera gigantea (Giant Sundew)       P4         324.       3101       Drosera heterophylla (Swamp Rainbow)         325.       48768       Drosera heterophylla (Swamp Rainbow)         327.       48709       Drosera minutiflora         328.       3118       Drosera pallida (Pale Rainbow)         329.       3131       Drosera stolonifera (Leafy Sundew)	
312.       16585       Daviesia nudiflora subsp. nudiflora         313.       29279       Dicrastylis globiflora         314.       3863       Dillwynia dillwynioides       P3         315.       4453       Diplolaena angustifolia (Yanchep Rose)         316.       15275       Diplolaena obovata         317.       7054       Dischisma arenarium       Y         318.       4754       Dodonaea aptera (Coast Hop-bush)       Y         319.       4763       Dodonaea hackettiana (Hackett's Hopbush)       P4         320.       13381       Drosera closterostigma       P4         321.       13203       Drosera closterostigma       P4         322.       48751       Drosera drummondii       P4         323.       3097       Drosera gigantea (Giant Sundew)         324.       3101       Drosera hieruta         325.       48768       Drosera hieruta         326.       3105       Drosera eluccoblasta (Wheel Sundew)         327.       48709       Drosera minutiflora         328.       3118       Drosera stolonifera (Leafy Sundew)         329.       3131       Drosera stolonifera (Leafy Sundew)         330.       333.       Drosera thysanosepala	
313.       29279 Dicrastylis globiflora         314.       3863 Dillwynia dillwynioides       P3         315.       4453 Diplolaena angustifolia (Yanchep Rose)         316.       15275 Diplolaena obovata         317.       7054 Dischisma arenarium       Y         318.       4754 Dodonaea aptera (Coast Hop-bush)       Y         319.       4763 Dodonaea hackettiana (Hackett's Hopbush)       P4         320.       13381 Drosera citrina       P4         321.       13203 Drosera closterostigma       P4         322.       48751 Drosera drummondii       P4         323.       3097 Drosera gigantea (Giant Sundew)       P4         324.       3101 Drosera hirsuta       P4         325.       48768 Drosera hirsuta       P4         326.       3105 Drosera leucoblasta (Wheel Sundew)         327.       48709 Drosera minutiflora         328.       3118 Drosera pallida (Pale Rainbow)         329.       3131 Drosera stolonifera (Leafy Sundew)         330.       3133 Drosera subhirtella (Sunny Rainbow)         331.       8915 Drosera thysanosepala (Fringed Rainbow)	
314.       3863       Dillwynia dillwynioides       P3         315.       4453       Diplolaena angustifolia (Yanchep Rose)         316.       15275       Diplolaena obovata         317.       7054       Dischisma arenarium       Y         318.       4754       Dodonaea aptera (Coast Hop-bush)       Y         319.       4763       Dodonaea hackettiana (Hackett's Hopbush)       P4         320.       13381       Drosera ciotserostigma       Y         321.       13203       Drosera ciotserostigma       Y         322.       48751       Drosera drummondii       Y         323.       3097       Drosera gigantea (Giant Sundew)       Y         324.       3101       Drosera heterophylla (Swamp Rainbow)       Y         325.       48768       Drosera hirsuta       Y         326.       3105       Drosera leucoblasta (Wheel Sundew)         327.       48709       Drosera minutiflora         328.       3118       Drosera stolonifera (Leafy Sundew)         330.       313       Drosera subhirtella (Sunny Rainbow)         331.       8915       Drosera thysanosepala (Fringed Rainbow)	
315. 4453 Diplolaena angustifolia (Yanchep Rose) 316. 15275 Diplolaena obovata 317. 7054 Dischisma arenarium Y 318. 4754 Dodonaea aptera (Coast Hop-bush) 319. 4763 Dodonaea hackettiana (Hackett's Hopbush) P4 320. 13381 Drosera citrina 321. 13203 Drosera citrina 322. 48751 Drosera drummondii 323. 3097 Drosera gigantea (Giant Sundew) 324. 3101 Drosera heterophylla (Swamp Rainbow) 325. 48768 Drosera heterophylla (Swamp Rainbow) 326. 3105 Drosera leucoblasta (Wheel Sundew) 327. 48709 Drosera pallida (Pale Rainbow) 328. 3118 Drosera stolonifera (Leafy Sundew) 330. 313 Drosera subhirtella (Sunny Rainbow) 331. 8915 Drosera thysanosepala (Fringed Rainbow)	
316.       15275       Diplolaena obovata         317.       7054       Dischisma arenarium       Y         318.       4754       Dodonaea aptera (Coast Hop-bush)         319.       4763       Dodonaea hackettiana (Hackett's Hopbush)       P4         320.       13381       Drosera citrina         321.       13203       Drosera closterostigma         322.       48751       Drosera drummondii         323.       3097       Drosera gigantea (Giant Sundew)         324.       3101       Drosera heterophylla (Swamp Rainbow)         325.       48768       Drosera hirsuta         326.       3105       Drosera leucoblasta (Wheel Sundew)         327.       48709       Drosera minutiflora         328.       3118       Drosera pallida (Pale Rainbow)         329.       3131       Drosera stolonifera (Leafy Sundew)         330.       3133       Drosera subhirtella (Sunny Rainbow)         331.       8915       Drosera thysanosepala (Fringed Rainbow)	
317.       7054       Dischisma arenarium       Y         318.       4754       Dodonaea aptera (Coast Hop-bush)         319.       4763       Dodonaea hackettiana (Hackett's Hopbush)       P4         320.       13381       Drosera citrina         321.       13203       Drosera closterostigma         322.       48751       Drosera drummondii         323.       3097       Drosera gigantea (Giant Sundew)         324.       3101       Drosera heterophylla (Swamp Rainbow)         325.       48768       Drosera hirsuta         326.       3105       Drosera leucoblasta (Wheel Sundew)         327.       48709       Drosera minutiflora         328.       3118       Drosera pallida (Pale Rainbow)         330.       3131       Drosera subhirtella (Sunny Rainbow)         331.       8915       Drosera thysanosepala (Fringed Rainbow)	
318.       4754       Dodonaea aptera (Coast Hop-bush)         319.       4763       Dodonaea hackettiana (Hackett's Hopbush)       P4         320.       13381       Drosera citrina         321.       13203       Drosera closterostigma         322.       48751       Drosera drummondii         323.       3097       Drosera gigantea (Giant Sundew)         324.       3101       Drosera heterophylla (Swamp Rainbow)         325.       48768       Drosera hirsuta         326.       3105       Drosera leucoblasta (Wheel Sundew)         327.       48709       Drosera minutiflora         328.       3118       Drosera pallida (Pale Rainbow)         330.       3131       Drosera stolonifera (Leafy Sundew)         330.       3133       Drosera subhirtella (Sunny Rainbow)         331.       8915       Drosera thysanosepala (Fringed Rainbow)	
319.       4763       Dodonaea hackettiana (Hackett's Hopbush)       P4         320.       13381       Drosera citrina         321.       13203       Drosera closterostigma         322.       48751       Drosera drummondii         323.       3097       Drosera gigantea (Giant Sundew)         324.       3101       Drosera heterophylla (Swamp Rainbow)         325.       48768       Drosera hirsuta         326.       3105       Drosera leucoblasta (Wheel Sundew)         327.       48709       Drosera minutiflora         328.       3118       Drosera pallida (Pale Rainbow)         329.       3131       Drosera stolonifera (Leafy Sundew)         330.       3133       Drosera subhirtella (Sunny Rainbow)         331.       8915       Drosera thysanosepala (Fringed Rainbow)	
321.       13203       Drosera closterostigma         322.       48751       Drosera drummondii         323.       3097       Drosera gigantea (Giant Sundew)         324.       3101       Drosera heterophylla (Swamp Rainbow)         325.       48768       Drosera hirsuta         326.       3105       Drosera leucoblasta (Wheel Sundew)         327.       48709       Drosera minutiflora         328.       3118       Drosera pallida (Pale Rainbow)         329.       3131       Drosera stolonifera (Leafy Sundew)         330.       3133       Drosera subhirtella (Sunny Rainbow)         331.       8915       Drosera thysanosepala (Fringed Rainbow)	
322.       48751       Drosera drummondii         323.       3097       Drosera gigantea (Giant Sundew)         324.       3101       Drosera heterophylla (Swamp Rainbow)         325.       48768       Drosera hirsuta         326.       3105       Drosera leucoblasta (Wheel Sundew)         327.       48709       Drosera minutiflora         328.       3118       Drosera pallida (Pale Rainbow)         329.       3131       Drosera stolonifera (Leafy Sundew)         330.       3133       Drosera subhirtella (Sunny Rainbow)         331.       8915       Drosera thysanosepala (Fringed Rainbow)	
323. 3097 Drosera gigantea (Giant Sundew) 324. 3101 Drosera heterophylla (Swamp Rainbow) 325. 48768 Drosera hirsuta 326. 3105 Drosera leucoblasta (Wheel Sundew) 327. 48709 Drosera minutiflora 328. 3118 Drosera pallida (Pale Rainbow) 329. 3131 Drosera stolonifera (Leafy Sundew) 330. 3133 Drosera subhirtella (Sunny Rainbow) 331. 8915 Drosera thysanosepala (Fringed Rainbow)	
324. 3101 Drosera heterophylla (Swamp Rainbow) 325. 48768 Drosera hirsuta 326. 3105 Drosera leucoblasta (Wheel Sundew) 327. 48709 Drosera minutiflora 328. 3118 Drosera pallida (Pale Rainbow) 329. 3131 Drosera stolonifera (Leafy Sundew) 330. 3133 Drosera subhirtella (Sunny Rainbow) 331. 8915 Drosera thysanosepala (Fringed Rainbow)	
325. 48768 Drosera hirsuta 326. 3105 Drosera leucoblasta (Wheel Sundew) 327. 48709 Drosera minutiflora 328. 3118 Drosera pallida (Pale Rainbow) 329. 3131 Drosera stolonifera (Leafy Sundew) 330. 3133 Drosera subhirtella (Sunny Rainbow) 331. 8915 Drosera thysanosepala (Fringed Rainbow)	
326. 3105 Drosera leucoblasta (Wheel Sundew) 327. 48709 Drosera minutiflora 328. 3118 Drosera pallida (Pale Rainbow) 329. 3131 Drosera stolonifera (Leafy Sundew) 330. 3133 Drosera subhirtella (Sunny Rainbow) 331. 8915 Drosera thysanosepala (Fringed Rainbow)	
327. 48709 Drosera minutiflora 328. 3118 Drosera pallida (Pale Rainbow) 329. 3131 Drosera stolonifera (Leafy Sundew) 330. 3133 Drosera subhirtella (Sunny Rainbow) 331. 8915 Drosera thysanosepala (Fringed Rainbow)	
328. 3118 Drosera pallida (Pale Rainbow) 329. 3131 Drosera stolonifera (Leafy Sundew) 330. 3133 Drosera subhirtella (Sunny Rainbow) 331. 8915 Drosera thysanosepala (Fringed Rainbow)	
329. 3131 Drosera stolonifera (Leafy Sundew) 330. 3133 Drosera subhirtella (Sunny Rainbow) 331. 8915 Drosera thysanosepala (Fringed Rainbow)	
330. 3133 Drosera subhirtella (Sunny Rainbow) 331. 8915 Drosera thysanosepala (Fringed Rainbow)	
331. 8915 Drosera thysanosepala (Fringed Rainbow)	
333. 5540 Eremaea fimbriata	
334. 5541 Eremaea pauciflora	
335. 14103 Eremaea pauciflora var. calyptra	
336. 14104 Eremaea pauciflora var. pauciflora	
337. 45215 Ericomyrtus tenuior	
338. 4332 Erodium botrys (Long Storksbill)	
339. 41800 Eryngium pinnatifidum subsp. Umbraphilum (G.J. Keighery 13967)	
340. 41810 Eryngium sp. Subdecumbens (G.J. Keighery 5390) P3	
341. 13091 Eucalyptus argutifolia (Wabling Hill Mallee) T	
342. 5615 Eucalyptus decipiens (Limestone Marlock, Moit)	
343. 15494 Eucalyptus diminuta	
344. 5649 Eucalyptus foecunda (Narrow-leaved Red Mallee)	
345. 5658 Eucalyptus gittinsii (Northern Sandplain Mallee)	
346. 5659 Eucalyptus gomphocephala (Tuart, Duart)	
347. 11295 Eucalyptus loxophleba subsp. loxophleba (York Gum)	
348. 13531 Eucalyptus macrocarpa subsp. elachantha (Small-leaved Mottlecah) P4	
349. 13541 Eucalyptus petrensis	
350. 5763 Eucalyptus rudis (Flooded Gum, Kulurda)	
351. 13511 Eucalyptus rudis subsp. rudis	
352. 5790 Eucalyptus todtiana (Coastal Blackbutt)	
353. 12905 Eucalyptus wandoo subsp. pulverea	
354. 3872 Euchilopsis linearis (Swamp Pea) 355. 3879 Eutaxia parvifolia	
355. 3879 Eutaxia parvirolia 356. 3880 Eutaxia virgata	
357. 6221 Foeniculum vulgare (Fennel)	
358. 7321 Galium divaricatum Y	
359. 7323 Galium murale (Small Goosegrass) Y	
360. 3887 Gastrolobium acutum	
361. 20515 Gastrolobium axillare	
362. 20505 Gastrolobium celsianum	
363. 20483 Gastrolobium linearifolium	
364. 3910 Gastrolobium obovatum (Boat-leaved Poison)	
365. 46134 Glebionis segetum Y	
366. 3945 Gompholobium aristatum	
367. 3950 Gompholobium knightianum	
368. 19295 Gompholobium pungens	
369. 11083 Gompholobium scabrum	
370. 3956 Gompholobium shuttleworthii	
371. 3957 Gompholobium tomentosum (Hairy Yellow Pea)	
372. 6161 Gonocarpus pithyoides	
373. 7495 Goodenia berardiana	
374. 29362 Goodenia coerulea	
375. 12516 Goodenia convexa	
376. 12522 Goodenia glareicola	
377. 12551 Goodenia micrantha	
378. 7538 Goodenia pulchella  Department of Biodiversity.	








	Name ID	Species Name	Naturali	ised Conservation Code	<sup>1</sup> Endemic To Qu Area
379.		Goodenia pulchella subsp. Coastal Plain B (L.W. Sage 2336)			
380.	7566	Goodenia xanthotricha (Yellow-haired Goodenia)		P2	
381.	15763	Grevillea biformis subsp. biformis			
382.	1997	Grevillea endlicheriana (Spindly Grevillea)			
383.	2001	Grevillea eriostachya (Flame Grevillea, Kaliny-kalinypa)			
384.	15813	Grevillea evanescens		P1	
385.	8836	Grevillea obtusifolia (Obtuse Leaved Grevillea)			
386.	15839	Grevillea preissii subsp. preissii			
387.	17745	Grevillea shuttleworthiana subsp. canarina			
388.		Grevillea umbellulata			
389.		Guichenotia micrantha (Small Flowered Guichenotia)			
390.		Gyrostemon racemiger			
391.		Gyrostemon sp. Mogumber (T.J. Hawkeswood 250)		P1	Y
392.		Gyrostemon subnudus		FI	
393.		Hakea anadenia			
394.		Hakea bucculenta (Red Pokers)			
395.		Hakea conchifolia (Shell-leaved Hakea)			
396.	2146	Hakea costata (Ribbed Hakea)			
397.	2164	Hakea gilbertii			
398.	2166	Hakea incrassata (Marble Hakea)			
399.	2175	Hakea lissocarpha (Honey Bush)			
400.	35502	Hakea oligoneura		P2	
401.		Hakea prostrata (Harsh Hakea)			
402.		Hakea psilorrhyncha			
403.		Hakea ruscifolia (Candle Hakea)			
404.		Hakea smilacifolia			
405.		Hakea stenocarpa (Narrow-fruited Hakea)			
406.		, ,			
		Hakea trifurcata (Two-leaf Hakea)			
407.		Hakea undulata (Wavy-leaved Hakea)			
408.		Hardenbergia comptoniana (Native Wisteria)			
409.		Hemiandra glabra			
410.	6838	Hemiandra linearis (Speckled Snakebush)			
411.	6839	Hemiandra pungens (Snakebush)			
412.	6842	Hemigenia barbata			
413.	6849	Hemigenia diplanthera			
414.	6856	Hemigenia incana (Silky Hemigenia)			
415.	41020	Hemiphora bartlingii (Woolly Dragon)			
416.	41042	Hemiphora uncinata			
417.	5108	Hibbertia acerosa (Needle Leaved Guinea Flower)			
418.		Hibbertia aurea			
419.		Hibbertia commutata			
420.		Hibbertia crassifolia			
421.		Hibbertia desmophylla			
		, ,			
422.		Hibbertia hemignosta			
423.		Hibbertia hypericoides subsp. hypericoides			
424.		Hibbertia racemosa (Stalked Guinea Flower)			
425.	43280	Hibbertia sericosepala			
426.	5171	Hibbertia spicata			
427.	11481	Hibbertia spicata subsp. spicata			
428.	5172	Hibbertia stellaris (Orange Stars)			
429.	48381	Hibbertia striata			
430.	5173	Hibbertia subvaginata			
431.	6222	Homalosciadium homalocarpum			
432.		Hovea pungens (Devil's Pins, Puyenak)			
433.		Hovea stricta			
434.		Hovea trisperma (Common Hovea)			
435.		Hyalosperma cotula			
436.		Hybanthus calycinus (Wild Violet)			
437.		Hypocalymma angustifolium subsp. Dandaragan plateau (S. Patrick 702A)			
438.		Hypocalymma angustifolium subsp. Swan Coastal Plain (G.J. Keighery 16777)			
439.		Hypocalymma sp. Cataby (G.J. Keighery 5151)		P2	
440.		Hypocalymma sp. Nambung (R. Spjut & R. Smith s.n. 22/09/1992)			
441.		Hypocalymma xanthopetalum			
442.	8086	Hypochaeris glabra (Smooth Catsear)	Υ		
443.	2219	Isopogon adenanthoides (Spider Coneflower)			
444.	29775	Isopogon drummondii		P3	
445.	2229	Isopogon dubius (Pincushion Coneflower)			
110.		Isopogon linearis			
446.	2232	loopogon inicano			
		Isopogon teretifolius (Nodding Coneflower)			








	Name ID	Species Name	Naturalised	Conservation Code	<sup>1</sup> Endemic To Query Area
449.		Isotropis cuneifolia subsp. cuneifolia			
450.		Isotropis cuneifolia subsp. glabra		P3	
451.		Isotropis juncea (Slender Lamb Poison)			
452. 453.		Jacksonia calcicola  Jacksonia floribunda (Holly Pea)			
453. 454.		Jacksonia hakeoides			
455.		Jacksonia nutans			
456.		Jacksonia sternbergiana (Stinkwood, Kapur)			
457.		Kennedia prostrata (Scarlet Runner)			
458.		Kunzea glabrescens (Spearwood)			
459.	5835	Kunzea micrantha			
460.	17785	Kunzea micrantha subsp. petiolata			
461.	17505	Kunzea praestans			
462.	11289	Labichea lanceolata subsp. lanceolata			
463.		Lachnostachys albicans			
464.		Lambertia multiflora var. multiflora			
465.		Lasiopetalum lineare			
466.		Latrobea tenella			
467. 468.		Lechenaultia biloba (Blue Leschenaultia) Lechenaultia floribunda (Free-flowering Leschenaultia)			
469.		Lechenaultia linarioides (Yellow Leschenaultia)			
470.		Lechenaultia stenosepala (Narrow-sepaled Leschenaultia)			
471.		Lechenaultia tubiflora (Heath Leschenaultia)			
472.		Leontodon saxatilis (Hairy Hawkbit)	Υ		
473.		Leptomeria empetriformis			
474.		Leptorhynchos scaber (Lanky Buttons)			
475.	5847	Leptospermum erubescens (Roadside Teatree)			
476.	5857	Leptospermum spinescens			
477.	6360	Leucopogon australis (Spiked Beard-heath)			
478.		Leucopogon cinereus			
479.		Leucopogon cochlearifolius			
480.		Leucopogon conostephioides			
481.		Leucopogon gracillimus			
482. 483.		Leucopogon oliganthus Leucopogon oxycedrus			
484.		Leucopogon parviflorus (Coast Beard-heath)			
485.		Leucopogon planifolius			
486.		Leucopogon polymorphus			
487.		Leucopogon propinquus			
488.		Leucopogon racemulosus			
489.	39501	Leucopogon sp. Coomallo (R.J. Cranfield 1457)			
490.	20086	Leucopogon sp. Northern Scarp (M. Hislop 2233)			
491.	19460	Leucopogon sp. Yanchep (M. Hislop 1986)		P3	
492.	6444	Leucopogon sprengelioides			
493.		Leucopogon squarrosus subsp. trigynus		P2	
494.		Levenhookia stipitata (Common Stylewort)			
495.		Linum marginale (Wild Flax)			
496.		Liparophyllum capitatum			
497. 498.		Lobelia anceps (Angled Lobelia)  Lobelia heterophylla (Wing-seeded Lobelia)			
498. 499.		Lobelia rhombifolia (Tufted Lobelia)			
500.		Lobelia rhytidosperma (Wrinkled-seeded Lobelia)			
501.		Lupinus cosentinii	Υ		
502.		Lysinema elegans			
503.		Lysinema pentapetalum			
504.	2838	Macarthuria apetala			
505.	2839	Macarthuria australis			
506.	17106	Macarthuria keigheryi		Т	
507.		Marianthus erubescens			
508.		Melaleuca acutifolia			
509.		Melaleuca cardiophylla (Tangling Melaleuca)			
510.		Melaleuca carrii			
511.		Melaleuca ciliosa  Melaleuca cilvifelia			
512.		Melaleuca clavifolia Melaleuca concreta			
	E003	IVICIAIDUCA CUITO GIA			
513. 514					
514.	5900	Melaleuca cuticularis (Saltwater Paperbark)			
	5900 19952	Melaleuca cuticularis (Saltwater Paperbark) Melaleuca dichroma			
514. 515.	5900 19952 5920	Melaleuca cuticularis (Saltwater Paperbark)			








	Name ID	Species Name	Naturalised	Conservation Code	<sup>1</sup> Endemic To Query Area
519.		Melaleuca lateritia (Robin Redbreast Bush)			
520.		Melaleuca radula (Graceful Honeymyrtle)			
521. 522.		Melaleuca rhaphiophylla (Swamp Paperbark)  Melaleuca seriata			
523.		Melaleuca systena			
524.		Melaleuca teretifolia (Banbar)			
525.	5981	Melaleuca thyoides			
526.	5983	Melaleuca trichophylla			
527.		Melaleuca urceolaris			
528.		Melaleuca viminea (Mohan)			
529. 530.		Melaleuca viminea subsp. viminea Millotia myosotidifolia			
531.		Millotia tenuifolia var. tenuifolia (Soft Millotia)			
532.		Mirbelia floribunda (Purple Mirbelia)			
533.	4100	Mirbelia spinosa			
534.	4104	Mirbelia trichocalyx			
535.		Monotaxis grandiflora (Diamond of the Desert)			
536.		Monotaxis grandiflora var. grandiflora			
537. 538.		Muehlenbeckia polybotrya Myoporum insulare (Blueberry Tree, boobialla)			
539.		Myriocephalus appendiculatus (White-tip Myriocephalus)			
540.		Oenothera indecora subsp. bonariensis	Υ		
541.	2367	Olax scalariformis			
542.	32716	Olearia lehmanniana			
543.		Olearia rudis (Rough Daisybush)			
544. 545.		Olearia sp. Kennedy Range (G. Byrne 66) Opercularia vaginata (Dog Weed)			
545. 546.		Orienthera spermacocea			
547.		Ornduffia albiflora			
548.		Ornithopus compressus (Yellow Serradella)	Υ		
549.	7089	Parentucellia latifolia (Common Bartsia)	Υ		
550.	4346	Pelargonium littorale			
551.		Pericalymma ellipticum (Swamp Teatree)			
552. 553.		Pericalymma ellipticum var. ellipticum Pericalymma ellipticum var. floridum			
554.		Persicaria decipiens			
555.		Persicaria prostrata			
556.	2258	Persoonia comata			
557.	2270	Persoonia quinquenervis			
558.		Persoonia rudis		P3	
559.		Persoonia trinervis			
560. 561.		Petrophile axillaris Petrophile biternata		P3	
562.		Petrophile brevifolia		F3	
563.		Petrophile brevifolia subsp. rosea			
564.	2288	Petrophile chrysantha			
565.	2292	Petrophile divaricata			
566.		Petrophile juncifolia			
567.		Petrophile linearis (Pixie Mops)			
568. 569.		Petrophile macrostachya Petrophile recurva			
570.		Petrophile rigida			
571.		Petrophile seminuda			
572.		Petrophile serruriae			
573.		Petrorhagia dubia	Υ		
574.		Philotheca spicata (Pepper and Salt)			
575.		Philotheca spicata subsp. Moore River National Park (G. & D. Woodman Op 47)			
576. 577.		Phyllangium divergens Phyllangium paradoxum			
577. 578.		Phyllanthus calycinus (False Boronia)			
579.		Pileanthus filifolius (Summer Coppercups)			
580.		Pilostyles coccoidea			
581.	2408	Pilostyles hamiltonii			
582.		Pimelea calcicola		P3	
583.		Pimelea ferruginea			
584. 585.		Pimelea dilgiana			
586.		Pimelea gilgiana Pimelea imbricata var. piligera			
587.		Pimelea leucantha			
588.	5268	Pimelea sulphurea (Yellow Banjine)			
			Departmen	t of Biodiversity,	MESTERN







	Name ID	Species Name	Naturalised	Conservation Code	<sup>1</sup> Endemic To Query Area
589.		Pithocarpa pulchella var. pulchella			
590.		Podolepis lessonii			
591. 592.		Podotheca chrysantha (Yellow Podotheca)			
593.		Podotheca gnaphalioides (Golden Long-heads) Polianthion wichurae			
594.		Poranthera ericoides (Heath Poranthera)			
595.		Poranthera microphylla (Small Poranthera)			
596.		Pterochaeta paniculata			
597.		Ptilotus humilis			
598.	2742	Ptilotus manglesii (Pom Poms, Mulamula)			
599.	2751	Ptilotus polystachyus (Prince of Wales Feather)			
600.	40841	Ptilotus stirlingii subsp. stirlingii			
601.		Quinetia urvillei			
602.		Raphanus raphanistrum (Wild Radish)	Υ		
603.		Regelia ciliata			
604. 605.		Rhadinothamnus anceps Rhagodia baccata subsp. baccata			
606.		Rhagodia baccata subsp. dioica (Sea Berry Saltbush)			
607.		Rhagodia preissii subsp. preissii			
608.		Rhodanthe citrina			
609.		Ricinocarpos undulatus			
610.		Rumex crispus (Curled Dock)	Υ		
611.	2435	Rumex drummondii		P4	
612.	2440	Rumex pulcher (Fiddle Dock)	Υ		
613.	6483	Samolus junceus			
614.	6484	Samolus repens (Creeping Brookweed)			
615.		Samolus valerandi (Water Pimpernel)	Υ		
616.		Santalum acuminatum (Quandong, Warnga)			
617.		Scaevola canescens (Grey Scaevola)			
618.		Scaevola glandulifera (Viscid Hand-flower)			
619. 620.		Scaevola globulifera Scaevola phlebopetala (Velvet Fanflower)			
621.		Scaevola repens subsp. Northern Sandplains (R.J. Cranfield & P.J. Spencer 8445)			
622.		Scaevola repens var. angustifolia			
623.		Scaevola repens var. repens			
624.		Scaevola thesioides subsp. thesioides			
625.	6033	Scholtzia involucrata (Spiked Scholtzia)			
626.	49121	Scholtzia laciniata (Ragged-leaved Scholtzia)		P2	
627.	6037	Scholtzia parviflora			
628.		Scholtzia sp. Wongonderrah (M.E. & M.R. Trudgen MET 12000)			
629.		Senecio pinnatifolius			
630.		Senecio pinnatifolius var. latilobus			
631.		Siloxerus humifusus (Procumbent Siloxerus)			
632.		Siloxerus multiflorus  Selegyum legin hullum (Fleggel Byek Mindigly)			
633. 634.		Solanum lasiophyllum (Flannel Bush, Mindjulu)	Υ		
635.		Solanum lycopersicum (Tomato) Solanum oldfieldii	ĭ		
636.		Sonchus hydrophilus (Native Sowthistle)			
637.		Sonchus oleraceus (Common Sowthistle)	Υ		
638.		Sphaerolobium drummondii			
639.		Sphaerolobium medium			
640.	4828	Spyridium globulosum (Basket Bush)			
641.	4713	Stachystemon axillaris (Leafy Stachystemon)			
642.		Stackhousia huegelii			
643.		Stackhousia pubescens (Downy Stackhousia)			
644.		Stenanthemum humile			
645.		Stenanthemum notiale subsp. chamelum			
646. 647.		Stenopetalum filifolium Stirlingia latifolia (Bluehov)			
648.		Stirlingia latifolia (Blueboy) Stirlingia simplex			
		Stylidium androsaceum			
649	30278				
649. 650.					
	25831	Stylidium araeophyllum (Stilt Walker) Stylidium bicolor			
650.	25831 30276	Stylidium araeophyllum (Stilt Walker)			
650. 651.	25831 30276 7709	Stylidium araeophyllum (Stilt Walker) Stylidium bicolor			
650. 651. 652.	25831 30276 7709 7710	Stylidium araeophyllum (Stilt Walker) Stylidium bicolor Stylidium crossocephalum (Posy Triggerplant)			
650. 651. 652. 653.	25831 30276 7709 7710 7716	Stylidium araeophyllum (Stilt Walker) Stylidium bicolor Stylidium crossocephalum (Posy Triggerplant) Stylidium cygnorum			
650. 651. 652. 653. 654. 655.	25831 30276 7709 7710 7716 11808 7749	Stylidium araeophyllum (Stilt Walker) Stylidium bicolor Stylidium crossocephalum (Posy Triggerplant) Stylidium cygnorum Stylidium diuroides (Donkey Triggerplant) Stylidium diuroides subsp. diuroides Stylidium leptophyllum (Needle-leaved Triggerplant)			
650. 651. 652. 653. 654. 655.	25831 30276 7709 7710 7716 11808 7749	Stylidium araeophyllum (Stilt Walker) Stylidium bicolor Stylidium crossocephalum (Posy Triggerplant) Stylidium cygnorum Stylidium diuroides (Donkey Triggerplant) Stylidium diuroides subsp. diuroides			







	Name ID	Species Name	Naturalised	Conservation Code	<sup>1</sup> Endemic To Query Area
659.	7766	Stylidium nonscandens		P3	
660.	7768	Stylidium obtusatum (Pinafore Triggerplant)			
661.	7773	Stylidium petiolare (Horn Triggerplant)			
662.	7774	Stylidium piliferum (Common Butterfly Triggerplant)			
663.	25837	Stylidium purpureum (Purple Fountain Triggerplant)			
664.	7785	Stylidium repens (Matted Triggerplant)			
665.	20521	Stylidium rigidulum			
666.	25806	Stylidium scariosum			
667.	7798	Stylidium schoenoides (Cow Kicks)			
668.		Stylidium sp.			
669.	33081	Stylidium sp. Moora (J.A. Wege 713)		P2	
670.	25836	Stylidium spiciforme (Spiciform Triggerplant)			
671.	20608	Stylidium stenosepalum			
672.		Stylobasium australe			
673.		Styphelia ciliosa			
674.		Synaphea spinulosa subsp. spinulosa			
675.		Tersonia cyathiflora (Button Creeper)			
676.		Tetratheca pilifera		P3	
677.		Thomasia triphylla			
678.		Thryptomene hyporhytis			
679.		Thryptomene mucronulata			
680.		Trachymene coerulea subsp. coerulea			
681.		Trachymene pilosa (Native Parsnip)			
682.		Triplorescence by proping (Mingred Stretcheunia)	Y		
683.		Tripterococcus prunonis (Winged Stackhousia)  Tripterococcus pp. Prachylobus (A.S. Goorge 14224)		D.	
684.		Tripterococcus sp. Brachylobus (A.S. George 14234)		P4	
685. 686.		Trithuria bibracteata  Trimalium lodifalium var. lodifalium			
687.		Trymalium ledifolium var. ledifolium  Urospermum picroides (False Hawkbit)	Υ		
688.		Ursinia anthemoides subsp. anthemoides	Y		
689.		Utricularia violacea (Violet Bladderwort)	1		
690.		Utricularia violatea (violet Bladderwort)  Utricularia volubilis (Twining Bladderwort)			
691.		Velleia trinervis			
692.		Vellereophyton dealbatum (White Cudweed)	Υ		
693.		Verbesina encelioides	Y		
694.		Verreauxia reinwardtii (Common Verreauxia)	•		
695.		Verticordia acerosa var. preissii			
696.		Verticordia blepharophylla			
697.		Verticordia chrysanthella			
698.	12411	Verticordia densiflora var. cespitosa			
699.	15432	Verticordia densiflora var. densiflora			
700.	6077	Verticordia drummondii (Drummond's Featherflower)			
701.	6083	Verticordia grandis (Scarlet Featherflower)			
702.	15433	Verticordia huegelii var. huegelii			
703.	12430	Verticordia huegelii var. stylosa			
704.	12437	Verticordia laciniata			
705.	14714	Verticordia lindleyi subsp. lindleyi		P4	
706.	6101	Verticordia nitens (Morrison Featherflower, Kodjeningara)			
707.	10822	Verticordia nobilis			
708.		Verticordia ovalifolia			
709.		Verticordia paludosa		P4	
710.		Verticordia pennigera			
711.		Verticordia plumosa var. brachyphylla			
712.		Wahlenbergia capensis (Cape Bluebell)	Υ		
713.	6289	Xanthosia huegelii			
Fish					
714.		Afurcagobius suppositus			
715.		Atherinosoma elongata			
716.		Bostockia porosa			
717.	34028	Galaxias occidentalis (Western Minnow)			
718.		Gnathophis longicaudatus			
719.		Plectorhinchus flavomaculatus			
720.		Pseudogobius olorum			
721.		Tandanus bostocki			
Fungus		Amanita ochroterrea			
722.					
722. 723.		Amanita xanthocephala			
722.					







Conservation Code <sup>1</sup>Endemic To Query Area Name ID Species Name Naturalised 726. 38808 Limacella pitereka 727. Phytophthora cinnamomi Gymnosperm 36600 Callitris pyramidalis (Swamp Cypress) 728 729. 18119 Macrozamia fraseri Invertebrate 730 Acariformes sp. 731. Acercella falcipes 732 Aname mainae 733. Araneus cyphoxis 734 Austracantha minax Caenidae sp. 735. 736. Calamoecia tasmanica subattenuata 737. Ceinidae sp. 738. Ceratopogonidae sp. 739. Cercophonius granulosus 740 Cherax quinquecarinatus 741. Chironominae sp. 742. Corduliidae sp 743. Corixidae sp. 744 Daphnia sp. 745. Dytiscidae sp. 746 Ecnomidae sp. 747. Gomphidae sp. 748 Hydraenidae sp. 749. Hydrodroma australis 750. Hydrophilidae sp. 751. Hydropsychidae sp. 752. 33977 Hylaeus globuliferus (woolybush bee) РЗ 753. Lampona cylindrata 754. 33982 Leioproctus contrarius (a short-tongued bee) РЗ 755. Leptoceridae sp. Libellulidae sp. 756 757. Lycosa godeffroyi Maratus pavonis 758 759. Oligochaeta sp. Orthocladiinae sp. 760 761. Palaemonidae sp. 762 Parastacidae sp. 763. Protochelifer cavernarum 764. Raveniella cirrata Richardsonianidae sp. 765. 766 Simuliidae sp. 33992 Synemon gratiosa (Graceful Sunmoth) 767. Tabanidae sp. 768. Tanypodinae sp. 769 770. Tipulidae sp. 771. Urodacus hartmeyeri 772. Veliidae sp. 773. Venator koyuga 34113 Westralunio carteri (Carter's Freshwater Mussel) 774. т Mammal 775. 24186 Chalinolobus gouldii (Gould's Wattled Bat) 776. 24092 Dasyurus geoffroii (Chuditch, Western Quoll) 24215 Hydromys chrysogaster (Water-rat, Rakali) 777. P4 24132 Macropus fuliginosus (Western Grey Kangaroo) 778 24168 Macrotis lagotis (Bilby, Dalgyte, Ninu) 779 780. 24223 Mus musculus (House Mouse) 781. 48022 Notamacropus irma (Western Brush Wallaby) 24194 Nyctophilus geoffroyi (Lesser Long-eared Bat) 782 783. 24230 Pseudomys albocinereus (Ash-grey Mouse) 24245 Rattus rattus (Black Rat) 784 785. 24207 Tachyglossus aculeatus (Short-beaked Echidna) 786 24206 Vespadelus regulus (Southern Forest Bat) Monocotyledon 1205 Acanthocarpus canaliculatus 787. 788. 1056 Alexgeorgea nitens 789 20755 Alstroemeria psittacina NatureMap is a collaborative project of the Department of Biodiversity, Conservation and Attractions and the Western Australian Museum







N	lame ID	Species Name	Natural	ised Co	nservation Code	<sup>1</sup> Endemic To Qι Area
790.		Amphipogon strictus (Greybeard Grass)				
791.		Amphipogon turbinatus				
792.		Anarthria humilis				
793. 794.		Anigozanthos humilis (Catspaw)			P4	
794. 795.		Anigozanthos humilis subsp. chrysanthus (Golden Catspaw)			P4	
795. 796.		Anigozanthos humilis subsp. humilis Anigozanthos manglesii (Mangles Kangaroo Paw, Kurulbrang)				
797.		Anigozanthos mangiesii (wangies rangaroo raw, ranabang)  Anigozanthos pulcherrimus (Yellow Kangaroo Paw)				
798.		Anigozanthos viridis subsp. Cataby (S.D. Hopper 1786)				
799.		Anigozanthos viridis subsp. cataby (S.D. Hopper 1760)  Anigozanthos viridis subsp. terraspectans (Dwarf Green Kangaroo Paw)			Т	
800.		Arnocrinum preissii			•	
801.		Asparagus officinalis (Asparagus)	Υ			
802.		Austrostipa campylachne				
803.		Austrostipa elegantissima				
804.		Austrostipa flavescens				
805.		Austrostipa hemipogon				
806.		Austrostipa macalpinei				
807.		Baumea arthrophylla				
808.		Baumea articulata (Jointed Rush)				
809.	745	Baumea preissii				
810.		Blancoa canescens (Winter Bell)				
811.		Bolboschoenus caldwellii (Marsh Club-rush)				
812.		Borya scirpoidea				
813.		Brachypodium distachyon (False Brome)	Υ			
814.	249	Bromus diandrus (Great Brome)	Υ			
815.	1383	Burchardia bairdiae				
816.	12770	Burchardia congesta				
817.	1385	Burchardia multiflora (Dwarf Burchardia)				
818.	29439	Caesia sp. Wongan (K.F. Kenneally 8820)				
819.	15348	Caladenia flava subsp. flava				
820.	15502	Caladenia footeana				
821.	1599	Caladenia latifolia (Pink Fairy Orchid)				
822.	15358	Caladenia longicauda subsp. albella				
823.	15360	Caladenia longicauda subsp. borealis				
824.	15363	Caladenia longicauda subsp. eminens				
825.	17760	Caladenia nobilis				
826.	13862	Caladenia speciosa			P4	
827.	19309	Calectasia narragara				
828.	753	Carex appressa (Tall Sedge)				
829.	760	Caustis dioica				
830.	1121	Centrolepis aristata (Pointed Centrolepis)				
831.	1129	Centrolepis glabra (Smooth Centrolepis)				
832.	11878	Chamaescilla corymbosa var. paradoxa				
833.	8788	Chamaescilla versicolor				
834.	17833	Chordifex microcodon				
835.	17706	Chordifex sinuosus				
836.	1418	Conostylis aculeata (Prickly Conostylis)				
837.	11826	Conostylis aculeata subsp. aculeata				
838.		Conostylis aculeata subsp. bromelioides				
839.		Conostylis angustifolia				
840.		Conostylis aurea (Golden Conostylis)				
841.		Conostylis bracteata			P3	
842.		Conostylis candicans subsp. candicans				
843.		Conostylis juncea				
844.	1437	Conostylis latens				
845.	11388	Conostylis pauciflora subsp. euryrhipis			P4	
846.	1446	Conostylis prolifera (Mat Cottonheads)				
847.		Conostylis seminuda				
848.		Conostylis teretifolia subsp. planescens				
849.		Conostylis teretifolia subsp. teretifolia				
850.		Conostylis teretiuscula				
851.		Corynotheca micrantha (Sand Lily)				
852.		Corynotheca micrantha var. acanthoclada				
853.		Corynotheca micrantha var. elongata				
854.		Corynotheca micrantha var. micrantha				
855.		Cyathochaeta avenacea				
856.		Cycnogeton huegelii				
857.		Cynodon dactylon (Couch)	Y			
858.	783	Cyperus congestus (Dense Flat-sedge)	Y			
859.		Cyperus gymnocaulos (Spiny Flat-sedge)				







	Name ID	Species Name	Naturalised	Conservation Code	<sup>1</sup> Endemic To Qu Area
860.	10916	Cyrtostylis huegelii			
861.	17663	Desmocladus asper			
862.	16593	Desmocladus biformis		P3	
863.	16595	Desmocladus flexuosus			
864.	46362	Desmocladus lateriflorus			
865.	17662	Desmocladus lateriticus			
866.	16455	Desmocladus virgatus			
867.		Dianella revoluta var. divaricata			
868.		Dioscorea hastifolia (Warrine, Wararn)			
869.		Diuris laxiflora (Bee Orchid)			
870.		Diuris longifolia (Common Donkey Orchid)			
871.		Diuris segregata			
872.		Diuris setacea (Bristly Donkey Orchid)			
873.		Diuris tinkeri			
874.	1639	Drakaea elastica (Glossy-leaved Hammer Orchid)		Т	
875.	1640	Drakaea glyptodon (King-in-his-carriage)			
876.	1066	Ecdeiocolea monostachya			
877.	347	Ehrharta calycina (Perennial Veldt Grass)	Υ		
878.	351	Ehrharta villosa (Pyp Grass)	Υ		
879.	822	Eleocharis acuta (Common Spikerush)			
880.		Elythranthera emarginata (Pink Enamel Orchid)			
881.		Epiblema grandiflorum (Babe-in-a-cradle)			
882.		Eriochilus scaber subsp. scaber			
883.		Eriochilus tenuis			
884.		Georgeantha hexandra			
885.		Glyceria declinata	Υ		
886.	1465	Haemodorum discolor			
887.	1468	Haemodorum laxum			
888.	1469	Haemodorum loratum		P3	
889.	1470	Haemodorum paniculatum (Mardja)			
890.	1472	Haemodorum simplex			
891.	1475	Haemodorum spicatum (Mardja)			
892.		Haemodorum venosum			
893.		Hemarthria uncinata (Matgrass)			
894.		Hensmania stoniella		P3	
895.		Hensmania turbinata		гэ	
			V		
896.		Hyparrhenia hirta (Tambookie Grass)	Υ		
897.		Hypolaena exsulca			
898.		Isolepis hystrix	Υ		
899.		Isolepis marginata (Coarse Club-rush)			
900.	19632	Johnsonia pubescens subsp. pubescens			
901.	1179	Juncus caespiticius (Grassy Rush)			
902.	11922	Juncus kraussii subsp. australiensis			
903.	1188	Juncus pallidus (Pale Rush)			
904.	1195	Juncus subsecundus (Finger Rush)			
905.		Lachnagrostis filiformis			
906.		Laxmannia ramosa subsp. ramosa			
907.		Laxmannia sessiliflora (Nodding Lily)			
908.		Laxmannia sessiliflora subsp. australis			
909.		Laxmannia sessiliflora subsp. sessiliflora			
910.		Laxmannia squarrosa			
911.		Lepidobolus preissianus			
912.	18074	Lepidobolus preissianus subsp. preissianus			
913.	937	Lepidosperma longitudinale (Pithy Sword-sedge)			
914.	942	Lepidosperma rostratum		Т	
915.	944	Lepidosperma scabrum			
916.	1653	Leporella fimbriata (Hare Orchid)			
917.		Leptocarpus canus (Hoary Twine-rush)			
918.		Leptocarpus scariosus			
919.		Leptoceras menziesii			
920.		Lepyrodia muirii			
921.		Lomandra caespitosa (Tufted Mat Rush)			
922.		Lomandra hermaphrodita			
923.		Lomandra micrantha subsp. micrantha			
		Lomandra preissii			
924.	1246	Lomandra suaveolens			
925.					
		Lyginia barbata			
925.	1097	Lyginia barbata Mesomelaena pseudostygia			
925. 926.	1097 955				







	Name ID	Species Name	Naturalised	Conservation Code	<sup>1</sup> Endemic To Query Area
930.	492	Neurachne alopecuroidea (Foxtail Mulga Grass)			
931.	11749	Orthrosanthus laxus var. laxus (Morning Iris)			
932.	13867	Paracaleana dixonii		T	
933.	1667	Paracaleana nigrita (Flying Duck Orchid)			
934.	30472	Patersonia occidentalis var. occidentalis			
935.	551	Phalaris minor (Lesser Canary Grass)	Υ		
936.	20460	Pheladenia deformis			
937.	1478	Phlebocarya ciliata			
938.		Phlebocarya filifolia			
939.		Phlebocarya pilosissima subsp. pilosissima		P3	
940.		Poa drummondiana (Knotted Poa)			
941.		Poa poiformis (Coastal Poa)			
942.		Polypogon monspeliensis (Annual Beardgrass)	Y		
943.		Potamogeton drummondii			
944.		Prasophyllum fimbria (Fringed Leek Orchid)			
945.		Prasophyllum macrostachyum (Laughing Leek Orchid)			
946.		Prasophyllum parvifolium (Autumn Leek Orchid)			
947.		Pterostylis ectypha  Remark tis artificials to			
948.		Pterostylis orbiculata			
949.		Pterostylis sanguinea			
950.		Rytidosperma acerosum			
951. 952.		Rytidosperma caespitosum Rytidosperma occidentale			
952.					
953. 954.		Schoenoplectus tabernaemontani Schoenus brevisetis			
954. 955.		Schoenus caespititius			
956.		Schoenus curvifolius			
957.		Schoenus efoliatus			
958.		Schoenus griffinianus		P4	
959.		Schoenus latitans		F4	
960.		Schoenus natans (Floating Bog-rush)		P4	
961.		Schoenus pedicellatus		F4	
962.		Schoenus pleiostemoneus			
963.		Schoenus tenellus			
964.		Sowerbaea laxiflora (Purple Tassels)			
965.		Stypandra glauca (Blind Grass)			
966.		Thelymitra campanulata (Shirt Orchid)			
967.		Thysanotus arbuscula			
968.		Thysanotus arenarius			
969.		Thysanotus manglesianus (Fringed Lily)			
970.		Thysanotus multiflorus (Many-flowered Fringe Lily)			
971.	1343	Thysanotus patersonii			
972.	1353	Thysanotus spiniger			
973.	1357	Thysanotus thyrsoideus			
974.	1358	Thysanotus triandrus			
975.	1481	Tribonanthes australis (Southern Tiurndin)			
976.	1485	Tribonanthes violacea (Violet Tiurndin)			
977.	1361	Tricoryne elatior (Yellow Autumn Lily)			
978.	29481	Tricoryne sp. Eneabba (E.A. Griffin 1200)			
979.	151	Triglochin striata			
980.	152	Triglochin trichophora			
981.	12072	Wurmbea dioica subsp. alba			
982.		Xanthorrhoea sp.			
983.	1049	Zantedeschia aethiopica (Arum Lily)	Υ		
Pteridophy	te (Fern)				
984.	10 (1 0111)	Cheilanthes sp.			
985.	5/	Cyclosorus interruptus			
	04	System in the first of the firs			
Reptile					
986.	42368	Acritoscincus trilineatus (Western Three-lined Skink)			
987.		Aprasia repens (Sand-plain Worm-lizard)			
988.		Brachyurophis fasciolatus subsp. fasciolatus (Narrow-banded Shovel-nosed Snake)			
989.		Brachyurophis semifasciatus (Southern Shovel-nosed Snake)			
990.	30893	Cryptoblepharus buchananii			
991.		Ctenophorus adelaidensis (Southern Heath Dragon, Western Heath Dragon)			
992.		Ctenotus fallens			
993.		Cyclodomorphus celatus (Western Slender Blue-tongue)			
994.		Demansia psammophis subsp. reticulata (Yellow-faced Whipsnake)			
995.		Echiopsis curta (Bardick)			
996.	25100	Egernia napoleonis	£13		
atureMan is a collabor	rative project of t	the Department of Biodiversity, Conservation and Attractions and the Western Australian Museum.	Department Conservati	t of Biodiversity, ion and Attractions	WESTERN







ı	Name ID	Species Name	Naturalised	Conservation Code	<sup>1</sup> Endemic To Query Area
997.	25119	Hemiergis quadrilineata			
998.	25133	Lerista elegans			
999.	25165	Lerista praepedita			
1000.	25005	Lialis burtonis			
1001.	42414	Lucasium alboguttatum			
1002.	25184	Menetia greyii			
1003.	25240	Morelia spilota subsp. imbricata (Carpet Python)			
1004.	25192	Morethia obscura			
1005.	25255	Parasuta nigriceps			
1006.	24907	Pogona minor subsp. minor (Dwarf Bearded Dragon)			
1007.	25261	Pseudechis australis (Mulga Snake)			
1008.	25259	Pseudonaja affinis subsp. affinis (Dugite)			
1009.	25008	Pygopus lepidopodus (Common Scaly Foot)			
1010.	24942	Strophurus spinigerus subsp. spinigerus			
1011.	25207	Tiliqua rugosa subsp. rugosa			
1012.	25218	Varanus gouldii (Bungarra or Sand Monitor)			
Slime Mould					
1013.	38969	Arcyria minuta			
1014.	39097	Trichia decipiens			

Conservation Codes

7 - Rare or likely to become extinct
X - Presumed extinct
IA - Protected under international agreement
S - Other specially protected fauna
1 - Priority 1
2 - Priority 2
3 - Priority 3
4 - Priority 4
5 - Priority 5


<sup>1</sup> For NatureMap's purposes, species flagged as endemic are those whose records are wholely contained within the search area. Note that only those records complying with the search criterion are included in the calculation. For example, if you limit records to those from a specific datasource, only records from that datasource are used to determine if a species is restricted to the query area.







#### **APPENDIX B - EPBC PROTECTED MATTERS SEARCH REPORT**



# **EPBC Act Protected Matters Report**

This report provides general guidance on matters of national environmental significance and other matters protected by the EPBC Act in the area you have selected.

Information on the coverage of this report and qualifications on data supporting this report are contained in the caveat at the end of the report.

Information is available about <u>Environment Assessments</u> and the EPBC Act including significance guidelines, forms and application process details.

Report created: 20/09/21 15:23:08

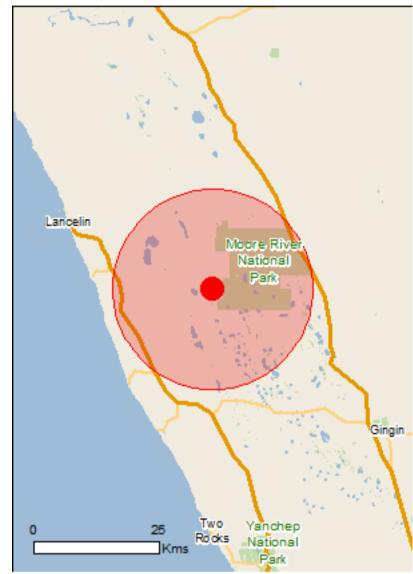
**Summary** 

**Details** 

Matters of NES
Other Matters Protected by the EPBC Act
Extra Information

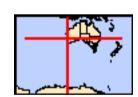
Caveat

<u>Acknowledgements</u>



This map may contain data which are ©Commonwealth of Australia (Geoscience Australia), ©PSMA 2015

Coordinates
Buffer: 20.0Km



### **Summary**

### Matters of National Environmental Significance

This part of the report summarises the matters of national environmental significance that may occur in, or may relate to, the area you nominated. Further information is available in the detail part of the report, which can be accessed by scrolling or following the links below. If you are proposing to undertake an activity that may have a significant impact on one or more matters of national environmental significance then you should consider the <u>Administrative Guidelines on Significance</u>.

World Heritage Properties:	None
National Heritage Places:	None
Wetlands of International Importance:	None
Great Barrier Reef Marine Park:	None
Commonwealth Marine Area:	None
Listed Threatened Ecological Communities:	4
Listed Threatened Species:	29
Listed Migratory Species:	12

### Other Matters Protected by the EPBC Act

This part of the report summarises other matters protected under the Act that may relate to the area you nominated. Approval may be required for a proposed activity that significantly affects the environment on Commonwealth land, when the action is outside the Commonwealth land, or the environment anywhere when the action is taken on Commonwealth land. Approval may also be required for the Commonwealth or Commonwealth agencies proposing to take an action that is likely to have a significant impact on the environment anywhere.

The EPBC Act protects the environment on Commonwealth land, the environment from the actions taken on Commonwealth land, and the environment from actions taken by Commonwealth agencies. As heritage values of a place are part of the 'environment', these aspects of the EPBC Act protect the Commonwealth Heritage values of a Commonwealth Heritage place. Information on the new heritage laws can be found at http://www.environment.gov.au/heritage

A <u>permit</u> may be required for activities in or on a Commonwealth area that may affect a member of a listed threatened species or ecological community, a member of a listed migratory species, whales and other cetaceans, or a member of a listed marine species.

Commonwealth Land:	None
Commonwealth Heritage Places:	None
Listed Marine Species:	18
Whales and Other Cetaceans:	None
Critical Habitats:	None
Commonwealth Reserves Terrestrial:	None
Australian Marine Parks:	None

#### **Extra Information**

This part of the report provides information that may also be relevant to the area you have nominated.

State and Territory Reserves:	8
Regional Forest Agreements:	None
Invasive Species:	22
Nationally Important Wetlands:	1
Key Ecological Features (Marine)	None

# **Details**

## Matters of National Environmental Significance

Listed Threatened Ecological Communities

		<u>[ 1.0000arou milonination ]</u>		
For threatened ecological communities where the distribution is well known, maps are derived from recovery plans, State vegetation maps, remote sensing imagery and other sources. Where threatened ecological community distributions are less well known, existing vegetation maps and point location data are used to produce indicative distribution maps.				
Name	Status	Type of Presence		
Banksia Woodlands of the Swan Coastal Plain	Endangered	Community likely to occur		
ecological community Clay Pans of the Swan Coastal Plain	Critically Endangered	within area Community likely to occur		
Shrublands and Woodlands on Muchea Limestone of the Swan Coastal Plain	Endangered	within area Community known to occur within area		
Tuart (Eucalyptus gomphocephala) Woodlands and Forests of the Swan Coastal Plain ecological	Critically Endangered	Community likely to occur within area		
<u>community</u>				
Listed Threatened Species		[ Resource Information ]		
Name	Status	Type of Presence		
Birds				
Calidris canutus				
Red Knot, Knot [855]	Endangered	Species or species habitat may occur within area		
Calidris ferruginea				
Curlew Sandpiper [856]	Critically Endangered	Species or species habitat may occur within area		
Calyptorhynchus latirostris Carnaby's Cockatoo, Short-billed Black-Cockatoo [59523]	Endangered	Breeding known to occur within area		
Leipoa ocellata Malleefowl [934]	Vulnerable	Species or species habitat likely to occur within area		
<u>Limosa lapponica menzbieri</u> Northern Siberian Bar-tailed Godwit, Russkoye Bar- tailed Godwit [86432]	Critically Endangered	Species or species habitat may occur within area		
Numenius madagascariensis Eastern Curlew, Far Eastern Curlew [847]	Critically Endangered	Species or species habitat may occur within area		
Rostratula australis Australian Painted Snipe [77037]	Endangered	Species or species habitat likely to occur within area		
Sternula nereis nereis Australian Fairy Tern [82950]	Vulnerable	Species or species habitat may occur within area		
Fish Nannatherina balstoni Balston's Pygmy Perch [66698]	Vulnerable	Species or species habitat likely to occur within area		

[Resource Information]

Name	Status	Type of Presence
Mammals		
Dasyurus geoffroii Chuditch, Western Quoll [330]	Vulnerable	Species or species habitat known to occur within area
Parantechinus apicalis Dibbler [313]	Endangered	Species or species habitat may occur within area
		,
Other		
Westralunio carteri Carter's Freshwater Mussel, Freshwater Mussel [86266]	Vulnerable	Species or species habitat known to occur within area
Plants		
Andersonia gracilis Slender Andersonia [14470]	Endangered	Species or species habitat likely to occur within area
Anigozanthos viridis subsp. terraspectans  Dwarf Green Kangaroo Paw [3435]	Vulnerable	Species or species habitat known to occur within area
Asterolasia nivea Bindoon Starbush [8225]	Vulnerable	Species or species habitat likely to occur within area
Caladenia huegelii King Spider-orchid, Grand Spider-orchid, Rusty Spider-orchid [7309]	Endangered	Species or species habitat may occur within area
Chamelaucium sp. Gingin (N.G.Marchant 6) Gingin Wax [88881]	Endangered	Species or species habitat may occur within area
Chorizema varium Limestone Pea [16981]	Endangered	Species or species habitat may occur within area
Diuris micrantha  Dwarf Bee-orchid [55082]	Vulnerable	Species or species habitat may occur within area
Drakaea elastica Glossy-leafed Hammer Orchid, Glossy-leaved Hammer Orchid, Warty Hammer Orchid [16753]	Endangered	Species or species habitat known to occur within area
Eleocharis keigheryi Keighery's Eleocharis [64893]	Vulnerable	Species or species habitat may occur within area
Eucalyptus argutifolia Yanchep Mallee, Wabling Hill Mallee [24263]	Vulnerable	Species or species habitat known to occur within area
Grevillea curviloba subsp. incurva Narrow curved-leaf Grevillea [64909]	Endangered	Species or species habitat likely to occur within area
Lepidosperma rostratum  Beaked Lepidosperma [14152]	Endangered	Species or species habitat known to occur within area
Paracaleana dixonii Sandplain Duck Orchid [86882]	Endangered	Species or species habitat known to occur within area
Ptychosema pusillum  Dwarf Pea [11268]	Vulnerable	Species or species habitat may occur within area
Thelymitra dedmaniarum Cinnamon Sun Orchid [65105]	Endangered	Species or species

Name	Status	Type of Presence
Thelymitra stellata		habitat may occur within area
Star Sun-orchid [7060]	Endangered	Species or species habitat may occur within area
Reptiles		
Pseudemydura umbrina		
Western Swamp Tortoise [1760]	Critically Endangered	Translocated population known to occur within area
Listed Migratory Species  * Species is listed under a different scientific name or	n the FPBC Act - Threatene	[ Resource Information ]
Name	Threatened	Type of Presence
Migratory Marine Birds		, y p o o o o o o o o o o o o o o o o o o
Apus pacificus  Factoria de Occido 10701		On a size an an a size babitat
Fork-tailed Swift [678]		Species or species habitat likely to occur within area
Sterna dougallii		
Roseate Tern [817]		Foraging, feeding or related behaviour likely to occur within area
Migratory Terrestrial Species		
Motacilla cinerea Grey Wagtail [642]		Species or species habitat
		may occur within area
Migratory Wetlands Species		
Actitis hypoleucos		
Common Sandpiper [59309]		Species or species habitat known to occur within area
Calidris acuminata		
Sharp-tailed Sandpiper [874]		Species or species habitat may occur within area
Calidris canutus		
Red Knot, Knot [855]	Endangered	Species or species habitat may occur within area
Calidris ferruginea		
Curlew Sandpiper [856]	Critically Endangered	Species or species habitat may occur within area
Calidris melanotos		
Pectoral Sandpiper [858]		Species or species habitat may occur within area
Limosa lapponica  Der teiled Codwit [844]		Charles ar angeles habitat
Bar-tailed Godwit [844]		Species or species habitat may occur within area
Numenius madagascariensis		
Eastern Curlew, Far Eastern Curlew [847]	Critically Endangered	Species or species habitat may occur within area
Pandion haliaetus		
Osprey [952]		Species or species habitat likely to occur within area
Tringa nebularia Common Greenshank Greenshank [832]		Species or species babitat
Common Greenshank, Greenshank [832]		Species or species habitat likely to occur within area

# Other Matters Protected by the EPBC Act

other matterer retected by the Er Be 7 tet		
Listed Marine Species		[ Resource Information ]
* Species is listed under a different scientific name on t	the EPBC Act - Threatened	d Species list.
Name	Threatened	Type of Presence
Birds		,,,,,,,,,,,,,,,,,,,,,,,,,,,,,,,,,,,,,,,
Actitis hypoleucos		
Common Sandpiper [59309]		Species or species habitat
comment canapiper [cocce]		known to occur within area
Apus pacificus		
Fork-tailed Swift [678]		Species or species habitat
		likely to occur within area
		•
<u>Ardea ibis</u>		
Cattle Egret [59542]		Species or species habitat
		may occur within area
<u>Calidris acuminata</u>		
Sharp-tailed Sandpiper [874]		Species or species habitat
		may occur within area
Colidria constitue		
Calidris canutus  Dad Knot Knot [055]	Finds a sound	Consider an america habitat
Red Knot, Knot [855]	Endangered	Species or species habitat
		may occur within area
Calidris ferruginea		
	Critically Endangered	Species or species habitat
Curlew Sandpiper [856]	Critically Endangered	Species or species habitat
		may occur within area
Calidris melanotos		
Pectoral Sandpiper [858]		Species or species habitat
		may occur within area
		may occur within area
Chrysococcyx osculans		
Black-eared Cuckoo [705]		Species or species habitat
		likely to occur within area
		,
Haliaeetus leucogaster		
White-bellied Sea-Eagle [943]		Species or species habitat
		likely to occur within area
<u>Limosa lapponica</u>		
Bar-tailed Godwit [844]		Species or species habitat
		may occur within area
NA		
Merops ornatus		
Rainbow Bee-eater [670]		Species or species habitat
		may occur within area
Motacilla cinerea		
		Species or appoint habitat
Grey Wagtail [642]		Species or species habitat may occur within area
		may occur within area
Numenius madagascariensis		
Eastern Curlew, Far Eastern Curlew [847]	Critically Endangered	Species or species habitat
Eastern Ganew, Far Eastern Ganew [647]	Childany Endangered	may occur within area
		may coodi within area
Pandion haliaetus		
Osprey [952]		Species or species habitat
35p. 5y [352]		likely to occur within area
		- y
Rostratula benghalensis (sensu lato)		
Painted Snipe [889]	Endangered*	Species or species habitat
	<u> </u>	likely to occur within area
Sterna dougallii		
Roseate Tern [817]		Foraging, feeding or related
		behaviour likely

Name	Threatened	Type of Presence
This again with giantlin		to occur within area
Thinornis rubricollis		
Hooded Plover [59510]		Species or species habitat may occur within area
Tringa nebularia		
Common Greenshank, Greenshank [832]		Species or species habitat likely to occur within area

### **Extra Information**

Felis catus

Cat, House Cat, Domestic Cat [19]

State and Territory Reserves	[Resource Information]
Name	State
Gingin Stock Route	WA
Moore River	WA
Moore River	WA
Nabaroo	WA
Namming	WA
Sand Spring Well	WA
South Mimegarra	WA
Unnamed WA21164	WA

### Invasive Species [Resource Information]

Weeds reported here are the 20 species of national significance (WoNS), along with other introduced plants that are considered by the States and Territories to pose a particularly significant threat to biodiversity. The following feral animals are reported: Goat, Red Fox, Cat, Rabbit, Pig, Water Buffalo and Cane Toad. Maps from Landscape Health Project, National Land and Water Resouces Audit, 2001.

	·	
Name	Status	Type of Presence
Birds		
Anas platyrhynchos		
Mallard [974]		Species or species habitat likely to occur within area
Columba livia		
Rock Pigeon, Rock Dove, Domestic Pigeon [803]		Species or species habitat likely to occur within area
Streptopelia chinensis		
Spotted Turtle-Dove [780]		Species or species habitat likely to occur within area
Streptopelia senegalensis		
Laughing Turtle-dove, Laughing Dove [781]		Species or species habitat likely to occur within area
Sturnus vulgaris		
Common Starling [389]		Species or species habitat likely to occur within area
Mammals		
Canis lupus familiaris		
Domestic Dog [82654]		Species or species habitat likely to occur within area

Species or species habitat likely to occur within area

Name	Status	Type of Presence
Mus musculus		
House Mouse [120]		Species or species habitat likely to occur within area
Oryctolagus cuniculus		
Rabbit, European Rabbit [128]		Species or species habitat likely to occur within area
Rattus rattus		
Black Rat, Ship Rat [84]		Species or species habitat likely to occur within area
Sus scrofa		
Pig [6]		Species or species habitat likely to occur within area
Vulpes vulpes		
Red Fox, Fox [18]		Species or species habitat likely to occur within area
Plants		
Asparagus asparagoides  Pridel Creeper Pridel Veil Creeper Smiley Floriet's		Chasian ar annasian bab'ilai
Bridal Creeper, Bridal Veil Creeper, Smilax, Florist's Smilax, Smilax Asparagus [22473]		Species or species habitat likely to occur within area
Brachiaria mutica		
Para Grass [5879]		Species or species habitat may occur within area
Cenchrus ciliaris		
Buffel-grass, Black Buffel-grass [20213]		Species or species habitat may occur within area
Chrysanthemoides monilifera		
Bitou Bush, Boneseed [18983]		Species or species habitat may occur within area
Genista sp. X Genista monspessulana		
Broom [67538]		Species or species habitat may occur within area
Lycium ferocissimum		
African Boxthorn, Boxthorn [19235]		Species or species habitat likely to occur within area
Olea europaea		
Olive, Common Olive [9160]		Species or species habitat may occur within area
Pinus radiata		
Radiata Pine Monterey Pine, Insignis Pine, Wilding Pine [20780]		Species or species habitat may occur within area
Rubus fruticosus aggregate		
Blackberry, European Blackberry [68406]		Species or species habitat likely to occur within area
Tamarix aphylla		
Athel Pine, Athel Tree, Tamarisk, Athel Tamarisk, Athel Tamarix, Desert Tamarisk, Flowering Cypress, Salt Cedar [16018]		Species or species habitat likely to occur within area
Nationally Important Wetlands		[ Resource Information ]
Name		State
Karakin Lakes		WA

#### Caveat

The information presented in this report has been provided by a range of data sources as acknowledged at the end of the report.

This report is designed to assist in identifying the locations of places which may be relevant in determining obligations under the Environment Protection and Biodiversity Conservation Act 1999. It holds mapped locations of World and National Heritage properties, Wetlands of International and National Importance, Commonwealth and State/Territory reserves, listed threatened, migratory and marine species and listed threatened ecological communities. Mapping of Commonwealth land is not complete at this stage. Maps have been collated from a range of sources at various resolutions.

Not all species listed under the EPBC Act have been mapped (see below) and therefore a report is a general guide only. Where available data supports mapping, the type of presence that can be determined from the data is indicated in general terms. People using this information in making a referral may need to consider the gualifications below and may need to seek and consider other information sources.

For threatened ecological communities where the distribution is well known, maps are derived from recovery plans, State vegetation maps, remote sensing imagery and other sources. Where threatened ecological community distributions are less well known, existing vegetation maps and point location data are used to produce indicative distribution maps.

Threatened, migratory and marine species distributions have been derived through a variety of methods. Where distributions are well known and if time permits, maps are derived using either thematic spatial data (i.e. vegetation, soils, geology, elevation, aspect, terrain, etc) together with point locations and described habitat; or environmental modelling (MAXENT or BIOCLIM habitat modelling) using point locations and environmental data layers.

Where very little information is available for species or large number of maps are required in a short time-frame, maps are derived either from 0.04 or 0.02 decimal degree cells; by an automated process using polygon capture techniques (static two kilometre grid cells, alpha-hull and convex hull); or captured manually or by using topographic features (national park boundaries, islands, etc). In the early stages of the distribution mapping process (1999-early 2000s) distributions were defined by degree blocks, 100K or 250K map sheets to rapidly create distribution maps. More reliable distribution mapping methods are used to update these distributions as time permits.

Only selected species covered by the following provisions of the EPBC Act have been mapped:

- migratory and
- marine

The following species and ecological communities have not been mapped and do not appear in reports produced from this database:

- threatened species listed as extinct or considered as vagrants
- some species and ecological communities that have only recently been listed
- some terrestrial species that overfly the Commonwealth marine area
- migratory species that are very widespread, vagrant, or only occur in small numbers

The following groups have been mapped, but may not cover the complete distribution of the species:

- non-threatened seabirds which have only been mapped for recorded breeding sites
- seals which have only been mapped for breeding sites near the Australian continent

Such breeding sites may be important for the protection of the Commonwealth Marine environment.

### Coordinates

-31.128 115.59159

# Acknowledgements

This database has been compiled from a range of data sources. The department acknowledges the following custodians who have contributed valuable data and advice:

- -Office of Environment and Heritage, New South Wales
- -Department of Environment and Primary Industries, Victoria
- -Department of Primary Industries, Parks, Water and Environment, Tasmania
- -Department of Environment, Water and Natural Resources, South Australia
- -Department of Land and Resource Management, Northern Territory
- -Department of Environmental and Heritage Protection, Queensland
- -Department of Parks and Wildlife, Western Australia
- -Environment and Planning Directorate, ACT
- -Birdlife Australia
- -Australian Bird and Bat Banding Scheme
- -Australian National Wildlife Collection
- -Natural history museums of Australia
- -Museum Victoria
- -Australian Museum
- -South Australian Museum
- -Queensland Museum
- -Online Zoological Collections of Australian Museums
- -Queensland Herbarium
- -National Herbarium of NSW
- -Royal Botanic Gardens and National Herbarium of Victoria
- -Tasmanian Herbarium
- -State Herbarium of South Australia
- -Northern Territory Herbarium
- -Western Australian Herbarium
- -Australian National Herbarium, Canberra
- -University of New England
- -Ocean Biogeographic Information System
- -Australian Government, Department of Defence
- Forestry Corporation, NSW
- -Geoscience Australia
- -CSIRO
- -Australian Tropical Herbarium, Cairns
- -eBird Australia
- -Australian Government Australian Antarctic Data Centre
- -Museum and Art Gallery of the Northern Territory
- -Australian Government National Environmental Science Program
- -Australian Institute of Marine Science
- -Reef Life Survey Australia
- -American Museum of Natural History
- -Queen Victoria Museum and Art Gallery, Inveresk, Tasmania
- -Tasmanian Museum and Art Gallery, Hobart, Tasmania
- -Other groups and individuals

The Department is extremely grateful to the many organisations and individuals who provided expert advice and information on numerous draft distributions.

Please feel free to provide feedback via the Contact Us page.



### **APPENDIX C – DBCA DESKTOP (PRE-SURVEY) SIGNIFICANT FLORA**

Species	Cons. Status		Description	Preferred Habitat	Likelihood of Occurrence	Source
	EPBC	WA				
Chorizema varium	EN	Т	Low, erect to spreading shrub growing to 0.3 m high with long, hairy branches. Produces flowers with yellow, orange and red parts in erect, dense clusters from September to October (possibly June).	Sandy soil. Coastal heath with limestone, hills and outcrops.	May occur - Suitable habitat. Previous specimen located approximately 17 km from survey area.	1, 2, 3
Drakaea elastica	EN	Т	Tuberous, perennial herb growing to 0.1-0.3 m high with a single bright green, glossy, prostrate heart-shaped leaf. Produces distinctive flower with red and green-yellow parts from October to November.	Bare patches of white or grey sandy soils. Low-lying situations adjoining winter-wet swamps.	<b>May occur</b> - Suitable habitat. Previous specimen located approximately 7 km from survey area.	1, 2, 3
Lepidosperma rostratum	EN	Т	Rhizomatous, tufted perennial grass-like sedge growing to 0.5 m high. Produces brown flowers in narrow, spike-like inflorescence and fruits in June to August.	Peaty sand, sand, clayey soils. Winter wet swamps.	May occur - Suitable habitat. Previous specimen located approximately 8 km from survey area.	1, 2, 3
Paracaleana dixonii	EN	Т	Tuberous perennial herb growing to 0.2 m high with single, linear leaf. Produces 1-2 distinct flower with green, brown and yellow parts from October to January.	Grey sand, sometimes with gravel. Flats and slopes.	May occur - Suitable habitat. Previous specimen located approximately 14 km from survey area.	1, 2, 3
Anigozanthos viridis subsp. terraspectans	VU	Т	Small, rhizomatous perennial herb growing to 0.2 m high. Produces paw like yellow-green flowers from August to December on 0.1-0.15 m stems. Distinguished from <i>A. v.</i> ssp. <i>virdis</i> by having shorter flowering stems and smaller, narrower flowers.	Grey-yellow sand, clay loam soils. Winter wet depressions and drainage lines.	<b>May occu</b> r - Suitable habitat. Previous specimen located approximately 15 km from survey area.	1, 2, 3
Eucalyptus argutifolia	VU	Т	Mallee with smooth grey to pale coppery bark growing to 2-4 m high. Produces white flowers from March to April.	Grey sand soil. Limestone outcrops, ridges and breakaways.	<b>Likely to occur</b> - Suitable habitat. Previous specimen located approximately 12 km from survey area.	1, 2, 3
Banksia mimica		Т	Prostrate, lignotuberous shrub growing to 0.15-0.4 m high with leaves growing up to 0.4 m long. Produces yellow-brown flowers from December to February.	White or grey sand, sandy loam soils over laterite. Slopes and flats.	May occur - Suitable habitat. Previous specimen located approximately 16 km from survey area.	1, 2
Darwinia acerosa		Т	Densly branched, spreading, compact shrub growing to 0.6 m high and 1 m wide with whitish branchlets and crowded leaves. Produces densely	Sandy clay and gravelly soils. Hills, outcrops and slopes associated with granite.	Unlikely to occur - Unsuitable habitat.	1, 2

BIOLOGICAL ASSESSMENT C1



Species	Cons. Status		Description	Preferred Habitat	Likelihood of Occurrence	Source
	ЕРВС	WA	- ·			
			clustered flower heads of yellowish-green and red colour from August to November.			
Darwinia carnea		Т	Spreading shrub, 0.2-0.45 m high. Produces green & red flowers, Oct to Dec.	Lateritic loam & gravel.	Unlikely to occur - Unsuitable habitat.	1, 2
Macarthuria keigheryi		Т	Small, erect shrub growing to 0.4 m high with bright yellow to green stems. Leaves mainly at the base of stems and on young growth. Produces flowers with white and green parts from September to December and February to March.	Open patches of white or grey sandy soil. Winter wet depressions, jarrah and banksia woodlands.	May occur - Suitable habitat. Previous specimen located approximately 13 km from survey area.	1, 2
Marianthus paralius		Т	Prostrate, scrambling to climbing, woody shrub with twining stems. Produces red flowers from September to November.	White sandy soil over limestone. Limestone ridges, coastal cliffs and limestone outcropping.	May occur - Suitable habitat. Previous specimen located approximately 19 km from survey area.	1
Babingtonia delicata		P1	No available information.	No available information.	<b>Unlikely to occur -</b> Insufficient information.	1
Baeckea sp. Limestone (N. Gibson & M.N. Lyons 1425)		P1	Compact shrub growing to 1.2 m high. Produces pink or pale pink to white flowers from September to December.	Grey, yellow sandy soil with limestone. Hills and outcrops.	May occur - Suitable habitat. Previous specimen located approximately 19 km from survey area.	1
Grevillea evanescens		P1	Erect, robust shrub growing to 3-4 m high. Produces red flowers from July to November.	Brown clayey loam, sandy loam soils. Winter wet depressions and drainage lines, swamps.	May occur - Suitable habitat. Previous specimen located approximately 5 km from survey area.	1, 2
Gyrostemon sp. Mogumber (T.J. Hawkeswood 250)		P1	No available information.	No available information.	Unlikely to occur - Insufficient information.	1, 2
Dampiera tephrea		P2	Erect perennial herb or shrub growing to 0.6 m high. Produces blue/purple flowers from August to October.	Sand, gravelly loam soils often over limestone. Flats, sloping breakaways, riverbanks.	May occur - Suitable habitat. Previous specimen located approximately 17 km from survey area.	1, 2
Eryngium pinnatifidum subsp. Umbraphilum (G.J. Keighery 13967)		P2	Tuberous, perennial herb growing to 0.5 m high. Produces blue or white flowers from October to November.	Sandy clay soil. Wetlands, winter wet flats.	May occur - Suitable habitat. Previous specimen located approximately 17 km from survey area.	1, 2
Goodenia xanthotricha		P2	Erect shrub growing to 0.9 m high. Produces blue flowers from November to March.	Sandy clay, sand. Hilltops, slopes and flats, sometimes with laterite rocks.	<b>Likely to occur</b> - Suitable habitat. Previous specimen located approximately 11 km from survey area.	1, 2

BIOLOGICAL ASSESSMENT C2



Species	Cons. Status		Description	Preferred Habitat	Likelihood of Occurrence	Source
	EPBC	WA				
Hakea oligoneura		P2	Densly branched shrub growing to 1.5-2 m high. Produces white flowers from August to September.	Grey-brown sandy soil with limestone. Ridges, limestone outcrops, slopes.	<b>Likely to occur</b> - Suitable habitat. Previous specimen located approximately 15 km from survey area.	1, 2
Haloragis aculeolata		P2	Slender erect perennial herb growing to 0.4 m high. Produces green flowers from September to December.	Sand, loam or clay soils, sometimes over limestone. Winter-wet areas, flats and slopes.	<b>May occur</b> - Suitable habitat. Previous specimen located approximately 18 km from survey area.	1
<i>Hypocalymma</i> sp. Cataby (G.J. Keighery 5151)		P2	Erect, spreading shrub, 0.5-1 m high, to 1 m wide. Produces white flowers, Aug.	Grey sand.	<b>May occur</b> - Suitable habitat. Previous specimen located approximately 9 km from survey area.	1, 2
Lepyrodia curvescens		P2	Dioecious, shortly creeping, tufted rhizomatous herb growing to 0.24-0.4 m high. Produces dark redpurple flowers from September to November.	Grey sandy loam, sand, clayey sand soils with laterite. Seasonally inundated swampland, low rises and slopes.	<b>May occur</b> - Suitable habitat. Previous specimen located approximately 18 km from survey area.	1
Leucopogon squarrosus subsp. trigynus		P2	Erect shrub growing to 0.7 m high. Produces white flowers from June to October.	Sandy soil. Low-lying flats and slopes.	<b>Likely to occur</b> - Suitable habitat. Previous specimen located approximately 9 km from survey area.	1, 2
Schoenus Ioliaceus		P2	Small, annual sedge growing to 0.06 m high.	Sandy soils. Winter-wet depressions.	<b>May occur</b> - Suitable habitat. Previous specimen located approximately 18 km from survey area.	1
Scholtzia laciniata		P2	No available information.	No available information.	Unlikely to occur - Insufficient information.	1
<i>Stylidium</i> sp. Moora (J.A. Wege 713)		P2	No available information.	No available information.	Unlikely to occur - Insufficient information.	1, 2
<i>Tetratheca hirsuta</i> subsp. <i>boonanarring</i>		P2	Thin multi stemmed spreading sub-shrub growing to 0.6 m high. Produces pink/lilac flowers from September to October.	Sandy soil with laterite. Hills, slopes and flats.	Unlikely to occur - Unsuitable habitat.	1
<i>Acacia drummondii</i> subsp. <i>affinis</i>		P3	Erect shrub growing between 0.3-1 m high. Produces golden-yellow flowers in long cylindrical heads from July to December.	Sandy loam soil. Laterite plateaus and hillsides.	Unlikely to occur - Unsuitable habitat.	1, 2
Allocasuarina grevilleoides		P3	Lignotuberous shrub growing to 0.15-0.4 m high. Dioecious, flowers from September to December.	Brown sandy loam soil with laterite gravel. Hilltops, outcrops, slopes and flats.	Unlikely to occur - Unsuitable habitat.	1, 2

BIOLOGICAL ASSESSMENT



Species	Cons Species Statu		Description	Preferred Habitat	Likelihood of Occurrence	Source
·	EPBC	WA				
Arnocrinum drummondii		P3	Rhizomatous, perennial, herb, 0.15-0.5 m high. Produces purple flowers, Sep to Dec.	White or yellow sand.	<b>May occur</b> - Suitable habitat. Previous specimen located approximately 19 km from survey area.	1
<i>Austrostipa</i> sp. Cairn Hill (M.E. Trudgen 21176)		P3	Erect, tufted perennial grass growing to 0.6 m high. Flowering unknown.	Yellow-brown sand, loam soils. Slopes and valley floors.	Unlikely to occur - Unsuitable habitat.	1
Babingtonia urbana		P3	Erect to sprawling shrub growing to 0.5 m high. Produces pink flowers from October to March.	Brown clay loam, sandy soils. Flats and winter wet depressions.	May occur - Suitable habitat. Previous specimen located approximately 16 km from survey area.	1, 2
Banksia dallanneyi subsp. pollosta		P3	Prostrate, sprawling, lignotuberous shrub growing to 0.3 m high. Produces flowers with brown, yellow and orange parts from August to September.	Grey, yellow sandy soil. Hilltops, slopes and flats.	<b>May occur</b> - Suitable habitat. Previous specimen located approximately 8 km from survey area.	1, 2
<i>Beyeria cinerea</i> subsp. <i>cinerea</i>		P3	Low spreading shrubs to 30cm, narrow lime green leaves with pale underside and tuberculate fruits.	Limestone ridges, slopes and hilltops, sand over limestone	Unlikely to occur - Unsuitable habitat.	1, 2
Conostylis bracteata		P3	Tufted, rhizomatous perennial grass like herb growing to 0.2-0.4 m high. Produces yellow flowers from August to November.	Sandy soil. Dunes, sometimes with limestone outcropping.	May occur - Suitable habitat. Previous specimen located approximately 13 km from survey area.	1, 2
Desmocladus biformis		P3	Rhizomatous, densely tufted perennial, herb (sedge-like), 0.1-0.2 m high. Flowers Sep to Oct.	Sand, sandy clay, lateritic soils. Dry sites.	May occur - Suitable habitat. Previous specimen located approximately 16 km from survey area.	1, 2
Dillwynia dillwynioides		P3	Decumbent or erect shrub growing between 0.3-1.2 m high. Produces flowers with red, orange and yellow parts from August to December.	Sand, loam, clay soils. Seasonally wet depressions, wetlands.	May occur - Suitable habitat. Previous specimen located approximately 10 km from survey area.	1, 2
Haemodorum loratum		P3	Bulbaceous, erect perennial herb growing between 0.45-1.2(-2) m high. Produces black-dark green flowers from October to November.	Sand. Slopes and flats.	May occur - Suitable habitat. Previous specimen located approximately 12 km from survey area.	1, 2
Hensmania stoniella		P3	Tufted, stilt-rooted perennial, herb, 0.1-0.2 m high. Produces yellow-cream-white flowers, Sep to Nov.	White, grey or lateritic sand, often winterwet.	May occur - Suitable habitat. Previous specimen located approximately 14 km from survey area.	1, 2
Hibbertia leptotheca		P3	Small shrub growing to 0.3-0.5 m high. Produces yellow flowers from August to October.	Sand with limestone. Limestone ridges, outcrops, slopes and dunes.	<b>May occur</b> - Suitable habitat. Previous specimen located approximately 20 km from survey area.	1

BIOLOGICAL ASSESSMENT



Species	Coi Sta		Description	Preferred Habitat	Likelihood of Occurrence	Source
	EPBC	WA				
Isopogon autumnalis		P3	Erect multi stemmed shrub growing to 0.5 - 1 m high. Produces yellow flowers from February to June.	White, grey, yellow sandy soil with laterite gravel. Flats and slopes, rocky.	<b>Likely to occur</b> - Suitable habitat. Previous specimen located approximately 12 km from survey area.	1
Isotropis cuneifolia subsp. glabra		P3	Rhizomatous perennial herb or shrub growing to 0.2 m high. Produces flowers with yellow, red and orange parts, with distinct venation on the back of the flower, from August to October.	Sand, brown/black clay loam soils. Winterwet flats, swamps and low rises.	May occur - Suitable habitat. Previous specimen located approximately 15 km from survey area.	1, 2
<i>Leucopogon</i> sp. Yanchep (M. Hislop 1986)		P3	Erect shrub, 0.15-1 m high, to 0.6 m wide. Produces white/pink flowers, Apr to Jun or Sep.	Light grey-yellow sand, brown loam, limestone, laterite, granite. Coastal plain, breakaways, valley slopes, low hills.	<b>Likely to occur</b> - Suitable habitat. Previous specimen located approximately 4 km from survey area.	1, 2
Persoonia rudis		P3	Erect, often spreading shrub growing to 1 m high. Produces yellow flowers from September to December.	Sandy soil. Hills, slopes and flats, often associated with laterite.	<b>May occur</b> - Suitable habitat. Previous specimen located approximately 15 km from survey area.	1, 2
Petrophile biternata		P3	Stout, rigid, non-lignotuberous shrub, 0.8-1.5 m high. Produces yellow/cream-yellow flowers, Aug to Oct.	Yellow/grey sand & gravel, laterite, quartzite soils. Lateritic ridges, plains.	<b>May occur</b> - Suitable habitat. Previous specimen located approximately 15 km from survey area.	1, 2
Phlebocarya pilosissima subsp. pilosissima		P3	Compactly tufted, rhizomatous perennial grass-like shrub growing to 0.15-0.4 m high. Produces creamwhite flowers from August to October.	White or grey sandy soil, sometimes with lateritic gravel. Slopes.	<b>May occur</b> - Suitable habitat. Previous specimen located approximately 13 km from survey area.	1, 2
Pimelea calcicola		P3	Erect to spreading shrub growing to 0.2 to 1 m high. Produces white flowers with some pink from September to November.	Brown sandy loam, white-grey sandy soil associated with limestone. Coastal limestone ridges.	<b>May occur</b> - Suitable habitat. Previous specimen located approximately 13 km from survey area.	1, 2
Platysace ramosissima		P3	Perennial, clumping, multi-stemmed herb growing to 0.3 m high. Produces cream-white flowers from December to January.	Sand, sandy clay soils. Seasonally wet flats, slopes.	<b>May occur</b> - Suitable habitat. Previous specimen located approximately 19 km from survey area.	1
Sarcozona bicarinata		P3	Herbaceous succulent shrubs to 0.1 m high. Produces white flowers in August.	White or grey sand over limestone	<b>May occur</b> - Suitable habitat. Previous specimen located approximately 20 km from survey area.	1
Stylidium maritimum		P3	Caespitose perennial, herb, 0.3-0.7 m high, Leaves tufted, linear to narrowly oblanceolate, 10-40 cm long, 1-5.5 mm wide, apex acute to mucronate, margin involute, glabrous. Membraneous scale leaves present at base of mature leaves. Scape	Sand over limestone. Dune slopes and flats. Coastal heath and shrubland, open Banksia woodland.	<b>May occur</b> - Suitable habitat. Previous specimen located approximately 20 km from survey area.	1

BIOLOGICAL ASSESSMENT C5



Species	Coi Sta		Description	Preferred Habitat	Likelihood of Occurrence	Source
	EPBC	WA				
			glandular throughout. Inflorescence paniculate. Produces white/purple flowers, Sep to Nov.			
Stylidium nonscandens		P3	Erect perennial, herb, 0.18-0.46 m high, Leaves in whorls, linear, 0.2-4.2 cm long, 0.4-1.2 mm wide, apex subacute to acute, margin entire, glabrous. Scape glabrous. Inflorescence racemose. Produces pink flowers, Sep to Nov.	Sand over laterite. Hillslopes and crests. Banksia woodland, heath, mallee shrubland.	<b>May occur</b> - Suitable habitat. Previous specimen located approximately 11 km from survey area.	1, 2
Tetratheca pilifera		P3	Spreading shrub growing to 0.3 m high. Produces purple flowers from August to October.	Brown clay loam soils. Outcrops, gullies and drainage lines.	Unlikely to occur - Unsuitable habitat.	1, 2
<i>Thryptomene</i> sp. Lancelin (M.E. Trudgen 14000)		P3	Shrub, ca 0.5 m high. Fl. pink, Sep.	Calcareous sand.	<b>May occur</b> - Suitable habitat. Previous specimen located approximately 17 km from survey area.	1
<i>Anigozanthos humilis</i> subsp. <i>chrysanthus</i>		P4	Rhizomatous perennial herb growing to 0.4 (0.8) m high. Produces yellow paw like flowers from July to October.	Grey, yellow sandy soil. Flats and undulating plains.	<b>May occur</b> - Suitable habitat. Previous specimen located approximately 10 km from survey area.	1, 2
Caladenia speciosa		P4	Tuberous perennial herb growing to 0.2 m high with single, hairy, erect leaf 15-25 cm long. Produces up to 3 white flowers with red tinges from September to October.	Sand and loamy soils. Slopes and flats, swampy areas.	May occur - Suitable habitat. Previous specimen located approximately 13 km from survey area.	1, 2
Calothamnus accedens		P4	Erect and slender shrub growing to 2 m high. Produces pink-red flowers from July to January.	Brown sandy loam soil. Hilltops and slopes.	Unlikely to occur - Unsuitable habitat.	1, 2
Calothamnus pachystachyus		P4	Erect, much branched, often straggly shrub growing between 0.6-1.7 m high with twisting foliage. Produces red flowers from August to October.	Sandy loam, sandy clay, lateritic gravel. Ridges, breakaways and slopes.	Unlikely to occur - Unsuitable habitat.	1, 2
Conostylis pauciflora subsp. euryrhipis		P4	Dense, rhizomatous perennial grass like herb growing to 0.2 m high with sinuous leaves. Produces yellow flowers from August to October.	Sandy soil. Limestone ridges, dunes, slopes and flats.	May occur- Suitable habitat. Previous specimen located approximately 13 km from survey area.	1, 2
Dodonaea hackettiana		P4	Erect shrub or tree growing to 1-5 m high. Produces yellow flowers with green and red parts mainly between July to October.	Sandy soils, associated with limestone outcropping. Limestone ridges, slopes and dunes.	<b>Likely to occur</b> - Suitable habitat. Previous specimen located within survey area.	1, 2

BIOLOGICAL ASSESSMENT



Species	Cons. Species Status		Description	Preferred Habitat	Likelihood of Occurrence	Source
	EPBC	WA				
<i>Eucalyptus macrocarpa</i> subsp. <i>elachantha</i>		P4	(Spreading or sprawling mallee), 0.8-4 m high, bark smooth, grey over salmon pink. Produces red-pink flowers, Aug to Sep or Nov to Dec.	White or grey sand over laterite. Hillslopes, ridges, sandplains.	<b>May occur</b> - Suitable habitat. Previous specimen located approximately 16 km from survey area.	1, 2
Lepidobolus densus		P4	Rhizomatous, caespitose perennial sedge growing to 0.4 m high.	Sand, sometimes with lateritic gravel. Flats, slopes and sandplains.	<b>May occur</b> - Suitable habitat. Previous specimen located approximately 19 km from survey area.	1
Rumex drummondii		P4	Erect perennial herb growing to 0.9 m high. Produces cream flowers turning reddish from August to November.	Sandy clay, peaty soils. Winter-wet areas, creeklines and disturbed areas.	<b>May occur</b> - Suitable habitat. Previous specimen located approximately 17 km from survey area.	1, 2
Schoenus griffinianus		P4	Small, tufted perennial grass-like herb growing to 0.1 m high. Produces brown flowers from September to October.	White/grey sandy soil. Undulating plains, depressions.	<b>May occur</b> - Suitable habitat. Previous specimen located approximately 14 km from survey area.	1, 2
Schoenus natans		P4	Aquatic annual (possibly short-lived perennial) sedge growing to 0.3 m high. Produces red-brown flowers from September to November.	Dark grey/brown clay. Seasonally inundated depressions, claypans and creeklines.	Unlikely to occur - Unsuitable habitat.	1, 2
<i>Tripterococcus</i> sp. Brachylobus (A.S. George 14234)		P4	Slender, erect, multi-stemmed perennial herb to 0.6 m high. Produces orange-yellow flowers from October to February.	Grey-white sand, peaty sand over clay soils. Winter wet flats, shallow depressions, dry flats and slopes.	<b>May occur</b> - Suitable habitat. Previous specimen located approximately 15 km from survey area.	1, 2
<i>Verticordia lindleyi</i> subsp. <i>lindleyi</i>		P4	Erect shrub growing to 0.2 to 0.75 m high. Produces pink flowers with white fringes from November to January (also known from May).	Sand, sandy clay soils. Winter-wet depressions.	<b>May occur</b> - Suitable habitat. Previous specimen located approximately 6 km from survey area.	1, 2
Verticordia paludosa		P4	Erect shrub growing to 0.9 m high. Produces pinkwhite flowers from January to May.	Sand, peaty sand and gravelly clayey sandy soils. Flats, slopes and winter-wet low-lying areas.	<b>May occur</b> - Suitable habitat. Previous specimen located approximately 6 km from survey area.	1, 2

Sources of information: 1 (DBCA, DBCA 2021c), 2 (NatureMap, DBCA 2021b), 3 (PMST, DAWE 2021d)

BIOLOGICAL ASSESSMENT



## **APPENDIX D – DBCA DESKTOP (PRE-SURVEY) SIGNIFICANT FAUNA**

Species	Conservation significance	Preferred habitat	Pre-survey expected occurrence	Source
FISH				
Nannatherina balstoni (Balston's Pygmy-perch)	CS1 (VU)	Near-coastal streams, lakes and wetlands	out of range	3
REPTILES				
Ctenotus gemmule (Jewelled Sand- plain Skink	CS2 (P3)	Sandplains supporting heath with banksia or mallee woodlands	resident	4
Neelaps calonotos (Black-striped Snake)	CS2 (P3)	Sandy soils supporting heath and banksia/eucalypt woodland	resident	1
Lerista christinae (Bold-striped Slider)	CS3	Heath and Banksia woodlands	resident	4
Morelia spilota imbricata (Carpet Python (south-west population))	CS3	Diverse, often associated with rocks and/or fallen timber	resident	2
BIRDS				
Actitis hypoleucos (Common Sandpiper)	CS1 (M, S5)	Marine and inland shorelines	no suitable habitat	3
Apus pacificus (Fork-tailed Swift)	CS1 (M, S5)	Aerial	irregular visitor	1,3
Botaurus poiciloptilus (Australasian Bittern)	CS1 (EN, S2)	Swamps, streams with extensive rushbeds	no suitable habitat	1
Calidris acuminata (Sharp-tailed Sandpiper)	CS1 (M, S5)	Coastal and interior wetlands; often freshwater	no suitable habitat	1, 3
Calidris canutus (Red Knot)	CS1 (EN)	Tidal mudflats	no suitable habitat	1, 3
Calidris ferruginea (Curlew Sandpiper)	CS1 (M, S5)	Coastal and inland mudflats	no suitable habitat	1, 3
Calidris melanotos (Pectoral Sandpiper)	CS1 (M, S5)	Coastal and inland swamps	no suitable habitat	1, 3
Calyptorhynchus banksii naso (Forest Red-tailed Black-Cockatoo)	CS1 (VU, S3[v])	eucalypt forests and woodlands	irregular visitor	1,2,3
Calyptorhynchus latirostris (Carnaby's Black-Cockatoo)	CS1 (EN, S2[e])	Sandplain banksia/eucalypt woodlands	regular visitor	1,2,3
Calyptorhynchus baudinii (Baudin's Black-Cockatoo)	CS1 (VU, S2[e])	Karri and Marri forests	vagrant	1
Falco peregrinus (Peregrine Falcon)	CS1 (S7)	Diverse, nesting often on cliffs or in large trees	resident	1
<i>Haliaeetus leucogaster</i> (White-bellied Sea-Eagle)	CS1 (M, S5)	Coastal seas, large rivers, lakes	no suitable habitat	1, 3
Leipoa ocellata (Malleefowl)	CS1 (Vu)	Dry inland scrub, dense heath, mallee	out of range	3
Limosa lapponica (Bar-tailed Godwit)	CS1 (M, S5)	Tidal flats	no suitable habitat	1, 3



Species	Conservation significance	Preferred habitat	Pre-survey expected occurrence	Source
Motacilla cinerea (Grey Wagtail)	CS1 (M)	Diverse, near water	out of range	3
Numenius madagascariensis (Eastern Curlew)	CS1 (M, S5)	Coastal estuaries, mudflats, mangroves	no suitable habitat	3
Pandion cristatus (Eastern Osprey)	CS1 (M, S5)	Rivers, estuaries, mangroves, coastal islands	no suitable habitat	1,2,3
Plegadis falcinellus (Glossy Ibis)	dis falcinellus (Glossy Ibis)  CS1 (M, S5) Freshwater wetlands, damp paddocks		no suitable habitat	1,2
Recurvirostra novaehollandiae (Australian Red-necked Avocet)	CS1 (M, S5)	Fresh to brackish inland wetlands	no suitable habitat	1,2
Sterna dougallii (Roseate Tern)	erna dougallii (Roseate Tern) CS1 (M) Oceanic		no suitable habitat	1,3
Sternula nereis (Australian Fairy Tern)	CS1 (V)	Coasts, estuaries	out of range	1,3
<i>Tringa nebularia</i> (Common Greenshank)	CS1 (M, S5)	Mudflats, shallow inland water	no suitable habitat	1,2,3
Ninox connivens (Barking Owl)	CS2 (P2, WR)	Eucalypt forests and woodlands	vagrant	4
Tyto novaehollandiae (Masked Owl)	CS2 (P2, WR)	Eucalypt forests and woodlands	vagrant	4
Lophoictinia isura (Square-tailed Kite)	CS3 (WR)	Open forests, heathlands, scrub	regular visitor	1
Platycercus icterotis (Western Rosella)	CS3 (WR)	Open eucalypt forests and woodlands	irregular visitor	1,2
Stipiturus malachurus (Southern Emuwren)	CS3 (HS)	Low, dense heath	regular visitor	1
Malurus pulcherrimus (Blue-breasted Fairy-wren)	CS3 (HS)	Heath, mallee and woodlands with dense understorey	out of range	1
Malurus elegans (Red-winged Fairy- wren)	CS3 (HS)	Dense riparian thickets	out of range	1
Myiagra inquieta (Restless Flycatcher)	CS3 (HS)	Open forests, woodlands	irregular visitor	1,2
MAMMALS				
Dasyurus geoffroii (Chuditch)	CS1 (V, S3[v])	Forest, woodlands, often associated with rocky areas	vagrant	2,3
Parantechinus apicalis (Dibbler)	CS1 (E)	Dense heath	locally extinct	3
Macrotis lagotis (Bilby, Dalgyte)	CS1 (V, S3), LE	Diverse woodlands, shrubland and grasslands on sand to sandy-loam	locally extinct	1,2
Cercartetus concinnus (Western Pygmy-possum)	CS3 (LS)	Eucalypt forests, woodlands and mallee	resident	4
<i>Hydromys chrysogaster</i> (Rakali, Water- Rat)	CS2 (P4)	Natural or man-made freshwater bodies	irregular visitor	2
Notamacropus irma (Brush Wallaby)	CS2 (P4)	Banksia woodland and eucalypt forests to woodlands with dense understorey	resident	1,2
Isoodon fusciventer (Quenda)	CS2 (P5)	Dense heaths and understorey around wetlands or banksia/jarrah woodlands	vagrant	4



Species	Conservation significance	Preferred habitat	Pre-survey expected occurrence	Source	
<i>Mormopterus kitcheneri</i> (Western Freetail-Bat)	CS3 (LS)	Dry sclerophyll forest or heath, mallee woodland	resident	4	
<i>Pseudomys albocinereus</i> (Noodji, Ash- grey Mouse)	CS3 (LS)	Banksia woodlands and heaths on sand	Resident	1,2	
Sminthopsis 'dolichura' (Little Dunnart)	CS3 (LS)	Banksia woodlands with well- developed understorey	resident	4	
Sminthopsis fuliginosus (Grey-bellied Dunnart)	CS3 (LS)	Banksia woodlands with well- developed understorey	resident	4	
Tarsipes rostratus (Honey Possum)	CS3 (LS)	Species-rich proteaceous woodlands and heaths	resident	4	
INVERTEBRATES					
Hesperocolletes douglasi (short- tongued bee)	CS1 (S3[Ex])	Banksia woodland	resident	1	
Hylaeus globuliferus (Woollybush Bee)	CS2 (P3)	Banksia woodland	resident	2	
Glossurocolletes bilobatus (short-tongued bee)	CS2 (P2)	Banksia woodland	resident	1	
Leioproctus contrarius (short-tongued	CS2 (P3)	Banksia woodland	resident	1,2	
Synemon gratiosa (Graceful Sun-Moth)	CS2 (P4)	Banksia woodland and coastal heath; dependent on few food-plant species ( <i>Lomandra</i> spp.)	irregular visitor	2	
Antichiropus UBS2 (millipede)	CS3 (SRE)	Banksia woodland	resident	4	
Aname mellosa group (spider)	CS3 (SRE)	Banksia woodland	resident	4	
<i>Kwonkan</i> sp. (spider)	CS3 (SRE)	Banksia woodland	resident	4	

Source: 1 (Atlas of Living Australia, ALA 2021), 2 (NatureMap, DBCA 2021b), 3 (PMST, DAWE 2021d), 4 (BCE database)



### **APPENDIX E - FLORA SPECIES BY VEGETATION UNIT**

\*denotes introduced (weed) species

Family	Species	BaBmEt	BaBmMp	MpBaBm	МрСр	MrKgMt
Anarthriaceae	Lyginia barbata	+	+			
Anarthriaceae	Lyginia imberbis	+		+		+
Apiaceae	Actinotus leucocephalus	+				
Apiaceae	Daucus glochidiatus					+
Apiaceae	Xanthosia huegelii	+			+	
Araliaceae	Hydrocotyle tetragonocarpa				+	
Araliaceae	Trachymene pilosa	+	+	+	+	+
Asparagaceae	Dichopogon preissii		+			
Asparagaceae	Laxmannia ramosa	+				
Asparagaceae	Lomandra ?caespitosa	+	+	+	+	
Asparagaceae	Lomandra ?hermaphrodita	+	+			
Asparagaceae	Lomandra caespitosa	+	+			
Asparagaceae	Lomandra hermaphrodita	+	+			
Asparagaceae	Lomandra integra		+			
Asparagaceae	Lomandra micrantha subsp. micrantha				+	
Asparagaceae	Lomandra preissii	+	+			
Asparagaceae	Sowerbaea laxiflora		+			
Asparagaceae	Thysanotus manglesianus	+				
Asparagaceae	Thysanotus patersonii		+			
Asparagaceae	Thysanotus sp.	+	+			
Asparagaceae	Thysanotus sparteus	+				
Asparagaceae	Thysanotus thyrsoideus	+	+			
Asparagaceae	Xanthorrhoea brunonis	+	+		+	
Asparagaceae	Xanthorrhoea drummondii	+				
Asparagaceae	Xanthorrhoea preissii	+	+	+	+	
Asphodelaceae	Arnocrinum preissii	+				
Asphodelaceae	Corynotheca ?micrantha	+				
Asphodelaceae	Corynotheca micrantha	+				
Asteraceae	*Arctotheca calendula		+		+	+
Asteraceae	Asteraceae sp.				+	
Asteraceae	Brachyscome bellidioides	+				
Asteraceae	Cotula coronopifolia				+	
Asteraceae	*Erigeron bonariensis					+
Asteraceae	Hyalosperma cotula			+		
Asteraceae	*Hypochaeris glabra	+	+		+	+
Asteraceae	*Hypochaeris radicata			+		
Asteraceae	Lagenophora gracilis	+	+			
Asteraceae	Lagenophora huegelii		+			+
Asteraceae	Podotheca chrysantha	+	+	+	+	
Asteraceae	Podotheca gnaphalioides	+	+			+
Asteraceae	Pterochaeta paniculata	+				
Asteraceae	Quinetia urvillei	+	+			+
Asteraceae	Rhodanthe citrina		+		+	
Asteraceae	Siloxerus filifolius		+	+	+	



Siloxerus humifusus Sonchus oleraceus Sursinia anthemoides Waitzia suaveolens var. suaveolens Surassica barrelieri subsp. oxyrrhina Heliophila pusilla Sobelia rhytidosperma Sobelia tenuior SWahlenbergia capensis Wahlenbergia gracilenta Silene gallica var. gallica Allocasuarina humilis Centrolepis aff. drummondiana Centrolepis drummondiana Surchardia congesta Crassula colorata	+ + + + + + + + + + + + + + + + + + + +	+ + + + + +	+	+ + + + +	+ + + +
Pursinia anthemoides Waitzia suaveolens var. suaveolens Brassica barrelieri subsp. oxyrrhina Heliophila pusilla Lobelia rhytidosperma Lobelia tenuior Wahlenbergia capensis Wahlenbergia gracilenta Petrorhagia dubia Silene gallica var. gallica Allocasuarina humilis Tripterococcus brunonis Centrolepis aff. drummondiana Centrolepis alepyroides Centrolepis drummondiana Burchardia congesta	+ + + + + +	+ + + + +	+	+	+
Waitzia suaveolens var. suaveolens Brassica barrelieri subsp. oxyrrhina deliophila pusilla obelia rhytidosperma obelia tenuior Wahlenbergia capensis Wahlenbergia gracilenta EPetrorhagia dubia Silene gallica var. gallica Allocasuarina humilis Centrolepis aff. drummondiana Centrolepis alepyroides Centrolepis drummondiana Burchardia congesta	+ + + + + +	+ + + + + +	+	+	+
Brassica barrelieri subsp. oxyrrhina Heliophila pusilla Lobelia rhytidosperma Lobelia tenuior Wahlenbergia capensis Wahlenbergia gracilenta Petrorhagia dubia Silene gallica var. gallica Allocasuarina humilis Tripterococcus brunonis Centrolepis aff. drummondiana Centrolepis alepyroides Centrolepis drummondiana Burchardia congesta	+ + + +	+ + + +		+	+
Heliophila pusilla Lobelia rhytidosperma Lobelia tenuior  Wahlenbergia capensis Wahlenbergia gracilenta Petrorhagia dubia Silene gallica var. gallica Allocasuarina humilis Centrolepis aff. drummondiana Centrolepis alepyroides Centrolepis drummondiana Surchardia congesta	+ + + +	+ + +			+
obelia rhytidosperma obelia tenuior Wahlenbergia capensis Wahlenbergia gracilenta Petrorhagia dubia Silene gallica var. gallica Allocasuarina humilis Tripterococcus brunonis Centrolepis aff. drummondiana Centrolepis alepyroides Centrolepis drummondiana Surchardia congesta	+ + + +	+ + +			
Centrolepis alepyroides Centrolepis drummondiana	+ + + +	+ + +		+	
Wahlenbergia capensis Wahlenbergia gracilenta Petrorhagia dubia Silene gallica var. gallica Allocasuarina humilis Fripterococcus brunonis Centrolepis aff. drummondiana Centrolepis alepyroides Centrolepis drummondiana Surchardia congesta	+ + +	+ + +		+	
Wahlenbergia gracilenta Petrorhagia dubia Silene gallica var. gallica Allocasuarina humilis Tripterococcus brunonis Centrolepis aff. drummondiana Centrolepis drummondiana Centrolepis drummondiana Surchardia congesta	+ +	+		+	
Petrorhagia dubia Silene gallica var. gallica Allocasuarina humilis Tripterococcus brunonis Centrolepis aff. drummondiana Centrolepis alepyroides Centrolepis drummondiana Surchardia congesta	+	+		+	
Silene gallica var. gallica Allocasuarina humilis Tripterococcus brunonis Centrolepis aff. drummondiana Centrolepis alepyroides Centrolepis drummondiana Burchardia congesta	+				
Allocasuarina humilis Tripterococcus brunonis Centrolepis aff. drummondiana Centrolepis alepyroides Centrolepis drummondiana Surchardia congesta	+				+
Allocasuarina humilis Tripterococcus brunonis Centrolepis aff. drummondiana Centrolepis alepyroides Centrolepis drummondiana Surchardia congesta	+				
Centrolepis aff. drummondiana Centrolepis alepyroides Centrolepis drummondiana Burchardia congesta					
Centrolepis aff. drummondiana Centrolepis alepyroides Centrolepis drummondiana Burchardia congesta	+	+			
Centrolepis alepyroides Centrolepis drummondiana Burchardia congesta	+				1
Centrolepis drummondiana Burchardia congesta	+			+	
Burchardia congesta	+	1			+
		+		+	
	+	+		+	
Crassula colorata var. acuminata	+				
		+			
Callitris arenaria					+
				+	
	+	+	+		
		+		+	
•					+
		+			+
				+	
	+	+	+	<u> </u>	+
- ·			·		+
					+
· · · · · · · · · · · · · · · · · · ·				+	+
		+		· · · · · · · · · · · · · · · · · · ·	
					+
-	+	+			<del>                                     </del>
				+	
·		'		· ·	
					+
				'	<del>'</del>
	T				+
·		T		т	+
	T				
<u> </u>		+			
·					+
-					
-					+
	rassula colorata var. colorata	trassula colorata var. colorata fallitris arenaria fallitris pyramidalis fihaetospora curvifolia fiyathochaeta avenacea fiyperaceae sp. 1 fiyperaceae sp. 2 fahnia trifida folepis marginata fepidosperma leptostachyum fepidosperma sp. fepidosperma squamatum flachaerina juncea flesomelaena pseudostygia fichoenus caespitosus fichoenus clandestinus fichoenus laevigatus fichoenus laevigatus fichoenus pedicellatus fichoenus pleiostemoneus fichoenus unispiculatus fialectasia narragara filibbertia ?huegelii	trassula colorata var. colorata  trallitris arenaria trallitris pyramidalis trallitris pyra	trassula colorata var. colorata	rassula colorata var. colorata  allitris arenaria  allitris pyramidalis  thaetospora curvifolia  typeraceae sp. 1  typeraceae sp. 2  ahnia trifida  tepidosperma leptostachyum  tepidosperma pubisquameum  tepidosperma squamatum  thachaerina juncea  thesomelaena pseudostygia  thechoenus caespitosus  thechoenus clandestinus  thechoenus laevigatus  thechoenus peliostemoneus  thechoenus sp.  thechoenus peliostemoneus  thechoenus unispiculatus  alectasia narragara  thibbertia ?huegelii  the



Family	Species	BaBmEt	BaBmMp	MpBaBm	МрСр	MrKgMt
Dilleniaceae	Hibbertia huegelii	+				
Dilleniaceae	Hibbertia hypericoides	+	+			+
Dilleniaceae	Hibbertia hypericoides subsp. hypericoides	+	+			
Dilleniaceae	Hibbertia stellaris					+
Dilleniaceae	Hibbertia striata	+	+			
Dilleniaceae	Hibbertia subvaginata	+	+	+		
Droseraceae	Drosera ?erythrorhiza	+	+			
Droseraceae	Drosera ?minutiflora	+				+
Droseraceae	Drosera closterostigma	+	+	+		
Droseraceae	Drosera eneabba	+	+			
Droseraceae	Drosera erythrogyne			+		
Droseraceae	Drosera erythrorhiza	+	+			
Droseraceae	Drosera glanduligera		+		+	+
Droseraceae	Drosera humilis	+				
Droseraceae	Drosera macrantha	+	+			
Droseraceae	Drosera menziesii	+	+	+	+	
Droseraceae	Drosera miniata	+				
Droseraceae	Drosera closterostigma	+				
Ericaceae	Conostephium minus			+		
Ericaceae	Conostephium pendulum	+	+	+		
Ericaceae	Ericaceae sp.	+				
Ericaceae	Leucopogon ?borealis	,	+			
Ericaceae	Leucopogon cinereus		+			
Ericaceae	Leucopogon conostephioides	+		+		
Ericaceae	Leucopogon polymorphus	+	+	+		
Ericaceae	Lysinema ?pentapetalum	+				
Ericaceae	Lysinema elegans	+	+			
Ericaceae	Styphelia ?propinqua	'	+			
Ericaceae	Styphelia conostephioides	+				
Ericaceae	Styphelia erubescens	+	+			
Ericaceae	Styphelia xerophylla	+	+			+
Euphorbiaceae	Monotaxis grandiflora var. grandiflora	+	'			<u>'</u>
Euphorbiaceae	Monotaxis occidentalis	Т	+			
Fabaceae	?Aotus sp.		'	+		
Fabaceae	?Sphaerolobium linophyllum		+	'		
Fabaceae	Acacia applanata	+	'		+	
Fabaceae	Acacia auronitens	+			т	
Fabaceae	Acacia auromens  Acacia barbinervis subsp. borealis	Т				
Fabaceae	Acacia pulchella	+	+		1	
					+	
Fabaceae Fabaceae	Acacia pulchella var. glaberrima	+		+		+
	Acacia pulchella var. pulchella			+		
Fabaceae	Acacia saligna Acacia sessilis		+		+	+
Fabaceae		+				
Fabaceae	Acacia sphacelata subsp. sphacelata	+				
Fabaceae	Acacia stenoptera	+	+			
Fabaceae	Bossiaea eriocarpa	+	+	+		
Fabaceae	Daviesia ?incrassata		+			



Family	Species	BaBmEt	BaBmMp	MpBaBm	МрСр	MrKgMt
Fabaceae	Daviesia divaricata subsp. divaricata	+				
Fabaceae	Daviesia incrassata subsp. incrassata	+	+			
Fabaceae	Dillwynia dillwynioides				+	
Fabaceae	Dillwynia sp.			+		
Fabaceae	Euchilopsis linearis		+	+		
Fabaceae	Fabaceae sp.	+	+			
Fabaceae	Gastrolobium linearifolium	+				
Fabaceae	Gompholobium sp.			+		
Fabaceae	Gompholobium tomentosum	+	+	+	+	
Fabaceae	Hovea trisperma	+	+			+
Fabaceae	Jacksonia ?floribunda	+				
Fabaceae	Jacksonia ?sternbergiana	+				
Fabaceae	Jacksonia foliosa	+				
Fabaceae	Jacksonia furcellata		+	+	+	
Fabaceae	Jacksonia nutans	+				+
Fabaceae	Jacksonia sternbergiana	+	+	+		
Fabaceae	*Trifolium dubium					+
Fabaceae	*Trifolium sp.					+
Geraniaceae	*Erodium botrys					+
Goodeniaceae	<i>?Goodeniaceae</i> sp.	+				
Goodeniaceae	Dampiera linearis	+	+			
Goodeniaceae	Goodenia glareicola	+				
Goodeniaceae	Lechenaultia floribunda	+				
Goodeniaceae	Lechenaultia stenosepala	+	+	+		
Goodeniaceae	Pyrorchis nigricans		+			
Goodeniaceae	Scaevola repens		+			
Goodeniaceae	Scaevola repens var. repens	+				
Haemodoraceae	Anigozanthos humilis	+				
Haemodoraceae	Anigozanthos humilis subsp. humilis	+	+			+
Haemodoraceae	Conostylis aculeata	+	+			
Haemodoraceae	Conostylis aurea	+				+
Haemodoraceae	Conostylis juncea	+	+	+	+	
Haemodoraceae	Conostylis setigera	+	+	+	· ·	
Haemodoraceae	Conostylis setigera subsp. setigera	+	<u>'</u>	<u>'</u>		
Haemodoraceae	Conostylis sp. 1	· ·	+			+
Haemodoraceae	Conostylis sp. 2		+	+		
Haemodoraceae	Conostylis sp. 3		+	'		
Haemodoraceae	Conostylis teretifolia subsp. teretifolia	+	'			
Haemodoraceae	Haemodorum discolor	+				
Haemodoraceae	Haemodorum laxum					
Haemodoraceae	Haemodorum spicatum	+ +	+			
Haemodoraceae	Haemodorum venosum	+	T			
Haemodoraceae			1		1	1
	Phlebocarya ciliata  Conocarnya pithyoidas	+	+	+	+	+
Haloragaceae Hemerocallidaceae	Gonocarpus pithyoides		+			
	Chamagasilla son mhasa	+	+			
Hemerocallidaceae	Chamaescilla corymbosa				+	



Family	Species	BaBmEt	BaBmMp	MpBaBm	МрСр	MrKgMt
Hemerocallidaceae	Tricoryne elatior	+	+		+	
Hemerocallidaceae	Tricoryne tenella	+	+			
Iridaceae	*Gladiolus caryophyllaceus					
Iridaceae	*Gladiolus sp.					+
Iridaceae	Patersonia ?occidentalis			+		
Iridaceae	Patersonia occidentalis	+	+			
Iridaceae	Patersonia occidentalis var. occidentalis	+	+	+		
Lamiaceae	Hemiandra linearis	+				
Lamiaceae	Hemiandra sp.	+				
Lauraceae	Cassytha glabella forma dispar	+				+
Lauraceae	Cassytha racemosa	+	+	+		
Lauraceae	Cassytha sp.	+				
Loganiaceae	Phyllangium divergens				+	
Loganiaceae	Phyllangium paradoxum	+	+	+	+	
Loganiaceae	Phyllangium sp.	+	+			
Loranthaceae	Nuytsia floribunda	+	+			
Macarthuriaceae	Macarthuria australis	+				
Myrtaceae	<i>?Calytrix</i> sp.		+			
Myrtaceae	Astartea ?affinis			+	+	
Myrtaceae	Calothamnus hirsutus	+				
Myrtaceae	Calothamnus sanguineus	+				
Myrtaceae	Calytrix ?angulata		+			
Myrtaceae	Calytrix ?flavescens	+				
Myrtaceae	Calytrix ?fraseri	+				
Myrtaceae	Calytrix fraseri	+	+	+		
Myrtaceae	Calytrix sp.	+	+			
Myrtaceae	Corymbia calophylla		+			
Myrtaceae	Eremaea asterocarpa	+				
Myrtaceae	Eremaea asterocarpa subsp. asterocarpa	+				
Myrtaceae	Eremaea fimbriata		+			
Myrtaceae	Eremaea pauciflora var. lonchophylla	+	+			
Myrtaceae	Eremaea pauciflora var. pauciflora	+	+			
Myrtaceae	Eremaea sp.	+				
Myrtaceae	Eucalyptus todtiana	+	+			
Myrtaceae	Hypocalymma angustifolium		+		+	
Myrtaceae	Hypocalymma angustifolium subsp. Swan Coastal Plain		+	+	+	
Myrtaceae	Kunzea glabrescens		+		+	+
Myrtaceae	Kunzea micrantha				+	
Myrtaceae	Kunzea micrantha subsp. micrantha				+	+
Myrtaceae	Leptospermum sp.		+			
Myrtaceae	Leptospermum spinescens	+	+			
Myrtaceae	Melaleuca ?clavifolia	+				
Myrtaceae	Melaleuca ?rhaphiophylla					+
Myrtaceae	Melaleuca clavifolia	+	+	+		
Myrtaceae	Melaleuca densiflora var. densiflora	+				
Myrtaceae	<i>Melaleuca incana</i> subsp. <i>incana</i>				+	+



Family	Species	BaBmEt	BaBmMp	MpBaBm	МрСр	MrKgMt
Myrtaceae	Melaleuca leuropoma	+	+			
Myrtaceae	Melaleuca preissiana		+	+	+	+
Myrtaceae	Melaleuca rhaphiophylla				+	+
Myrtaceae	Melaleuca seriata		+			
Myrtaceae	<i>Melaleuca</i> sp.	+			+	
Myrtaceae	Melaleuca teretifolia					+
Myrtaceae	<i>Melaleuca viminea</i> subsp. <i>viminea</i>				+	+
Myrtaceae	Pericalymma ellipticum		+			
Myrtaceae	Pericalymma ellipticum subsp. indet			+		+
Myrtaceae	Pericalymma ellipticum var. ellipticum		+	+	+	
Myrtaceae	Pericalymma ellipticum var. floridum		+			
Myrtaceae	Regelia ciliata	+				
Myrtaceae	Scholtzia ?sp. Wongonderrah (M.E. & M.R. Trudgen 12000)	+				
Myrtaceae	Scholtzia involucrata	+	+			
Myrtaceae	Scholtzia sp.	+	+	+		
Myrtaceae	Verticordia ?lindleyi					+
Myrtaceae	Verticordia densiflora	+				
Myrtaceae	Verticordia densiflora var. densiflora					+
Myrtaceae	Verticordia nitens	+	+	+		
Orchidaceae	?Thelymitra sp.		+			
Orchidaceae	Caladenia corynephora		+			
Orchidaceae	Caladenia flava	+	+	+		+
Orchidaceae	Caladenia sp.	+			+	
Orchidaceae	Diuris sp.	+				
Orchidaceae	Drakaea glyptodon		+			
Orchidaceae	Elythranthera brunonis	+	+	+	+	+
Orchidaceae	Leporella fimbriata	+	+			
Orchidaceae	Pterostylis ?dilatata				+	
Orchidaceae	Pterostylis dilatata		+	+	+	
Orchidaceae	Pterostylis recurva	+			+	
Orchidaceae	Pterostylis sp.	+	+	+		
Orchidaceae	Pyrorchis nigricans	+				+
Orchidaceae	Thelymitra benthamiana				+	
Orchidaceae	Thelymitra sp.	+	+			
Orobanchaceae	*Bellardia trixago					+
Phyllanthaceae	Poranthera microphylla	+				
Poaceae	*Aira caryophyllea	+	+		+	+
Poaceae	*Aira cupaniana		+		+	
Poaceae	Amphipogon turbinatus	+	+			
Poaceae	Austrostipa compressa	+	+	+	+	
Poaceae	Austrostipa macalpinei	+		+		
Poaceae	Austrostipa sp.	+				
Poaceae	*Avena fatua					+
Poaceae	*Briza maxima		+			+
Poaceae	*Briza minor				+	
Poaceae	*Bromus hordeaceus					+



Family	Species	BaBmEt	BaBmMp	MpBaBm	МрСр	MrKgMt
Poaceae	*Ehrharta calycina		+			+
Poaceae	*Ehrharta longiflora		+			+
Poaceae	*Eragrostis curvula					+
Poaceae	Neurachne alopecuroidea	+				
Poaceae	Poa porphyroclados	+				
Poaceae	Rytidosperma caespitosum	+				
Poaceae	*Vulpia bromoides				+	+
Poaceae	*Vulpia myuros				+	
Polygalaceae	Comesperma calymega	+				
Polygalaceae	Comesperma confertum				+	
Polygalaceae	Comesperma virgatum	+				
Primulaceae	*Lysimachia arvensis					+
Proteaceae	Adenanthos cygnorum	+	+	+		+
Proteaceae	Adenanthos cygnorum subsp. cygnorum	+	+	+		
Proteaceae	Banksia ?laricina		+	+		
Proteaceae	Banksia attenuata	+	+	+	+	
Proteaceae	Banksia dallanneyi		+	+		+
Proteaceae	Banksia dallanneyi subsp. pollosta					+
Proteaceae	Banksia dallanneyi var. dallanneyi			+	+	
Proteaceae	Banksia ilicifolia	+	+	+		
Proteaceae	Banksia incana		+	+		
Proteaceae	Banksia littoralis		+	+	+	
Proteaceae	Banksia menziesii	+	+	+		
Proteaceae	Banksia nivea subsp. nivea		+			
Proteaceae	Banksia prionotes	+	+		+	
Proteaceae	Banksia telmatiaea				+	+
Proteaceae	Conospermum stoechadis	+				
Proteaceae	Conospermum stoechadis subsp. stoechadis	+				
Proteaceae	Hakea sulcata				+	+
Proteaceae	Hakea varia				+	+
Proteaceae	Petrophile brevifolia	+				
Proteaceae	Petrophile linearis	+	+			
Proteaceae	Petrophile macrostachya	+				
Proteaceae	Petrophile semifurcata					+
Proteaceae	Petrophile macrostachya		+			
Proteaceae	Proteaceae sp.	+				
Proteaceae	Stirlingia latifolia	+	+	+		
Proteaceae	Synaphea spinulosa	+				
Proteaceae	Synaphea spinulosa subsp. spinulosa	+				
Restionaceae	Alexgeorgea nitens	+	+			
Restionaceae	Chaetanthus aristatus	+				+
Restionaceae	Chordifex sinuosus	+	+			
Restionaceae	Desmocladus asper	+	-			
Restionaceae	Desmocladus fasciculatus	+	+			
Restionaceae	Desmocladus flexuosus	+	+		+	
Restionaceae	Desmocladus semiplanus	+			•	
comonaceae	_ comocidado serinplando	<u>'</u>	1			1



Family	Species	BaBmEt	BaBmMp	MpBaBm	МрСр	MrKgMt
Restionaceae	Hypolaena exsulca	+	+	+	+	
Restionaceae	Leptocarpus coangustatus	+	+	+		+
Rubiaceae	Opercularia hirsuta	+				
Rubiaceae	Opercularia spermacocea	+	+	+	+	
Rubiaceae	Opercularia vaginata	+	+	+		+
Rutaceae	Cyanothamnus ramosus subsp. anethifolius			+		
Rutaceae	Cyanothamnus subsessilis	+				
Rutaceae	Philotheca spicata	+	+			
Santalaceae	Leptomeria empetriformis	+				
Stylidiaceae	Levenhookia octomaculata	+	+			
Stylidiaceae	Levenhookia sp.		+			
Stylidiaceae	Levenhookia stipitata	+				
Stylidiaceae	Levenhookia octomaculata		+			
Stylidiaceae	<i>Stylidiaceae</i> sp.	+				
Stylidiaceae	Stylidium ?perpusillum	+	+			
Stylidiaceae	Stylidium ?schoenoides	+				
Stylidiaceae	Stylidium adpressum	+				
Stylidiaceae	Stylidium androsaceum		+			
Stylidiaceae	Stylidium araeophyllum	+		+		
Stylidiaceae	Stylidium crossocephalum	+	+			
Stylidiaceae	Stylidium diuroides	+				
Stylidiaceae	Stylidium ecorne	+	+		+	
Stylidiaceae	Stylidium miniatum	+	+			
Stylidiaceae	Stylidium neurophyllum	+				
Stylidiaceae	Stylidium perpusillum		+			
Stylidiaceae	Stylidium piliferum		+			
Stylidiaceae	Stylidium purpureum	+	+		+	
Stylidiaceae	Stylidium repens	+	+	+	+	
Stylidiaceae	Stylidium schoenoides	+				
Stylidiaceae	Stylidium sp.	+	+			
Thymelaeaceae	Pimelea sulphurea	+	+			
Violaceae	Hybanthus calycinus	+				
Proteaceae	Hakea sulcata				+	+
Proteaceae	Hakea varia				+	+
Proteaceae	Petrophile brevifolia	+				
Proteaceae	Petrophile linearis	+	+			
Proteaceae	Petrophile macrostachya	+				
Proteaceae	Petrophile semifurcata					+
Proteaceae	Petrophile macrostachya		+			
Proteaceae	Proteaceae sp.	+				
Proteaceae	Stirlingia latifolia	+	+	+		
Proteaceae	Synaphea spinulosa	+				
Proteaceae	Synaphea spinulosa subsp. spinulosa	+				
Restionaceae	Alexgeorgea nitens	+	+			
Restionaceae	Chaetanthus aristatus	+				+
Restionaceae	Chordifex sinuosus	+	+			
Restionaceae	Desmocladus asper	+				



Family	Species	BaBmEt	BaBmMp	MpBaBm	МрСр	MrKgMt
Restionaceae	Desmocladus fasciculatus	+	+			
Restionaceae	Desmocladus flexuosus	+	+		+	
Restionaceae	Desmocladus semiplanus	+				
Restionaceae	Desmocladus virgatus	+				
Restionaceae	Hypolaena exsulca	+	+	+	+	
Restionaceae	Leptocarpus coangustatus	+	+	+		+
Rubiaceae	Opercularia hirsuta	+				
Rubiaceae	Opercularia spermacocea	+	+	+	+	
Rubiaceae	Opercularia vaginata	+	+	+		+
Rutaceae	Cyanothamnus ramosus subsp. anethifolius			+		
Rutaceae	Cyanothamnus subsessilis	+				
Rutaceae	Philotheca spicata	+	+			
Santalaceae	Leptomeria empetriformis	+				
Stylidiaceae	Levenhookia octomaculata	+	+			
Stylidiaceae	Levenhookia sp.		+			
Stylidiaceae	Levenhookia stipitata	+				
Stylidiaceae	Levenhookia octomaculata		+			
Stylidiaceae	<i>Stylidiaceae</i> sp.	+				
Stylidiaceae	Stylidium ?perpusillum	+	+			
Stylidiaceae	Stylidium ?schoenoides	+				
Stylidiaceae	Stylidium adpressum	+				
Stylidiaceae	Stylidium androsaceum		+			
Stylidiaceae	Stylidium araeophyllum	+		+		
Stylidiaceae	Stylidium crossocephalum	+	+			
Stylidiaceae	Stylidium diuroides	+				
Stylidiaceae	Stylidium ecorne	+	+		+	
Stylidiaceae	Stylidium miniatum	+	+			
Stylidiaceae	Stylidium neurophyllum	+				
Stylidiaceae	Stylidium perpusillum		+			
Stylidiaceae	Stylidium piliferum		+			
Stylidiaceae	Stylidium purpureum	+	+		+	
Stylidiaceae	Stylidium repens	+	+	+	+	
Stylidiaceae	Stylidium schoenoides	+				
Stylidiaceae	Stylidium sp.	+	+			
Thymelaeaceae	Pimelea sulphurea	+	+			
Violaceae	Hybanthus calycinus	+				



# APPENDIX F – QUADRAT DATA



#### Site C01.01

 Date
 4/10/2021

 Botanist
 JA/NK

 Quadrat Size
 10 x 10 m

**NW Corner Coordinates** 366378mE 6554519mN

**Vegetation Unit** Low woodland of *Banksia menziesii*, *Banksia attenuata* and *Eucalyptus todtiana* over

open shrubland of *Xanthorrhoea preissii, Eremaea* spp. and *Calytrix fraseri* over *Hibbertia hypericoides, Melaleuca clavifolia* and *Mesomelaena pseudostygia*.

SlopeModerateLandformLow riseSoil ColourGrey-whiteSoil TypeSandLitter %15Bare Ground %20

Fire Age > 10 Years
Vegetation Condition Excellent
Disturbances/Impacts A few weeds





Species	Height (cm)	% Cover
Banksia attenuata	6	25
Banksia menziesii	4.5	6
Daviesia divaricata subsp. divaricata	1.6	5
Eremaea pauciflora var. pauciflora	1.3	5
Hibbertia hypericoides	0.6	25
Mesomelaena pseudostygia	0.6	20
Acacia auronitens		+
Anigozanthos humilis		+
Burchardia congesta		+
Caladenia sp.		+
Calothamnus sanguineus		+
Chordifex sinuosus		+
Conospermum stoechadis subsp. stoechadis		+
Conostylis teretifolia subsp. teretifolia		+
Corynotheca micrantha		+
Crassula colorata var. acuminata		+
Drosera ?erythrorhiza		+
Drosera ?minutiflora		+
Drosera macrantha		+
Hibbertia striata		+
Hybanthus calycinus		+
Leporella fimbriata		+
Leptospermum spinescens		+
Leucopogon polymorphus		+
Lyginia barbata		+
Macarthuria australis		+
Petrophile macrostachya		+
Phyllangium sp.		+
Podotheca gnaphalioides		+
Pterochaeta paniculata		+
Pterostylis sp.		+
Schoenus clandestinus		+
Siloxerus humifusus		+
Stylidium ?perpusillum		+
Stylidium neurophyllum		+
Styphelia xerophylla		+
Synaphea spinulosa		+
Thysanotus sp.		+
Trachymene pilosa		+
*Ursinia anthemoides		+
Eucalyptus todtiana		Associated



#### Site C01.02

 Date
 23/11/2021

 Botanist
 DR/MG

 Quadrat Size
 10 x 10 m

**NW Corner Coordinates** 366378mE 6554519mN

**Vegetation Unit** Low woodland of *Banksia menziesii*, *Banksia attenuata* and *Eucalyptus todtiana* over

open shrubland of *Xanthorrhoea preissii, Eremaea* spp. and *Calytrix fraseri* over *Hibbertia hypericoides, Melaleuca clavifolia* and *Mesomelaena pseudostygia*.

Slope Moderate
Landform Low rise
Soil Colour Grey-white
Soil Type Sand
Litter % 15
Bare Ground % 20

Fire Age > 10 Years

Vegetation Condition Excellent

Disturbances/Impacts A few weeds

#### NO REPRESENTATIVE PHOTO

Species	Height (cm)	% Cover
Banksia attenuata	6	25
Banksia menziesii	4.5	6
Daviesia divaricata subsp. divaricata	1.6	5
Eremaea pauciflora var. pauciflora	1.3	5
Hibbertia hypericoides	0.6	25
Mesomelaena pseudostygia	0.6	25
Acacia auronitens		+
Acacia stenoptera		+
Allocasuarina humilis		+
Burchardia congesta		+
Caladenia sp.		+
Calothamnus sanguineus		+
Chordifex sinuosus		+
Conospermum stoechadis subsp. stoechadis		+
Conostylis teretifolia subsp. teretifolia		+
Corynotheca micrantha		+
Hibbertia striata		+
Hovea trisperma		+
Lepidosperma leptostachyum		+
Leptospermum spinescens		+
Leucopogon polymorphus		+
Lyginia barbata		+
Macarthuria australis		+
Petrophile brevifolia		+



Petrophile macrostachya	+
Phyllangium paradoxum	+
Rytidosperma caespitosum	+
Siloxerus humifusus	+
Stylidium neurophyllum	+
Stylidium repens	+
Synaphea spinulosa	+
Thysanotus sparteus	+
Trachymene pilosa	+
Eucalyptus todtiana	Associated



#### Site C02.01

 Date
 4/10/2021

 Botanist
 MG/DR

 Quadrat Size
 10 x 10 m

**NW Corner Coordinates** 366158mE 6554317mN

**Vegetation Unit**Banksia attenuata, Banksia menziesii and Melaleuca preissiana woodland over

shrublands of *Calytrix fraseri, Pericalymma ellipticum* subsp. *ellipticum* and *Xanthorrhoea preissii* over *Lomandra* spp. and *Lechenaultia stenosepala*.

SlopeGentleLandformSandy plain

Soil Colour Light brown/cream

 Soil Type
 Sand

 Litter %
 5

 Bare Ground %
 5

Fire Age 5-10 Years
Vegetation Condition Excellent
Disturbances/Impacts NIL





Species	Height (cm)	% Cover
Banksia attenuata	8	15
Banksia menziesii	8	2
Xanthorrhoea preissii	1.5	5
Eremaea pauciflora var. pauciflora	1	15
Xanthorrhoea brunonis	1	1
Phlebocarya ciliata	0.3	2
Hibbertia subvaginata	0.2	4
Acacia barbinervis subsp. borealis		+
Bossiaea eriocarpa		+
Burchardia congesta		+
Calytrix ?angulata		+
Chaetospora curvifolia		+
Conostephium pendulum		+
Conostylis juncea		+
Desmocladus flexuosus		+
Desmocladus flexuosus		+
Drosera menziesii		+
Eremaea pauciflora var. lonchophylla		+
Gompholobium tomentosum		+
Hibbertia crassifolia		+
Hovea trisperma		+
Leptospermum spinescens		+
Lomandra ?caespitosa		+
Lomandra caespitosa		+
Lyginia barbata		+
Melaleuca clavifolia		+
Patersonia occidentalis var. occidentalis		+
Pericalymma ellipticum var. ellipticum		+
Petrophile linearis		+
Philotheca spicata		+
Phyllangium paradoxum		+
Stylidium ecorne		+
Stylidium piliferum		+
Styphelia erubescens		+
Tricoryne tenella		+



#### Site C02.02

 Date
 23/11/2021

 Botanist
 MG/DR

 Quadrat Size
 10 x 10 m

**NW Corner Coordinates** 366158mE 6554317mN

**Vegetation Unit**Banksia attenuata, Banksia menziesii and Melaleuca preissiana woodland over

shrublands of *Calytrix fraseri, Pericalymma ellipticum* subsp. *ellipticum* and *Xanthorrhoea preissii* over *Lomandra* spp. and *Lechenaultia stenosepala*.

SlopeGentleLandformSandy plain

Soil Colour Light brown/cream

 Soil Type
 Sand

 Litter %
 5

 Bare Ground %
 5

Fire Age 5-10 Years
Vegetation Condition Excellent
Disturbances/Impacts NIL





Species	Height (cm)	% Cover
Banksia attenuata	8	15
Banksia menziesii	8	2
Xanthorrhoea preissii	1.5	5
Eremaea pauciflora var. pauciflora	1	15
Xanthorrhoea brunonis	1	1
Phlebocarya ciliata	0.3	2
Hibbertia subvaginata	0.2	4
Acacia barbinervis subsp. borealis		+
Bossiaea eriocarpa		+
Burchardia congesta		+
Calytrix ?angulata		+
Calytrix fraseri		+
Chaetospora curvifolia		+
Conostephium pendulum		+
Conostylis aculeata		+
Conostylis juncea		+
Desmocladus flexuosus		+
Drosera menziesii		+
Eremaea pauciflora var. lonchophylla		+
Gompholobium tomentosum		+
Hibbertia crassifolia		+
Hovea trisperma		+
Leptospermum spinescens		+
Lomandra caespitosa		+
Lyginia barbata		+
Melaleuca clavifolia		+
Mesomelaena pseudostygia		+
Patersonia occidentalis var. occidentalis		+
Pericalymma ellipticum var. ellipticum		+
Petrophile linearis		+
Philotheca spicata		+
Phyllangium paradoxum		+
Pimelea sulphurea		+
Stylidium ecorne		+
Stylidium piliferum		+
Styphelia erubescens		+
Tricoryne tenella		+
Scaevola repens		Associated
Stirlingia latifolia		Associated



#### Site C03.01

 Date
 4/10/2021

 Botanist
 JA/NK

 Quadrat Size
 10 x 10 m

**NW Corner Coordinates** 366494mE 6553985mN

**Vegetation Unit**Banksia attenuata, Banksia menziesii and Melaleuca preissiana woodland over

shrublands of *Calytrix fraseri*, *Pericalymma ellipticum* subsp. *ellipticum* and *Xanthorrhoea preissii* over *Lomandra* spp. and *Lechenaultia stenosepala*.

SlopeModerateLandformLow riseSoil ColourGrey-whiteSoil TypeSandLitter %40Bare Ground %10

Fire Age >10 Years
Vegetation Condition Excellent
Disturbances/Impacts NIL





Species	Height (cm)	% Cover
Banksia prionotes	7	35
Eucalyptus todtiana	6	10
Adenanthos cygnorum	2	3
Eremaea pauciflora var. pauciflora	1.2	40
Xanthorrhoea preissii	1.2	8
Allocasuarina humilis	1	3
Hibbertia striata	0.6	2
Hibbertia subvaginata	0.3	1
Acacia pulchella var. glaberrima		+
Acacia stenoptera		+
Alexgeorgea nitens		+
Bossiaea eriocarpa		+
Burchardia congesta		+
Calectasia narragara		+
Conostephium pendulum		+
Conostylis aurea		+
Conostylis juncea		+
Conostylis teretifolia subsp. teretifolia		+
Daviesia incrassata subsp. incrassata		+
Drosera ?erythrorhiza		+
Drosera macrantha		+
Hibbertia crassifolia		+
Hibbertia hypericoides		+
Jacksonia foliosa		+
Laxmannia ramosa		+
Lepidosperma leptostachyum		+
Leucopogon conostephioides		+
Lyginia imberbis		+
Monotaxis grandiflora var. grandiflora		+
Nuytsia floribunda		+
Patersonia occidentalis		+
Philotheca spicata		+
Podotheca gnaphalioides		+
Pterostylis sp.		+
Scaevola repens var. repens		+
Schoenus clandestinus		+
Schoenus laevigatus		+
Scholtzia ?sp. Wongonderrah (M.E. & M.R. Trudgen 12000)		+
Stirlingia latifolia		+
Stylidium neurophyllum		+
Styphelia erubescens		+
Synaphea spinulosa		+
Trachymene pilosa		+
Tricoryne elatior		+



#### Site C03.02

 Date
 23/11/2021

 Botanist
 DR/MG

 Quadrat Size
 10 x 10 m

**NW Corner Coordinates** 366494mE 6553985mN

**Vegetation Unit**Banksia attenuata, Banksia menziesii and Melaleuca preissiana woodland over

shrublands of *Calytrix fraseri*, *Pericalymma ellipticum* subsp. *ellipticum* and *Xanthorrhoea preissii* over *Lomandra* spp. and *Lechenaultia stenosepala*.

SlopeModerateLandformLow riseSoil ColourGrey-whiteSoil TypeSandLitter %40Bare Ground %10

Fire Age > 10 Years
Vegetation Condition Excellent
Disturbances/Impacts NIL





Species	Height (cm)	% Cover
Banksia prionotes	7	20
Eucalyptus todtiana	6	OH (3)
Adenanthos cygnorum	2	3
Xanthorrhoea preissii	1.2	2
Eremaea pauciflora var. pauciflora	1.2	40
Allocasuarina humilis	1	3
Hibbertia striata	0.6	2
Mesomelaena pseudostygia	0.5	3
Acacia pulchella var. glaberrima		+
Acacia stenoptera		+
Bossiaea eriocarpa		+
Burchardia congesta		+
Conostephium pendulum		+
Conostylis juncea		+
Conostylis teretifolia subsp. teretifolia		+
Daviesia incrassata subsp. incrassata		+
Drosera macrantha		+
Gompholobium tomentosum		+
Hemiandra linearis		+
Hibbertia crassifolia		+
Hibbertia hypericoides		+
Hibbertia subvaginata		+
Hovea trisperma		+
Lepidosperma leptostachyum		+
Leucopogon conostephioides		+
Lomandra hermaphrodita		+
Lyginia imberbis		+
Monotaxis grandiflora var. grandiflora		+
Patersonia occidentalis		+
Philotheca spicata		+
Scaevola repens var. repens		+
Schoenus laevigatus		+
Scholtzia ?sp. Wongonderrah (M.E. & M.R. Trudgen 12000)		+
Stylidium crossocephalum		+
Stylidium repens		+
Synaphea spinulosa		+
Tricoryne elatior		+
Tripterococcus brunonis		+
Nuytsia floribunda		Associated



#### Site C04.01

**Date** 4/10/2021 3:45:00 PM

**Botanist** MG/DR **Quadrat Size** 10 x 10 m

**NW Corner Coordinates** 366050mE 6553853mN

**Vegetation Unit** Low open forest of *Melaleuca preissiana* with scattered *Banksia littoralis* and areas

of Callitris pyramidalis over mixed shrublands of Hypocalymma angustifolium, Xanthorrhoea preissii and Kunzea micrantha subsp. micrantha and Banksia

telmatiaea over mixed dense herb/sedgeland.

Slope Flat

LandformFloodplainSoil ColourBlack brown

Soil Type Loam Litter % 90 Bare Ground % 1

Fire Age 3-5 Years
Vegetation Condition Excellent

**Disturbances/Impacts** Seasonal inundation





Species	Height (cm)	% Cover
Melaleuca rhaphiophylla	10	35
Hypocalymma angustifolium subsp. Swan Coastal Plain	2.5	15
Kunzea micrantha subsp. micrantha	2.5	15
*Aira cupaniana		+
Astartea ?affinis		+
Asteraceae sp.		+
Banksia attenuata		+
*Briza minor		+
Cotula coronopifolia		+
*Hypochaeris glabra		+
<i>Lepidosperma</i> sp.		+
Melaleuca incana subsp. incana		+
Pterostylis dilatata		+
Rhodanthe citrina		+
Siloxerus humifusus		+
*Ursinia anthemoides		+



#### Site C05.01

**Date** 4/10/2021 **Botanist** JA/NK 10 x 10 m **Quadrat Size** 

**NW Corner Coordinates** 366838mE 6553757mN

**Vegetation Unit** Low woodland of Banksia menziesii, Banksia attenuata and Eucalyptus todtiana

over open shrubland of Xanthorrhoea preissii, Eremaea spp. and Calytrix fraseri

over Hibbertia hypericoides, Melaleuca clavifolia and Mesomelaena pseudostygia.

Slope Flat Landform Low rise **Soil Colour** Grey-white Soil Type Sand Litter % 20 **Bare Ground %** 30

>10 Years Fire Age **Vegetation Condition** Excellent **Disturbances/Impacts** NIL



Species	Height (cm)	% Cover
Banksia menziesii	5	6
Banksia attenuata	1.6	1
Allocasuarina humilis	1.2	5
Eremaea pauciflora var. pauciflora	1	25
Styphelia xerophylla	0.7	10
Hibbertia hypericoides	0.5	10



Species	Height (cm)	% Cover
Acacia sessilis		+
Adenanthos cygnorum subsp. cygnorum		+
Alexgeorgea nitens		+
Bossiaea eriocarpa		+
Burchardia congesta		+
Calectasia narragara		+
Calothamnus sanguineus		+
Calytrix ?fraseri		+
Cassytha glabella forma dispar		+
Chaetospora curvifolia		+
Comesperma calymega		+
Conostephium pendulum		+
Conostylis aurea		+
Conostylis teretifolia subsp. teretifolia		+
Dampiera linearis		+
Drosera ?erythrorhiza		+
Drosera ?minutiflora		+
Drosera macrantha		+
Gompholobium tomentosum		+
Haemodorum discolor		+
Hibbertia hypericoides		+
Hibbertia striata		+
Jacksonia ?floribunda		+
Leptospermum spinescens		+
Leucopogon polymorphus		+
Melaleuca clavifolia		+
Mesomelaena pseudostygia		+
Monotaxis grandiflora var. grandiflora		+
Petrophile linearis		+
Petrophile macrostachya		+
Pimelea sulphurea		+
Schoenus clandestinus		+
Stirlingia latifolia		+
Stylidium ?schoenoides		+
Stylidium diuroides		+
Stylidium neurophyllum		+
Stylidium sp.		+
Styphelia xerophylla		+
Synaphea spinulosa		+
Acacia pulchella		Associated
Nuytsia floribunda		Associated
Xanthorrhoea preissii		Associated



#### Site C05.02

**Date** 23/11/2021 **Botanist** DR/MG 10 x 10 m **Quadrat Size** 

**NW Corner Coordinates** 366838mE 6553757mN

**Vegetation Unit** Low woodland of Banksia menziesii, Banksia attenuata and Eucalyptus todtiana

over open shrubland of Xanthorrhoea preissii, Eremaea spp. and Calytrix fraseri

over Hibbertia hypericoides, Melaleuca clavifolia and Mesomelaena pseudostygia.

Slope Flat Landform Low rise **Soil Colour** Grey-white Soil Type Sand Litter % 20 **Bare Ground %** 30

>10 Years Fire Age **Vegetation Condition** Excellent **Disturbances/Impacts** NIL



Species	Height (cm)	% Cover
Banksia menziesii	5	6
Banksia attenuata	1.6	1
Allocasuarina humilis	1.2	5
Eremaea pauciflora var. pauciflora	1	25
Styphelia xerophylla	0.7	10
Hibbertia hypericoides	0.5	10



Species	Height (cm)	% Cover
Calectasia narragara		-
Acacia sessilis		+
Adenanthos cygnorum subsp. cygnorum		+
Alexgeorgea nitens		+
Bossiaea eriocarpa		+
Burchardia congesta		+
Calothamnus sanguineus		+
Calytrix ?fraseri		+
Cassytha glabella forma dispar		+
Chaetospora curvifolia		+
Comesperma calymega		+
Conostephium pendulum		+
Conostylis aculeata		+
Conostylis aurea		+
Conostylis teretifolia subsp. teretifolia		+
Dampiera linearis		+
Drosera macrantha		+
Gompholobium tomentosum		+
Haemodorum discolor		+
Hemiandra linearis		+
Hibbertia striata		+
Hibbertia subvaginata		+
Jacksonia ?floribunda		+
Leptospermum spinescens		+
Leucopogon polymorphus		+
Melaleuca clavifolia		+
Mesomelaena pseudostygia		+
Monotaxis grandiflora var. grandiflora		+
Patersonia occidentalis		+
Petrophile linearis		+
Petrophile macrostachya		+
Pimelea sulphurea		+
Schoenus clandestinus		+
Stirlingia latifolia		+
Stylidium ?schoenoides		+
Stylidium diuroides		+
Synaphea spinulosa		+
Acacia pulchella		Associated
Nuytsia floribunda		Associated
Xanthorrhoea preissii		Associated



#### Site C06.01

**Date** 5/10/2021 8:22:00 AM

**Botanist** MG/DR **Quadrat Size** 10 x 10 m

**NW Corner Coordinates** 363393mE 6556274mN

**Vegetation Unit**Banksia attenuata, Banksia menziesii and Melaleuca preissiana woodland over

shrublands of *Calytrix fraseri*, *Pericalymma ellipticum* subsp. *ellipticum* and *Xanthorrhoea preissii* over *Lomandra* spp. and *Lechenaultia stenosepala*.

Slope Flat Landform Plain

Soil ColourGrey brownSoil TypeSandy loam

**Litter %** 60 **Bare Ground %** 0

Fire Age 3-5 Years
Vegetation Condition Excellent
Disturbances/Impacts NIL





Height (cm)	% Cover
	25
	10
-	40
	15
	10
·	+
	+
	+
	+
	+
	+
	+
	+
	+
	+
	+
	+
	+
	+
	+
	+
	+
	+
	+
	+
	+
	+
	+
	+
	+
	+
	+
	+
	+
	+
	+
	+
	+
	+
	+
	+
	+
	+
	+
	Height (cm)  8  8  2.5  1.5  1



# Site C06.02

 Date
 24/11/2021

 Botanist
 MG/DR

 Quadrat Size
 10 x 10 m

**NW Corner Coordinates** 363393mE 6556274mN

**Vegetation Unit**Banksia attenuata, Banksia menziesii and Melaleuca preissiana woodland over

shrublands of *Calytrix fraseri*, *Pericalymma ellipticum* subsp. *ellipticum* and *Xanthorrhoea preissii* over *Lomandra* spp. and *Lechenaultia stenosepala*.

Slope Flat Landform Plain

Soil ColourGrey brownSoil TypeSandy loam

**Litter %** 60 **Bare Ground %** 0

Fire Age 3-5 Years Vegetation Condition Very Good





Species	Height (cm)	% Cover
Banksia attenuata	8	10
Banksia menziesii	8	10
Calytrix fraseri	2.5	40
Xanthorrhoea preissii	1.5	15
Hypocalymma angustifolium	1	10
Acacia saligna		+
Alexgeorgea nitens		+
Banksia dallanneyi		+
Banksia ilicifolia		+
Banksia littoralis		+
Bossiaea eriocarpa		+
Conostylis juncea		+
Cyathochaeta avenacea		+
Desmocladus flexuosus		+
Drosera glanduligera		+
Drosera menziesii		+
Gompholobium tomentosum		+
Hypolaena exsulca		+
Jacksonia sternbergiana		+
Lepidosperma squamatum		+
Lomandra ?hermaphrodita		+
Lomandra caespitosa		+
Lomandra preissii		+
Melaleuca clavifolia		+
Opercularia spermacocea		+
Patersonia occidentalis var. occidentalis		+
Pericalymma ellipticum var. ellipticum		+
Phlebocarya ciliata		+
Schoenus pedicellatus		+
Stirlingia latifolia		+
Stylidium purpureum		+
Stylidium repens		+
Tricoryne elatior		+



# Site C07.01

**NW Corner Coordinates** 365679mE 6553775mN

**Vegetation Unit** Low woodland of *Banksia menziesii*, *Banksia attenuata* and *Eucalyptus todtiana* 

over open shrubland of *Xanthorrhoea preissii, Eremaea* spp. and *Calytrix fraseri* over *Hibbertia hypericoides, Melaleuca clavifolia* and *Mesomelaena pseudostygia*.

**Slope** Flat

LandformSandy plainSoil ColourGrey-whiteSoil TypeSandLitter %15Bare Ground %20

Fire Age 5-10 Years Vegetation Condition Excellent

**Disturbances/Impacts** Possible fire or dieback on banksia



Species	Height (cm)	% Cover
Banksia menziesii	5	15
Banksia attenuata	5	10
Regelia ciliata	1.1	4
Allocasuarina humilis	1.1	3
Melaleuca clavifolia	0.6	10
Styphelia xerophylla	0.6	2



Species	Height (cm)	% Cover
Mesomelaena pseudostygia	0.5	7
Scholtzia involucrata	0.4	5
Alexgeorgea nitens		+
Amphipogon turbinatus		+
Anigozanthos humilis subsp. humilis		+
Banksia ilicifolia		+
Bossiaea eriocarpa		+
Caladenia flava		+
Calectasia narragara		+
Chordifex sinuosus		+
Conostephium pendulum		+
Conostylis teretifolia subsp. teretifolia		+
Drosera ?erythrorhiza		+
Drosera ?minutiflora		+
Drosera macrantha		+
Eremaea asterocarpa		+
Eremaea pauciflora var. lonchophylla		+
Eucalyptus todtiana		+
Hibbertia crassifolia		+
Hibbertia hypericoides		+
Hibbertia striata		+
Hibbertia subvaginata		+
Leporella fimbriata		+
Leptospermum spinescens		+
Leucopogon polymorphus		+
Lyginia imberbis		+
Lysinema ?pentapetalum		+
Patersonia occidentalis		+
Petrophile linearis		+
Philotheca spicata		+
Phyllangium sp.		+
Pimelea sulphurea		+
Schoenus clandestinus		+
Stirlingia latifolia		+
Stylidium ecorne		+
Stylidium repens		+
Synaphea spinulosa		+
Tricoryne elatior		+
Verticordia nitens		+
Xanthorrhoea drummondii		+



# Site C07.02

 Date
 23/11/2021

 Botanist
 DR/MG

 Quadrat Size
 10 x 10 m

**NW Corner Coordinates** 365679mE 6553775mN

**Vegetation Unit** Low woodland of *Banksia menziesii*, *Banksia attenuata* and *Eucalyptus todtiana* 

over open shrubland of *Xanthorrhoea preissii, Eremaea* spp. and *Calytrix fraseri* over *Hibbertia hypericoides, Melaleuca clavifolia* and *Mesomelaena pseudostygia*.

**Slope** Flat

Landform Sandy plain
Soil Colour Grey-white
Soil Type Sand
Litter % 15
Bare Ground % 20

Fire Age 5-10 Years Vegetation Condition Excellent

**Disturbances/Impacts** Possible fire or dieback on banksia



Species	Height (cm)	% Cover
Banksia menziesii	5	15
Banksia attenuata	5	10
Regelia ciliata	1.1	4
Allocasuarina humilis	1.1	3
Melaleuca clavifolia	0.6	10
Styphelia xerophylla	0.6	2



Species	Height (cm)	% Cover
Mesomelaena pseudostygia	0.5	7
Scholtzia involucrata	0.4	5
Caladenia flava		<u> </u>
Alexgeorgea nitens		+
Amphipogon turbinatus		+
Anigozanthos humilis subsp. humilis		+
Austrostipa macalpinei		+
Banksia ilicifolia		+
Bossiaea eriocarpa		+
Calectasia narragara		+
Chordifex sinuosus		+
Comesperma virgatum		+
Conostephium pendulum		+
Conostylis setigera subsp. setigera		+
Conostylis teretifolia subsp. teretifolia		+
Drosera eneabba		+
Drosera macrantha		+
Eremaea asterocarpa		+
Eremaea pauciflora var. lonchophylla		+
Gompholobium tomentosum		+
Haemodorum spicatum		+
Hibbertia hypericoides		+
Hibbertia striata		+
Hibbertia subvaginata		+
Jacksonia sternbergiana		+
Leptospermum spinescens		+
Leucopogon polymorphus		+
Lyginia imberbis		+
Lysinema ?pentapetalum		+
Patersonia occidentalis		+
Petrophile linearis		+
Philotheca spicata		+
Phyllangium sp.		+
Pimelea sulphurea		+
Schoenus clandestinus		+
Schoenus curvifolius		+
Stirlingia latifolia		+
Stylidium repens		+
Synaphea spinulosa		+
Tricoryne elatior		+
Verticordia nitens		+
Xanthorrhoea drummondii		+
Eucalyptus todtiana		Associated



# Site C08.01

 Date
 5/10/2021

 Botanist
 MG/DR

 Quadrat Size
 10 x 10 m

**NW Corner Coordinates** 363209mE 6556592mN

**Vegetation Unit** Low open forest of *Melaleuca preissiana* with scattered *Banksia littoralis* and areas

of Callitris pyramidalis over mixed shrublands of Hypocalymma angustifolium, Xanthorrhoea preissii and Kunzea micrantha subsp. micrantha and Banksia

telmatiaea over mixed dense herb/sedgeland.

Slope Flat

LandformFloodplainSoil ColourGrey brownSoil TypeSandy loam

**Litter %** 5 **Bare Ground %** 1





Species	Height (cm)	% Cover
Melaleuca preissiana	10	15
Banksia littoralis	8	5
Banksia telmatiaea	1.5	65
Phlebocarya ciliata	0.5	10
Cyathochaeta avenacea	0.5	5
Acacia applanata		+
Acacia saligna		+
*Aira cupaniana		+
Banksia dallanneyi var. dallanneyi		+
Burchardia congesta		+
Chamaescilla corymbosa		+
Conostylis juncea		+
Desmocladus flexuosus		+
Drosera glanduligera		+
*Gladiolus caryophyllaceus		+
Hakea sulcata		+
Hakea varia		+
Hydrocotyle tetragonocarpa		+
Hypocalymma angustifolium subsp. Swan Coastal Plain		+
*Hypochaeris glabra		+
Hypolaena exsulca		+
Jacksonia furcellata		+
Lomandra ?caespitosa		+
Phyllangium paradoxum		+
Schoenus caespititius		+
Schoenus pedicellatus		+
Siloxerus filifolius		+
Stylidium ecorne		+
Stylidium purpureum		+
Stylidium repens		+
Trachymene pilosa		+
*Ursinia anthemoides		+
Wahlenbergia gracilenta		+
Waitzia suaveolens var. suaveolens		+



# Site C09.01

 Date
 5/10/2021

 Botanist
 JA/NK

 Quadrat Size
 10 x 10 m

**NW Corner Coordinates** 365626mE 6554048mN

**Vegetation Unit** Low open forest of *Melaleuca preissiana* with scattered *Banksia littoralis* and areas

of Callitris pyramidalis over mixed shrublands of Hypocalymma angustifolium, Xanthorrhoea preissii and Kunzea micrantha subsp. micrantha and Banksia

telmatiaea over mixed dense herb/sedgeland.

Slope Flat Landform Wetland

Soil Colour Dark grey-brown/black

Soil Type Sandy peat/silt

**Litter %** 15 **Bare Ground %** 20

Fire Age >10 Years

**Vegetation Condition** Very Good-Excellent

**Disturbances/Impacts** A few weeds

#### NO REPRESENTATIVE PHOTO

Species	Height (cm)	% Cover
Melaleuca preissiana	12	60
Kunzea glabrescens	0.8	10
Hypocalymma angustifolium	0.5	25
Xanthorrhoea preissii	1	8
*Aira caryophyllea		+
Banksia dallanneyi var. dallanneyi		+
Banksia prionotes		+
Centrolepis alepyroides		+
Dillwynia dillwynioides		+
Drosera glanduligera		+
Elythranthera brunonis		+
*Hypochaeris glabra		+
Hypolaena exsulca		+
<i>Melaleuca</i> sp.		+
Phlebocarya ciliata		+
Pterostylis recurva		+
Rhodanthe citrina		+
Siloxerus humifusus		+
Thelymitra benthamiana		+
Trachymene pilosa		+
*Ursinia anthemoides		+
*Vulpia bromoides		+
Wahlenbergia gracilenta		+
Xanthosia huegelii		+



Banksia littoralis	Associated
Hakea varia	Associated



# Site C10.01

 Date
 5/10/2021

 Botanist
 MG/DR

 Quadrat Size
 10 x 10 m

**NW Corner Coordinates** 363076mE 6556926mN

**Vegetation Unit** Low woodland of *Banksia menziesii*, *Banksia attenuata* and *Eucalyptus todtiana* 

over open shrubland of *Xanthorrhoea preissii, Eremaea* spp. and *Calytrix fraseri* over *Hibbertia hypericoides, Melaleuca clavifolia* and *Mesomelaena pseudostygia*.

Slope Flat Landform Plain

Soil Colour Light brown/grey

 Soil Type
 Sand

 Litter %
 15

 Bare Ground %
 0

Fire Age 5-10 Years

**Vegetation Condition** Very Good-Excellent

**Disturbances/Impacts** Poterntial dieback nearby, some dead banksias outside quadrat





Species	Height (cm)	% Cover
Eucalyptus todtiana	10	15
Banksia attenuata	8	1
Banksia menziesii	8	1
Calytrix fraseri	2	2
Xanthorrhoea preissii	1.5	15
Melaleuca sp.	0.3	5
Bossiaea eriocarpa	0.2	10
Alexgeorgea nitens		+
Austrostipa compressa		+
Burchardia congesta		+
Caladenia flava		+
Calytrix ?flavescens		+
Conostephium pendulum		+
Dampiera linearis		+
Drosera erythrorhiza		+
Drosera menziesii		+
Elythranthera brunonis		+
Eremaea sp.		+
Hibbertia crassifolia		+
Hibbertia subvaginata		+
Jacksonia sternbergiana		+
Leucopogon conostephioides		+
Lomandra ?hermaphrodita		+
Lomandra caespitosa		+
Neurachne alopecuroidea		+
Patersonia occidentalis var. occidentalis		+
Petrophile linearis		+
Phlebocarya ciliata		+
Pterostylis recurva		+
Schoenus unispiculatus		+
Stirlingia latifolia		+
Stylidium ecorne		+
Stylidium repens		+
<i>Thelymitra</i> sp.		+
Thysanotus thyrsoideus		+
Trachymene pilosa		+
Tricoryne tenella		+



# Site C10.02

 Date
 23/11/2021 1

 Botanist
 MG/DR

 Quadrat Size
 10 x 10 m

**NW Corner Coordinates** 363076mE 6556926mN

**Vegetation Unit** Low woodland of *Banksia menziesii*, *Banksia attenuata* and *Eucalyptus todtiana* 

over open shrubland of *Xanthorrhoea preissii, Eremaea* spp. and *Calytrix fraseri* over *Hibbertia hypericoides, Melaleuca clavifolia* and *Mesomelaena pseudostygia*.

Slope Flat Landform Plain

Soil Colour Light brown/grey

 Soil Type
 Sand

 Litter %
 15

 Bare Ground %
 0

Fire Age 5-10 Years Vegetation Condition Very Good

**Disturbances/Impacts** Poterntial dieback nearby, some dead banksias outside quadrat





Species	Height (cm)	% Cover
Eucalyptus todtiana	10	15
Banksia attenuata	8	1
Banksia menziesii	8	1
Calytrix fraseri	2	2
Xanthorrhoea preissii	1.5	15
Melaleuca sp.	0.3	5
Bossiaea eriocarpa	0.2	10
Alexgeorgea nitens		+
Austrostipa compressa		+
Burchardia congesta		+
Conostephium pendulum		+
Dampiera linearis		+
Drosera erythrorhiza		+
Eremaea sp.		+
Gompholobium tomentosum		+
Hibbertia crassifolia		+
Hibbertia subvaginata		+
Jacksonia sternbergiana		+
Leucopogon conostephioides		+
Lepidosperma pubisquameum		+
Lomandra ?hermaphrodita		+
Lomandra caespitosa		+
Patersonia occidentalis var. occidentalis		+
Petrophile linearis		+
Phlebocarya ciliata		+
Phyllangium paradoxum		+
Schoenus unispiculatus		+
Stirlingia latifolia		+
Tricoryne tenella		+
Waitzia suaveolens var. suaveolens		+



# Site C11.01

 Date
 5/10/2021

 Botanist
 JA/NK

 Quadrat Size
 10 x 10 m

**NW Corner Coordinates** 364709mE 6554024mN

**Vegetation Unit** Low open woodland of *Melaleuca rhaphiophylla* over shrubland of *Kunzea* 

glabrescens, Melaleuca viminea subsp. viminea and Melaleuca teretifolia over

mixed low Cyperaceae sedgelands and \*Hypochaeris glabra.

Slope Flat Landform Wetland

Soil Colour Dark grey-brown/black

Soil Type Sandy peat/silt

**Litter %** 20 **Bare Ground %** 2

Fire Age >10 Years

**Vegetation Condition** Degraded-Good

**Disturbances/Impacts** Possible grazing and weeds





Species	Height (cm)	% Cover
Melaleuca teretifolia	1.5	40
*Avena fatua	0.4	1
Schoenus laevigatus	0.2	30
*Hypochaeris glabra	0.15	15
*Arctotheca calendula		+
*Bromus hordeaceus		+
*Erigeron bonariensis		+
*Erodium botrys		+
*Gladiolus sp.		+
*Petrorhagia dubia		+
*Sonchus oleraceus		+
*Trifolium dubium		+
*Trifolium sp.		+
*Vulpia bromoides		+
*Briza maxima		Associated
*Eragrostis curvula		Associated
Hakea varia		Associated
*Lysimachia arvensis		Associated
*Ursinia anthemoides		Associated



# Site C12.01

 Date
 5/10/2021

 Botanist
 MG/DR

 Quadrat Size
 10 x 10 m

**NW Corner Coordinates** 363535mE 6556947mN

**Vegetation Unit** Low open woodland of *Melaleuca preissiana*, *Banksia menziesii* and *Banksia* 

attenuata over shrublands of Banksia incana, Calytrix fraseri and Adenanthos

cygnorum subsp. cygnorum over mixed low sparse herb/sedgeland.

Slope Flat Landform Plain

Soil Colour Light brown

 Soil Type
 Sand

 Litter %
 10

 Bare Ground %
 10





Species	Height (cm)	% Cover
Banksia menziesii	8	10
Banksia attenuata	8	5
Melaleuca preissiana	3	2
Adenanthos cygnorum subsp. cygnorum	2	20
Calytrix fraseri	1.5	50
Banksia dallanneyi		+
Chaetospora curvifolia		+
Conostylis juncea		+
Conostylis sp. 2		+
Drosera closterostigma		+
Drosera menziesii		+
Elythranthera brunonis		+
Euchilopsis linearis		+
Gompholobium tomentosum		+
Hypolaena exsulca		+
Jacksonia sternbergiana		+
Leucopogon conostephioides		+
Lyginia imberbis		+
Melaleuca clavifolia		+
Patersonia occidentalis var. occidentalis		+
Pericalymma ellipticum var. ellipticum		+
Phlebocarya ciliata		+
Phyllangium paradoxum		+
Stirlingia latifolia		+
Stylidium araeophyllum		+
Stylidium repens		+



# Site C12.02

 Date
 23/11/2021

 Botanist
 MG/DR

 Quadrat Size
 10 x 10 m

**NW Corner Coordinates** 363535mE 6556947mN

**Vegetation Unit** Low open woodland of *Melaleuca preissiana, Banksia menziesii* and *Banksia* 

attenuata over shrublands of Banksia incana, Calytrix fraseri and Adenanthos

cygnorum subsp. cygnorum over mixed low sparse herb/sedgeland.

Slope Flat Landform Plain

Soil Colour Light brown

 Soil Type
 Sand

 Litter %
 10

 Bare Ground %
 10





Species	Height (cm)	% Cover
Banksia attenuata	8	10
Banksia menziesii	8	10
Melaleuca preissiana	3	2
Adenanthos cygnorum subsp. cygnorum	2	20
Calytrix fraseri	1.5	50
?Aotus sp.		+
Austrostipa compressa		+
Banksia dallanneyi		+
Chaetospora curvifolia		+
Conostylis juncea		+
Conostylis sp. 2		+
Conostylis setigera		+
Dillwynia sp.		+
Drosera closterostigma		+
Elythranthera brunonis		+
Euchilopsis linearis		+
Gompholobium tomentosum		+
Hypolaena exsulca		+
Jacksonia sternbergiana		+
Leucopogon conostephioides		+
Lyginia imberbis		+
Melaleuca clavifolia		+
Patersonia occidentalis var. occidentalis		+
Phlebocarya ciliata		+
Phyllangium paradoxum		+
Stirlingia latifolia		+
Stylidium araeophyllum		+
Stylidium repens		+
Verticordia nitens		+



# Site C13.01

 Date
 5/10/2021

 Botanist
 JA/NK

 Quadrat Size
 10 x 10 m

**NW Corner Coordinates** 364667mE 6553820mN

**Vegetation Unit** Low open woodland of *Melaleuca preissiana, Banksia menziesii* and *Banksia* 

attenuata over shrublands of Banksia incana, Calytrix fraseri and Adenanthos

cygnorum subsp. cygnorum over mixed low sparse herb/sedgeland.

Slope Flat

LandformSandy plainSoil ColourGrey-whiteSoil TypeSandLitter %45

Litter % 45
Bare Ground % 15





Species	Height (cm)	% Cover
Melaleuca preissiana	6	20
Banksia attenuata	6	6
Jacksonia furcellata	3	4
Banksia ?laricina	2.3	20
Pericalymma ellipticum subsp. indet	0.9	1
Calytrix fraseri	0.7	2
Lyginia imberbis	0.7	2
Leptocarpus coangustatus	0.5	1
Phlebocarya ciliata	0.4	5
Stylidium repens	0.10	3
Acacia pulchella var. glaberrima		+
Gompholobium sp.		+
Hibbertia subvaginata		+
Hypolaena exsulca		+
Leucopogon polymorphus		+
Opercularia vaginata		+
Pterostylis sp.		+



# Site C14.01

 Date
 5/10/2021

 Botanist
 MG/DR

 Quadrat Size
 10 x 10 m

**NW Corner Coordinates** 363966mE 6556789mN

**Vegetation Unit** Low open woodland of *Melaleuca preissiana, Banksia menziesii* and *Banksia* 

attenuata over shrublands of Banksia incana, Calytrix fraseri and Adenanthos

cygnorum subsp. cygnorum over mixed low sparse herb/sedgeland.

Slope Flat Landform Plain

Soil Colour Light brown

Soil Type Loam Litter % 10 Bare Ground % 0





Species	Height (cm)	% Cover
Melaleuca preissiana	10	2
Banksia incana	2	90
Austrostipa macalpinei		+
Banksia dallanneyi var. dallanneyi		+
Cyathochaeta avenacea		+
Euchilopsis linearis		+
Hyalosperma cotula		+
Hypolaena exsulca		+
Leucopogon polymorphus		+
Lomandra ?caespitosa		+
Pericalymma ellipticum var. ellipticum		+
Stylidium repens		+
Xanthorrhoea preissii		+



# Site C15.01

Fire Age

 Date
 5/10/2021

 Botanist
 JA/NK

 Quadrat Size
 10 x 10 m

**NW Corner Coordinates** 365744mE 6554663mN

**Vegetation Unit** Low woodland of *Banksia menziesii*, *Banksia attenuata* and *Eucalyptus todtiana* 

over open shrubland of Xanthorrhoea preissii, Eremaea spp. and Calytrix fraseri over Hibbertia hypericoides, Melaleuca clavifolia and Mesomelaena pseudostygia.

Slope Gentle
Landform Sandy plain
Soil Colour Grey-white
Soil Type Sand
Litter % 40

**Bare Ground %** 5

**Vegetation Condition** Very Good-Excellent

**Disturbances/Impacts** A few weeds and animal diggings looks like feral pig

>10 Years





Species	Height (cm)	% Cover
Eucalyptus todtiana	8	20
Banksia menziesii	6	7
Banksia attenuata	5	6
Xanthorrhoea preissii	1.8	15
Phlebocarya ciliata	0.4	10
Hibbertia subvaginata	0.4	4
Alexgeorgea nitens		+
Austrostipa compressa		+
Bossiaea eriocarpa		+
Burchardia congesta		+
Caladenia flava		+
Conostephium pendulum		+
Drosera ?erythrorhiza		+
Drosera macrantha		+
Elythranthera brunonis		+
Hibbertia hypericoides		+
Leporella fimbriata		+
Leptospermum spinescens		+
Lomandra caespitosa		+
Lyginia barbata		+
Lyginia imberbis		+
Melaleuca clavifolia		+
Opercularia hirsuta		+
Opercularia vaginata		+
Patersonia occidentalis		+
Petrophile linearis		+
Philotheca spicata		+
Phyllangium sp.		+
Podotheca gnaphalioides		+
Pyrorchis nigricans		+
Stirlingia latifolia		+
Stylidium ?perpusillum		+
Stylidium araeophyllum		+
Stylidium sp.		+
Styphelia conostephioides		+
Trachymene pilosa		+
*Ursinia anthemoides		+



# Site C15.02

 Date
 23/11/2021

 Botanist
 JA/NK

 Quadrat Size
 10 x 10 m

**NW Corner Coordinates** 365744mE 6554663mN

**Vegetation Unit** Low woodland of *Banksia menziesii*, *Banksia attenuata* and *Eucalyptus todtiana* 

over open shrubland of *Xanthorrhoea preissii, Eremaea* spp. and *Calytrix fraseri* over *Hibbertia hypericoides, Melaleuca clavifolia* and *Mesomelaena pseudostygia*.

SlopeGentleLandformSandy plainSoil ColourGrey-whiteSoil TypeSandLitter %40Bare Ground %5

Fire Age >10 Years

**Vegetation Condition** Very Good-Excellent

**Disturbances/Impacts** A few weeds and animal diggings looks like feral pig

#### NO REPRESENTATIVE PHOTO

Species	Height (cm)	% Cover
Eucalyptus todtiana	8	20
Banksia menziesii	6	7
Banksia attenuata	5	6
Xanthorrhoea preissii	1.8	15
Hibbertia subvaginata	0.4	4
Phlebocarya ciliata	0.4	10
Acacia stenoptera		+
Alexgeorgea nitens		+
Austrostipa compressa		+
Bossiaea eriocarpa		+
Burchardia congesta		+
Cassytha racemosa		+
Conostephium pendulum		+
Conostylis setigera		+
Drosera macrantha		+
Elythranthera brunonis		+
Gompholobium tomentosum		+
Hibbertia hypericoides		+
Leporella fimbriata		+
Lepidosperma leptostachyum		+
Leptospermum spinescens		+
Lomandra caespitosa		+
Lomandra hermaphrodita		+
Lyginia barbata		+



+
+
+
+
+
+
+
+
+
+
+
+
+
+



# Site C16.01

 Date
 5/10/2021

 Botanist
 MG/DR

 Quadrat Size
 10 x 10 m

**NW Corner Coordinates** 364301mE 6556765mN

**Vegetation Unit** Low woodland of *Banksia menziesii*, *Banksia attenuata* and *Eucalyptus todtiana* 

over open shrubland of *Xanthorrhoea preissii, Eremaea* spp. and *Calytrix fraseri* over *Hibbertia hypericoides, Melaleuca clavifolia* and *Mesomelaena pseudostygia*.

Slope Flat Landform Plain

Soil Colour Light brown/grey

 Soil Type
 Sand

 Litter %
 15

 Bare Ground %
 10





Species	Height (cm)	% Cover
Banksia attenuata	8	10
Banksia menziesii	8	5
Melaleuca preissiana	8	5
Calytrix fraseri	2	30
Xanthorrhoea preissii	1.5	10
Bossiaea eriocarpa	0.3	2
Leucopogon polymorphus	0.3	2
Phlebocarya ciliata	0.2	2
Burchardia congesta		+
Conostephium pendulum		+
Conostylis juncea		+
Cyathochaeta avenacea		+
Desmocladus flexuosus		+
Drakaea glyptodon		+
Drosera glanduligera		+
Drosera menziesii		+
Eremaea pauciflora var. pauciflora		+
Gompholobium tomentosum		+
Hypocalymma angustifolium subsp. Swan Coastal Plain		+
Leucopogon cinereus		+
Lomandra caespitosa		+
Lyginia barbata		+
Opercularia spermacocea		+
Patersonia occidentalis var. occidentalis		+
Philotheca spicata		+
Stylidium ecorne		+
Stylidium miniatum		+
Stylidium repens		+
<i>Thelymitra</i> sp.		+
Thysanotus thyrsoideus		+
Verticordia nitens		+



# Site C16.02

 Date
 23/11/2021

 Botanist
 MG/DR

 Quadrat Size
 10 x 10 m

**NW Corner Coordinates** 364301mE 6556765mN

**Vegetation Unit**Banksia attenuata, Banksia menziesii and Melaleuca preissiana woodland over

shrublands of *Calytrix fraseri*, *Pericalymma ellipticum* subsp. *ellipticum* and *Xanthorrhoea preissii* over *Lomandra* spp. and *Lechenaultia stenosepala*.

Slope Flat Landform Plain

Soil Colour Light brown/grey

 Soil Type
 Sand

 Litter %
 15

 Bare Ground %
 10

Fire Age 5-10 Years Vegetation Condition Very Good

**Disturbances/Impacts** NIL





Species	Height (cm)	% Cover
Banksia menziesii	8	5
Melaleuca preissiana	8	5
Banksia attenuata	8	10
Calytrix fraseri	2	30
Xanthorrhoea preissii	1.5	10
Bossiaea eriocarpa	0.3	2
Leucopogon polymorphus	0.3	2
Philotheca spicata	0.2	2
Cyathochaeta avenacea		-
Conostephium pendulum		+
Conostylis juncea		+
Desmocladus flexuosus		+
Drakaea glyptodon		+
Eremaea pauciflora var. pauciflora		+
Gompholobium tomentosum		+
Hibbertia subvaginata		+
Hypocalymma angustifolium subsp. Swan Coastal Plain		+
Leucopogon cinereus		+
Lomandra caespitosa		+
Lyginia barbata		+
Opercularia spermacocea		+
Patersonia occidentalis var. occidentalis		+
Phlebocarya ciliata		+
Stylidium miniatum		+
Stylidium piliferum		+
Stylidium repens		+
Thelymitra sp.		+
Thysanotus sp.		+
Thysanotus thyrsoideus		+



# Site C17.01

 Date
 5/10/2021

 Botanist
 JA/NK

 Quadrat Size
 10 x 10 m

**NW Corner Coordinates** 365890mE 6555261mN

**Vegetation Unit** Low open woodland of *Melaleuca rhaphiophylla* over shrubland of *Kunzea* 

glabrescens, Melaleuca viminea subsp. viminea and Melaleuca teretifolia over

mixed low Cyperaceae sedgelands and \*Hypochaeris glabra.

Slope Flat Landform Wetland

Soil ColourGrey-white-orangeSoil TypeSandy peat/silt

**Litter %** 30 **Bare Ground %** 15

Fire Age >10 Years

**Vegetation Condition** Very Good-Excellent

**Disturbances/Impacts** A few weeds





Species	Height (cm)	% Cover
Melaleuca rhaphiophylla	2.2	2
Adenanthos cygnorum	1.6	2
Banksia telmatiaea	0.9	20
Cyperaceae sp. 2	0.6	10
Lyginia imberbis	0.6	10
Phlebocarya ciliata	0.2	2
Banksia dallanneyi	0.15	5
Cassytha glabella forma dispar		+
Chaetanthus aristatus		+
Drosera ?minutiflora		+
Hakea sulcata		+
Hakea varia		+
Hibbertia hypericoides		+
Hibbertia stellaris		+
*Hypochaeris glabra		+
Kunzea glabrescens		+
Leptocarpus coangustatus		+
Melaleuca viminea subsp. viminea		+
Pericalymma ellipticum subsp. indet		+
Petrophile semifurcata		+
*Petrorhagia dubia		+
Podotheca gnaphalioides		+
Styphelia xerophylla		+
*Ursinia anthemoides		+
Verticordia ?lindleyi		+
Verticordia densiflora var. densiflora		+
Melaleuca preissiana		Associated



# Site C18.01

 Date
 6/10/2021

 Botanist
 MG/DR

 Quadrat Size
 10 x 10 m

**NW Corner Coordinates** 366975mE 6556688mN

**Vegetation Unit**Banksia attenuata, Banksia menziesii and Melaleuca preissiana woodland over

shrublands of *Calytrix fraseri, Pericalymma ellipticum* subsp. *ellipticum* and *Xanthorrhoea preissii* over *Lomandra* spp. and *Lechenaultia stenosepala*.

Slope Flat Landform Plain

Soil Colour Light brown

Soil Type Sand Litter % 15 Bare Ground % 2

Fire Age >10 Years Vegetation Condition Very Good

**Disturbances/Impacts** Dead wood around... upper story healthy, fire? natural senescense?





Species	Height (cm)	% Cover
Banksia prionotes	7	15
Banksia attenuata	7	5
Nuytsia floribunda	6	3
Xanthorrhoea preissii	1.5	10
Adenanthos cygnorum subsp. cygnorum	1.5	5
Lechenaultia stenosepala	0.5	20
Alexgeorgea nitens		+
Bossiaea eriocarpa		+
Conostephium pendulum		+
Dampiera linearis		+
Eremaea fimbriata		+
Hibbertia subvaginata		+
Jacksonia sternbergiana		+
Patersonia occidentalis var. occidentalis		+
Schoenus caespititius		+
Scholtzia sp.		+
Stirlingia latifolia		+



# Site C18.02

 Date
 24/11/2021

 Botanist
 MG/DR

 Quadrat Size
 10 x 10 m

**NW Corner Coordinates** 366975mE 6556688mN

**Vegetation Unit**Banksia attenuata, Banksia menziesii and Melaleuca preissiana woodland over

shrublands of *Calytrix fraseri, Pericalymma ellipticum* subsp. *ellipticum* and *Xanthorrhoea preissii* over *Lomandra* spp. and *Lechenaultia stenosepala*.

Slope Flat Landform Plain

Soil Colour Light brown

 Soil Type
 Sand

 Litter %
 15

 Bare Ground %
 2

Fire Age >10 Years Vegetation Condition Very Good

**Disturbances/Impacts** Dead wood around... upper story healthy, fire? natural senescense?





Species	Height (cm)	% Cover
Banksia attenuata	7	5
Banksia prionotes	7	15
Nuytsia floribunda	6	3
Adenanthos cygnorum subsp. cygnorum	1.5	5
Xanthorrhoea preissii	1.5	10
Lechenaultia stenosepala	0.5	20
Alexgeorgea nitens		+
Bossiaea eriocarpa		+
Conostephium pendulum		+
Dampiera linearis		+
Drosera eneabba		+
Eremaea fimbriata		+
Gonocarpus pithyoides		+
Hibbertia crassifolia		+
Hibbertia subvaginata		+
Hovea trisperma		+
Jacksonia sternbergiana		+
Lomandra hermaphrodita		+
Patersonia occidentalis var. occidentalis		+
Schoenus caespitosus		+
<i>Scholtzia</i> sp.		+
Stirlingia latifolia		+
Stylidium crossocephalum		+
Kunzea glabrescens		Associated



# Site C19.01

 Date
 5/10/2021

 Botanist
 JA/NK

 Quadrat Size
 10 x 10 m

**NW Corner Coordinates** 365871mE 6556097mN

**Vegetation Unit**Banksia attenuata, Banksia menziesii and Melaleuca preissiana woodland over

shrublands of *Calytrix fraseri, Pericalymma ellipticum* subsp. *ellipticum* and *Xanthorrhoea preissii* over *Lomandra* spp. and *Lechenaultia stenosepala*.

Slope Gentle
Landform Sandy plain
Soil Colour Grey-white
Soil Type Sand
Litter % 30
Bare Ground % 5

Fire Age >10 Years
Vegetation Condition Excellent
Disturbances/Impacts NIL





Species	Height (cm)	% Cover
Banksia attenuata	8	25
Banksia menziesii	7	8
Nuytsia floribunda	6	6
Adenanthos cygnorum	2	15
Xanthorrhoea preissii	1.6	25
Banksia ?laricina	1.4	3
Melaleuca clavifolia	0.8	2
Hibbertia hypericoides	0.5	1
Amphipogon turbinatus		+
Banksia dallanneyi		+
Bossiaea eriocarpa		+
Burchardia congesta		+
Chaetospora curvifolia		+
Conostephium pendulum		+
Conostylis juncea		+
Dampiera linearis		+
Desmocladus fasciculatus		+
Drosera macrantha		+
Eremaea pauciflora var. lonchophylla		+
Hibbertia striata		+
Hibbertia subvaginata		+
Leptospermum spinescens		+
Lyginia barbata		+
Mesomelaena pseudostygia		+
Patersonia occidentalis		+
Scholtzia involucrata		+
Stirlingia latifolia		+
<i>Stylidium</i> sp.		+



# Site C19.02

 Date
 23/11/2021

 Botanist
 DR/MG

 Quadrat Size
 10 x 10 m

**NW Corner Coordinates** 365871mE 6556097mN

**Vegetation Unit**Banksia attenuata, Banksia menziesii and Melaleuca preissiana woodland over

shrublands of *Calytrix fraseri*, *Pericalymma ellipticum* subsp. *ellipticum* and *Xanthorrhoea preissii* over *Lomandra* spp. and *Lechenaultia stenosepala*.

Slope Gentle
Landform Sandy plain
Soil Colour Grey-white
Soil Type Sand
Litter % 30
Bare Ground % 5

Fire Age > 10 Years
Vegetation Condition Excellent
Disturbances/Impacts NIL





Species	Height (cm)	% Cover
Banksia attenuata	8	25
Banksia menziesii	7	8
Nuytsia floribunda	6	6
Adenanthos cygnorum	2	15
Xanthorrhoea preissii	1.6	25
Banksia ?laricina	1.4	3
Melaleuca clavifolia	0.8	2
Hibbertia hypericoides	0.5	1
Amphipogon turbinatus		+
Banksia dallanneyi		+
Bossiaea eriocarpa		+
Burchardia congesta		+
Chaetospora curvifolia		+
Conostephium pendulum		+
Conostylis juncea		+
Conostylis setigera		+
Dampiera linearis		+
Desmocladus fasciculatus		+
Drosera macrantha		+
Eremaea pauciflora var. lonchophylla		+
Hibbertia crassifolia		+
Hibbertia striata		+
Hibbertia subvaginata		+
Leptospermum spinescens		+
Mesomelaena pseudostygia		+
Opercularia vaginata		+
Patersonia occidentalis		+
Scholtzia involucrata		+
Stirlingia latifolia		+
Stylidium repens		+
Tricoryne tenella		+



# Site C20.01

 Date
 6/10/2021

 Botanist
 MG/DR

 Quadrat Size
 10 x 10 m

**NW Corner Coordinates** 366681mE 6556736mN

**Vegetation Unit**Banksia attenuata, Banksia menziesii and Melaleuca preissiana woodland over

shrublands of *Calytrix fraseri*, *Pericalymma ellipticum* subsp. *ellipticum* and *Xanthorrhoea preissii* over *Lomandra* spp. and *Lechenaultia stenosepala*.

Slope Flat Landform Plain

**Soil Colour** Grey brown

 Soil Type
 Sand

 Litter %
 30

 Bare Ground %
 15

Fire Age >10 Years
Vegetation Condition Excellent

**Disturbances/Impacts** Bit of dead wood around, upper story healthy, natural senescence?





Species	Height (cm)	% Cover
Banksia littoralis	6	10
Banksia attenuata	6	5
Kunzea glabrescens	2.5	15
Adenanthos cygnorum subsp. cygnorum	2.5	5
Scholtzia sp.	0.5	3
Styphelia xerophylla	0.5	2
Austrostipa compressa		+
Bossiaea eriocarpa		+
Caesia sp.		+
Crassula colorata var. colorata		+
Dampiera linearis		+
Drosera closterostigma		+
Hibbertia subvaginata		+
Hovea trisperma		+
*Hypochaeris glabra		+
Isolepis marginata		+
Jacksonia sternbergiana		+
Lechenaultia stenosepala		+
Leucopogon polymorphus		+
Levenhookia sp.		+
Lomandra caespitosa		+
Melaleuca seriata		+
Patersonia occidentalis var. occidentalis		+
Phyllangium paradoxum		+
Podotheca chrysantha		+
Schoenus caespititius		+
Siloxerus filifolius		+
Styphelia ?propinqua		+
Trachymene pilosa		+
*Ursinia anthemoides		+
*Wahlenbergia capensis		+
Waitzia suaveolens var. suaveolens		+



# Site C20.02

 Date
 24/11/2021

 Botanist
 MG/DR

 Quadrat Size
 10 x 10 m

**NW Corner Coordinates** 366681mE 6556736mN

**Vegetation Unit**Banksia attenuata, Banksia menziesii and Melaleuca preissiana woodland over

shrublands of *Calytrix fraseri*, *Pericalymma ellipticum* subsp. *ellipticum* and *Xanthorrhoea preissii* over *Lomandra* spp. and *Lechenaultia stenosepala*.

Slope Flat Landform Plain

**Soil Colour** Grey brown

 Soil Type
 Sand

 Litter %
 30

 Bare Ground %
 15

Fire Age >10 Years
Vegetation Condition Excellent

**Disturbances/Impacts** Bit of dead wood around, upper story healthy, natural senescence?





Species	Height (cm)	% Cover
Banksia littoralis	6	10
Banksia attenuata	6	5
Kunzea glabrescens	2.5	15
Adenanthos cygnorum subsp. cygnorum	2.5	5
Melaleuca seriata	0.5	3
Styphelia xerophylla	0.5	2
Austrostipa compressa		+
Bossiaea eriocarpa		+
Caesia sp.		+
Crassula colorata var. colorata		+
Dampiera linearis		+
Hibbertia subvaginata		+
Hovea trisperma		+
*Hypochaeris glabra		+
Jacksonia sternbergiana		+
Lechenaultia stenosepala		+
Leucopogon polymorphus		+
<i>Levenhookia</i> sp.		+
Lomandra caespitosa		+
Patersonia occidentalis var. occidentalis		+
Phyllangium paradoxum		+
Podotheca chrysantha		+
Schoenus caespitosus		+
Scholtzia sp.		+
Siloxerus filifolius		+
Stirlingia latifolia		+
Stylidium octomaculata		+
Styphelia ?propingua		+
Trachymene pilosa		+
*Ursinia anthemoides		+
*Wahlenbergia capensis		+
Waitzia suaveolens var. suaveolens		+
Xanthorrhoea preissii		+



# Site C21.01

 Date
 5/10/2021

 Botanist
 JA/NK

 Quadrat Size
 10 x 10 m

**NW Corner Coordinates** 365428mE 6556275mN

**Vegetation Unit** Low woodland of *Banksia menziesii*, *Banksia attenuata* and *Eucalyptus todtiana* 

over open shrubland of *Xanthorrhoea preissii, Eremaea* spp. and *Calytrix fraseri* over *Hibbertia hypericoides, Melaleuca clavifolia* and *Mesomelaena pseudostygia*.

**Slope** Flat

Landform Sandy plain
Soil Colour Grey-white
Soil Type Sand
Litter % 40
Bare Ground % 5

Fire Age >10 Years Vegetation Condition Very Good

**Disturbances/Impacts** Possible dieback in this area





Species	Height (cm)	% Cover
Eucalyptus todtiana	8	15
Banksia ilicifolia	6	1
Banksia attenuata	5	5
Calytrix fraseri	2	10
Leucopogon polymorphus	0.7	2
Scholtzia involucrata	0.5	8
Schoenus laevigatus	0.5	5
Melaleuca clavifolia	0.5	3
Stirlingia latifolia	0.5	2
Alexgeorgea nitens		+
Banksia menziesii		+
Burchardia congesta		+
Caladenia flava		+
Cassytha glabella forma dispar		+
Chaetospora curvifolia		+
Cyanothamnus subsessilis		+
Drosera erythrorhiza		+
Drosera macrantha		+
Drosera miniata		+
Gompholobium tomentosum		+
Hemiandra linearis		+
Hibbertia crassifolia		+
Hibbertia hypericoides		+
Hibbertia subvaginata		+
Lepidosperma leptostachyum		+
Leporella fimbriata		+
Lyginia imberbis		+
Lysinema ?pentapetalum		+
Melaleuca clavifolia		+
Patersonia occidentalis		+
Petrophile linearis		+
Phyllangium sp.		+
Pimelea sulphurea		+
Proteaceae sp.		+
Stirlingia latifolia		+
Stylidium araeophyllum		+
Stylidium repens		+
Styphelia xerophylla		+
Xanthorrhoea preissii		+



# Site C21.02

 Date
 23/11/2021

 Botanist
 DR/MG

 Quadrat Size
 10 x 10 m

**NW Corner Coordinates** 365428mE 6556275mN

**Vegetation Unit** Low woodland of *Banksia menziesii*, *Banksia attenuata* and *Eucalyptus todtiana* 

over open shrubland of *Xanthorrhoea preissii, Eremaea* spp. and *Calytrix fraseri* over *Hibbertia hypericoides, Melaleuca clavifolia* and *Mesomelaena pseudostygia*.

**Slope** Flat

Landform Sandy plain
Soil Colour Grey-white
Soil Type Sand
Litter % 40
Bare Ground % 5

Fire Age >10 Years Vegetation Condition Very Good

**Disturbances/Impacts** Possible dieback in this area





Species	Height (cm)	% Cover
Eucalyptus todtiana	8	15
Banksia attenuata	5	5
Banksia ilicifolia	4	1
Calytrix fraseri	2	10
Leucopogon polymorphus	0.7	2
Scholtzia involucrata	0.5	8
Schoenus laevigatus	0.5	5
Melaleuca clavifolia	0.5	3
Stirlingia latifolia	0.5	2
Actinotus leucocephalus		+
Alexgeorgea nitens		+
Austrostipa compressa		+
Burchardia congesta		+
Cassytha glabella forma dispar		+
Chordifex sinuosus		+
Drosera eneabba		+
Gompholobium tomentosum		+
Goodenia glareicola		+
Haemodorum spicatum		+
Hemiandra linearis		+
Hibbertia striata		+
Lepidosperma leptostachyum		+
Leporella fimbriata		+
Lomandra hermaphrodita		+
Lysinema ?pentapetalum		+
Patersonia occidentalis		+
Petrophile linearis		+
Phlebocarya ciliata		+
Phyllangium sp.		+
Pimelea sulphurea		+
Proteaceae sp.		+
Schoenus curvifolius		+
Stylidium araeophyllum		+
Stylidium repens		+
Styphelia xerophylla		+
Xanthorrhoea preissii		+
Banksia menziesii		Associated



# Site C22.01

 Date
 6/10/2021

 Botanist
 MG/DR

 Quadrat Size
 10 x 10 m

**NW Corner Coordinates** 365966mE 6556866mN

**Vegetation Unit** Low open woodland of *Melaleuca preissiana, Banksia menziesii* and *Banksia* 

attenuata over shrublands of Banksia incana, Calytrix fraseri and Adenanthos

cygnorum subsp. cygnorum over mixed low sparse herb/sedgeland.

Slope Flat

**Landform** Floodplain

Soil Colour Dark grey/brown

**Soil Type** Silty sand

**Litter %** 5 **Bare Ground %** 1

Fire Age >10 Years
Vegetation Condition Excellent
Disturbances/Impacts NIL





Species	Height (cm)	% Cover
Melaleuca preissiana	8	30
Hypocalymma angustifolium subsp. Swan Coastal Plain	1.5	50
Banksia incana	1.5	5
Adenanthos cygnorum	1.5	1
Hypolaena exsulca	0.3	2
Patersonia ?occidentalis	0.3	2
Acacia pulchella var. pulchella		+
Astartea ?affinis		+
Banksia dallanneyi		+
Caladenia flava		+
Cassytha racemosa		+
Cyanothamnus ramosus subsp. anethifolius		+
Elythranthera brunonis		+
Euchilopsis linearis		+
Gompholobium tomentosum		+
*Hypochaeris radicata		+
Hypolaena exsulca		+
Isolepis marginata		+
Lechenaultia stenosepala		+
Leucopogon polymorphus		+
Patersonia occidentalis var. occidentalis		+
Pericalymma ellipticum var. ellipticum		+
Phlebocarya ciliata		+
Phyllangium paradoxum		+
Podotheca chrysantha		+
Pterostylis dilatata		+
Siloxerus filifolius		+
Stylidium repens		+
Trachymene pilosa		+



# Site C23.01

**Date** 6/10/2021 **Botanist** JA/NK 10 x 10 m **Quadrat Size** 

**NW Corner Coordinates** 367451mE 6556084mN

**Vegetation Unit** Low woodland of Banksia menziesii, Banksia attenuata and Eucalyptus todtiana

over open shrubland of Xanthorrhoea preissii, Eremaea spp. and Calytrix fraseri

over Hibbertia hypericoides, Melaleuca clavifolia and Mesomelaena pseudostygia.

Slope Moderate Landform Low rise **Soil Colour** Grey-white Soil Type Sand Litter % 25 **Bare Ground %** 15

>10 Years Fire Age **Vegetation Condition** Excellent

**Disturbances/Impacts** Possible dieback in area





Species	Height (cm)	% Cover
Banksia menziesii	4.5	13
Banksia attenuata	4	5
Eremaea pauciflora var. pauciflora	1.2	17
Hibbertia hypericoides	0.9	20
Mesomelaena pseudostygia	0.6	8
Calothamnus hirsutus	0.6	3
Acacia sphacelata subsp. sphacelata		+
Amphipogon turbinatus		+
Anigozanthos humilis subsp. humilis		+
Bossiaea eriocarpa		+
Burchardia congesta		+
Conospermum stoechadis subsp. stoechadis		+
Conostephium pendulum		+
Conostylis setigera		+
Desmocladus fasciculatus		+
Desmocladus semiplanus		+
Drosera ?erythrorhiza		+
Drosera ?minutiflora		+
Drosera humilis		+
Drosera menziesii		+
Hemiandra sp.		+
Hibbertia ?huegelii		+
Leptospermum spinescens		+
Leucopogon polymorphus		+
Lyginia barbata		+
Melaleuca clavifolia		+
Patersonia occidentalis		+
Petrophile macrostachya		+
Phyllangium sp.		+
Pimelea sulphurea		+
Podotheca gnaphalioides		+
Schoenus clandestinus		+
Stylidium neurophyllum		+
Stylidium repens		+
Synaphea spinulosa		+
Thysanotus manglesianus		+



# Site C23.02

**Date** 24/11/2021 **Botanist** DR/MG 10 x 10 m **Quadrat Size** 

**NW Corner Coordinates** 367451mE 6556084mN

**Vegetation Unit** Low woodland of Banksia menziesii, Banksia attenuata and Eucalyptus todtiana

over open shrubland of Xanthorrhoea preissii, Eremaea spp. and Calytrix fraseri

over Hibbertia hypericoides, Melaleuca clavifolia and Mesomelaena pseudostygia.

Slope Moderate Landform Low rise **Soil Colour** Grey-white Soil Type Sand Litter % 25 **Bare Ground %** 15

>10 Years Fire Age **Vegetation Condition** Excellent

**Disturbances/Impacts** Possible dieback in area





Species	Height (cm)	% Cover
Banksia menziesii	4.5	13
Banksia attenuata	4	5
Eremaea pauciflora var. pauciflora	1.2	17
Hibbertia hypericoides	0.9	20
Mesomelaena pseudostygia	0.6	8
Calothamnus hirsutus	0.6	3
Acacia sphacelata subsp. sphacelata		+
Amphipogon turbinatus		+
Anigozanthos humilis subsp. humilis		+
Arnocrinum preissii		+
Bossiaea eriocarpa		+
Burchardia congesta		+
Comesperma virgatum		+
Conospermum stoechadis subsp. stoechadis		+
Conostephium pendulum		+
Conostylis setigera		+
Corynotheca micrantha		+
Desmocladus fasciculatus		+
Desmocladus semiplanus		+
Drosera eneabba		+
<i>Hemiandra</i> sp.		+
Lepidosperma leptostachyum		+
Leptospermum spinescens		+
Leucopogon polymorphus		+
Lyginia barbata		+
Melaleuca clavifolia		+
Patersonia occidentalis		+
Petrophile macrostachya		+
Phyllangium sp.		+
Pimelea sulphurea		+
Podotheca gnaphalioides		+
Schoenus clandestinus		+
Stylidium neurophyllum		+
Stylidium repens		+



# Site C24.01

 Date
 6/10/2021

 Botanist
 MG/DR

 Quadrat Size
 10 x 10 m

**NW Corner Coordinates** 364494mE 6556912mN

**Vegetation Unit** Low woodland of *Banksia menziesii*, *Banksia attenuata* and *Eucalyptus todtiana* 

over open shrubland of *Xanthorrhoea preissii, Eremaea* spp. and *Calytrix fraseri* over *Hibbertia hypericoides, Melaleuca clavifolia* and *Mesomelaena pseudostygia*.

Slope Gentle Landform Low rise

Soil Colour Light brown/grey

 Soil Type
 Sand

 Litter %
 2

 Bare Ground %
 30

Fire Age 5-10 Years Vegetation Condition Very Good

**Disturbances/Impacts** Some of the mature banksias are dead, possibly due to previous fire





Species	Height (cm)	% Cover
Banksia attenuata	8	15
Banksia menziesii	8	15
Eremaea asterocarpa subsp. asterocarpa	1	20
Melaleuca leuropoma	1	5
Mesomelaena pseudostygia	0.3	5
Patersonia occidentalis var. occidentalis	0.3	2
Alexgeorgea nitens		+
Allocasuarina humilis		+
Anigozanthos humilis subsp. humilis		+
Bossiaea eriocarpa		+
<i>Caesia</i> sp.		+
Cassytha racemosa		+
Chaetospora curvifolia		+
Conostephium pendulum		+
Conostylis juncea		+
Conostylis setigera		+
Drosera closterostigma		+
Drosera erythrorhiza		+
Drosera menziesii		+
Eremaea pauciflora var. pauciflora		+
Hibbertia crassifolia		+
Hibbertia hypericoides subsp. hypericoides		+
Hovea trisperma		+
Hypolaena exsulca		+
Leucopogon conostephioides		+
Lomandra ?caespitosa		+
Lysinema elegans		+
Petrophile linearis		+
Petrophile macrostachya		+
Philotheca spicata		+
Phyllangium paradoxum		+
Pimelea sulphurea		+
Schoenus caespitosus		+
Scholtzia sp.		+
Stirlingia latifolia		+
Stylidium araeophyllum		+
Stylidium miniatum		+
Stylidium schoenoides		+
Tricoryne tenella		+
Verticordia nitens		+
Xanthorrhoea brunonis		+



# Site C24.02

 Date
 23/11/2021

 Botanist
 MG/DR

 Quadrat Size
 10 x 10 m

**NW Corner Coordinates** 364494mE 6556912mN

**Vegetation Unit** Low woodland of *Banksia menziesii*, *Banksia attenuata* and *Eucalyptus todtiana* 

over open shrubland of *Xanthorrhoea preissii, Eremaea* spp. and *Calytrix fraseri* over *Hibbertia hypericoides, Melaleuca clavifolia* and *Mesomelaena pseudostygia*.

Slope Gentle Landform Low rise

Soil Colour Light brown/grey

 Soil Type
 Sand

 Litter %
 2

 Bare Ground %
 30

**Fire Age** 5-10 Years **Vegetation Condition** Very Good

**Disturbances/Impacts** Some of the mature banksias are dead, possibly due to previous fire



Species	Height (cm)	% Cover
Banksia attenuata	8	15
Banksia menziesii	8	15
Eremaea asterocarpa subsp. asterocarpa	1	20
Melaleuca leuropoma	1	5
Mesomelaena pseudostygia	0.3	5
Patersonia occidentalis var. occidentalis	0.3	2



Species	Height (cm)	% Cover
Alexgeorgea nitens		+
Allocasuarina humilis		+
Anigozanthos humilis subsp. humilis		+
Bossiaea eriocarpa		+
Burchardia congesta		+
Cassytha racemosa		+
Chaetospora curvifolia		+
Conostephium pendulum		+
Conostylis juncea		+
Conostylis setigera		+
Desmocladus fasciculatus		+
Drosera closterostigma		+
Drosera erythrorhiza		+
Drosera menziesii		+
Eremaea pauciflora var. pauciflora		+
Haemodorum laxum		+
Hibbertia crassifolia		+
Hibbertia huegelii		+
Hibbertia hypericoides subsp. hypericoides		+
Hovea trisperma		+
Hypolaena exsulca		+
Leucopogon conostephioides		+
Lomandra ?caespitosa		+
Lysinema elegans		+
Opercularia vaginata		+
Petrophile linearis		+
Petrophile macrostachya		+
Philotheca spicata		+
Phyllangium paradoxum		+
Pimelea sulphurea		+
Schoenus caespitosus		+
Scholtzia sp.		+
Stirlingia latifolia		+
Stylidium araeophyllum		+
Stylidium miniatum		+
Stylidium schoenoides		+
Tricoryne tenella		+
Verticordia nitens		+
Xanthorrhoea brunonis		+



# Site C25.01

 Date
 6/10/2021

 Botanist
 JA/NK

 Quadrat Size
 10 x 10 m

**NW Corner Coordinates** 367007mE 6555863mN

**Vegetation Unit** Low woodland of *Banksia menziesii*, *Banksia attenuata* and *Eucalyptus todtiana* 

over open shrubland of *Xanthorrhoea preissii, Eremaea* spp. and *Calytrix fraseri* over *Hibbertia hypericoides, Melaleuca clavifolia* and *Mesomelaena pseudostygia*.

**Slope** Gentle

**Landform** Lower slope/foothills

Soil ColourGrey-whiteSoil TypeSandLitter %30Bare Ground %20

Fire Age >10 Years

Vegetation ConditionVery Good-ExcellentDisturbances/ImpactsPossible dieback in area





Species	Height (cm)	% Cover
Banksia menziesii	6	35
Banksia attenuata	4.5	10
Eremaea pauciflora var. pauciflora	0.8	15
Mesomelaena pseudostygia	0.6	25
Conostephium pendulum	0.6	3
Melaleuca clavifolia	0.5	1
Bossiaea eriocarpa		+
Calectasia narragara		+
Cassytha sp.		+
Chaetospora curvifolia		+
Conostylis aurea		+
Conostylis teretifolia subsp. teretifolia		+
Dampiera linearis		+
Daviesia incrassata subsp. incrassata		+
Drosera ?menziesii		+
Fabaceae sp.		+
Haemodorum venosum		+
Hemiandra linearis		+
Hibbertia crassifolia		+
Hibbertia hypericoides		+
Hibbertia striata		+
Hibbertia subvaginata		+
Lepidosperma leptostachyum		+
Leptocarpus coangustatus		+
Lyginia imberbis		+
Patersonia occidentalis		
		+
Petrophile macrostachya		+
Philotheca spicata		+
Pimelea sulphurea		+
Proteaceae sp.		+
Schoenus clandestinus		+
Schoenus pleiostemoneus		+
Scholtzia involucrata		+
Stirlingia latifolia		+
Stylidiaceae sp.		+
Stylidium crossocephalum		+
Stylidium neurophyllum		+
Stylidium sp.		+
Trachymene pilosa		+
Tricoryne elatior		+
Verticordia densiflora		+



# Site C25.02

 Date
 24/11/2021

 Botanist
 DR/MG

 Quadrat Size
 10 x 10 m

**NW Corner Coordinates** 367007mE 6555863mN

**Vegetation Unit** Low woodland of *Banksia menziesii*, *Banksia attenuata* and *Eucalyptus todtiana* 

over open shrubland of *Xanthorrhoea preissii, Eremaea* spp. and *Calytrix fraseri* over *Hibbertia hypericoides, Melaleuca clavifolia* and *Mesomelaena pseudostygia*.

**Slope** Gentle

**Landform** Lower slope/foothills

Soil ColourGrey-whiteSoil TypeSandLitter %30Bare Ground %20

Fire Age >10 Years

Vegetation ConditionVery Good-ExcellentDisturbances/ImpactsPossible dieback in area



Species	Height (cm)	% Cover
Banksia menziesii	6	35
Banksia attenuata	4.5	10
Eremaea pauciflora var. pauciflora	0.8	15
Mesomelaena pseudostygia	0.6	25
Conostephium pendulum	0.6	3



Species	Height (cm)	% Cover
Melaleuca clavifolia	0.5	1
Anigozanthos humilis		+
Arnocrinum preissii		+
Bossiaea eriocarpa		+
Calectasia narragara		+
Cassytha sp.		+
Chaetospora curvifolia		+
Conostylis aurea		+
Conostylis teretifolia subsp. teretifolia		+
Dampiera linearis		+
Daviesia incrassata subsp. incrassata		+
Drosera eneabba		+
Drosera menziesii		+
Haemodorum laxum		+
Haemodorum venosum		+
Hemiandra linearis		+
Hibbertia crassifolia		+
Hibbertia hypericoides		+
Hibbertia striata		+
Hibbertia subvaginata		+
Lepidosperma leptostachyum		+
Lobelia rhytidosperma		+
Lomandra hermaphrodita		+
Lyginia imberbis		+
Melaleuca densiflora var. densiflora		+
Patersonia occidentalis		+
Petrophile macrostachya		+
Philotheca spicata		+
Pimelea sulphurea		+
Proteaceae sp.		+
Schoenus clandestinus		+
Schoenus curvifolius		+
Scholtzia involucrata		+
Stirlingia latifolia		+
Stylidium crossocephalum		+
Stylidium neurophyllum		+
Stylidium repens		+
Stylidium sp.		+
Trachymene pilosa		+
Tricoryne elatior		+
Tripterococcus brunonis		+
Verticordia densiflora		+



# Site C26.01

 Date
 6/10/2021

 Botanist
 MG/DR

 Quadrat Size
 10 x 10 m

**NW Corner Coordinates** 365178mE 6556867mN

**Vegetation Unit**Banksia attenuata, Banksia menziesii and Melaleuca preissiana woodland over

shrublands of *Calytrix fraseri, Pericalymma ellipticum* subsp. *ellipticum* and *Xanthorrhoea preissii* over *Lomandra* spp. and *Lechenaultia stenosepala*.

Slope Flat Landform Plain

Soil Colour Light brown/grey

Soil Type Sand Litter % 20 Bare Ground % 1

Fire Age 5-10 Years

**Vegetation Condition** Very Good-Excellent

**Disturbances/Impacts** NIL





Species	Height (cm)	% Cover
Banksia attenuata	8	30
Calytrix fraseri	1.5	70
Xanthorrhoea preissii	1	1
Stirlingia latifolia	0.5	2
?Thelymitra sp.		+
Alexgeorgea nitens		+
Banksia ilicifolia		+
Cassytha racemosa		+
Chaetospora curvifolia		+
Drosera closterostigma		+
Drosera erythrorhiza		+
Elythranthera brunonis		+
Hibbertia crassifolia		+
Hibbertia subvaginata		+
Hypocalymma angustifolium subsp. Swan Coastal Plain		+
Hypolaena exsulca		+
Leucopogon ?borealis		+
Leucopogon polymorphus		+
Lomandra ?caespitosa		+
Lomandra ?hermaphrodita		+
Melaleuca leuropoma		+
Patersonia occidentalis var. occidentalis		+
Schoenus caespititius		+
Stylidium repens		+
Styphelia xerophylla		+
Verticordia nitens		+



# Site C26.02

 Date
 23/11/2021

 Botanist
 MG/DR

 Quadrat Size
 10 x 10 m

**NW Corner Coordinates** 365178mE 6556867mN

**Vegetation Unit**Banksia attenuata, Banksia menziesii and Melaleuca preissiana woodland over

shrublands of *Calytrix fraseri*, *Pericalymma ellipticum* subsp. *ellipticum* and *Xanthorrhoea preissii* over *Lomandra* spp. and *Lechenaultia stenosepala*.

Slope Flat Landform Plain

Soil Colour Light brown/grey

 Soil Type
 Sand

 Litter %
 20

 Bare Ground %
 1

Fire Age 5-10 Years Vegetation Condition Very Good

**Disturbances/Impacts** NIL





Species	Height (cm)	% Cover
Banksia attenuata	8	30
Calytrix fraseri	1.5	70
Xanthorrhoea preissii	1	1
Stirlingia latifolia	0.5	2
?Thelymitra sp.		+
Alexgeorgea nitens		+
Banksia ilicifolia		+
Cassytha racemosa		+
Chaetospora curvifolia		+
Chordifex sinuosus		+
Daviesia incrassata subsp. incrassata		+
Gompholobium tomentosum		+
Haemodorum spicatum		+
Hibbertia crassifolia		+
Hibbertia subvaginata		+
Hypolaena exsulca		+
Leucopogon ?borealis		+
Leucopogon polymorphus		+
Lomandra ?caespitosa		+
Lomandra ?hermaphrodita		+
Lysinema elegans		+
Mesomelaena pseudostygia		+
Patersonia occidentalis var. occidentalis		+
Stylidium repens		+
Styphelia xerophylla		+
Tripterococcus brunonis		+
Verticordia nitens		+



# Site C27.01

 Date
 6/10/2021

 Botanist
 JA/NK

 Quadrat Size
 10 x 10 m

**NW Corner Coordinates** 366736mE 6555610mN

**Vegetation Unit**Banksia attenuata, Banksia menziesii and Melaleuca preissiana woodland over

shrublands of *Calytrix fraseri, Pericalymma ellipticum* subsp. *ellipticum* and *Xanthorrhoea preissii* over *Lomandra* spp. and *Lechenaultia stenosepala*.

**Slope** Flat

**Landform** Sandy plain

**Soil Colour** Dark grey-brown/black

 Soil Type
 Sand

 Litter %
 90

 Bare Ground %
 1

Fire Age >10 Years

Vegetation ConditionVery Good-ExcellentDisturbances/ImpactsPossible animal grazing





Species	Height (cm)	% Cover
Corymbia calophylla	20	35
Banksia attenuata	8	8
Banksia menziesii	3	2
Xanthorrhoea preissii	1.8	20
Scholtzia involucrata	0.6	2
Hibbertia subvaginata	0.2	1
Bossiaea eriocarpa		+
*Briza maxima		+
Caladenia flava		+
Crassula colorata		+
Daviesia incrassata subsp. incrassata		+
Fabaceae sp.		+
Gompholobium tomentosum		+
*Hypochaeris glabra		+
Jacksonia sternbergiana		+
Lomandra caespitosa		+
Patersonia occidentalis		+
Phyllangium sp.		+
Podotheca gnaphalioides		+
Pterostylis sp.		+
Stylidium perpusillum		+
Trachymene pilosa		+
Tricoryne elatior		+
*Ursinia anthemoides		+
*Wahlenbergia capensis		+



# Site C27.02

 Date
 24/11/2021

 Botanist
 DR/MG

 Quadrat Size
 10 x 10 m

**NW Corner Coordinates** 366736mE 6555610mN

**Vegetation Unit**Banksia attenuata, Banksia menziesii and Melaleuca preissiana woodland over

shrublands of *Calytrix fraseri*, *Pericalymma ellipticum* subsp. *ellipticum* and *Xanthorrhoea preissii* over *Lomandra* spp. and *Lechenaultia stenosepala*.

**Slope** Flat

**Landform** Sandy plain

**Soil Colour** Dark grey-brown/black

 Soil Type
 Sand

 Litter %
 90

 Bare Ground %
 1

Fire Age >10 Years

Vegetation ConditionVery Good-ExcellentDisturbances/ImpactsPossible animal grazing





Species	Height (cm)	% Cover
Corymbia calophylla	15	35
Banksia attenuata	8	8
Banksia menziesii	3	2
Xanthorrhoea preissii	1.8	30
Scholtzia involucrata	0.6	2
Hibbertia subvaginata	0.2	1
Acacia stenoptera		+
*Aira cupaniana		+
Bossiaea eriocarpa		+
*Briza maxima		+
Burchardia congesta		+
Crassula colorata		+
Daviesia incrassata subsp. incrassata		+
Fabaceae sp.		+
Gompholobium tomentosum		+
Hibbertia crassifolia		+
Hypocalymma angustifolium		+
*Hypochaeris glabra		+
Jacksonia sternbergiana		+
Lomandra caespitosa		+
Patersonia occidentalis		+
Podotheca gnaphalioides		+
Stylidium perpusillum		+
Trachymene pilosa		+
Tricoryne elatior		+
Tricoryne tenella		+
*Ursinia anthemoides		+
*Wahlenbergia capensis		+



# Site C28.01

 Date
 6/10/2021

 Botanist
 MG/DR

 Quadrat Size
 10 x 10 m

**NW Corner Coordinates** 364874mE 6556672mN

**Vegetation Unit**Banksia attenuata, Banksia menziesii and Melaleuca preissiana woodland over

shrublands of *Calytrix fraseri*, *Pericalymma ellipticum* subsp. *ellipticum* and *Xanthorrhoea preissii* over *Lomandra* spp. and *Lechenaultia stenosepala*.

**Slope** Flat

**Landform** Floodplain

Soil Colour Light brown/grey

 Soil Type
 Sand

 Litter %
 15

 Bare Ground %
 0





Species	Height (cm)	% Cover
Banksia attenuata	8	4
Banksia ilicifolia	6	2
Calytrix fraseri	1.5	60
Banksia incana	1.5	10
Styphelia xerophylla	0.5	5
?Calytrix sp.		+
Adenanthos cygnorum subsp. cygnorum		+
Alexgeorgea nitens		+
Cassytha racemosa		+
Chaetospora curvifolia		+
Euchilopsis linearis		+
Hibbertia subvaginata		+
Hypocalymma angustifolium subsp. Swan Coastal Plain		+
Hypolaena exsulca		+
Leucopogon polymorphus		+
Lyginia barbata		+
Nuytsia floribunda		+
Patersonia occidentalis var. occidentalis		+
Petrophile linearis		+
Schoenus caespititius		+



# Site C28.02

 Date
 25/11/2021

 Botanist
 MG/DR

 Quadrat Size
 10 x 10 m

**NW Corner Coordinates** 364874mE 6556672mN

Vegetation UnitBaBmEpSlopeFlat

**Landform** Floodplain

Soil Colour Light brown/grey

 Soil Type
 Sand

 Litter %
 15

 Bare Ground %
 0





Species	Height (cm)	% Cover
Banksia attenuata	8	4
Banksia ilicifolia	6	2
Calytrix fraseri	1.5	60
Banksia incana	1.5	10
Styphelia xerophylla	0.5	5
?Calytrix sp.		+
Adenanthos cygnorum subsp. cygnorum		+
Alexgeorgea nitens		+
Cassytha racemosa		+
Conostephium pendulum		+
Euchilopsis linearis		+
Hensmania turbinata		+
Hibbertia subvaginata		+
Hypocalymma angustifolium subsp. Swan Coastal Plain		+
Hypolaena exsulca		+
Leucopogon polymorphus		+
Lyginia barbata		+
Nuytsia floribunda		+
Patersonia occidentalis var. occidentalis		+
Petrophile linearis		+
Pimelea sulphurea		+
Schoenus caespitosus		+
Verticordia nitens		+
Melaleuca preissiana		Associated



# Site C29.01

 Date
 6/10/2021

 Botanist
 JA/NK

 Quadrat Size
 10 x 10 m

**NW Corner Coordinates** 365056mE 6554408mN

Vegetation UnitBaBmEpSlopeFlat

LandformSandy plainSoil ColourGrey-white-brown

**Soil Type** Sandy loam

**Litter %** 80 **Bare Ground %** 5

Fire Age >10 Years
Vegetation Condition Excellent

**Disturbances/Impacts** Possible animal grazing and ?dieback





Species	Height (cm)	% Cover
Melaleuca preissiana	15	50
Banksia menziesii	15	25
Eucalyptus todtiana	14	3
Banksia attenuata	8	3
Xanthorrhoea preissii	0.8	18
Lomandra integra	0.6	10
Lepidosperma leptostachyum	0.6	7
Leptocarpus coangustatus	0.5	1
Bossiaea eriocarpa		+
*Briza maxima		+
Burchardia congesta		+
Caladenia flava		+
Conostylis juncea		+
Desmocladus fasciculatus		+
Dichopogon preissii		+
Gompholobium tomentosum		+
Hypocalymma angustifolium		+
Hypolaena exsulca		+
Jacksonia furcellata		+
Lagenophora huegelii		+
Leporella fimbriata		+
Lomandra caespitosa		+
Opercularia vaginata		+
Pericalymma ellipticum var. ellipticum		+
Philotheca spicata		+
Pyrorchis nigricans		+
Stylidium androsaceum		+
Stylidium repens		+
Trachymene pilosa		+



# Site C29.02

 Date
 25/11/2021

 Botanist
 DR/MG

 Quadrat Size
 10 x 10 m

**NW Corner Coordinates** 365056mE 6554408mN

Vegetation UnitBaBmEpSlopeFlat

LandformSandy plainSoil ColourGrey-white-brownSoil TypeSandy loam

Litter % 80

Bare Ground % 5
Fire Age >10

Fire Age >10 Years Vegetation Condition Excellent

**Disturbances/Impacts** Possible animal grazing and ?dieback





Species	Height (cm)	% Cover
Melaleuca preissiana	15	50
Banksia menziesii	15	25
Eucalyptus todtiana	14	3
Banksia attenuata	8	3
Xanthorrhoea preissii	0.8	18
Lomandra integra	0.6	10
Lepidosperma leptostachyum	0.6	7
Leptocarpus coangustatus	0.5	1
Bossiaea eriocarpa		+
*Briza maxima		+
Burchardia congesta		+
Caladenia flava		+
Conostylis juncea		+
Dampiera linearis		+
Desmocladus fasciculatus		+
Gompholobium tomentosum		+
Hibbertia crassifolia		+
Hibbertia subvaginata		+
Hypocalymma angustifolium		+
Jacksonia furcellata		+
Lagenophora huegelii		+
Leporella fimbriata		+
Lomandra caespitosa		+
Opercularia vaginata		+
Patersonia occidentalis		+
Pericalymma ellipticum var. ellipticum		+
Philotheca spicata		+
Stylidium androsaceum		+
Stylidium repens		+
Thysanotus sp.		+
Trachymene pilosa		+



# Site C30.01

**Date** 6/10/2021 **Botanist** MG/DR 10 x 10 m **Quadrat Size** 

**NW Corner Coordinates** 364798mE 6556445mN

**Vegetation Unit** Low woodland of Banksia menziesii, Banksia attenuata and Eucalyptus todtiana

over open shrubland of Xanthorrhoea preissii, Eremaea spp. and Calytrix fraseri

over Hibbertia hypericoides, Melaleuca clavifolia and Mesomelaena pseudostygia.

Slope Gentle Landform Low rise **Soil Colour** Light brown

Soil Type Sand Litter % 5 **Bare Ground %** 15

3-5 Years Fire Age **Vegetation Condition** Excellent **Disturbances/Impacts** NIL





Species	Height (cm)	% Cover
Banksia menziesii	8	15
Calytrix fraseri	1.5	5
Allocasuarina humilis	1.5	2
Eremaea pauciflora var. pauciflora	0.5	20
Mesomelaena pseudostygia	0.5	5
Alexgeorgea nitens		+
Anigozanthos humilis		+
Austrostipa compressa		+
Calectasia narragara		+
Cassytha racemosa		+
Chaetanthus aristatus		+
Conospermum stoechadis		+
Conostephium pendulum		+
Conostylis juncea		+
Conostylis setigera		+
Desmocladus asper		+
Drosera closterostigma		+
Drosera menziesii		+
Eucalyptus todtiana		+
Haemodorum laxum		+
Hibbertia crassifolia		+
Hibbertia huegelii		+
Hibbertia hypericoides subsp. hypericoides		+
Hibbertia subvaginata		+
Levenhookia stipitata		+
Lomandra ?caespitosa		+
Neurachne alopecuroidea		+
Petrophile linearis		+
Philotheca spicata		+
Phyllangium paradoxum		+
Pimelea sulphurea		+
Podotheca chrysantha		+
Stylidium araeophyllum		+
Stylidium miniatum		+
Stylidium purpureum		+
Stylidium repens		+
Stylidium schoenoides		+
Styphelia xerophylla		+
Synaphea spinulosa subsp. spinulosa		+
Trachymene pilosa		+



# Site C30.02

Slope

 Date
 25/11/2021

 Botanist
 MG/DR

 Quadrat Size
 10 x 10 m

**NW Corner Coordinates** 364798mE 6556445mN

**Vegetation Unit** Low woodland of *Banksia menziesii*, *Banksia attenuata* and *Eucalyptus todtiana* 

over open shrubland of *Xanthorrhoea preissii, Eremaea* spp. and *Calytrix fraseri* over *Hibbertia hypericoides, Melaleuca clavifolia* and *Mesomelaena pseudostygia*.

Gentle

LandformLow riseSoil ColourLight brown

 Soil Type
 Sand

 Litter %
 5

 Bare Ground %
 15



Species	Height (cm)	% Cover
Banksia menziesii	8	15
Calytrix fraseri	1.5	5
Allocasuarina humilis	1.5	2
Eremaea pauciflora var. pauciflora	0.5	30
Mesomelaena pseudostygia	0.5	5
Alexgeorgea nitens		+



Species	Height (cm)	% Cover
Anigozanthos humilis		+
Austrostipa compressa		+
Banksia attenuata		+
Burchardia congesta		+
Calectasia narragara		+
Cassytha racemosa		+
Conospermum stoechadis		+
Conostephium pendulum		+
Conostylis juncea		+
Conostylis setigera		+
Desmocladus asper		+
Drosera closterostigma		+
Eucalyptus todtiana		+
Haemodorum laxum		+
Hemiandra linearis		+
Hibbertia crassifolia		+
Hibbertia huegelii		+
Hibbertia hypericoides subsp. hypericoides		+
Hibbertia subvaginata		+
Jacksonia nutans		+
Levenhookia stipitata		+
Lobelia tenuior		+
Lomandra ?caespitosa		+
Opercularia vaginata		+
Patersonia occidentalis		+
Petrophile linearis		+
Philotheca spicata		+
Phyllangium paradoxum		+
Pimelea sulphurea		+
Podotheca chrysantha		+
Stylidium adpressum		+
Stylidium araeophyllum		+
Stylidium miniatum		+
Stylidium purpureum		+
Stylidium repens		+
Stylidium schoenoides		+
Styphelia xerophylla		+
Synaphea spinulosa subsp. spinulosa		+
Trachymene pilosa		+
Tricoryne tenella		+



# Site C31.01

 Date
 6/10/2021

 Botanist
 JA/NK

 Quadrat Size
 10 x 10 m

**NW Corner Coordinates** 364490mE 6554480mN

**Vegetation Unit** Low open woodland of *Melaleuca rhaphiophylla* over shrubland of *Kunzea* 

glabrescens, Melaleuca viminea subsp. viminea and Melaleuca teretifolia over

mixed low Cyperaceae sedgelands and \*Hypochaeris glabra.

Slope Flat Landform Wetland

**Soil Colour** Grey-white-brown

**Soil Type** Sandy loam

**Litter %** 15 **Bare Ground %** 5

Fire Age >10 Years

**Vegetation Condition** Good-Very Good

**Disturbances/Impacts** Animal grazing and weeds





Species	Height (cm)	% Cover
Melaleuca rhaphiophylla	6	45
Callitris arenaria	4	3
*Ehrharta calycina	0.7	2
Machaerina juncea	0.6	80
*Hypochaeris glabra	<0.1	30
Acacia pulchella var. glaberrima		+
*Aira caryophyllea		+
*Arctotheca calendula		+
Banksia dallanneyi subsp. pollosta		+
Centrolepis drummondiana		+
Daucus glochidiatus		+
Drosera glanduligera		+
*Ehrharta longiflora		+
Kunzea micrantha subsp. micrantha		+
Lagenophora huegelii		+
Opercularia vaginata		+
*Petrorhagia dubia		+
Podotheca gnaphalioides		+
Pyrorchis nigricans		+
Quinetia urvillei		+
*Silene gallica var. gallica		+
Trachymene pilosa		+
*Trifolium dubium		+
*Ursinia anthemoides		+



# Site C32.01

 Date
 7/10/2021

 Botanist
 MG/DR

 Quadrat Size
 10 x 10 m

**NW Corner Coordinates** 363740mE 6556290mN

**Vegetation Unit** Low woodland of *Banksia menziesii*, *Banksia attenuata* and *Eucalyptus todtiana* 

over open shrubland of *Xanthorrhoea preissii, Eremaea* spp. and *Calytrix fraseri* over *Hibbertia hypericoides, Melaleuca clavifolia* and *Mesomelaena pseudostygia*.

Slope Gentle Landform Midslope

Soil Colour Light brown/grey

 Soil Type
 Sand

 Litter %
 10

 Bare Ground %
 20





Species	Height (cm)	% Cover
Banksia menziesii	8	10
Banksia attenuata	8	5
Calytrix fraseri	1.5	2
Eremaea pauciflora var. pauciflora	0.5	60
Melaleuca ?clavifolia	0.5	10
Alexgeorgea nitens		+
Arnocrinum preissii		+
Austrostipa compressa		+
Cassytha racemosa		+
Chaetospora curvifolia		+
Conostylis juncea		+
Dampiera linearis		+
Drosera closterostigma		+
Drosera menziesii		+
Eremaea asterocarpa subsp. asterocarpa		+
Hemiandra linearis		+
Hibbertia hypericoides subsp. hypericoides		+
Hovea trisperma		+
Hypolaena exsulca		+
Lechenaultia stenosepala		+
Lomandra ?caespitosa		+
Lomandra preissii		+
Patersonia occidentalis var. occidentalis		+
Petrophile linearis		+
Phyllangium paradoxum		+
Pimelea sulphurea		+
Podotheca chrysantha		+
Schoenus caespititius		+
Scholtzia sp.		+
Stirlingia latifolia		+
Styphelia xerophylla		+
Synaphea spinulosa subsp. spinulosa		+



# Site C32.02

 Date
 24/11/2021

 Botanist
 MG/DR

 Quadrat Size
 10 x 10 m

**NW Corner Coordinates** 363740mE 6556290mN

**Vegetation Unit** Low woodland of *Banksia menziesii*, *Banksia attenuata* and *Eucalyptus todtiana* 

over open shrubland of *Xanthorrhoea preissii, Eremaea* spp. and *Calytrix fraseri* over *Hibbertia hypericoides, Melaleuca clavifolia* and *Mesomelaena pseudostygia*.

Slope Gentle Landform Midslope

Soil Colour Light brown/grey

 Soil Type
 Sand

 Litter %
 10

 Bare Ground %
 20





Species	Height (cm)	% Cover
Banksia menziesii	8	10
Banksia attenuata	8	5
Calytrix fraseri	1.5	2
Eremaea pauciflora var. pauciflora	0.5	60
Melaleuca ?clavifolia	0.5	10
Alexgeorgea nitens		+
Arnocrinum preissii		+
Austrostipa compressa		+
Cassytha racemosa		+
Chaetospora curvifolia		+
Conostylis juncea		+
Dampiera linearis		+
Hemiandra linearis		+
Hibbertia hypericoides subsp. hypericoides		+
Hovea trisperma		+
Hypolaena exsulca		+
Lechenaultia floribunda		+
Lomandra ?caespitosa		+
Lomandra preissii		+
Patersonia occidentalis var. occidentalis		+
Petrophile linearis		+
Phyllangium paradoxum		+
Pimelea sulphurea		+
Podotheca chrysantha		+
Schoenus caespitosus		+
Scholtzia sp.		+
Stirlingia latifolia		+
Stylidium purpureum		+
Stylidium repens		+
Styphelia xerophylla		+
Synaphea spinulosa subsp. spinulosa		+
Thysanotus manglesianus		Associated
Trachymene pilosa		Associated
Tricoryne tenella		Associated
Hibbertia huegelii		Associated
Lepidosperma leptostachyum		Associated
Mesomelaena pseudostygia		Associated
Petrophile macrostachya		Associated



# Site C33.01

 Date
 7/10/2021

 Botanist
 JA/NK

 Quadrat Size
 10 x 10 m

**NW Corner Coordinates** 364183mE 6555066mN

**Vegetation Unit**Banksia attenuata, Banksia menziesii and Melaleuca preissiana woodland over

shrublands of *Calytrix fraseri*, *Pericalymma ellipticum* subsp. *ellipticum* and *Xanthorrhoea preissii* over *Lomandra* spp. and *Lechenaultia stenosepala*.

**Slope** Flat

LandformSandy plainSoil ColourGrey-white-brown

Soil Type Sandy loam Litter % 20

Litter % 20 Bare Ground % 40

Fire Age >10 Years Vegetation Condition Very Good

**Disturbances/Impacts** Animal grazing and weeds





Species	Height (cm)	% Cover
Melaleuca preissiana	7	25
Banksia attenuata	5	6
Banksia menziesii	5	4
Jacksonia furcellata	3	2
Calytrix fraseri	1.4	10
Melaleuca clavifolia	1	1
Stylidium repens	0.1	3
Gonocarpus pithyoides	0.1	1
*Aira caryophyllea		+
Anigozanthos humilis subsp. humilis		+
*Arctotheca calendula		+
Austrostipa compressa		+
Banksia nivea subsp. nivea		+
*Briza maxima		+
Caladenia corynephora		+
Caladenia flava		+
Centrolepis aff. drummondiana		+
Conostylis juncea		+
Conostylis sp. 3		+
Cyperaceae sp. 2		+
Daucus glochidiatus		+
Daviesia incrassata subsp. incrassata		+
*Ehrharta calycina		+
*Ehrharta longiflora		+
Hibbertia subvaginata		+
*Hypochaeris glabra		+
Hypolaena exsulca		+
Leptocarpus coangustatus		+
Leucopogon polymorphus		+
Opercularia vaginata		+
Patersonia occidentalis var. occidentalis		+
Pericalymma ellipticum var. floridum		+
Phyllangium sp.		+
Podotheca gnaphalioides		+
Quinetia urvillei		+
Rhodanthe citrina		+
Schoenus sp.		+
Siloxerus humifusus		+
Stylidium ?perpusillum		+
*Ursinia anthemoides		+
*Wahlenbergia capensis		+



# Site C33.02

 Date
 24/11/2021

 Botanist
 DR/MG

 Quadrat Size
 10 x 10 m

**NW Corner Coordinates** 364183mE 6555066mN

**Vegetation Unit**Banksia attenuata, Banksia menziesii and Melaleuca preissiana woodland over

shrublands of *Calytrix fraseri, Pericalymma ellipticum* subsp. *ellipticum* and *Xanthorrhoea preissii* over *Lomandra* spp. and *Lechenaultia stenosepala*.

**Slope** Flat

LandformSandy plainSoil ColourGrey-white-brownSoil TypeSandy loam

**Litter %** 20 **Bare Ground %** 40

Fire Age >10 Years Vegetation Condition Very Good

**Disturbances/Impacts** Animal grazing and weeds





Species	Height (cm)	% Cover
Melaleuca preissiana	7	25
Banksia menziesii	5	4
Banksia attenuata	5	6
Jacksonia furcellata	3	2
Calytrix fraseri	1.4	10
Melaleuca clavifolia	1	1
Gonocarpus pithyoides	0.1	1
Stylidium repens	0.1	3
?Sphaerolobium linophyllum		+
Anigozanthos humilis subsp. humilis		+
Austrostipa compressa		+
Banksia nivea subsp. nivea		+
*Briza maxima		+
Conostylis juncea		+
Cyperaceae sp. 2		+
Daviesia incrassata subsp. incrassata		+
Gompholobium tomentosum		+
Hibbertia subvaginata		+
Hypolaena exsulca		+
Lagenophora huegelii		+
Lechenaultia stenosepala		+
Leucopogon polymorphus		+
Levenhookia octomaculata		+
Lobelia tenuior		+
Opercularia vaginata		+
Patersonia occidentalis var. occidentalis		+
Pericalymma ellipticum		+
Pericalymma ellipticum var. floridum		+
Phyllangium sp.		+
Podotheca gnaphalioides		+
Quinetia urvillei		+
Rhodanthe citrina		+
Schoenus sp.		+
Siloxerus humifusus		+
Stylidium ?perpusillum		+
Trachymene pilosa		
*Ursinia anthemoides		+
*Wahlenbergia capensis Banksia ilicifolia		+ Associated
Eucalyptus todtiana  Nuutria flaribunda		Associated
Nuytsia floribunda		Associated
Xanthorrhoea preissii		Associated



# Site C34.01

 Date
 7/10/2021

 Botanist
 MG/DR

 Quadrat Size
 10 x 10 m

**NW Corner Coordinates** 363845mE 6556270mN

**Vegetation Unit** Low open woodland of *Melaleuca preissiana, Banksia menziesii* and *Banksia* 

attenuata over shrublands of Banksia incana, Calytrix fraseri and Adenanthos

cygnorum subsp. cygnorum over mixed low sparse herb/sedgeland.

Slope Flat

LandformFloodplainSoil ColourBrownSoil TypeSandLitter %2Bare Ground %0





Species	Height (cm)	% Cover
Banksia menziesii	8	10
Banksia littoralis	8	1
Adenanthos cygnorum subsp. cygnorum	2.5	15
Calytrix fraseri	2.5	5
Banksia incana	2	70
Stylidium repens	0.2	3
Bossiaea eriocarpa		+
Chaetospora curvifolia		+
Conostephium minus		+
Conostephium pendulum		+
Conostylis juncea		+
Conostylis sp. 2		+
Drosera erythrogyne		+
Euchilopsis linearis		+
Hypolaena exsulca		+
Leucopogon polymorphus		+
Opercularia spermacocea		+
Phlebocarya ciliata		+
Podotheca chrysantha		+
Scholtzia sp.		+
Trachymene pilosa		+
*Ursinia anthemoides		+



# Site C34.02

 Date
 24/11/2021

 Botanist
 DR/MG

 Quadrat Size
 10 x 10 m

**NW Corner Coordinates** 363845mE 6556270mN

**Vegetation Unit** Low open woodland of *Melaleuca preissiana*, *Banksia menziesii* and *Banksia* 

attenuata over shrublands of Banksia incana, Calytrix fraseri and Adenanthos

cygnorum subsp. cygnorum over mixed low sparse herb/sedgeland.

Slope Flat

Landform Floodplain
Soil Colour Brown
Soil Type Sand
Litter % 2
Bare Ground % 0





Species	Height	Cover
Banksia menziesii	8	10
Banksia littoralis	8	1
Adenanthos cygnorum subsp. cygnorum	2.5	15
Calytrix fraseri	2.5	10
Banksia incana	2	70
Stylidium repens	0.2	3
Bossiaea eriocarpa		+
Chaetospora curvifolia		+
Conostephium minus		+
Conostephium pendulum		+
Conostylis juncea		+
Conostylis sp. 2		+
Dillwynia sp.		+
Drosera erythrogyne		+
Euchilopsis linearis		+
Hypolaena exsulca		+
Leucopogon polymorphus		+
Opercularia spermacocea		+
Phlebocarya ciliata		+
Podotheca chrysantha		+
<i>Scholtzia</i> sp.		+
Trachymene pilosa		+
*Ursinia anthemoides		+
Banksia attenuata		Associated
Banksia ilicifolia		Associated
Melaleuca preissiana		Associated



# Site C35.01

**Date** 7/10/2021 **Botanist** JA/NK 10 x 10 m **Quadrat Size** 

364326mE 6555048mN **NW Corner Coordinates** 

**Vegetation Unit** Low woodland of Banksia menziesii, Banksia attenuata and Eucalyptus todtiana

over open shrubland of Xanthorrhoea preissii, Eremaea spp. and Calytrix fraseri

over Hibbertia hypericoides, Melaleuca clavifolia and Mesomelaena pseudostygia.

Slope Moderate Landform Low rise **Soil Colour** Grey-white Soil Type Sand Litter % 20 **Bare Ground %** 30

>10 Years Fire Age **Vegetation Condition** Excellent

**Disturbances/Impacts** Possible animal grazing and possible dieback





Species	Height (cm)	% Cover
Banksia menziesii	6	15
Banksia attenuata	6	7
Eremaea pauciflora var. pauciflora	0.8	65
Melaleuca clavifolia	0.8	3
Mesomelaena pseudostygia	0.6	5
Patersonia occidentalis	0.5	1
*Aira caryophyllea		+
Anigozanthos humilis subsp. humilis		+
Austrostipa compressa		+
Bossiaea eriocarpa		+
Burchardia congesta		+
Caladenia flava		+
Calectasia narragara		+
Calytrix sp.		+
Cassytha racemosa		+
Chaetospora curvifolia		+
Conostylis juncea		+
Crassula colorata		+
Desmocladus virgatus		+
Drosera ?erythrorhiza		+
Drosera ?minutiflora		+
Drosera menziesii		+
Eremaea asterocarpa		+
Ericaceae sp.		+
Gastrolobium linearifolium		+
Hibbertia crassifolia		+
Hibbertia hypericoides		+
Hibbertia striata		+
Hibbertia subvaginata		+
Hovea trisperma		+
*Hypochaeris glabra		+
Lepidosperma leptostachyum		+
Leporella fimbriata		+
Leptomeria empetriformis		+
Leucopogon polymorphus		+
Monotaxis grandiflora var. grandiflora		+
Opercularia vaginata		+
Patersonia occidentalis		+
Petrophile linearis		+
Philotheca spicata		+
Phyllangium sp.		+
Pimelea sulphurea		+
Podotheca chrysantha		+
Podotheca gnaphalioides		+



Species	Height (cm)	% Cover
Pterostylis sp.		+
Quinetia urvillei		+
Schoenus laevigatus		+
Stirlingia latifolia		+
Stylidium ?perpusillum		+
Stylidium repens		+
Trachymene pilosa		+
Tripterococcus brunonis		+
*Ursinia anthemoides		+
*Wahlenbergia capensis		+
Xanthorrhoea preissii		+
Calytrix fraseri		Associated
Jacksonia sternbergiana		Associated
Nuytsia floribunda		Associated



# Site C35.02

 Date
 24/11/2021

 Botanist
 DR/MG

 Quadrat Size
 10 x 10 m

**NW Corner Coordinates** 364326mE 6555048mN

**Vegetation Unit** Low woodland of *Banksia menziesii*, *Banksia attenuata* and *Eucalyptus todtiana* 

over open shrubland of *Xanthorrhoea preissii, Eremaea* spp. and *Calytrix fraseri* over *Hibbertia hypericoides, Melaleuca clavifolia* and *Mesomelaena pseudostygia*.

Slope Moderate
Landform Low rise
Soil Colour Grey-white
Soil Type Sand

 Soil Type
 Sar

 Litter %
 20

 Bare Ground %
 30

Fire Age >10 Years
Vegetation Condition Excellent

**Disturbances/Impacts** Possible animal grazing and possible dieback





Species	Height (cm)	% Cover
Banksia menziesii	6	15
Banksia attenuata	6	7
Xanthorrhoea preissii	1.5	3
Eremaea pauciflora var. pauciflora	0.8	65
Melaleuca clavifolia	0.7	3
Mesomelaena pseudostygia	0.6	5
Patersonia occidentalis	0.5	1
*Aira caryophyllea		+
Anigozanthos humilis subsp. humilis		+
Austrostipa compressa		+
Bossiaea eriocarpa		+
Brachyscome bellidioides		+
Burchardia congesta		+
Calectasia narragara		+
Cassytha racemosa		+
Conostylis juncea		+
Conostylis setigera		+
Crassula colorata		+
Desmocladus fasciculatus		+
Desmocladus virgatus		+
Drosera closterostigma		+
Eremaea asterocarpa		+
Ericaceae sp.		+
Gastrolobium linearifolium		+
Gompholobium tomentosum		+
Hibbertia crassifolia		+
Hibbertia huegelii		+
Hibbertia hypericoides		+
Hibbertia striata		+
Hibbertia subvaginata		+
Hovea trisperma		+
*Hypochaeris glabra		+
Lepidosperma leptostachyum		+
Leporella fimbriata		+
Leptomeria empetriformis		+
Lobelia tenuior		+
Monotaxis grandiflora var. grandiflora		+
Neurachne alopecuroidea		+
Opercularia vaginata		+
Petrophile linearis		+
Philotheca spicata		+
Phlebocarya ciliata		+
Phyllangium sp. Pimelea sulphurea		+



Species	Height (cm)	% Cover
Podotheca gnaphalioides		+
Schoenus laevigatus		+
Stirlingia latifolia		+
Stylidium ?perpusillum		+
Stylidium repens		+
Trachymene pilosa		+
*Ursinia anthemoides		+
Verticordia nitens		+
*Wahlenbergia capensis		+
Calytrix fraseri		Associated
Jacksonia sternbergiana		Associated
Nuytsia floribunda		Associated



# Site C36.01

 Date
 7/10/2021

 Botanist
 MG/DR

 Quadrat Size
 10 x 10 m

**NW Corner Coordinates** 364772mE 6555830mN

**Vegetation Unit** Low woodland of *Banksia menziesii*, *Banksia attenuata* and *Eucalyptus todtiana* 

over open shrubland of *Xanthorrhoea preissii, Eremaea* spp. and *Calytrix fraseri* over *Hibbertia hypericoides, Melaleuca clavifolia* and *Mesomelaena pseudostygia*.

**Slope** Flat

LandformUpperslope/crestSoil ColourLight brown/grey

Soil Type Sand Litter % 15 Bare Ground % 8





Species	Height (cm)	% Cover
Eucalyptus todtiana	10	30
Banksia attenuata	8	5
Banksia menziesii	8	1
Eremaea pauciflora var. pauciflora	1.5	30
Hibbertia hypericoides subsp. hypericoides	0.5	15
Mesomelaena pseudostygia	0.5	5
Stirlingia latifolia	0.5	2
Acacia applanata		+
Anigozanthos humilis subsp. humilis		+
Austrostipa macalpinei		+
Austrostipa sp.		+
Bossiaea eriocarpa		+
Brachyscome bellidioides		+
Burchardia congesta		+
Chaetanthus aristatus		+
Conostephium pendulum		+
Conostylis aurea		+
Daviesia divaricata subsp. divaricata		+
Desmocladus flexuosus		+
<i>Diuris</i> sp.		+
Drosera closterostigma		+
Eremaea asterocarpa subsp. asterocarpa		+
Hibbertia subvaginata		+
Isolepis marginata		+
Jacksonia ?sternbergiana		+
Lagenophora gracilis		+
Leucopogon polymorphus		+
Lomandra hermaphrodita		+
Opercularia spermacocea		+
Patersonia occidentalis var. occidentalis		+
Philotheca spicata		+
Poa porphyroclados		+
Podotheca chrysantha		+
Poranthera microphylla		+
Schoenus latitans		+
Scholtzia sp.		+
Stylidium ecorne		+
Thysanotus manglesianus		+
Trachymene pilosa		+
*Ursinia anthemoides		+
*Wahlenbergia capensis		+



# Site C36.02

 Date
 24/11/2021

 Botanist
 MG/DR

 Quadrat Size
 10 x 10 m

**NW Corner Coordinates** 364772mE 6555830mN

**Vegetation Unit** Low woodland of *Banksia menziesii*, *Banksia attenuata* and *Eucalyptus todtiana* 

over open shrubland of *Xanthorrhoea preissii, Eremaea* spp. and *Calytrix fraseri* over *Hibbertia hypericoides, Melaleuca clavifolia* and *Mesomelaena pseudostygia*.

**Slope** Flat

LandformUpperslope/crestSoil ColourLight brown/grey

Soil Type Sand Litter % 15 Bare Ground % 8





Species	Height (cm)	% Cover
Eucalyptus todtiana	10	30
Banksia attenuata	8	5
Banksia menziesii	8	1
Eremaea pauciflora var. pauciflora	1.5	30
Hibbertia hypericoides subsp. hypericoides	0.5	15
Mesomelaena pseudostygia	0.5	5
Stirlingia latifolia	0.5	2
?Goodeniaceae sp.		+
Acacia applanata		+
Acacia stenoptera		+
Anigozanthos humilis subsp. humilis		+
Bossiaea eriocarpa		+
Brachyscome bellidioides		+
Burchardia congesta		+
Conostephium pendulum		+
Conostylis aurea		+
Daviesia divaricata subsp. divaricata		+
Desmocladus flexuosus		+
Drosera eneabba		+
Eremaea asterocarpa subsp. asterocarpa		+
Gompholobium tomentosum		+
Isolepis marginata		+
Leucopogon polymorphus		+
Levenhookia octomaculata		+
Lobelia rhytidosperma		+
Lomandra hermaphrodita		+
Opercularia spermacocea		+
Patersonia occidentalis var. occidentalis		+
Petrophile linearis		+
Phyllangium paradoxum		+
Poa porphyroclados		+
Poranthera microphylla		+
Schoenus latitans		+
Scholtzia sp.		+
Stylidium neurophyllum		+
Synaphea spinulosa		+
Trachymene pilosa		+



# Site C37.01

 Date
 7/10/2021

 Botanist
 JA/NK

 Quadrat Size
 10 x 10 m

**NW Corner Coordinates** 364564mE 6554992mN

**Vegetation Unit** Low open woodland of *Melaleuca rhaphiophylla* over shrubland of *Kunzea* 

glabrescens, Melaleuca viminea subsp. viminea and Melaleuca teretifolia over

mixed low Cyperaceae sedgelands and \*Hypochaeris glabra.

Slope Flat Landform Wetland

Soil Colour Dark grey-brown/black

Soil Type Sandy peat/silt

**Litter %** 30 **Bare Ground %** 30

Fire Age >10 Years

**Vegetation Condition** Very Good-Excellent

**Disturbances/Impacts** Weeds





Species	Height (cm)	% Cover
Kunzea glabrescens	2	65
Melaleuca viminea subsp. viminea	2	25
Melaleuca rhaphiophylla	1.5	3
Acacia pulchella var. glaberrima	1.5	2
Machaerina juncea	0.6	2
*Aira caryophyllea		+
Caladenia flava		+
Drosera ?minutiflora		+
Drosera glanduligera		+
Elythranthera brunonis		+
Hakea varia		+
*Hypochaeris glabra		+
Jacksonia nutans		+
Melaleuca incana subsp. incana		+
Podotheca gnaphalioides		+
Trachymene pilosa		+
*Trifolium dubium		+
*Ursinia anthemoides		+
*Vulpia bromoides		+
*Brassica barrelieri subsp. oxyrrhina		Associated
Cassytha glabella forma dispar		Associated



# Site C38.01

 Date
 7/10/2021

 Botanist
 MG/DR

 Quadrat Size
 10 x 10 m

**NW Corner Coordinates** 364397mE 6555779mN

**Vegetation Unit**Banksia attenuata, Banksia menziesii and Melaleuca preissiana woodland over

shrublands of *Calytrix fraseri*, *Pericalymma ellipticum* subsp. *ellipticum* and *Xanthorrhoea preissii* over *Lomandra* spp. and *Lechenaultia stenosepala*.

Slope Gentle Landform Midslope

Soil ColourDark brown/greySoil TypeSandy loam

**Litter %** 45 **Bare Ground %** 3

Fire Age 3-5 Years
Vegetation Condition Excellent
Disturbances/Impacts Weeds





Species	Height (cm)	% Cover
Banksia attenuata	10	10
Corymbia calophylla	8	25
Banksia menziesii	8	2
Xanthorrhoea preissii	1.5	15
Hypocalymma angustifolium subsp. Swan Coastal Plain	1.5	3
Xanthorrhoea brunonis	1	5
Hibbertia hypericoides subsp. hypericoides	0.3	2
Hibbertia subvaginata	0.3	2
Lomandra caespitosa	0.3	2
Austrostipa compressa		+
Bossiaea eriocarpa		+
*Briza maxima		+
Burchardia congesta		+
Calytrix sp.		+
Cyathochaeta avenacea		+
Daviesia ?incrassata		+
Drosera menziesii		+
*Ehrharta calycina		+
*Hypochaeris glabra		+
Hypolaena exsulca		+
Lagenophora gracilis		+
Lepidosperma squamatum		+
Lomandra preissii		+
Melaleuca preissiana		+
Monotaxis occidentalis		+
Patersonia occidentalis var. occidentalis		+
Philotheca spicata		+
Phyllangium paradoxum		+
Pterostylis dilatata		+
Sowerbaea laxiflora		+
Stirlingia latifolia		+
Stylidium ecorne		+
Thysanotus patersonii		+
Trachymene pilosa		+
Wahlenbergia gracilenta		+



# Site C38.02

 Date
 24/11/2021

 Botanist
 MG/DR

 Quadrat Size
 10 x 10 m

**NW Corner Coordinates** 364397mE 6555779mN

**Vegetation Unit**Banksia attenuata, Banksia menziesii and Melaleuca preissiana woodland over

shrublands of *Calytrix fraseri*, *Pericalymma ellipticum* subsp. *ellipticum* and *Xanthorrhoea preissii* over *Lomandra* spp. and *Lechenaultia stenosepala*.

Slope Gentle Landform Midslope

Soil ColourDark brown/greySoil TypeSandy loam

**Litter %** 45 **Bare Ground %** 3

Fire Age 3-5 Years
Vegetation Condition Very Good
Disturbances/Impacts Weeds





Species	Height (cm)	% Cover
Banksia attenuata	10	10
Corymbia calophylla	8	25
Banksia menziesii	8	2
Xanthorrhoea preissii	1.5	15
Hypocalymma angustifolium subsp. Swan Coastal Plain	1.5	3
Xanthorrhoea brunonis	1	5
Hibbertia hypericoides subsp. hypericoides	0.3	4
Lomandra caespitosa	0.3	2
Austrostipa compressa		+
Bossiaea eriocarpa		+
*Briza maxima		+
Burchardia congesta		+
Calytrix sp.		+
Cyathochaeta avenacea		+
Daviesia ?incrassata		+
Drosera menziesii		+
*Ehrharta calycina		+
*Hypochaeris glabra		+
Hypolaena exsulca		+
Jacksonia sternbergiana		+
Lagenophora gracilis		+
Lepidosperma squamatum		+
Lobelia tenuior		+
Lomandra preissii		+
Melaleuca preissiana		+
Monotaxis occidentalis		+
Patersonia occidentalis var. occidentalis		+
Petrophile macrostachya		+
Philotheca spicata		+
Phyllangium paradoxum		+
Pterostylis dilatata		+
Sowerbaea laxiflora		+
Stirlingia latifolia		+
Stylidium ecorne		+
Thysanotus patersonii		+
Trachymene pilosa		+
Tricoryne tenella		+
*Ursinia anthemoides		+
Wahlenbergia gracilenta		+



# Site C39.01

 Date
 7/10/2021

 Botanist
 JA/NK

 Quadrat Size
 10 x 10 m

**NW Corner Coordinates** 365134mE 6555163mN

**Vegetation Unit** Low open woodland of *Melaleuca rhaphiophylla* over shrubland of *Kunzea* 

glabrescens, Melaleuca viminea subsp. viminea and Melaleuca teretifolia over

mixed low Cyperaceae sedgelands and \*Hypochaeris glabra.

Slope Flat Landform Wetland

Soil Colour Dark grey-brown/black

Soil Type Sandy peat/silt

**Litter %** 30 **Bare Ground %** 5

Fire Age >10 Years

**Vegetation Condition** Very Good-Excellent

**Disturbances/Impacts** Weeds, possible animal grazing





Species	Height (cm)	% Cover
Melaleuca viminea subsp. viminea	1.4	80
Kunzea glabrescens	1.4	1
Hovea trisperma	1.2	2
Cyperaceae sp. 1	0.4	2
*Vulpia bromoides	<0.1	1
Acacia saligna		+
*Aira caryophyllea		+
*Bellardia trixago		+
Cassytha glabella forma dispar		+
Drosera glanduligera		+
*Hypochaeris glabra		+
Melaleuca ?rhaphiophylla		+
Melaleuca teretifolia		+
Trachymene pilosa		+
*Trifolium dubium		+



# Site C40.01

 Date
 7/10/2021

 Botanist
 MG/DR

 Quadrat Size
 10 x 10 m

**NW Corner Coordinates** 365050mE 6555658mN

**Vegetation Unit** Low open forest of *Melaleuca preissiana* with scattered *Banksia littoralis* and areas

of Callitris pyramidalis over mixed shrublands of Hypocalymma angustifolium, Xanthorrhoea preissii and Kunzea micrantha subsp. micrantha and Banksia

telmatiaea over mixed dense herb/sedgeland.

Slope Flat

**Landform** Floodplain

Soil Colour Dark brown/black

**Soil Type** Peaty loam

**Litter %** 60 **Bare Ground %** 3

Fire Age 3-5 Years
Vegetation Condition Excellent

**Disturbances/Impacts** Herby weeds, seasonal inundation





Species	Height (cm)	% Cover
Melaleuca preissiana	15	40
Xanthorrhoea preissii	3	25
Kunzea micrantha subsp. micrantha	3	5
Hakea varia	2	2
Xanthorrhoea brunonis	1	10
Acacia saligna		+
*Aira cupaniana		+
Banksia littoralis		+
*Briza minor		+
Comesperma confertum		+
Drosera menziesii		+
Elythranthera brunonis		+
Gompholobium tomentosum		+
Hydrocotyle tetragonocarpa		+
Hypocalymma angustifolium subsp. Swan Coastal Plain		+
*Hypochaeris glabra		+
Pericalymma ellipticum var. ellipticum		+
Podotheca chrysantha		+
Pterostylis ?dilatata		+
Rhodanthe citrina		+
Trachymene pilosa		+
*Vulpia myuros		+



# Site C41.01

**Date** 7/10/2021 **Botanist** JA/NK 10 x 10 m **Quadrat Size** 

**NW Corner Coordinates** 365409mE 6555419mN

**Vegetation Unit** Low woodland of Banksia menziesii, Banksia attenuata and Eucalyptus todtiana

over open shrubland of Xanthorrhoea preissii, Eremaea spp. and Calytrix fraseri

over Hibbertia hypericoides, Melaleuca clavifolia and Mesomelaena pseudostygia.

Slope Moderate Landform Low rise **Soil Colour** Grey-white Soil Type Sand Litter % 35 **Bare Ground %** 30

>10 Years Fire Age **Vegetation Condition** Excellent

**Disturbances/Impacts** Possible animal grazing



Species	Height (cm)	% Cover
Banksia menziesii	6.5	20
Banksia attenuata	6.5	10
Eucalyptus todtiana	4.5	7
Calytrix fraseri	2	1
Allocasuarina humilis	1.8	4
Hibbertia hypericoides	0.5	30
Mesomelaena pseudostygia	0.5	15
Alexgeorgea nitens		+



Species	Height (cm)	% Cover
Anigozanthos humilis subsp. humilis		+
Austrostipa compressa		+
Bossiaea eriocarpa		+
Brachyscome bellidioides		+
Burchardia congesta		+
Conospermum stoechadis subsp. stoechadis		+
Conostephium pendulum		+
Conostylis teretifolia subsp. teretifolia		+
Corynotheca ?micrantha		+
Cyanothamnus subsessilis		+
Desmocladus virgatus		+
Drosera ?erythrorhiza		+
Drosera ?minutiflora		+
Drosera macrantha		+
Elythranthera brunonis		+
Eremaea asterocarpa		+
Eremaea pauciflora var. lonchophylla		+
Hibbertia subvaginata		+
Lepidosperma leptostachyum		+
Leporella fimbriata		+
Leptospermum spinescens		+
Leucopogon polymorphus		+
Lyginia barbata		+
Lyginia imberbis		+
Petrophile linearis		+
Petrophile macrostachya		+
Phyllangium sp.		+
Pimelea sulphurea		+
Podotheca gnaphalioides		+
Poranthera microphylla		+
Pyrorchis nigricans		+
Schoenus clandestinus		+
Stirlingia latifolia		+
Stylidium ?perpusillum		+
Stylidium diuroides		+
Stylidium neurophyllum		+
Stylidium repens		+
Synaphea spinulosa		+
Thysanotus manglesianus		+
Trachymene pilosa		+
*Ursinia anthemoides		+
Verticordia nitens		+
Xanthorrhoea preissii		+
Xanthosia huegelii		+
Nananosia nacyciii		<u>'</u>



# Site C41.02

Slope

**Bare Ground %** 

 Date
 25/11/2021

 Botanist
 DR/MG

 Quadrat Size
 10 x 10 m

**NW Corner Coordinates** 365409mE 6555419mN

**Vegetation Unit** Low woodland of *Banksia menziesii*, *Banksia attenuata* and *Eucalyptus todtiana* 

over open shrubland of *Xanthorrhoea preissii, Eremaea* spp. and *Calytrix fraseri* over *Hibbertia hypericoides, Melaleuca clavifolia* and *Mesomelaena pseudostygia*.

Moderate

30

LandformLow riseSoil ColourGrey-whiteSoil TypeSandLitter %35

Fire Age >10 Years
Vegetation Condition Excellent

**Disturbances/Impacts** Possible animal grazing



Species	Height (cm)	% Cover
Banksia menziesii	6.5	20
Banksia attenuata	6.5	10
Eucalyptus todtiana	4.5	7
Calytrix fraseri	2	1
Allocasuarina humilis	1.8	2
Hibbertia hypericoides	0.5	30



Species	Height (cm)	% Cover
Mesomelaena pseudostygia	0.5	15
Alexgeorgea nitens		+
Anigozanthos humilis subsp. humilis		+
Austrostipa compressa		+
Bossiaea eriocarpa		+
Burchardia congesta		+
Conospermum stoechadis subsp. stoechadis		+
Conostephium pendulum		+
Conostylis setigera		+
Desmocladus virgatus		+
Drosera eneabba		+
Drosera macrantha		+
Eremaea asterocarpa		+
Eremaea pauciflora var. lonchophylla		+
Gompholobium tomentosum		+
Hemiandra linearis		+
Hibbertia huegelii		+
Hibbertia subvaginata		+
Lepidosperma leptostachyum		+
Leptospermum spinescens		+
Leucopogon polymorphus		+
Levenhookia octomaculata		+
Lobelia tenuior		+
Lyginia barbata		+
Lyginia imberbis		+
Opercularia vaginata		+
Petrophile linearis		+
Petrophile macrostachya		+
Phyllangium sp.		+
Pimelea sulphurea		+
Podotheca gnaphalioides		+
Stirlingia latifolia		+
Stylidium diuroides		+
Stylidium neurophyllum		+
Stylidium repens		+
Synaphea spinulosa		+
Trachymene pilosa		+
Tripterococcus brunonis		+
*Ursinia anthemoides		+
Verticordia nitens		+
Xanthorrhoea preissii		+



# Site C42.01

**Date** 10/7/2021 3:40:00 PM

**NW Corner Coordinates** 364968mE 6555241mN

**Vegetation Unit** Low open forest of *Melaleuca preissiana* with scattered *Banksia littoralis* and areas

of Callitris pyramidalis over mixed shrublands of Hypocalymma angustifolium, Xanthorrhoea preissii and Kunzea micrantha subsp. micrantha and Banksia

telmatiaea over mixed dense herb/sedgeland.

Slope Flat

**Landform** Floodplain

Soil Colour Dark brown/black

**Soil Type** Peaty loam

**Litter %** 10 **Bare Ground %** 1

Fire Age >10 Years
Vegetation Condition Excellent
Disturbances/Impacts NIL





Species	Height (cm)	% Cover
Callitris pyramidalis	4	50
Melaleuca viminea subsp. viminea	1.5	30
Xanthorrhoea preissii	1.5	5
Gahnia trifida	0.8	2
Lomandra micrantha subsp. micrantha	0.5	15
Schoenus laevigatus	0.5	8
Acacia pulchella		+
*Aira cupaniana		+
*Arctotheca calendula		+
Austrostipa compressa		+
Banksia littoralis		+
Caladenia sp.		+
Crassula colorata		+
Elythranthera brunonis		+
Heliophila pusilla		+
*Hypochaeris glabra		+
Kunzea micrantha		+
Opercularia spermacocea		+
Phyllangium divergens		+
Podotheca chrysantha		+
Rhodanthe citrina		+
Siloxerus filifolius		+
Trachymene pilosa		+
*Ursinia anthemoides		+



# **APPENDIX G – RECORDED SIGNIFICANT FLORA LOCATIONS**

Species	Co-ordinates	Minimum No. Plants
Banksia dallanneyi subsp. pollosta	364490mE 6554480mN	1
Dillwynia dillwynioides	365626mE 6554048mN	1
Dodonaea hackettiana	364435mE 6555690mN	20
Dodonaea hackettiana	364476mE 6555667mN	1
Dodonaea hackettiana	365177mE 6553597mN	6
Verticordia lindleyi subsp. lindleyi	363974mE 6556778mN	1



# **APPENDIX H – RECORDED FAUNA SPECIES**

Common Name	Species Name	Status	Observation
Birds			
Australian Magpie	Cracticus tibicen		Sighted
Australian Ringneck	Platycercus zonarius		Sighted
Australian White Ibis	Threskiornis moluccus		Sighted
Black-faced Cuckoo-shrike	Coracina novaehollandiae		Sighted
Brown Honeyeater	Lichmera indistincta		Sighted
Carnaby's Black-Cockatoo	Calyptorhynchus latirostris	CS1 (EN, S2)	Sighted
Common Bronzewing	Phaps chalcoptera		Sighted
Laughing Kookaburra	Dacelo novaeguineae	Introduced	Sighted
Little Corella	Cacatua sanguinea		Sighted
Magpie-lark	Grallina cyanoleuca		Sighted
New Holland Honeyeater	Phylidonyris novaehollandiae		Sighted
Rufous Whistler	Pachycephala rufiventris		Sighted
Shining Bronze-Cuckoo	Chalcites lucidus		Sighted
Silvereye	Zosterops lateralis		Sighted
Splendid Fairy-wren	Malurus splendens		Sighted
Straw-necked Ibis	Threskiornis spinicollis		Sighted
Wedge-tailed Eagle	Aquila audax		Sighted
Western Wattlebird	Anthochaera lunulata		Sighted
Mammals			
Pig	Sus scrofa	Introduced	Diggings
Rabbit	Oryctolagus cuniculus	Introduced	Scats



# **APPENDIX I – EXPECTED FAUNA ASSEMBLAGE**

Species	Common Name	Conservation Status	Status in survey area	Recorded	Source
FROGS		'			
Crinia glauerti	Clicking Froglet		regular visitor		1,2
Crinia insignifera	Squelching Froglet		regular visitor		2
Heleioporus eyrei	Moaning Frog		resident		2
Heleioporus psammophilus	Sand Frog		resident		2
Limnodynastes dorsalis	Pobblebonk		resident		1,2
Litoria adelaidensis	Slender Tree Frog		regular visitor		1, 2
Litoria moorei	Motorbike Frog		regular visitor		1,2
Myobatrachus gouldii	Turtle Frog		regular visitor		
Neobatrahus pelobatoides	Humming Frog		regular visitor		2
Pseudophryne guentheri	Crawling Toadlet		regular visitor		2
BIRDS					
Acanthagenys rufogularis	Spiny-cheeked Honeyeater		vagrant		1,2
Acanthiza apicalis	Inland Thornbill		resident		1,2
Acanthiza chrysorrhoa	Yellow-rumped Thornbill		resident		1,2
Acanthiza inornata	Western Thornbill		resident		1,2
Acanthorhynchus superciliosus	Western Spinebill		resident		1,2
Accipiter cirrocephalus	Collared Sparrowhawk		resident		1,2
Accipiter fasciatus	Brown Goshawk		resident		1,2
Aegotheles cristatus	Australian Owlet-nightjar		regular visitor		
Anthochaera carunculata	Red Wattlebird		resident		1,2
Anthochaera lunulata	Western Wattlebird		resident	+	1,2
Anthus novaeseelandiae	Australasian Pipit		regular visitor		1
Apus pacificus	Fork-tailed Swift	CS1 (M, S5)	irregular visitor		1,3
Aquila audax	Wedge-tailed Eagle		regular visitor	+	1,2
Artamus cinereus	Black-faced Woodswallow		resident		1,2
Artamus cyanopterus	Dusky Woodswallow		regular visitor		1,2
Cacatua galerita	Sulphur-crested Corella	Int	vagrant		1
Cacatua pastinator	Western Corella		regular visitor		1,2
Cacatua sanguinea	Little Corella		irregular visitor +		1,2
Cacatua tenuirostris	Long-billed Corella	Int	irregular visitor		1
Cacomantis flabelliformis	Fan-tailed Cuckoo		regular visitor		1,2
Cacomantis pallidus	Pallid Cuckoo		regular visitor		1,2
Calamanthus campestris	Rufous Fieldwren		irregular visitor		1



Species	Common Name	Conservation Status	Status in survey area	Recorded	Source
Calyptorhynchus banksii naso	Forest Red-tailed Black-Cockatoo	CS1 (V, S3)	irregular visitor		1,2,3
Calyptorhynchus baudinii	Baudin's Black-Cockatoo	CS1 (V, S2)	vagrant		1
Calyptorhynchus latirostris	Carnaby's Black-Cockatoo	CS1 (E, S2)	regular visitor	+	1,2,3
Certhionyx variegatus	Pied Honeyeater		vagrant		1
Chalcites basali	Horsfield's Bronze-Cuckoo		regular visitor		1
Chalcites lucidus	Shining Bronze-Cuckoo		regular visitor	+	1
Chalcites osculans	Black-eared Cuckoo		vagrant		1
Cheramoeca leucosterna	White-backed Swallow		irregular visitor		1,2
Cincloramphus cruralis	Brown Songlark		irregular visitor		1
Cincloramphus mathewsi	Rufous Songlark		regular visitor		1
Circus assimilis	Spotted Harrier		irregular visitor		1,2
Colluricincla harmonica	Grey Shrike-thrush		resident		1,2
Columba livia	Rock Dove/Feral Pigeon	Int	vagrant		1
Coracina novaehollandiae	Black-faced Cuckoo-shrike		resident	+	1,2
Corvus bennetti	Little Crow		vagrant		1,2
Corvus coronoides	Australian Raven		resident		1,2
Coturnix pectoralis	Stubble Quail		regular visitor		1
Cracticus nigrogularis	Pied Butcherbird		vagrant		1,2
Cracticus tibicen	Australian Magpie		resident	+	1,2
Cracticus torquatus	Grey Butcherbird		resident		1,2
Dacelo novaeguineae	Laughing Kookaburra	Int	resident	+	1,2
Daphoenositta chrysoptera	Varied Sittella		resident		1,2
Dicaeum hirundinaceum	Mistletoebird		resident		1,2
Dromaius novaehollandiae	Emu		resident		1,2
Elanus caeruleus (axillaris)	Black-shouldered Kite		regular visitor		1,2
Eolophus roseicapillus	Galah		resident		1,2
Eopsaltria georgiana	White-breasted Robin		irregular visitor		1,2
Epthianura tricolor	Crimson Chat		irregular visitor		1
Falco berigora	Brown Falcon		regular visitor		2
Falco cenchroides	Nankeen Kestrel		regular visitor		1,2
Falco longipennis	Australian Hobby		resident		1,2
Falco peregrinus	Peregrine Falcon	CS1 (S7)	resident		1
Gavicalis virescens	Singing Honeyeater		resident		1
Gerygone fusca	Western Gerygone		resident		1,2
Glossopsitta porphyrocephala	Purple-crowned Lorikeet	irregular visitor			



Species	Common Name	Conservation Status	Status in survey area	Recorded	Source
Glyciphila melanops	Tawny-crowned Honeyeater		regular visitor		1,2
Grallina cyanoleuca	Magpie-lark		resident	+	1,2
Haliastur sphenurus	Whistling Kite		regular visitor		1,2
Hieraaetus morphnoides	Little Eagle		regular visitor		1,2
Hirundo neoxena	Welcome Swallow		resident		1,2
Lalage sueurii	White-winged Triller		regular visitor		1
Lichmera indistincta	Brown Honeyeater		resident	+	1,2
Lophoictinia isura	Square-tailed Kite	CS3 (WR)	regular visitor		1
Malurus assimilis	Purple-backed Fairy-wren		resident		1,2
Malurus leucopterus	White-winged Fairy-wren		regular visitor		1,2
Malurus splendens	Splendid Fairy-wren		resident	+	1,2
Manorina flavigula	Yellow-throated Miner		regular visitor		1,2
Melanodryas cucullata	Hooded Robin		regular visitor		1
Melithreptus brevirostris	Brown-headed Honeyeater		regular visitor		1,2
Melopsittacus undulatus	Budgerigar		Vagrant		1
Merops ornatus	Rainbow Bee-eater		regular visitor		1,2
Myiagra inquieta	Restless Flycatcher	CS3 (HS)	irregular visitor		1,2
Neophema elegans	Elegant Parrot		regular visitor		1
Ninox boobook	Southern Boobook		resident		1
Ninox connivens	Barking Owl (South-west pop'n)	CS2 (P2, WR)	vagrant		
Ocyphaps lophotes	Crested Pigeon		regular visitor		1,2
Oreoica gutturalis	Crested Bellbird		irregular visitor		1
Pachycephala fuliginosa	Western Whistler		resident		1
Pachycephala rufiventris	Rufous Whistler		resident	+	1,2
Pardalotus punctatus	Spotted Pardalote		regular visitor		1
Pardalotus striatus	Striated Pardalote		resident		1,2
Petrochelidon ariel	Fairy Martin		irregular visitor		
Petrochelidon nigricans	Tree Martin		regular visitor		1,2
Petroica boodang	Scarlet Robin		resident		1,2
Petroica goodenovii	Red-capped Robin		resident		1,2
Phaps chalcoptera	Common Bronzewing		resident	+	1,2
Phaps elegans	Brush Bronzewing		resident		
Phylidonyris niger	White-cheeked Honeyeater		resident		1,2
Phylidonyris novaehollandiae	New Holland Honeyeater		resident	ent +	
Platalea flavipes	Yellow-billed Spoonbill		irregular visitor		1,2
Platycercus icterotis	Western Rosella	CS3 (WR)	irregular visitor		1,2



Species	Common Name	Conservation Status	Status in survey area	Recorded	Source
Platycercus zonarius	Australian Ringneck		resident	+	1,2
Podargus strigoides	Tawny Frogmouth		resident		1
Polytelis anthopeplus	Regent Parrot		irregular visitor		1
Purpureicephalus spurius	Red-capped Parrot		resident		1,2
Rhipidura albiscapa	Grey Fantail		resident		1,2
Rhipidura leucophrys	Willie Wagtail		resident		1,2
Sericornis frontalis	White-browed Scrubwren		resident		1,2
Smicrornis brevirostris	Weebill		resident		1,2
Stipiturus malachurus	Southern Emu-wren	CS3 (HS)	regular visitor		1
Strepera versicolor	Grey Currawong		irregular visitor		1,2
Streptopelia chinesensis	Spotted Dove	Int	irregular visitor		1,2
Streptopelia senegalensis	Laughing Dove	Int	irregular visitor		1,2
Sugomel niger	Black Honeyeater		irregular visitor		1
Threskiornis moluccus	Australian White Ibis		regular visitor	+	1
Threskiornis spinicollis	Straw-necked Ibis		irregular visitor	+	1,2
Todiramphus sanctus	Sacred Kingfisher		regular visitor		1,2
Trichoglossus haematodus	Rainbow Lorikeet	Int	irregular visitor		
Turnix varius	Painted Button-quail		resident		
Turnix velox	Little Button-quail		resident		
Tyto javanica	Eastern Barn Owl		regular visitor		1
Tyto novaehollandeae	Masked Owl	CS2 (P3, WR)	vagrant		
Vanellus tricolor	Banded Lapwing		irregular visitor		1
Zosterops lateralis	Silvereye		resident	+	1,2
MAMMALS					
Austronomus (Tadarida) australis	White-striped Freetail-Bat		regular visitor		
Cercartetus concinnus	Western Pygmy-possum	CS3 (LS)	resident		
Chalinolobus gouldii	Gould's Wattled Bat		resident		1,2
Dasyurus geoffroii	Chuditch	CS1 (V, S3)	vagrant		2,3
Felis catus	Cat	Int	resident		3
Hydromys chrysogaster	Rakali (water-rat)	CS2 (P4)	irregular visitor	irregular visitor	
Isoodon fusciventer	Quenda	CS2 (P5)	vagrant		
Macropus fuliginosus	Western Grey Kangaroo		resident		1,2
Mus musculus	House Mouse	Int	resident	resident	
Notamacropus irma	Brush Wallaby	CS2 (P4)	resident		1,2
Nyctophilus geoffroyi	Lesser Long-eared Bat		resident		1,2
Nyctophilus major major	Western long-eared Bat		resident		



Species	Common Name	Conservation Status	Status in survey area	Recorded	Source
Oryctolagus cuniculus	Rabbit	Int	resident	+ (scats)	1,3
Ozimops kitcheneri	Western Freetail-Bat	CS3 (LS)	resident	esident	
Pseudomys albocinereus	Noodji, Ash-grey Mouse	CS3 (LS)	resident		1,2
Rattus rattus	Black Rat	Int	resident		1,2
Sminthopsis dolichura	Little Long-tailed Dunnart (coastal plain form)	CS3 (LS)	resident		
Sminthopsis fuliginosus	Grey-bellied Dunnart	CS3 (LS)	resident		
Sus scrofa	Pig	Int	regular visitor (diggings)		ВСЕ
Tachyglossus aculeatus	Echidna		resident		1,2
Tarsipes rostratus	Honey Possum	CS3 (LS)	resident		
Trichosurus vulpecula	Brushtail Possum		regular visitor		
Vespadelus regulus	Southern Forest Bat		resident		1,2
Vulpes vulpes	Red Fox	Int	resident		3
REPTILES					
Anilios australis	Southern Blind Snake		resident		1
Aprasia repens	Sand-plain Worm-lizard		resident		2
Brachyurophis fasciolatus	Narrow-banded Burrowing Snake		resident		1,2
Brachyurophis semifasciatus	Southern Shovel-nosed Snake		resident		2
Chelodina oblonga	South-west Long-necked Tortoise		irregular visitor		1
Christinus marmoratus	Marbled Gecko		resident		1
Crenadactylus occelatus	Clawless Gecko		resident		1
Cryptoblepharus buchananii	Buchanan's Snake-eyed Skink		resident		2
Ctenophorus adelaidensis	Western Heath Dragon		resident		1,2
Ctenotus australis	Western Limestone Ctenotus		resident		
Ctenotus fallens	West Coast Ctenotus		resident		2
Ctenotus gemmula	Jewelled Sand-plain Skink	CS2 (P3)	resident		
Ctenotus impar	Odd-striped Ctenotus		resident		
Cyclodomorphus celatus	Western Slender Blue-tongue		resident		1,2
Delma concinna	Javelin Legless Lizard		resident		1
Delma fraseri	Fraser's Legless Lizard		resident		1
Delma grayii	Gray's Legless Lizard		resident		
Demansia reticulata	Yellow-faced Whip Snake		resident		1,2
Echiopsis curta	Bardick		resident		1,2
Egernia kingii	King's Skink		resident		1
Egernia napoleonis	Salmon-bellied Skink		resident		1,2



Species	Common Name	Conservation Status	Status in survey area	Recorded	Source
Hemiergis quadrilineata	Two-toed Earless Skink		resident		2
Lerista christinae	Bold-striped Slider	CS3	resident		
Lerista elegans	West Coast Four-toed Slider		resident		2
Lerista lineopunctulata	West Coast Line-spotted Slider		resident		1
Lerista praepedita	West Coast Worm-slider		resident		2
Lialis burtonis	Burton's Legless Lizard		resident		1,2
Liopholis multiscutata	Bull Skink		resident		1
Lucasium alboguttatum	White Spotted Gecko		resident		2
Menetia greyii	Common Dwarf Skink		resident		1,2
Morelia spilota imbricata	Carpet Python (south-west pop'n)	CS3	resident		2
Morethia lineoocellata	Western Pale-flecked Morethia		resident		
Morethia obscura	Dusky Morethia		resident		2
Neelaps bimaculatus	Black-naped Snake		resident		1
Neelaps calonotos	Black-striped Snake	CS2 (P3)	resident		1
Notechis scutatus	Tiger Snake		resident		
Parasuta gouldii	Gould's Snake		resident		1
Parasuta nigreceps	Black-backed Snake		resident		1,2
Pletholax gracilis	Keeled Legless Lizard		resident		
Pogona minor minor	Western Bearded Dragon		resident		1,2
Pseudechis australis	Mulga Snake		resident		
Pseudonaja affinis	Dugite		resident		2
Pygopus lepidopodus	Common Scaly-foot		resident		1,2
Simoselaps bertholdi	Jan's Banded Snake		resident		
SIGNIFICANT INVERTEBRA	ATES				
Aname mellosa group	Spider	CS3 (SRE)	resident		BCE
Antichiropus UBS2	Millipede	CS3 (SRE)	resident		BCE
Glossurocolletes bilobatus	Short-tongued bee	CS2 (P2)	resident		1
Hesperocolletes douglasi	Short-tongued bee	CS1 (Ex, S1)	resident		1
Hylaeus globuliferus	Woolybush bee	CS2 (P3)	resident		2
Kwonkan sp.	Spider	CS3 (SRE)	resident		BCE
Leioproctus contrarius	Short-tongued bee	CS2 (P3)	resident		1,2
Synemon gratiosa	Graceful Sunmoth	CS2 (P4)	irregular visitor		2

Source: 1 (Atlas of Living Australia, ALA 2021), 2 (NatureMap, DBCA 2021b), 3 (PMST, DAWE 2021d), 4 (BCE database)



# **APPENDIX J – POTENTIAL BLACK-COCKATOO BREEDING TREES**

Species	Co-ordinates	Life Status	DBH (mm)	Rank
Corymbia calophylla	364463mE 6555775mN	Alive	500	5
Corymbia calophylla	364453mE 6555757mN	Alive	650	4
Corymbia calophylla	364426mE 6555782mN	Alive	600	5
Corymbia calophylla	364644mE 6555362mN	Alive	550	4
Corymbia calophylla	364654mE 6555387mN	Alive	500	5
Corymbia calophylla	365120mE 6554358mN	Alive	550	5
Corymbia calophylla	364475mE 6555775mN	Alive	500	5
Corymbia calophylla	364493mE 6555804mN	Alive	500	5
Corymbia calophylla	364537mE 6555760mN	Alive	500	5
Corymbia calophylla	364497mE 6555709mN	Alive	500	5
Corymbia calophylla	364452mE 6555647mN	Alive	800	4
Corymbia calophylla	364457mE 6555661mN	Alive	550	4
Corymbia calophylla	364577mE 6555301mN	Alive	800	4
Corymbia calophylla	364579mE 6555290mN	Alive	500	5
Corymbia calophylla	364589mE 6555297mN	Alive	500	4
Corymbia calophylla	364592mE 6555287mN	Alive	500	5
Corymbia calophylla	364643mE 6555423mN	Alive	600	4
Corymbia calophylla	364678mE 6555428mN	Alive	700	3*
Corymbia calophylla	364686mE 6555435mN	Alive	600	5
Corymbia calophylla	364642mE 6555419mN	Alive	700	5
Corymbia calophylla	365196mE 6554414mN	Alive	500	5

<sup>\*</sup>Tree suitable for breeding (Rank 3)