Appendix A. Figures

Document No: D21#154527 Page 75 of 105

Figure 1 – Proposed Action Location and Development Envelope

Document No: D21#154527 Page 76 of 105

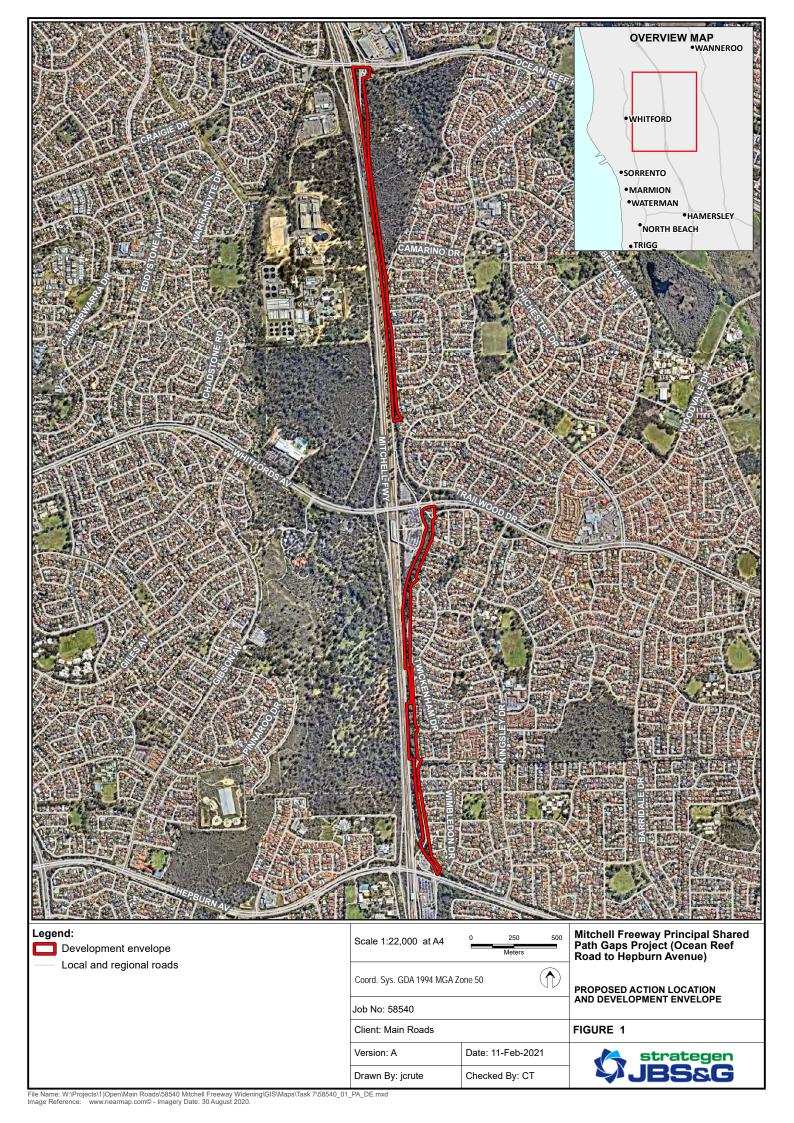


Figure 2 – Proposed Action Design Drawings

Document No: D21#154527 Page 77 of 105



Version: A

Drawn By: hsullivan

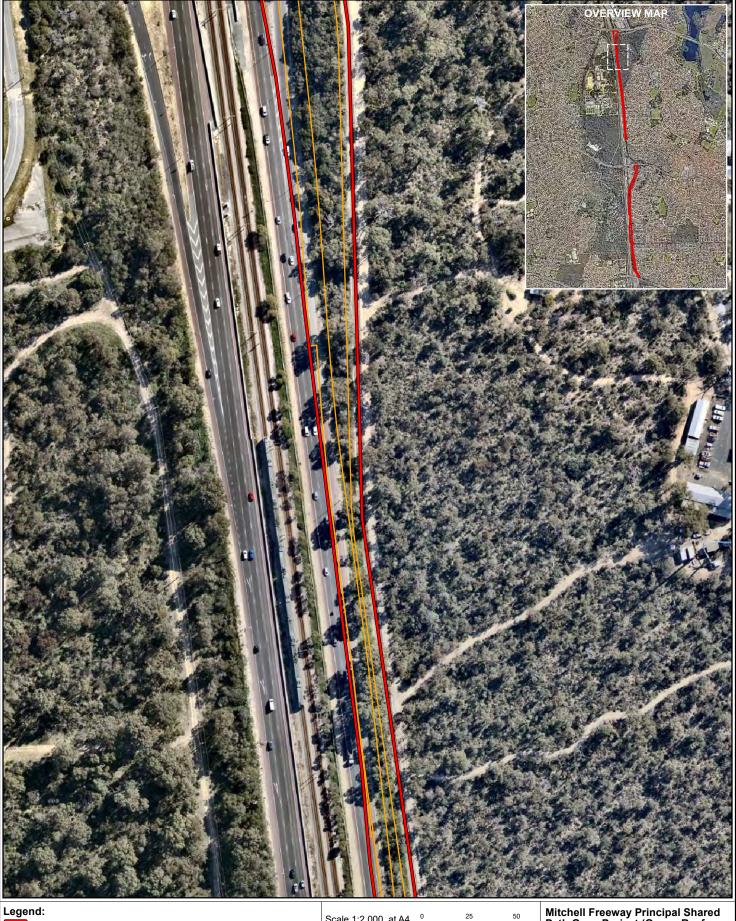
Development envelope PSP and on-ramps

Coord. Sys. GDA 1994 MGA Zone 50 PROPOSED ACTION DESIGN DRAWINGS Job No: 58540 FIGURE 2 Client: Main Roads

Date: 12-Feb-2021

Checked By: CT

strategen J**BS&G**



Development envelope
PSP and on-ramps

Scale 1:2,000 at A4 0 25 50 metres

Coord. Sys. GDA 1994 MGA Zone 50

Mitchell Freeway Principal Shared Path Gaps Project (Ocean Reef Road to Hepburn Avenue)

PROPOSED ACTION DESIGN DRAWINGS

PAGE 2

Job No: 58540

Client: Main Roads FIGURE 2

Version: A Date: 12-Feb-2021

Drawn By: hsullivan Checked By: CT

\$\frac{\strategen}{JBS&G}



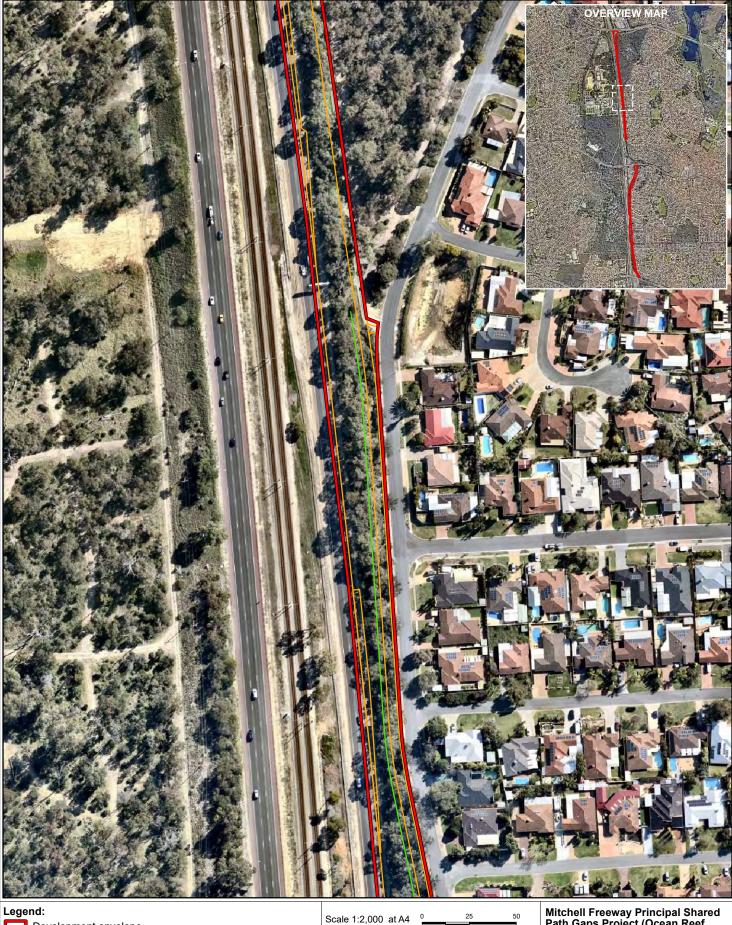
Version: A

Date: 12-Feb-2021

Checked By: CT

strategen J**BS&G**








Noise walls

PSP and on-ramps

	metres	Road to Hepburn A	
Coord. Sys. GDA 1994 MGA Zo	ne 50	PROPOSED ACTION I	DESIGN DRAWINGS
Job No: 58540			
Client: Main Roads		FIGURE 2	PAGE 4
Version: A	Date: 12-Feb-2021	str.	ategen
Drawn By: hsullivan	Checked By: CT	₩JB	S&G





Noise walls

PSP and on-ramps

Scale 1:2,000 at A4 Coord. Sys. GDA 1994 MGA Zone 50

Mitchell Freeway Principal Shared Path Gaps Project (Ocean Reef Road to Hepburn Avenue)


PROPOSED ACTION DESIGN DRAWINGS

Job No: 58540

FIGURE 2 Client: Main Roads

Version: A Date: 12-Feb-2021 Drawn By: hsullivan Checked By: CT

strategen J**BS&G**



Noise walls

PSP and on-ramps

Scale 1:2,000 at A4	0	25 metres	50
Coord. Sys. GDA 1994 MGA Zone 50		one 50	(<u>^</u>)

Mitchell Freeway Principal Shared Path Gaps Project (Ocean Reef Road to Hepburn Avenue)

PROPOSED ACTION DESIGN DRAWINGS

Job No: 58540

Client: Main Roads FIGURE 2

Version: A Date: 12-Feb-2021

Drawn By: hsullivan Checked By: CT


\$\frac{\strategen}{JBS&G}

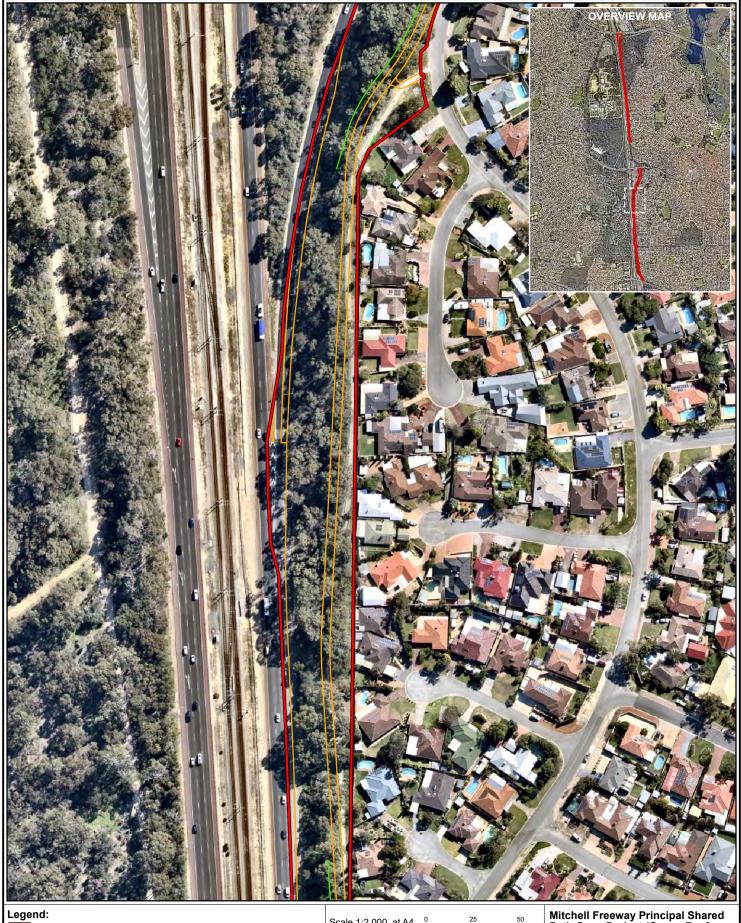




Noise walls

PSP and on-ramps

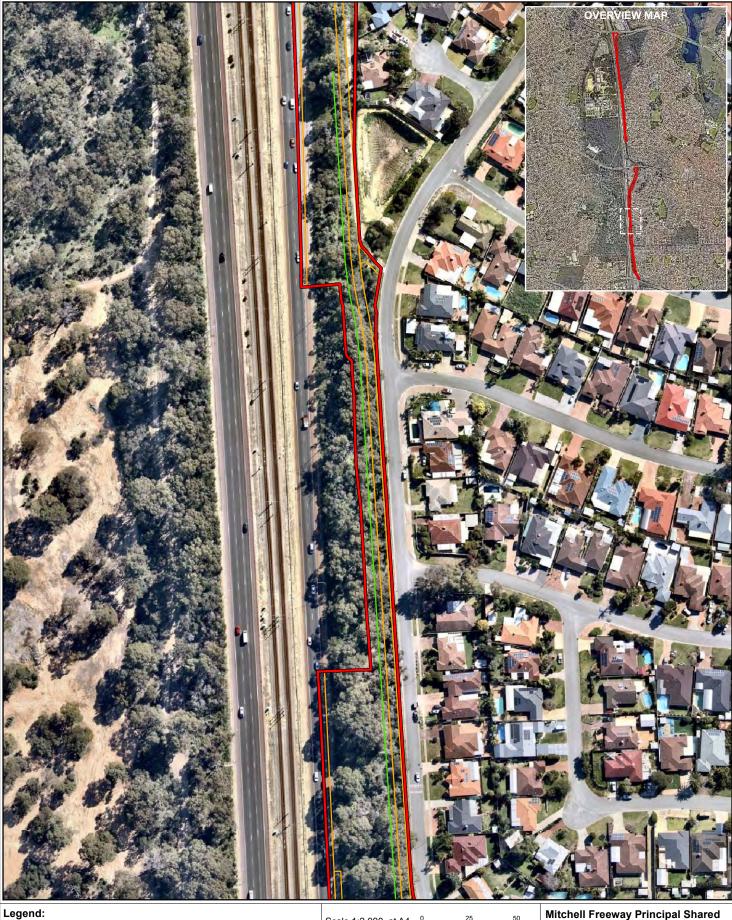




Noise walls

PSP and on-ramps

Scale 1:2,000 at A4	metres	Path Gaps Project Road to Hepburn	(Ocean Reef Avenue)
Coord. Sys. GDA 1994 MGA Zo	one 50	PROPOSED ACTION	DESIGN DRAWINGS
Job No: 58540			
Client: Main Roads		FIGURE 2	PAGE 8
Version: A	Date: 12-Feb-2021	str	ategen
Drawn By: hsullivan	Checked By: CT		S&G



Noise walls

PSP and on-ramps

5	Scale 1:2,000 at A4	0	25 metres	50
(Coord. Sys. GDA 1994 M	GA Zo	ne 50	

Mitchell Freeway Principal Shared Path Gaps Project (Ocean Reef Road to Hepburn Avenue)

PROPOSED ACTION DESIGN DRAWINGS


Job No: 58540

Client: Main Roads FIGURE 2

Version: A Date: 12-Feb-2021

Drawn By: hsullivan Checked By: CT





Noise walls

PSP and on-ramps

Scale 1:2,000 at A4 0 25 50 metres

Coord. Sys. GDA 1994 MGA Zone 50

Mitchell Freeway Principal Shared Path Gaps Project (Ocean Reef Road to Hepburn Avenue)

PROPOSED ACTION DESIGN DRAWINGS

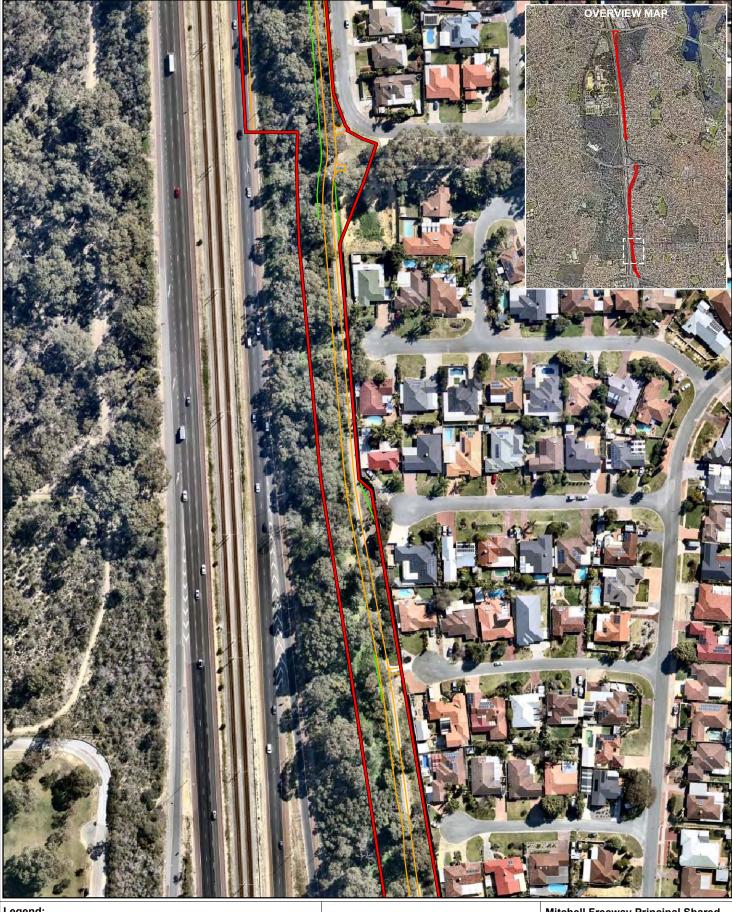
Job No: 58540

Client: Main Roads FIGURE 2

Version: A Date: 12-Feb-2021

Drawn By: hsullivan Checked By: CT

\$\frac{\strategen}{JBS&G}





Noise walls

PSP and on-ramps



Mitchell Freeway Principal Shared Path Gaps Project (Ocean Reef Road to Hepburn Avenue)

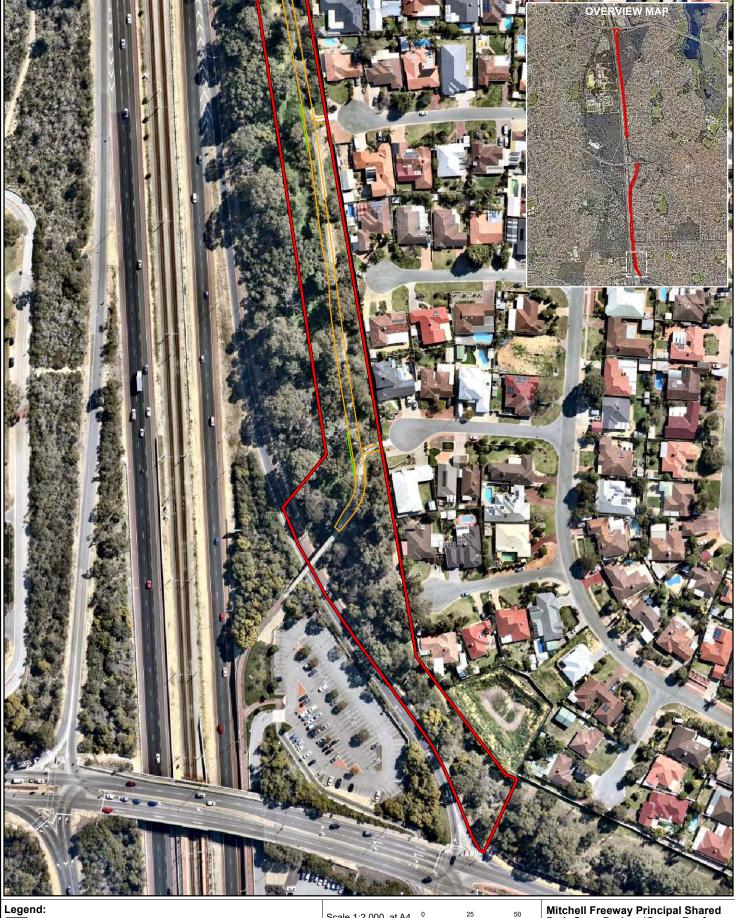
PROPOSED ACTION DESIGN DRAWINGS

Job No: 58540

FIGURE 2 Client: Main Roads

Version: A Date: 12-Feb-2021 Drawn By: hsullivan Checked By: CT







Noise walls

PSP and on-ramps


Scale 1.2,000 at A4	metres	Path Gaps Project (Oc Road to Hepburn Aver	
Coord. Sys. GDA 1994 MGA Zone 50		PROPOSED ACTION DES	IGN DRAWINGS
Job No: 58540			
Client: Main Roads		FIGURE 2	PAGE 12
Version: A	Date: 12-Feb-2021	🤼 strat	egen
Drawn By: hsullivan	Checked By: CT	\$\frac{\strat}{JBS}	s.G
PA Design myd			


Figure 3 – Alternatives Considered

Document No: D21#154527 Page 78 of 105










Drawn By: hsullivan

Checked By: CT



Preliminary development envelope

Cadastral boundary

Local and regional roads

Scale 1:2,000 at A4	0	25	50
		metres	

Mitchell Freeway Principal Shared Path Gaps Project (Ocean Reef Road to Hepburn Avenue)

ALTERNATIVES CONSIDERED

Coord. Sys. GDA 1994 MGA Zone 50

Job No: 58540

Client: Main Roads

FIGURE 3

PAGE 5 of 12

Version: A Date: 16-Feb-2021

Drawn By: hsullivan Checked By: CT





Cadastral boundary

Local and regional roads

Scale 1:2,000 at A4	0	25 metres	50
Coord. Sys. GDA 1994 MG	GA Zone	50	\bigcirc

Job No: 58540

Client: Main Roads

Version: A Date: 16-Feb-2021 Drawn By: hsullivan Checked By: CT

ALTERNATIVES CONSIDERED

FIGURE 3 PAGE 6 of 12





Preliminary development envelope

Cadastral boundary

Local and regional roads

Scale 1:2,000 at A4	0	25	50
		metres	

Checked By: CT

Coord. Sys. GDA 1994 MGA Zone 50

______A

Mitchell Freeway Principal Shared Path Gaps Project (Ocean Reef Road to Hepburn Avenue)

ALTERNATIVES CONSIDERED

Job No: 58540

Version: A

Client: Main Roads

Drawn By: hsullivan

Date: 16-Feb-2021

FIGURE 3

PAGE 7 of 12





Preliminary development envelope

Cadastral boundary

Local and regional roads

Scale 1:2,000 at A4	0	25	50
00010 1.2,000 01714		metres	

Coord. Sys. GDA 1994 MGA Zone 50

Mitchell Freeway Principal Shared Path Gaps Project (Ocean Reef Road to Hepburn Avenue)

ALTERNATIVES CONSIDERED

Job No: 58540

Client: Main Roads

FIGURE 3

PAGE 8 of 12

Version: A Date: 16-Feb-2021 Drawn By: hsullivan Checked By: CT









Drawn By: hsullivan

Checked By: CT



Preliminary development envelope


Cadastral boundary


Local and regional roads

Drawn By: hsullivan	Checked By: CT	JBS	G
Version: A	Date: 16-Feb-2021	strateg	jen
Client: Main Roads		FIGURE 3 PAGE	≣ 12 of 12
Job No: 58540			
Coord. Sys. GDA 1994 MGA Zo	one 50	ALTERNATIVES CONSIDERED	ı
Scale 1:2,000 at A4 0	25 50 metres	Mitchell Freeway Principal Path Gaps Project (Ocean Road to Hepburn Avenue)	

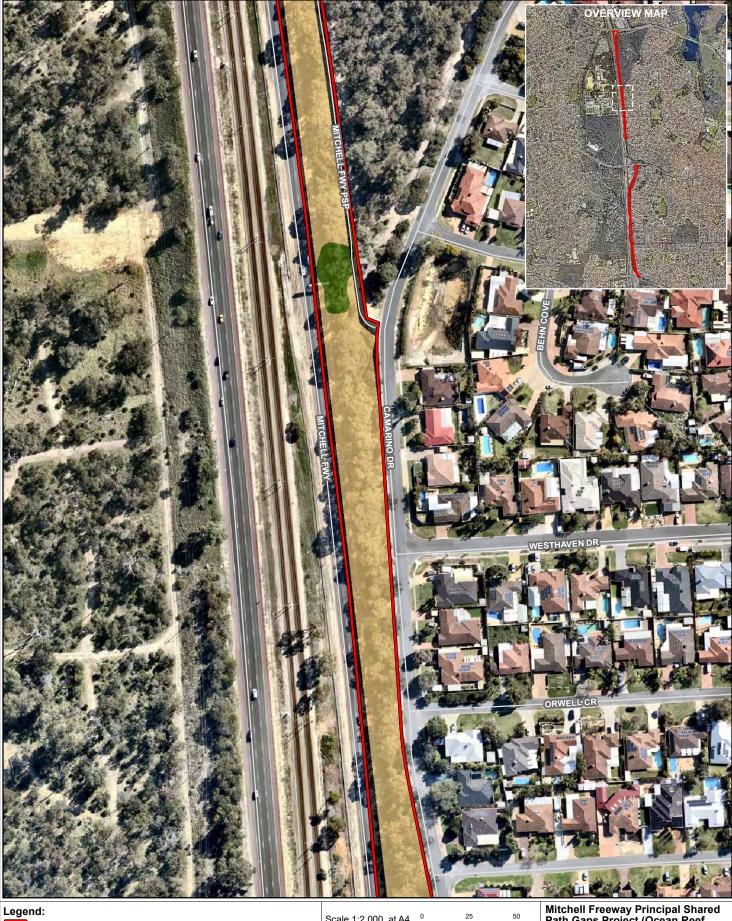
Figure 4 – Vegetation Types

Document No: D21#154527 Page 79 of 105









Vegetation types

Jarrah woodland 2

Planted

Completely Cleared

Local and regional roads

Scale 1:2,000 at A4

Coord. Sys. GDA 1994 MGA Zone 50

Mitchell Freeway Principal Shared Path Gaps Project (Ocean Reef Road to Hepburn Avenue)



VEGETATION TYPES

Job No: 58540

Version: A

Drawn By: hsullivan

Client: Main Roads


Date: 12-Feb-2021

Checked By: CT

FIGURE 4

strategen JBS&G

PAGE 4 of 12





Vegetation types

Planted

Completely Cleared

Local and regional roads

Scale 1:2,000 at A4

FIGURE 4

Job No: 58540

Coord. Sys. GDA 1994 MGA Zone 50

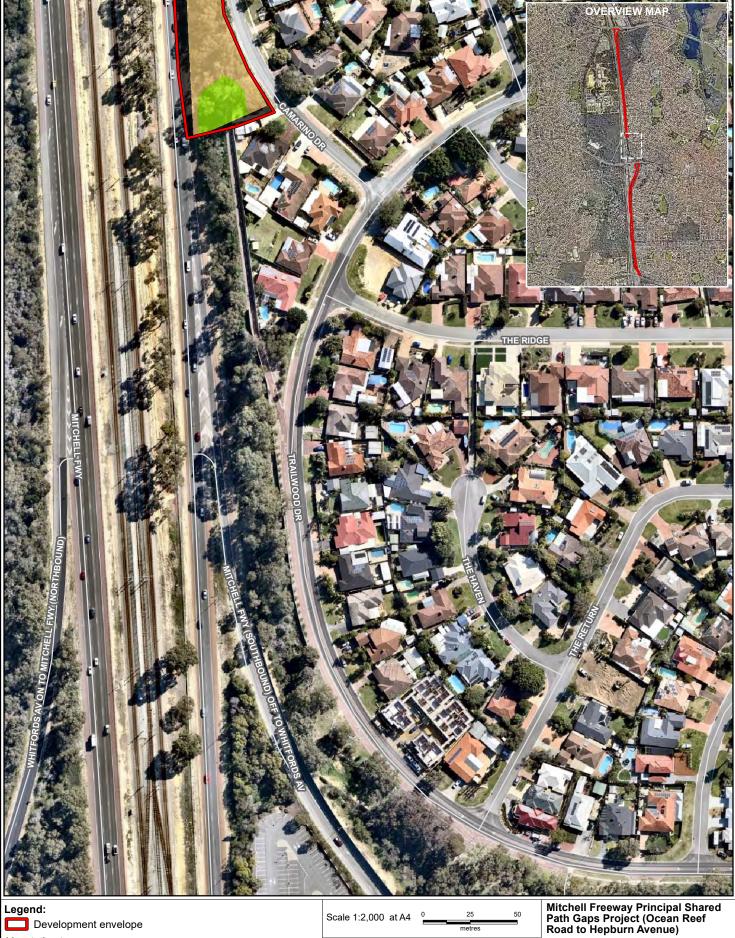
Client: Main Roads

Version: A Date: 12-Feb-2021 Drawn By: hsullivan Checked By: CT

VEGETATION TYPES



PAGE 5 of 12



Vegetation types

Tuart forest 2

Planted

Completely Cleared

Local and regional roads

Coord. Sys. GDA 1994 MGA Zone 50

VEGETATION TYPES

Job No: 58540

Client: Main Roads

Version: A Date: 12-Feb-2021 Drawn By: hsullivan Checked By: CT

FIGURE 4

PAGE 6 of 12





Vegetation types

Tuart forest 2

Planted

Completely Cleared

Local and regional roads

Scale 1:2,000 at A4

Coord. Sys. GDA 1994 MGA Zone 50

Mitchell Freeway Principal Shared Path Gaps Project (Ocean Reef Road to Hepburn Avenue)

VEGETATION TYPES

Job No: 58540

Client: Main Roads

FIGURE 4

PAGE 7 of 12

Version: A Date: 12-Feb-2021 Drawn By: hsullivan Checked By: CT





Vegetation types

Tuart forest 2

Planted

Completely Cleared

Local and regional roads

Coord. Sys. GDA 1994 MGA Zone 50

VEGETATION TYPES

Job No: 58540

Client: Main Roads

Version: A Date: 12-Feb-2021 Drawn By: hsullivan Checked By: CT


FIGURE 4 **PAGE 8 of 12**

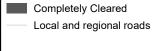




Drawn By: hsullivan

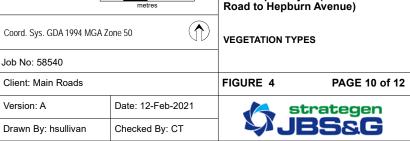
Checked By: CT






Tuart forest 2

Planted





Vegetation types

Tuart forest 2

Planted

Completely Cleared

Local and regional roads

Scale 1:2,000 at A4

VEGETATION TYPES

Job No: 58540

Client: Main Roads

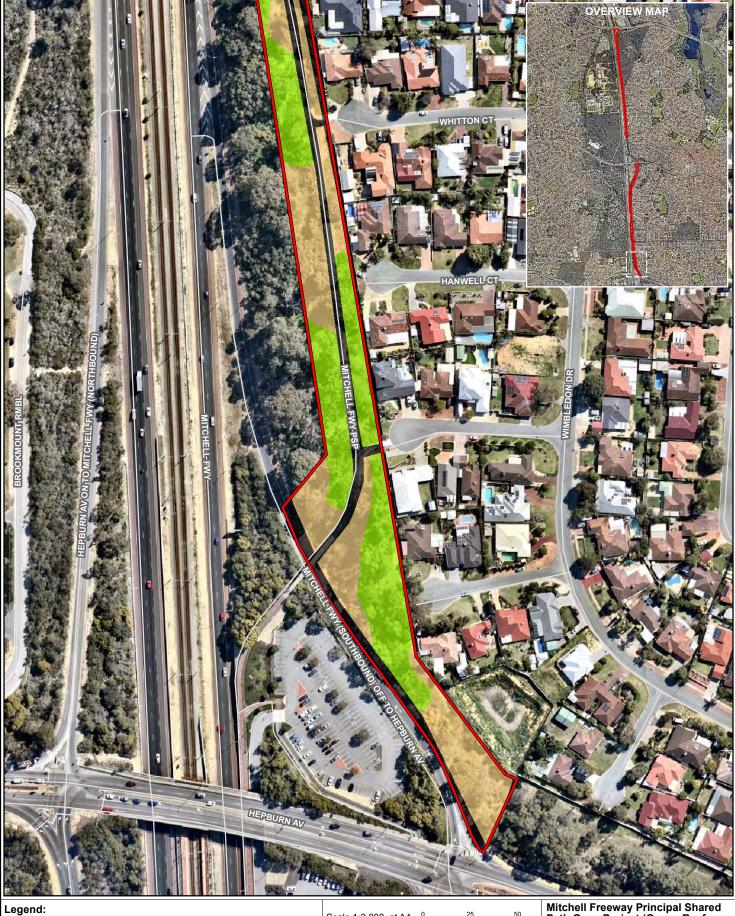
Coord. Sys. GDA 1994 MGA Zone 50

Version: A Date: 12-Feb-2021 Drawn By: hsullivan Checked By: CT

FIGURE 4

PAGE 11 of 12





Vegetation types

Tuart forest 2

Planted

Completely Cleared

Local and regional roads

Scale 1:2,000 at A4

Coord. Sys. GDA 1994 MGA Zone 50

Job No: 58540

Client: Main Roads

Version: A Date: 12-Feb-2021 Drawn By: hsullivan Checked By: CT

Mitchell Freeway Principal Shared Path Gaps Project (Ocean Reef Road to Hepburn Avenue)

VEGETATION TYPES


FIGURE 4


strategen J**BS&G**

PAGE 12 of 12

Figure 5 – Vegetation Condition

Document No: D21#154527 Page 80 of 105







Completely degraded

Cleared

Completely degraded (planted)